RESTRICTIVE COVENANTS

Page: 1 of 18 FEE \$40.00 BY CHRISTOPHER F ROBINSON

Jerry Houghton, Tooele County County Recorder

When recorded, please mail to:

Oquirrh Mountain Water Company P.O. Box 540478 North Salt Lake, UT 84054

Portions of Tooele County Tax Parcel Nos. 04-070-0-0091 and 04-071-0-0036

DECLARATION OF COVENANTS, CONDITIONS AND RESTRICTIONS FOR

WATER CONSERVATION

AT

PASTURES AT SADDLEBACK P.U.D. PLAT 11

THIS DECLARATION OF COVENANTS, CONDITIONS AND RESTRICTIONS FOR WATER CONSERVATION AT PASTURES AT SADDLEBACK P.U.D. PLAT 11 (the "Water Declaration") is made effective as of January 6,2021 (the "Effective Date"), by SADDLEBACK PASTURES, L.C., a Utah limited liability company (referred to herein as "Declarant"), with respect to the following:

WHEREAS, the Declarant has or intends to file for recordation in official records of the Recorder of Tooele County, Utah (the "Official Records") the PASTURES AT SADDLEBACK P.U.D. PLAT 11 (the "Plat") upon the real property located in Tooele County, State of Utah, and more particularly described on Exhibit "A" attached hereto (the "Land") in order to subdivide it into forty-one (41) single-family residential Lots (a "Lot" or if more than one, "Lots");

WHEREAS, pursuant to that certain Plat 11 Amendment to the Second Amended and Restated Declaration of Covenants, Conditions and Restrictions of Pastures at Saddleback P.U.D. (the "Plat 11 Amendment") dated January 4, 2021, which was filed as Entry No. 53 | 823 on January 7, 2021 in the Official Records, which amends that certain Certificate of Amendment of Amended And Restated Declaration of Covenants, Conditions, and Restrictions of Pastures At Saddleback P.U.D. dated November 21, 2018, and filed in the Official Records on November 21, 2018, as Entry No. 477479 (collectively with the Plat 11 Amendment, the "Master Declaration"; capitalized terms in this Water Declaration shall have the same meaning as in the Master Declaration, unless otherwise defined herein);

WHEREAS, water service to the Lots within the Plat is provided by OQUIRRH MOUNTAIN WATER COMPANY, a Utah non-profit mutual water company ("OMWC");

WHEREAS, the initial Owner of each Lot shall receive at the time of purchase of the same from Declarant the number of shares of OMWC Class B Common Stock ("OMWC Class B Stock") as provided for and defined below as the Overall Water Allowance;

RESTRICTIVE COVENANTS

Page: 2 of 18 FEE \$40.00 BY CHRISTOPHER F ROBINSON

Jerry Houghton, Tooele County County Recorder

WHEREAS, one (1) share of OMWC Class B Stock entitles the holder thereof to one (1) acre foot ("AF") of water annually, which equates to approximately 325,851 gallons of water per year;

WHEREAS, water is a relatively scarce and valuable resource in the State of Utah and the Declarant desires to promote and ensure its conservation and efficient use on the Lots;

WHEREAS, pursuant to Section 3 of this Water Declaration, the Owner of each Lot in the Plat is required to submit a Landscape Plan to OMWC (defined below);

WHEREAS, this Water Declaration is intended to assist the Owners of Lots in designing, implementing, and operating a Landscape Plan that will be aesthetically pleasing while at the same time one that can be sustained over the long run within the Overall Water Allowance;

WHEREAS, if an Owner exceeds his or her annual Overall Water Allowance, OMWC's overuse or overage rates will apply, which are structured to be more costly to the Owners (compared with the standard assessments per share) in order to encourage the conservation of water:

WHEREAS, based upon the average water use of a homeowner in the OMWC's service area, residential customers on average consume for Indoor Use (defined below) approximately zero point two five (0.25) AF or 81,463 gallons of water per year (the "Indoor Use Allowance");

WHEREAS, the Declarant desires to file this Water Declaration in order to promote water conservation and to specify the manner in which water may be used upon the Lots within the Plat.

NOW, THEREFORE, Declarant hereby declares that all of the Land and the Lots created therein are hereby subjected to the provisions of this Water Declaration and shall be sold, transferred, conveyed, used, leased, occupied, developed, resided upon, landscaped, mortgaged, or otherwise hypothecated or otherwise encumbered, and held subject to the terms of this Water Declaration hereinafter set forth, and which shall run with the title to, the Land and Lots hereby or hereafter made subject hereto. This Water Declaration shall be binding on all persons having any right, title, or interest in all or any portion of the Land and Lots now or hereafter made subject hereto, their respective heirs, legal representatives, successors, successors-in-title, and assigns.

- 1. DEFINITIONS. The following words, when used in this Water Declaration shall have the following meanings:
- (a) "<u>Bubbler</u>": An irrigation head that delivers water to the root zone by "flooding" the planted area, usually measured in gallons per minute. Bubblers exhibit a trickle, umbrella or short stream pattern.
- (b) "<u>Drip Emitter</u>": Drip irrigation fittings that deliver water slowly at the root zone of the plant, usually measured in gallons per hour.
- (c) "Extra-Drought Tolerant Plant": A plant that can survive without irrigation throughout the year once established, although supplemental water may be desirable during drought periods for improved appearance and disease resistance.

RESTRICTIVE COVENANTS

Page: 3 of 18 FEE \$40.00 BY CHRISTOPHER F ROBINSON Jerry Houghton, Tooele County County Recorder

- (d) "<u>Grading Plan</u>": The Grading Plan shows all finish grades, spot elevations as necessary and existing and new contours with the developed landscaped area.
- (e) "<u>Ground Cover</u>": Material planted in such a way as to form a continuous cover over the ground that can be maintained at a height not more than 12 inches.
- (f) "<u>Hardscape</u>": Patios, decks and paths. Does not include driveways and sidewalks.
- (g) "<u>Indoor Use</u>": Use of water within the residential dwelling on a Lot for domestic purposes, excluding Outdoor Use of water.
- (h) "<u>Irrigation Efficiency</u>": The measurement of the amount of water beneficially applied, divided by the total amount of water applied. Irrigation efficiency is derived from measurements and estimates of irrigation system hardware characteristics and management practices.
- (i) "<u>Irrigation Plan</u>": The Irrigation Plan shows the components of the irrigation system with water meter size, backflow prevention, Precipitation Rates, flow rate and operating pressure for each irrigation circuit, and identification of all irrigation equipment.
- (j) "<u>Landscape Plan</u>": The preparation of a graphic and written criteria, specifications, and detailed plans to arrange and modify the effects of natural features such as plantings, ground and water forms, circulation, walks and other features to comply with the provisions of this Water Declaration. The Landscape Plan shall include a Planting Plan and an Irrigation Plan.
- (k) "<u>Landscape Zone</u>": A portion of the landscaped area having plants with similar water needs, areas with similar microclimate (i.e., slope, exposure, wind, etc.) and soil conditions, and areas that will be similarly irrigated. A Landscape Zone can be served by one irrigation valve, or a set of valves with the same schedule.
- (l) "<u>Landscaping</u>": Any combination of living plants, such as trees, shrubs, vines, ground covers, flowers, or grass; natural features such as rock, stone, bark chips or Mulch; and structural features, including but not limited to, fountains, reflecting pools, outdoor art work, screen walls, fences or benches.
- (m) "Mulch": Any material such as bark, wood chips or other materials left loose and applied to the soil.
- (n) "<u>Outdoor Use</u>": The use of water on a Lot for irrigation of Landscaping and other uses outside of a residential dwelling, but excluding Indoor Use.
- (o) "Planting Plan": A Planting Plan identifies and locates new and existing trees, shrubs, Ground Covers, Turf areas, driveways, sidewalks, Hardscape features, and fences.
- (p) "Precipitation Rate": The depth of water applied to a given area, usually measured in inches per hour.

AM RESTRICTIVE COVENANTS

Page: 4 of 18 FEE \$40.00 BY CHRISTOPHER F ROBINSON

Jerry Houghton, Tooele County County Recorder

- (q) "<u>Rain Shut-Off Device</u>": A device wired to the automatic controller that shuts off the irrigation system when it rains.
- (r) "Runoff": Irrigation water that is not absorbed by the soil or landscape area to which it is applied and which flows onto other areas.
 - (s) "Spray Sprinkler": An irrigation head that sprays water through a nozzle.
- (t) "<u>Stream Sprinkler</u>": An irrigation head that projects water through a gear rotor in single or multiple streams.
 - (u) "Turf": A surface layer of earth containing mowed grass with its roots.
- (v) "<u>Water Audit</u>": An on-site survey and measurement of irrigation equipment and management efficiency, and the generation of recommendations to improve Irrigation Efficiency.
- 2. WATER ALLOCATIONS. At the time of conveyance of each Lot to the initial Owner, the Declarant shall sell, assign, and transfer to such Owner zero point five five (0.55) shares of OMWC Class B Stock (which equates to 0.55 AF of water annually), which allows the Owner the use of approximately 179,218 gallons of water annually for both Indoor Use and Outdoor Use (the "Overall Water Allocation"). Subtracting the Indoor Use Allocation of 0.25 AF per year (the "Indoor Water Allocation"), from the Overall Allocation of 0.55 AF per year leaves an allowance for outdoor water use of approximately 0.30 AF or approximately 97,755 gallons per year (the "Outdoor Water Allocation").
- 3. LANDSCAPE PLAN. NOTWITHSTANDING ANYTHING IN THE MASTER DECLARATION TO THE CONTRARY, A MINIMUM OF TEN (10) DAYS PRIOR TO INSTALLING ANY LANDSCAPING OR IRRIGATION INFRASTRUCTURE ON A LOT, THE OWNER OF SUCH LOT SHALL PREPARE AND SUBMIT A LANDSCAPE PLAN TO OMWC FOR OMWC'S NON-BINDING REVIEW, USING THE LANDSCAPE PLAN SUBMITTAL WORKSHEET ATTACHED HERETO AS EXHIBIT "B". OMWC MAY ELECT TO REVIEW OR NOT SUCH LANDSCAPE PLANS, IN ITS SOLE DISCRETION. REGARDLESS OF OMWC'S REVIEW, THE OWNER OF EACH LOT SHALL BE RESPONSIBLE FOR INSTALLING LANDSCAPING AND OTHER IMPROVEMENTS UPON SAID OWNER'S LOT THAT COMPLY WITH THIS WATER DECLARATION AND THAT CONSUME NO MORE WATER ANNUALLY THAN THE OVERALL WATER ALLOCATION.

LANDSCAPE PLANS SHALL BE DELIVERED TO OMWC (USING THE SUBMITTAL WORKSHEET SHOWN ON EXHIBIT "B") BY EMAIL TO:

LANDSCAPEPLANS@OMWC.US

The Landscape Plan shall include, the following items:

(a) Planting Plan. A detailed Planting Plan drawn at a scale that clearly identifies the following:

RESTRICTIVE COVENANTS

Page: 5 of 18 FEE \$40.00 BY CHRISTOPHER F ROBINSON Jerry Houghton, Tooele County County Recorder

- (i) Location of all plant materials, including all Turf and the area in square feet thereof;
 - (ii) Property lines and street names;
- (iii) Existing and proposed buildings, walls, fences, utilities, paved areas and other site improvements;
 - (iv) Existing trees and plant materials to be removed or retained; and
 - (v) Location of all area within a Lot to be left in native vegetation.
- (b) Irrigation Plan. A detailed Irrigation Plan drawn at the same scale as the Planting Plan shall contain, the following information:
- (i) Layout of the irrigation system and a legend summarizing the type and size of all components of the system; and
 - (ii) Installation details for irrigation components.
- (iii) The Irrigation Plan, when taken together with other Outdoor Uses of water, should be designed not to use more than the Outdoor Water Allocation.
- 4. LANDSCAPE DESIGN STANDARDS. Declarant recommends that the Landscape Plan be based upon the following Landscape Design Standards:
- (a) Plant Selection. Plants selected for landscape areas should consist of plants that are well-suited to the microclimate and soil conditions at the Land. Plants with similar water needs should be grouped together as much as possible. A partial list of recommended plant species is included in Exhibit "C" attached hereto. Furthermore, Owners and their landscape designers are encouraged to visit: http://www.waterwiseplants.utah.gov/ and http://www.conservewater.utah.gov/ for additional input and guidance. It is recommended that areas landscaped with Turf be minimized.
- (b) Transition Areas. For projects located at the interface between urban areas and natural open space (non-irrigated), Extra-Drought Tolerant Plants should be selected that will blend with the native vegetation and are fire resistant or fire retardant. Plants with low fuel volume or high moisture content should be emphasized. Plants that tend to accumulate excessive amount of dead wood or debris should be avoided.
- (c) Mulch. After completion of all planting, all irrigated non-Turf areas should be covered with a minimum four inch layer of Mulch to retain water, inhibit weed growth, and moderate soil temperature. Non-porous material should not be placed under the mulch.
- (d) Soil Preparation. Soil preparation should be suitable to provide healthy growing conditions for the plants and to encourage water infiltration and penetration. Soil preparation should include scarifying the soil to a minimum depth of six inches and amending the soil with organic material as needed.

RESTRICTIVE COVENANTS

Page: 6 of 18 FEE \$40.00 BY CHRISTOPHER F ROBINSON

Jerry Houghton, Tooele County County Recorder

- 5. IRRIGATION DESIGN STANDARDS. Declarant recommends that the Irrigation Plan be based upon the following Irrigation Design Standards:
- (a) Automatic Controller. All irrigation systems should include an electric automatic controller with multiple program and multiple repeat cycle capabilities and a flexible calendar program. All controllers should be equipped with an automatic Rain Shut-Off Device.
- (b) Distinct Valves. Each valve should irrigate a landscape with similar site, slope and soil conditions and plant materials with similar watering needs. Turf and non-Turf areas should be irrigated on separate valves. Drip Emitters and Bubblers, Spray Sprinklers, and Stream Sprinklers should be placed on separate valves.
- (c) Tree Irrigation. Drip Emitters or a Bubbler should be provided for each tree. Bubblers should not exceed 1.5 gallons per minute per device. Bubblers for trees should be placed on a separate valve.
- (d) Sprinklers. Sprinklers should have matched Precipitation Rates with each control valve circuit.
- (e) Drip Irrigation Lines. Drip irrigation lines are generally located above ground but covered by Mulch. Filters and end flush valves should be provided as necessary.
- (f) Irrigation Hours. Valves with Spray Sprinklers or Stream Sprinklers should be scheduled to operate between 6 p.m. and 10 a.m. to reduce water loss from wind and evaporation.
- (g) Repeat Cycles. Program valves for multiple repeat cycles should be utilized where necessary to reduce Runoff, particularly on slopes and soils with slow infiltration rates.
- 6. INDOOR WATER USE. To stay within the Indoor Water Allocation, it is recommended that Owners utilize water conserving appliances and fixtures.
- 7. TURF LIMITATIONS; PLANTER AREAS. THE AMOUNT OF TURF AREA SHALL NOT EXCEED THREE THOUSAND (3,000) SQUARE FEET (THE "TURF LIMITATION") (WHICH SHALL NOT INCLUDE OR LIMIT TREES, SHRUBS OR FLOWERS) IN ORDER TO STAY WITHIN THE OVERALL WATER ALLOCATION AND AVOID WATER OVERAGE FEES. THE LANDSCAPING DIAGRAMS ATTACHED HERETO AS EXHIBIT "D" PROVIDE EXAMPLES OF A POSSIBLE LANDSCAPING CONFIGURATIONS FOR TYPICAL LOTS. PLANTER AREAS SHOULD CONFORM AS CLOSELY AS POSSIBLE TO THE PLANTING PLAN.
- 8. WATER AUDITS. Declarant and/OMWC shall have the right to perform Water Audits at any time before, during or after the irrigation system and landscape installation, and recommend corrective measures to the applicable Owner to maximize water conservation. In addition, in the event that a water audit discloses that the Turf Limitation has been exceeded, Declarant and/or OMWC shall have the right to declare the Owner in default of this Water Declaration and to pursue its all of its legal rights, including to sue for specific performance and damages, in order to ensure the Turf Limitation is not violated.

RESTRICTIVE COVENANTS

Page: 7 of 18 FEE \$40.00 BY CHRISTOPHER F ROBINSON Jerry Houghton, Tooele County County Recorder

- 9. PERSONS BOUND BY THIS WATER DECLARATION. The covenants, conditions, and restrictions in this Water Declaration shall run with the land, and all Owners, purchasers or occupants thereof shall, by acceptance of contracts or deeds, possession or occupancy, be conclusively deemed to have consented and agreed with the present and future Owner(s) of each Lot and Declarant, and with their respective successors and assigns to conform to and observe the covenants, conditions, restrictions and stipulations set forth this Water Declaration.
- 10. DURATION. The provisions of this Water Declaration shall be and remain effective in perpetuity.
- 11. AMENDMENT. This Water Declaration may be changed, altered or amended, at any time by the affirmative action of OMWC and the Owners of 67% of the eligible votes of Owners of Lots within the Plat. Any amendment so authorized shall be accomplished through the recordation with the Official Records of an instrument executed by OMWC and such Owners. Notwithstanding the foregoing, the water allocations and Turf Limitation provided for in Section 2 and Section 7, respectively, of this Water Declaration may not be amended.
- 12. ATTORNEYS' FEES AND COSTS. In the event of the bringing of any action or suit by a party hereto against another party hereunder by reason of any breach of any of the covenants, conditions, agreements or provisions on the part of the other party arising out of this Water Declaration, then in that event the prevailing party shall be entitled to have and recover of and from the other party all costs and expenses of the action or suit, including reasonable attorneys' fees.

IN WITNESS WHEREOF, the undersigned, as the Owner of the Land, has executed this Water Declaration as of the Effective Date.

SADDLEBACK PASTURES, L.C., a Utah limited liability company

Christopher F. Robinson, Manager

Residing at: DAVIS

RESTRICTIVE COVENANTS

Page: 8 of 18 FEE \$40.00 BY CHRISTOPHER F ROBINSON

Jerry Houghton, Tooele County County Recorder

STATE OF UTAH) : ss. COUNTY OF DAVIS)

On the _____ day of January, 2021, personally appeared before me Christopher F. Robinson who being by me duly sworn did say is a Manager of Saddleback Pastures, L.C., a Utah limited liability company, and that the within and foregoing instrument was signed on behalf of said limited liability company.

My Commission Expires:

6-11-22

CHRISTOPHER G TODD

Notary Public
State of Utah
COMMISSION # 700800
My Commission Expires June 11, 2022

RESTRICTIVE COVENANTS

Page: 9 of 18 FEE \$40.00 BY CHRISTOPHER F ROBINSON Jerry Houghton, Tooele County County Recorder

EXHIBIT "A"

LEGAL DESCRIPTION FOR THE LAND

The following parcel located in Tooele County, State of Utah:

Beginning at a point that lies North 00°16'05" East along the section line 372.47 feet and West 9.15 feet from the Southwest Corner of Section 36, Township 1 South, Range 4 West, Salt Lake Base and Meridian, established North 00°51'16" East 304.93 feet, from the 1985 Tooele County Dependent Resurvey Witness Corner (Stamped 1983) (basis of bearing being North 00°16'05" East between the Southwest Corner and the West Quarter Corner of Section 36, Township 1 South, Range 4 West SLB&M) and running thence North 25°28'45" East 120.24 feet; thence North 64°31'15" West 32.50 feet; thence North 25°28'45" East 435.85 feet; thence North 00°15'53" East 223.01 feet; thence South 89°44'07" East 160.00 feet; thence South 00°15'53" West 67.50 feet; thence southeasterly along the arc of a 20.00 foot radius tangent curve to the left, through a central angle of 90°00'00" a distance of 31.42 feet (chord bearing S 44°44'07" E, chord length 28.28'); thence South 89°44'07" East 30.05 feet; thence easterly along the arc of a 130.00 foot radius tangent curve to the right, through a central angle of 22°33'56" a distance of 51.20 feet (chord bearing S 78°27'10" E, chord length 50.87'); thence South 67°10'12" East 151.18 feet; thence easterly along the arc of a 70.00 foot radius tangent curve to the left, through a central angle of 84°03'05" a distance of 102.69 feet (chord bearing N 70°48'16" E, chord length 93.72'); thence northeasterly along the arc of a 230.00 foot radius reverse curve to the right, through a central angle of 34°35'39" a distance of 138.87 feet (chord bearing N 46°04'33" E, chord length 136.77') to the northwest corner of Pastures at Saddleback P.U.D. Plat 3 as recorded in the office of the Tooele County recorder as Entry No. 439192; thence along the west line of said Plat 3 the following two (2) courses and distances: 1) South 02°05'40" East 121.40 feet and 2) South 04°10'12" East 717.60 feet to the north line of Pastures at Saddleback P.U.D. Plat 9 as recorded in said office as Entry No. 490115; thence along said north line the following seven (7) courses and distances: 1) southwesterly along the arc of a 550.00 foot radius non-tangent curve to the left, through a central angle of 23°54'26" a distance of 229.49 feet (chord bearing S 53°02'42" W, chord length 227.83'), 2) North 71°54'38" West 139.25 feet, 3) North 81°36'41" West 93.53 feet, 4) North 52°57'33" West 79.46 feet, 5) North 63°28'04" West 158.91 feet, 6) North 73°58'36" West 158.91 feet and 7) North 84°29'08" West 20.99 feet; thence North 25°28'45" East 6.55 feet; thence North 60°49'15" West 80.17 feet to the point of beginning.

Containing 589,509 square feet or 13.533 acres, 41 lots, 2 open space parcels, and 4 streets.

Portions of Tooele County Tax Parcel Nos. 04-070-0-0091 and 04-071-0-0036

RESTRICTIVE COVENANTS

Page: 10 of 18 FEE \$40.00 BY CHRISTOPHER F ROBINSON Jerry Houghton, Tooele County County Recorder

EXHIBIT "B"

LANDSCAPE PLAN SUBMITTAL WORKSHEET (Refer to Section 3 of the Water Declaration)

TO BE EMAILED

TO

OQUIRRH MOUNTAIN WATER COMPANY:

LANDSCAPEPLANS@OMWC.US

Landscape Plan	Submittal Date:	
ot No.:, PASTURES AT SADDLEBACK P.U.D. PLAT 11		
Street Address of	of Lot:	
Owner's Name:		
Mailing Address	s:	
Cell Phone No	s:Email:	
Landscape Arch	nitect`s Name (if any):	
Mailing Address	s:Email:	
Cell Phone No.:	: Email:	
Submittal Ch	ecklist:	
[] Planting Plan required by Section 3(a) of Water Declaration.		
[] Irrigation Plan required by Section 3(b) of Water Declaration.		
~		
Submitted By		
	Owner's Signature(s)	Date

RESTRICTIVE COVENANTS

Page: 11 of 18 FEE \$40.00 BY CHRISTOPHER F ROBINSON Jerry Houghton, Tooele County County Recorder

EXHIBIT "C"

List of Recommended Landscape Plant Species

[SEE ATTACHED]

WATER-WISE PLANTS FOR UTAH

The following plant list was compiled by the Utah Water-Wise Plants Committee for use with its **Water-Wise Plant Tagging Program**. Please use this list to find plants that are appropriate for Utah's climate and conditions. For specific plant information and design ideas please visit www.waterwiseplants.utah.gov.

ALPHA BY LATIN NAME

CONIFEROUS TREES

Abies concolor
Calocedrus decurrens
Cedrus atlantica glauca
Cedrus libani
Cupressus arizonica
Juniperus osteosperma
Juniperus scopulorum

White Fir Incense Cedar Blue Atlas Cedar Cedar of Lebanon Arizona Cypress Utah Juniper Rocky Mountain Juniper Pinus aristata Pinus edulis Pinus flexilis Pinus monophylla Pinus nigra Pinus ponderosa Pinus sylvestris Bristlecone Pine
Pinyon Pine
Limber Pine
Single-Needled Pinyon
Austrian Pine
Ponderosa Pine
Scotch Pine

DECIDUOUS TREES

Acer campestre
Acer ginnala
Acer grandidentatum
Acer tataricum
Acer truncatum
Amelanchier sp.
Catalpa speciosa
Celtis occidentalis
Chilopsis linearis
Corylus colurna
Cotinus obovatus
Crataegus douglasii
Fraxinus anomala
Ginkgo biloba

Hedge Maple
Amur Maple
Bigtooth Maple
Tatarian Maple
Shantung Maple
Serviceberry
Western Catalpa
Common Hackberry
Desert Willow
Turkish Filbert
American Smoke Tree
Douglas Hawthorne
Single-Leaf Ash
Ginkgo

Utah Agave

Gymnocladus dioicus
Koelreuteria paniculata
Maclura pomifera
Parrotia persica
Ptelea trifoliata
Quercus gambelii
Quercus macrocarpa
Quercus muehlenbergii
Robinia neomexicana
Sophora japonica
Syringa reticulata
Ulmus parvifolia (parviflora)
Zelkova serrata

Kentucky Coffee Tree
Goldenrain Tree
Osage Orange
Persian Ironwood
Hop Tree
Gambel Oak
Bur Oak
Chinkapin Oak
New Mexico Locust
Japanese Pagoda Tree
Japanese Lilac Tree
Lacebark/Chinese Elm
Zelkova

SHRUBS

Agave utahensis Amorpha canescens Artemisia cana Artemisia filifolia Artemisia frigida Artemisia nova Artemisia tridentata Atriplex canescens Atriplex confertifolia Buddleia davidii Caragana arborescens Caryopteris x clandonensis Ceanothus martinii Cercocarpus intricatus Cercocarpus ledifolius Cercocarpus montanus Chamaebatiaria millefolium Cotinus coggygria Cotoneaster apiculatus Cotoneaster dammeri Cotoneaster divaricatus Cotoneaster horizontalis Cytisus scoparius Ephedra viridis Ericameria nauseosus Fallugia paradoxa Forestiera neomexicana Genista hispanica Genista pilosa Genista tinctoria Holodiscus dumosus lliamna rivularis Juniperus sp.

Kolkwitzia amabilis

Leadplant Silver Sage Sand Sage Fringed Sage Black Sage Big Sage Fourwing Saltbrush Shadscale Butterfly Bush Siberian Peashrub Blue Mist Spirea Utah Mountain Lilac Little-Leaf Mtn Mahogany Curl-Leaf Mtn Mahogany Alder-Leaf Mtn Mahogany Fernbush Smoke Bush Cranberry Cotoneaster Bearberry Cotoneaster Spreading Cotoneaster Rock Cotoneaster Scotch Broom Green Mormon Tea Rubber Rabbitbrush Apache Plume New Mexican Privet Spanish Broom Silky-Leaf Broom Common Woadwaxen Mountain Spray Maple Mallow Juniper Beauty Bush

Krascheninnikovia lanata Mahonia aquifolium Mahonia fremontii Peraphyllum ramosissimum Philadelphus microphyllus Physocarpus malvaceus Physocarpus opulifolius Pinus mugo Potentilla fruticosa Prunus pumila v. bessevi Purshia mexicana Quercus turbinella Rhus aromatica Rhus glabra Rhus trilobata Rhus typhina Ribes aureum Rosa glauca (rubrifolia) Rosa rugosa Rosa woodsii Rubus deliciosus Satvia dorrii Shepherdia argentea Sorbaria sorbifolia Symphoricarpos orbiculatus Symphoricarpos oreophilus Symphoricarpos x chenaultii Syringa vulgaris Viburnum lantana Viburnum rhytidophylloides Viburnum rhytidophyllum

Winterfat Oregon Grape Fremont Holly Sqaw Apple Littleleaf Mockorange Mallow-leaved Ninebark Ninebark Mugo Pine Shrubby Cinquefoil Sand Cherry Cliffrose Shrub Live Oak Fragrant Sumac Smooth Sumac Squawbush Staghorn Sumac Golden Currant Shrub Rose Rugosa Rose Woods Rose Rocky Mtn Thimbleberry Dorr Sage Silver Buffaloberry False Spirea Coralberry Mountain Snowberry Snowberry Lilac Wayfaring Tree Blackhaw Leather-Leaf Viburnum Yucca Blue Mint Bush

Entry #: 531824 01/07/2021 11:22:38 AM

Zizophora clinopodioides

Yucca sp.

RESTRICTIVE COVENANTS

Page: 12 of 18 FEE \$40.00 BY CHRISTOPHER F ROBINSON Page: 13 of 18 FEE \$40.00 BY CHRISTOPHER F ROBINSON

Jerry Houghton, Tooele County County Recorder

PERENNIALS Achillea filipendula 'Gold Plate' Achillea millefolium Achillea tomentosa Achillea x 'Coronation Gold' Achillea x 'Moonshine' Aethionema schistosum Agastache rupestris Alchemilla sp. Allium sp. Amsonia tabernaemontana Anacyclus depressus Anaphalis margaritacea Aquilegia sp. Arabis caucasica Arenaria macradenia Armeria maritima Asclepias tuberosa

Aster x frikartii 'Monch' Aster x frikartii 'Wonder of Staffa' Astragalus sp. Aubrieta hybrids Aurinia saxatilis Baileva multiradiata Ballota pseudodictamnus Bergenia cordifolia Berlandiera lyrata Brodiaea sp. Callirhoe involucrata Calylophus sp. Castilleja sp.

Catananche caerulea Centranthus ruber Colchicum autumnale Coreopsis grandiflora Coreopsis verticillata Corydalis lutea

Crocus sp. Delosperma sp. Dianthus deltoides Dianthus gratianopolitanus Dianthus plumarius Dianthus x allwoodii

Diascia integerrima 'Coral Canyon'

Dictamnus albus Echinops ritro Epimedium sp. Erigeron compositus Erigeron speciosus Eriogonum heracleoides Eriogonum jamesii Eriogonum ovalifolium Eriogonum umbellatum Erygium amethystinum Gaillardia aristata Gaillardia pinnatifolia Gaillardia x grandiflora Gaura lindheimeri Geranium endressii Geranium macrorrhizum Geranium sanguineum Geranium viscosissimum Gypsophila paniculata

Hemerocallis hybrid

Helenium hoopesii Helianthemum nummularium 'Gold Plate' Yarrow Common Yarrow Wooly Yarrow

'Coronation Gold' Yarrow 'Moonshine' Yarrow Stonecress Sunset Hyssop

Lady's Mantle Allium/Ornamental Onion Willow Blue Star

Mount Atlas Daisy Pearly Everlasting Columbine Rock Cress Showy Sandwort

Sea Pinks/Thrift **Butterfly Weed** 'Monch['] Aster 'Wonder of Staffa' Aster

Utah Ladyfinger Purple Rock Cress Basket-of-Gold Desert Marigold Horehound Bergenia Chocolate Flower

Brodiaea

Poppy Mallow/Wine Cups Sundrops

Indian Paint Brush Cupid's Dart Jupiter's Beard Autumn Crocus

Large-flowered Coreopsis Thread-Leaf Coreopsis Yellow Corydalis

Crocus Ice Plant Maiden Pinks Cheddar Pinks Cottage Pinks Border Pinks

'Coral Canyon' Twinspur

Gas Plant Globe Thistle Barrenwort Fernleaf Fleabane Showy Fleabane Hercules Buckwheat James Buckwheat Silver Buckwheat Sulfur Buckwheat Amethyst Sea Holly Blanket Flower Hopi Blanket Flower Blanket Flower

Gaura

Endress Cranesbill Bigroot Cranesbill Bloody Cranesbill Sticky Geranium Baby's Breath Utah Sweetvetch

Orange Sneezeweed Sun Rose Daylily

Hesperaloe parvifolia Heuchera sp. Hymenoxis acaulis Iberis sempervirens iris sp.

Kniphofia uvaria Lavandula angustifolia Leucojum aestivum Liatris punctata Liatris scariosa Liatris spicata Limonium latifolium Linum lewisii

Linum perenne

Melampodium leucanthum Mirabilis multiflora Monardella odoratissima Narcissus sp.

Nepeta x faassenii Oenothera caespitosa Oenothera howardii Oenothera macrocarpa Oenothera pallida Origanum sp. Papaver orientale Penstemon barbatus Penstemon caespitosus Penstemon cobaea Penstemon cyananthus Penstemon eatonii

Penstemon mexicali hybrids Penstemon palmeri Penstemon pinifolius

Penstemon pseudospectabilis Penstemon rostriflorus Penstemon sepalulus Penstemon strictus Penstemon utahensis Penstemon whippleanus Perovskia atriplicifolia

Phlomis sp. Potentilla sp.

Psilostrophe tagetina Pulsatilla vulgaris Ratibida columnifera Salvia aurea Salvia nemorosa Salvia officinalis Santolina sp. Scabiosa caucasia Sedum acre Sedum kamtschaticum Sedum spurium Sedum x 'Autumn Joy' Sempervivum tectorum Smilacina racemosa

Sphaeralcea sp. Tetraneuris (Hymenoxys) acaulis

Teucrium chamaedrys Tithonia rotundifolia Tulipa sp. Veronica spicata

Viguiera multiflora Zauschneria sp. Zinnia grandiflora

Red Yucca Coral Bells Sundancer Daisy Candytuft **Iris**

Red-Hot Poker/Torch Lily English Lavender Summer Snowflake Dotted Blazing-Star Tall Gayfeather Spike Gayfeather Sea Lavender Lewis Flax Blue Flax Blackfoot Daisy Desert Four O'Clock Little Bee Balm Daffodils/Narcissus

Catmint

White Evening Primrose Bronze Evening Primrose Missouri Evening Primrose Pale Evening Primrose

Oregano Oriental Poppy Common Beardtonque Mat Penstemon Foxalove Penstemon Wasatch Penstemon Firecracker Penstemon Mexicali Penstemon

Palmer Penstemon Pine-Leaf Penstemon Canyon Penstemon Bridges Penstemon Littlecup Penstemon Rocky Mtn Penstemon Utah Penstemon Whipple's Penstemon Russian Sage Jerusalem Sage

Cinquefoil/Potentilla Paper Flower Pasqueflower Mexican Hat Blue Sage Violet Sage Garden Sage Cotton Lavender Pincushion Flower Gold Moss Sedum Kamschatka Stonecrop Two-Row Stonecrop 'Autumn Joy' Sedum Hens and Chicks False Solomon Seal Desert Globemallow

Sundancer Daisy Germander Mexican Sunflower Tulip

Spike Speedwell Showy Goldeneye Hummingbird Flower Desert Zinnia

GROUNDCOVERS

Hedysarum boreale

Antennaria sp. Arctostaphylos uva-ursi Cerastium tomentosum Pussytoes Bearberry Snow-in-Summer Erigeron flagellaris Hypericum calycinum Juniperus horizontalis

Trailing Fleabane St. Johns Wort Horizontal Juniper Mahonia repens Phlox subulata Stachys byzantina Creeping Mahonia Creeping Phtox Lamb's Ear Thymus sp. Veronica liwanensis Veronica prostata Thyme Turkish Veronica Creeping Veronica

GRASSES

Achnatherum hymenoides
Andropogon gerardii
Aristida purpurea
Arundo donax
Bouteloua curtipendula
Bouteloua gracilis
Buchloe dactyloides
Calamagrostis acutiflora
Deschampsia caespitosa
Festuca ovina glauca (cinerea)
Helictotrichon sempervirens

Indian Rice Grass
Big Bluestem
Purple Three-Awn
Giant Reed Grass
Sideoats Grama Grass
Blue Grama Grass
Buffalograss
Feather Reed Grass
Tufted Hair Grass
Blue Fescue
Blue Oat Grass

Hesperostipa comata Leymus cinereus Miscanthus sinensis Molina sp. Nassella (Stipa) tenuissima Panicum virgatum

Panicum virgatum Saccharum (Erianthus) ravennae Schizachyrium scoparium Sorghastrum nutans Sporobolus airoides Needle-and-Thread Grass Great Basin Wildrye Maiden Grass Purple Moor Grass Mexican Feather Grass Switch Grass Ravenna Grass Little Bluestem Indian Grass Alkali Sacaton Grass

VINES

Campsis radicans Clematis ligusticifolia Clematis tangutica

Trumpet Vine White Virgins-Bower Golden Clematis Polygonum aubertii Wisteria floribunda Silverlace Vine Japanese Wisteria

CACTI

Dasylirion wheeleri Echinocereus englmannii Echinocereus triglochidiatus Opuntia basilaris Sotol/Desert Spoon Engelmann Hedgehog Claretcup Cactus Beavertail Cactus Opuntia erinacea Opuntia phaeacantha Opuntia polyacantha Hedgehog Prickly Pear Prickly Pear Cactus Plains Prickly Pear Cactus

Brought to you by:

- · Utah Division of Water Resources
- · Utah State University Center for Water-Efficient Landscaping
- · Central Utah Water Conservancy District
- · Utah Water Conservation Forum
- · Washington County Water Conservancy District
- · Jordan Valley Water Conservancy District
- US Bureau of Reclamation

- · Utah State University Extension
- Utah Nursery and Landscape Association
- Utah Botanical Center
- · Red Butte Garden
- · Salt Lake City Corporation
- · Utah Native Plant Society
- · Wasatch Community Gardens



Entry #: 531824 01/07/2021 11:22:38 AM

RESTRICTIVE COVENANTS

Page: 14 of 18 FEE \$40.00 BY CHRISTOPHER F ROBINSON

Jerry Houghton, Topele County County Recorder

RESTRICTIVE COVENANTS

Page: 15 of 18 FEE \$40.00 BY CHRISTOPHER F ROBINSON

Jerry Houghton, Tooele County County Recorder

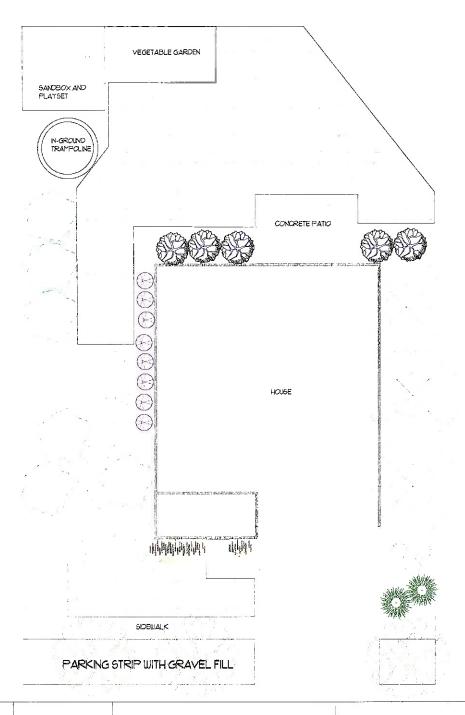
EXHIBIT "D"

Sample Landscape Designs

[SEE ATTACHED]

RESTRICTIVE COVENANTS

Page: 16 of 18 FEE \$40.00 BY CHRISTOPHER F ROBINSON Jerry Houghton, Tooele County County Recorder



SAMPLE A 2000 SQUARE FEET TURF

TURF AREAS SHOULD BE LIMITED TO AREAS OF USE. TURF IN PARK STRIP AND SIDE YARDS SHOULD BE OMITTED.

ALL NON-TURF AREAS SHALL BE MULCHED

Revision #: 001

Scale:

Landscape Plan: Sample A

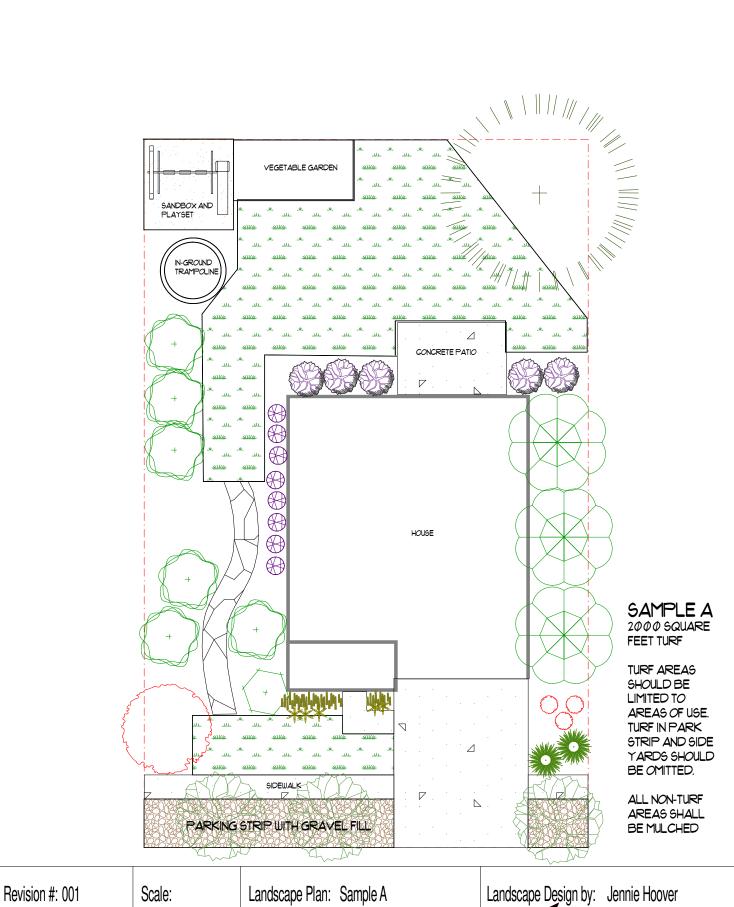
Landscape Design by: Jennie Hoover

Date: 5/22/2017

1/16" = 1'

Pastures at Saddleback Plat 5





Date: 5/22/2017

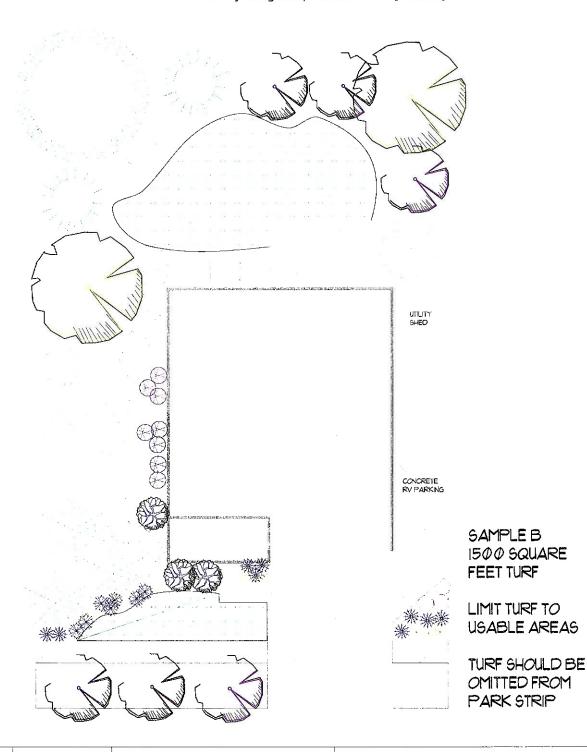
1/16" = 1'

Pastures at Saddleback Plat 5



RESTRICTIVE COVENANTS

Page: 17 of 18 FEE \$40.00 BY CHRISTOPHER F ROBINSON Jerry Houghton, Tooele County County Recorder



Revision #: 001

Date: 5/22/2017

Scale:

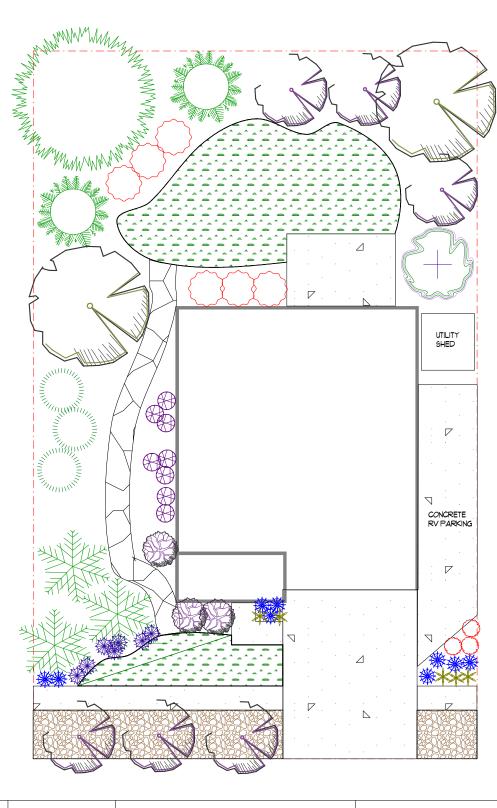
1/16" = 1'

Landscape Plan: Sample B

Pastures at Saddleback Plat 5

Landscape Design by: Jennie Hoover





SAMPLE B 1500 SQUARE FEET TURF

LIMIT TURF TO USABLE AREAS

TURF SHOULD BE OMITTED FROM PARK STRIP

Revision #: 001

Date: 5/22/2017

Scale:

1/16" = 1'

Landscape Plan: Sample B

Pastures at Saddleback Plat 5

Landscape Design by: Jennie Hoover



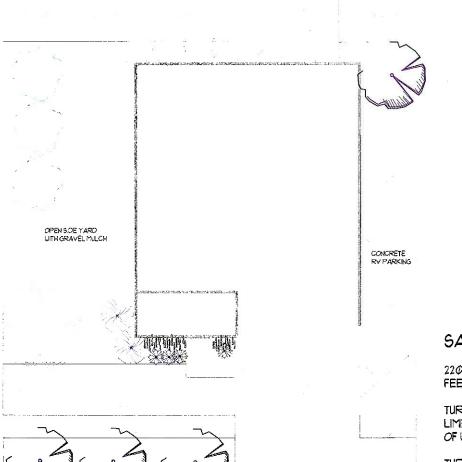
RESTRICTIVE COVENANTS

Page. 18 of 18 FEE \$40.00 BY CHRISTOPHER F ROBINSON

Jerry Houghton, Tooele County County Recorder



VEGETABLE GARDEN



SAMPLE C

2200 SQUARE FEET TURF

TURF SHOULD BE LIMITED TO AREAS OF USE

TURF IN PARK STRIP SHOULD BE OMITTED

Revision #: 001

Scale:

Landscape Plan: Sample C

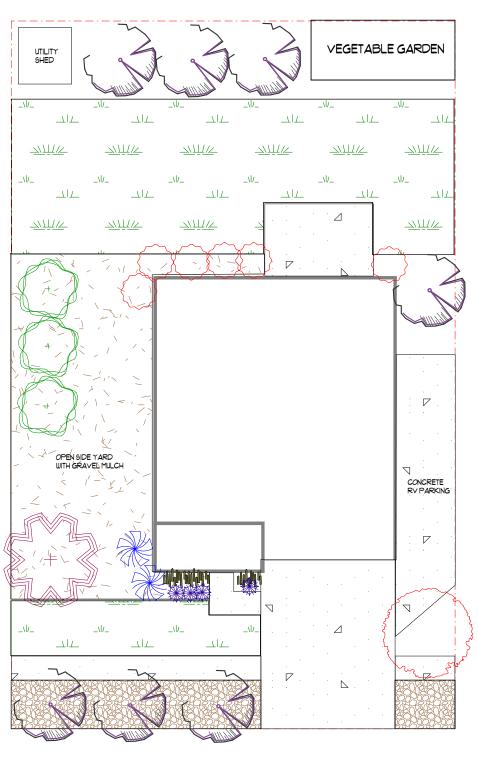
Landscape Design by: Jennie Hoover

Date: 5/22/2017

1/16" = 1'

Pastures at Saddleback Plat 5





SAMPLE C

2200 SQUARE FEET TURF

TURF SHOULD BE LIMITED TO AREAS OF USE

TURF IN PARK STRIP SHOULD BE OMITTED

Revision #: 001

Date: 5/22/2017

Scale:

1/16" = 1'

Landscape Plan: Sample C

Pastures at Saddleback Plat 5

Landscape Design by: Jennie Hoover

