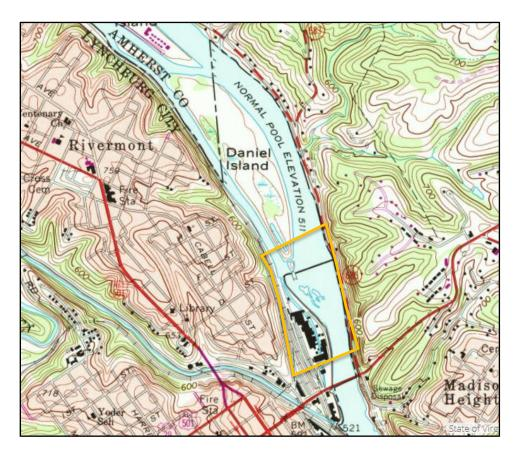
APPENDICES

Appendix A. Preliminary Area of Potential Effect



Lynchburg (1984), 1:24000 Topographic Quadrangle Map (USGS) with preliminary APE in yellow.

Appendix B. Potential Consulting Parties

Tribal

Cultural Resources Specialist, Cherokee Nation
Chief, Tuscarora Indian Nation
Ms. Diane Shields, Monacan Tribe
Tribal Historical Preservation
Officer, Absentee-Shawnee
Tribal Historical Preservation Officer, Eastern Shawnee Tribe of Oklahoma
Tribal Historical Preservation Officer, Shawnee Tribe
Resources Department, Eastern Band of Cherokee Indians
Chief, United Keetoowah Band of Cherokee Indians

Local Government

Bedford County Administration Amherst County Administration City of Lynchburg Administration

Non-governmental

Virginia Canals and Navigations Society
Bedford Historical Society
Lynchburg Museum
Lynchburg Historical Foundation
Amherst Historical Society
Preservation Virginia
Appalachian Trail Conservancy
Big Island Sportsman Club
The James River Association
Friends of the Rivers of Virginia
Coastal Canoeists, Inc.
Trout Unlimited
Virginia Wildlife Federation
American Rivers, Washington, DC Headquarters

American Whitewater
Hydropower Reform Coalition
Izaak Walton League, Virginia Chapter
The Nature Conservancy – VA Field Office
American Canoe Association
Sierra Club, Virginia Chapter
Upper James Scenic Advisory Board

Appendix C. Project Area Photos and Historic Maps



1. Exterior view of the water works canal facing east into Griffin Pipe Company.



2. Exterior view of the water works canal facing north.



3. Exterior view of the water works canal facing southeast.



4. North view on top of the control gate of the water works canal.



5. Interior view of the water works canal facing northwest.




6. Closeup interior view of the water works canal facing northwest.



7. East view of the water works canal from the top of the control gate.



8. Northeast view of the horseshoe-shaped (water works) section of the dam. Note the complete inundation of the small island downstream from the dam.



9. North view of the Scott's Mill Dam from the top of the water works canal.



10. West view of Scott's Mill ruins.



11. South view of Scott's Mill ruins.



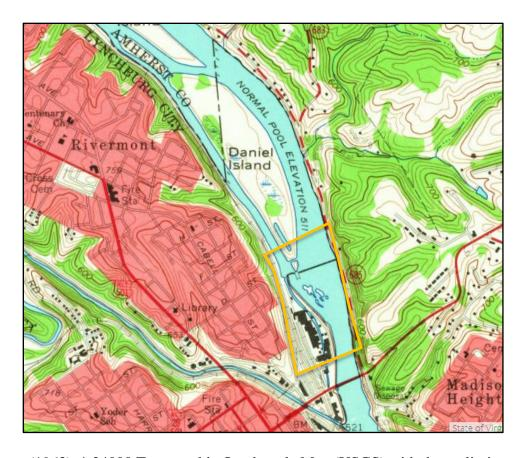
12. Southeast view of Scott's Mill ruins.



13. East view of Scott's Mill ruins.



14. 1864 Gilmer Map with the preliminary APE depicted in yellow. Note the separation between the waterworks canal on the right and the James River and Kanawha Canal guard locks on the left. At that time only the water works section of the dam appears to have been constructed (Library of Congress).



Lynchburg (1963), 1:24000 Topographic Quadrangle Map (USGS) with the preliminary APE depicted in yellow