

This background is from wallpaper roll in Ted Dettling collection at U of Akron

Tour Committee

Larry Turner, Kay Sheldon, Ron & Corinne Petrie, Guy Marentette and Mary Starbuck

Special thanks to Honorary CSO Member/Trustee **Terry K. Woods**, author of <u>Twenty Five Miles to Nowhere and</u> **Stephen Titchenal** for his generosity and expertise
Railsandtrails.com

Irv Oslin for his unique perspective of 6-Mile Dam and environs

Michael Greenlee/ODNR – Our guide at 6-Mile Dam and
banquet speaker

Robert Hawk and Bryan Muroski/USACE at Mohawk


And our local contacts have been so welcoming!

Brenda and Dale Davis – Walhonding Valley Historical Society

The Huff family -Warsaw

BJ and Ray McFadden- Newcomerstown

Lynda Daniel and Stacie Stein - Roscoe Village



What is MWCD?

The Muskingum Watershed Conservancy District (MWCD) is a political subdivision of the State of Ohio organized in 1933 to develop and implement a plan to reduce the effects of flooding and conserve water for beneficial public uses under Ohio Revised Code Chapter 6101 (commonly called the Conservancy Act)

The MWCD mission statement reads as follows: Responsible stewards dedicated to providing the benefits of flood reduction, conservation and recreation in the Muskingum River Watershed.

The Muskingum Watershed covers more than 8,000 square miles, and includes the area that drains into the Muskingum River and its tributories, a system of 16 dams and 12 reservoirs provide flood reduction and water conservation benefits for the property owners and residents of the region.

The MWCD is the largest conservancy district in the State of Ohio and has been credited by the federal government with saving an estimated \$10.7 billion worth of potential damage from flooding since its original construction in the 1930s.

In partnership with the U.S. Army Corps of Engineers, (USACE) the MWCD manages the reservoir areas behind the dams for construction and recreation while USACE operates the dams for flood control. The MWCD also owns and operates a flood control system in its Chippewa Subdistrict i Medina and Wayne counties.

The MWCD political jurisdiction includes all or portions of the following 18 county area: Ashland, Belmont, Carroll, Coshocto Guernsey, Holmes, Harrison, Knox, Licking Morgan, Muskingum, Noble, Richland, Stark, Summit, Tuscarawas, Wayne and Washington.

Online reservations

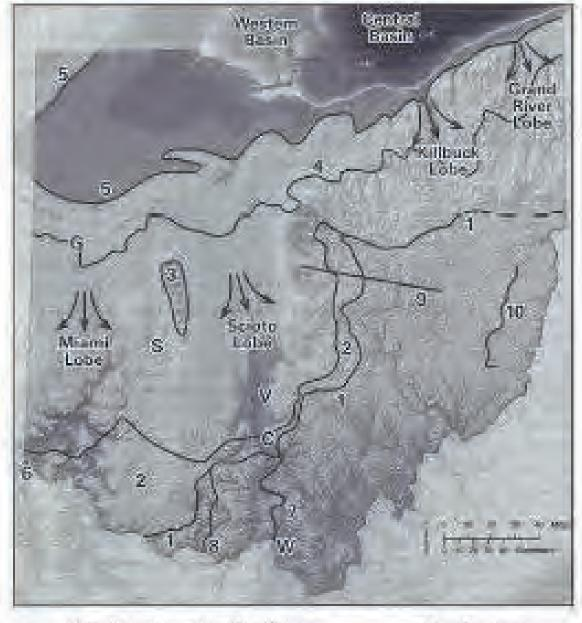
are available by visiting www.mwcd.org or calling 1-855-U-CAMP-OH (822-6764)

for detailed park information, facilities chart and location map.

Or call MWCD main office at



1319 Third Street NW • PO Box 349 New Philadelphia, OH 44663-0349



Direction of ice flow in glacial lobes

C - Chillipothe

G = Grand Lake St. Marys

S - Springfield

V = Circleville W = Wheelersbur A copy of this ODNR Shaded Elevation map is in your tour materials.....

Note #9 - one of Ohio's more striking topographic features.....Coshocton Fracture Zone....along which the Walhonding flows.

9 Surface lineament-A west-northwesttrending lineament (a linear topographic feature on the Earth's surface) across eastcentral Ohio is distinctly visible on the map. The Walhonding River and a portion of the Muskingum River flow in portions of this linear topographic depression. Although poorly understood, this feature, which is referred to as the Coshocton Fracture Zone, has been attributed to fractures in the surface bedrock that are possibly related to faults present deeper in the subsurface.

Source: railsandtrails.com Created and maintained by Stephen Titchenal An invaluable site that continues to expand.



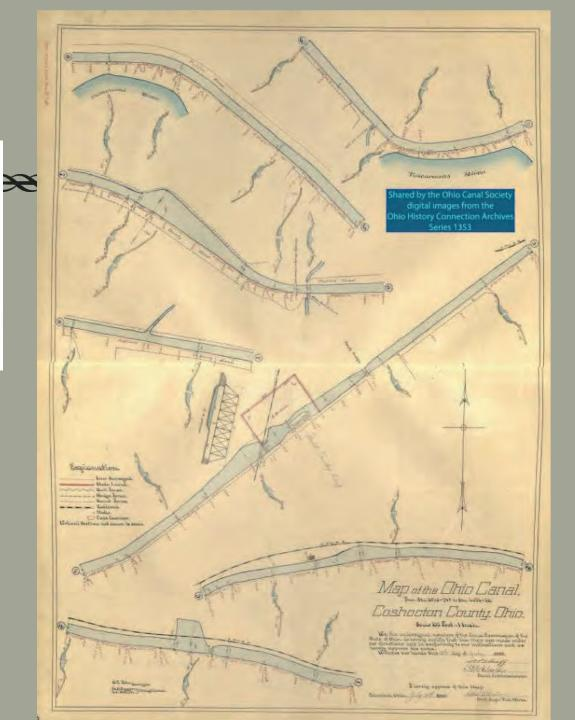
What's New on RailsandTrails.com

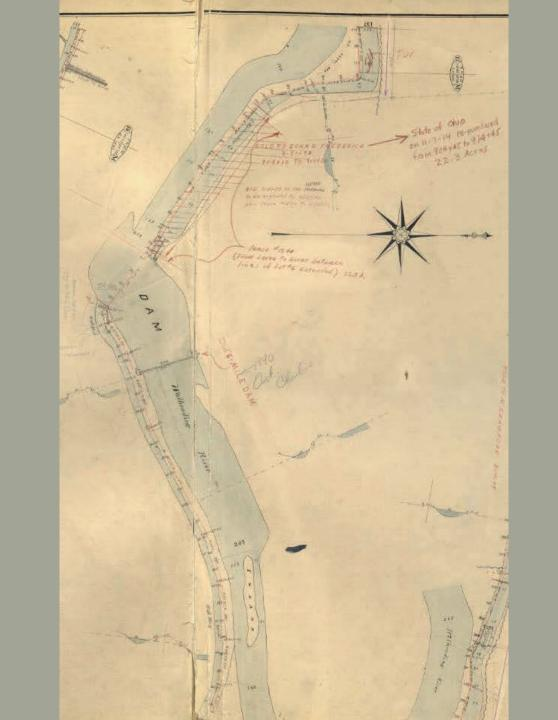
April 2018

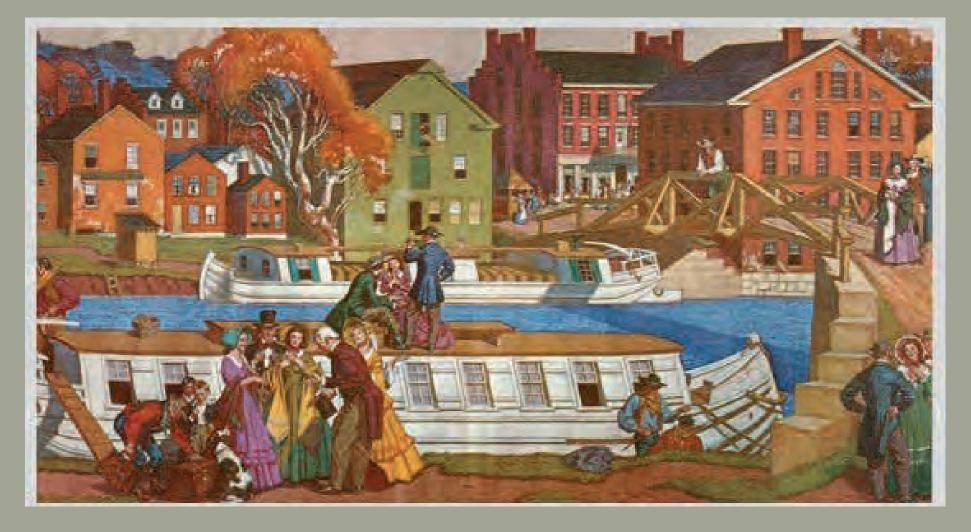
• Summering on the Lackawanna - 1895 DL&W Route & Connection Map

March 2018

- March 24 Presentation at the Cleveland Public Library: Historic Railroad Maps of Ohio
- Tracing the Walhonding Canal and the O&E Canal east of Roscoe [Coshocton] (Ohio Canal Society Spring Tour)
- New web address for ESRI interactive Cleveland Historic Maps http://esriurl.com/cleveland
- W&LE 1893 Public Timetable
- Connotton Valley Railway 1881







This is a partial view the Canal Days Mural in the lobby of the main office of the Coshocton National Bank. It depicts the Roscoe area of Coshocton in the 1850's and was commissioned for Coshocton's Sesquicentennial in 1961. This masterpiece is the last major work of Dean Cornwell, N.A. Inspired the Montgomerys....



Ted·presided·at·the· mural·at·bank·in·Coshoc

Vol. XXIX, No. 3

Dedicated to Historic Canal Research, Pres



Findley at Lock 14

Here's some good advice from the first CSO president (taken from article he wrote called 'Trails of the Ohio Canals' published in 1961 summer edition of Landmarks/Franklin County Historical Society)

The next time you drive along the old weed-grown ditch, slow your automobile down to four miles an hour (if your speedometer will register that slow) and get an idea how early Ohio jogged along. You will find that you are seeing things that you miss at high speeds and you will perhaps begin to realize that early Ohioans must have been pretty rugged individuals to build a great State with what they had at hand. They sure jogged along-but they made time! And the history books don't forget what they accomplished.

First President of the CSO Ted Findley presided at the unveiling of the Coshocton mural.....








Roscoe Village Warehouse before and after. Other images of Roscoe later in tour preview.....




This Toll House, which once stood alongside the Ohio-Erie Canal in Roscoe, later became the first building restored for what has become Historic Roscoe Village. (Photo: Ken Smailes/Submitted)



Roscoe Toll House before and after. This was the first building Montgomerys restored. Photo credits: See photos.


HEADING TO
NEWCOMERSTOWN via
Canal Lewisville.....





Two views of O & E Lock 22s (aka Sudyam's Lock or Bread and Milk Lock). Image on left from U of Akron archives, Louis Baus collection, 1890s. Image on right from CSO tour 1990's, photo credit Larry Turner. The lock had long ago become a wall....



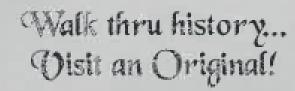


Images from CSO tour book showing Lock 21 the and Now ('now' = 2000)









TEMPERANCE TAVERN

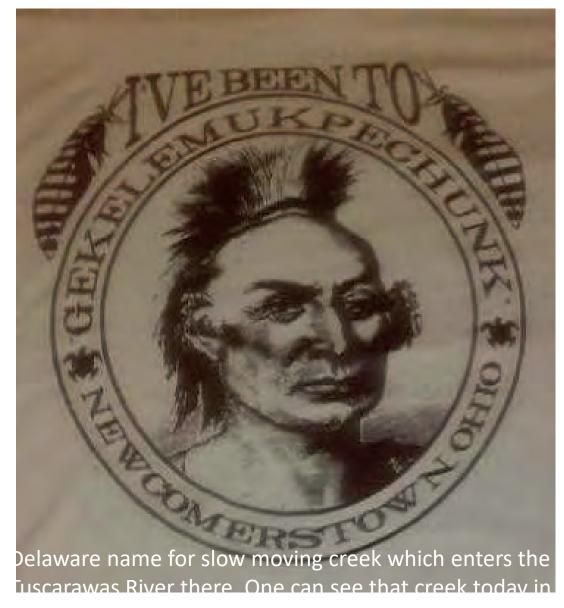
OHIO CANAL & STAGECOACH STOPOVER

MUSEUM


Newcomerstown, Ohio



Built 1841



and near central Newcomerstown.







HEADING TO ORANGE (aka--or formerly known as--Evansburg)



Orange Feed Mill recycled by Mad Marshall Jacobs to build Monticello II. Photo credit Barbara Rehard Dedics OHGenWeb circa 1964. Jacobs built it over 2 yrs in old Wright Bottling Works in Coshocton.



Mad Marshall Jacobs and friend, Photo from 'I Remember Roscoe' by Hull. Circa 1975



wide and 25 tons.



Two views of a party boat from Methodist Episcopal Sunday School in Newcomerstown in Orange on July 4, 1885. Images copied from Boone Triplett's Ohio and Erie Canal book.



This photograph is believed to depict an outing of the Methodist Episcopal Sunday school of Newcomerstown on the excursion boat Akron, owned by Frank Lyons. The date is July 4, 1885,

Ted Findley's Camp AW-GO-ON, on the banks of the Ohio & Eric Canal, Orange, Ohio.


ACS INAUGURATES CANAL BUFFS HONOR ROLL



Camp Aw-Go-On, on the Ohio & Erie Canal near Orange, Ohio. Ted Findley's hideaway, and the headquarters of the Tri-State Explorers Club.

Two seasons across the years at Camp Aw-Go-On. Images taken from CSO Towpaths

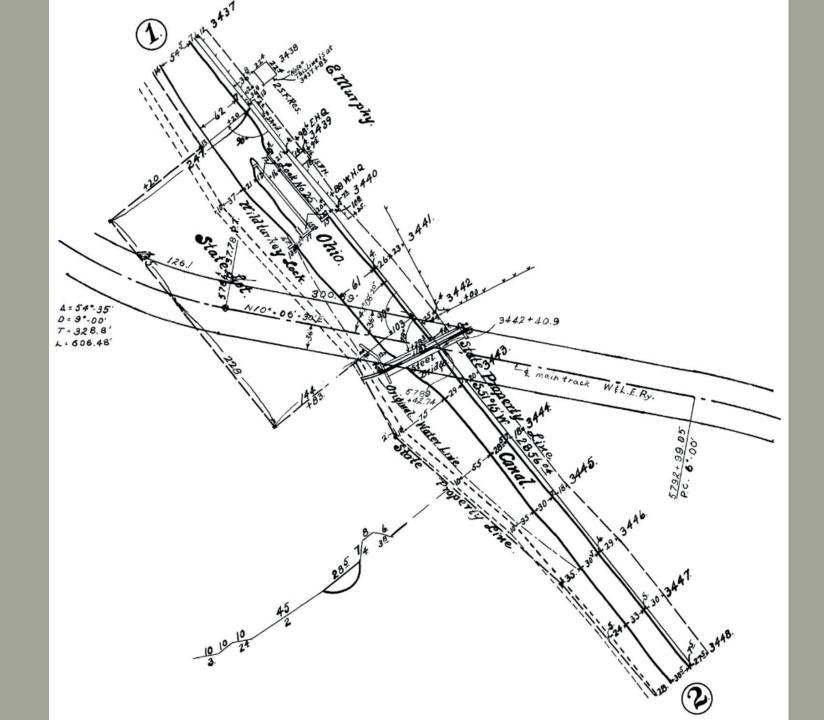







This and MORE available on railsandtrails.com

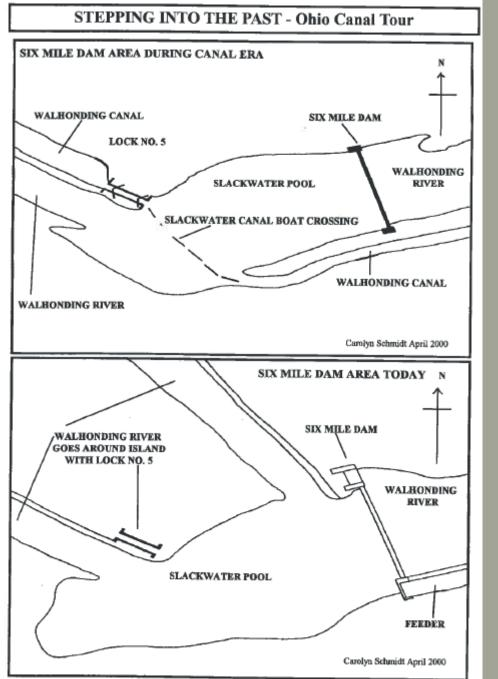
O&E Canal 1921 tracing (ODNR)







This was taken a few days ago. Photo credit: Irv Osl



Maps used in CSO Tour year 2000 Adapted from Terry K. Woods



Walhonding 6-Mile Dam. Jan 1965. Per Terry Woods: "This photo was taken probably from a boat, just above the dam looking downstream. The gray structure to the right and extending to the left of the photo is the concrete protection wall erected in 1909 after the previous earthen protection embankment was swept away in high water. The entrance to the old Hydro Race is between the dark and light concrete. You can see the crest of the dam in the photo. The canal was still watered down to Hosfelt's Wasteway when this photo was taken. Lock 4 (a guard lock) is about 3/8 of a mile downstream from this point. (Photo credit Unknown.

A report to the Canal Society of Ohio

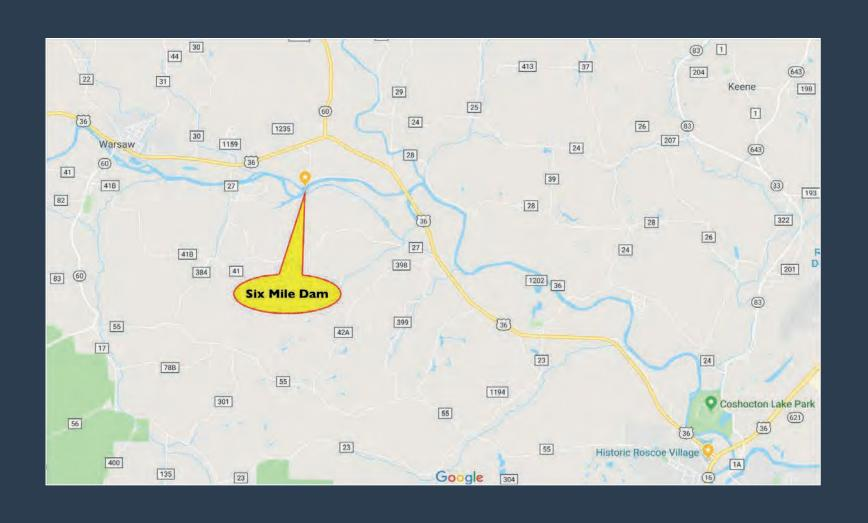
Irv Oslin — April 2018

Six Mile Mystery




An Island 'Locked' in Time

Where Is Six Mile Dam?



A Canoe Bum's Perspective




Island and Dam — 1994



A nice place to visit, but ...



A Portage Purgatory




The takeout at Six Mile Dam

Piece of cake.

Just drag the
canoes up there
and carry them
through the
campground.

Discovering an Enchanted Island




Unusual Flora



Discovering Lock 5




Lock Wall




The Lock to the River


This photo was taken from what appears to be an elevated roadbed that runs almost the length of the island.



Was there more?



Six Mile Dam Today




Man-Made Island?



Repurposed Dam



Water Inlet Mechanism?






Survey Marker Atop the Wall




Six Mile Mystery

An Island Lost in Time?


Paradise Lost?



Ultimately, the River Will Decide









Mohawk Dam on the Walhonding River in Coshocton County, Ohio, USA during the January 2005 flood. Photo credit USACE

If there is time, drive past Darling's Run Culvert. If not, next slide.....

Next stop – Warsaw for lunch and museum tour



WARSAW

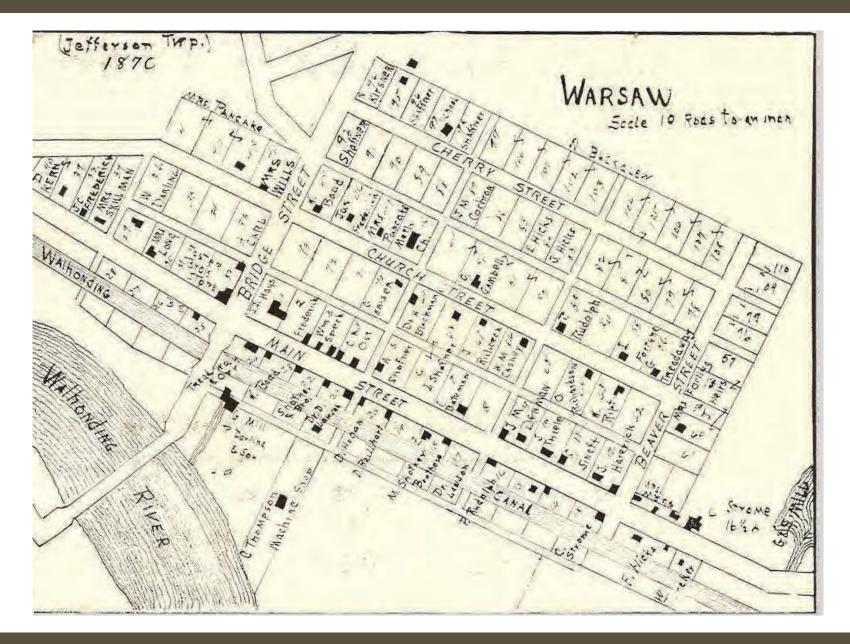


IN 1800, PRESIDENT JOHN ADAMS GRANTED 4,000 ACRES IN THE WALHONDING VALLEY TO WILLIAM SIMMONS FOR HIS SERVICE TO THE UNITED STATES OF AMERICA AS A COLONEL DURING THE REVOLUTION, AND FOR BEING ONE OF FIVE MEN APPOINTED BY PRESIDENT GEORGE WASHINGTON TO RUN THE FIRST UNITED STATES TREASURY.

WILLIAM SIMMONS' DAUGHTER, JOSEPHINE, MARRIED WILLIAM CARHART. HE WAS A GENERAL DURING THE WAR OF 1812 AND INSTRUMENTAL IN THE ORGANIZATION OF THE OHIO MILITIA. THEY CHOSE COSHOCTON COUNTY FOR THEIR FIRST HOME, BUILDING WHAT WAS CONSIDERED THE FIRST STRUCTURE AT THE PRESENT-DAY SITE OF WARSAW.

IN NOVEMBER 1834, WILLIAM CARHART FOUNDED WARSAW BY PLATTING 32 LOTS ON HIS HOMESTEAD, A PORTION OF THE ORIGINAL SIMMONS LAND GRANT.

MEANWHILE, IN POLAND, A GROUP OF YOUNG NON-COMMISSIONED OFFICERS AT THE MILITARY ACADEMY RALLIED THE CITIZENS IN A NOVEMBER REVOLT AGAINST THE ARBITRARY RULE OF RUSSIA. ALTHOUGH THAT STRUGGLE FOR FREEDOM WAS NOT ACHIEVED FOR ANOTHER 85 YEARS ... IT GAVE RISE TO THE NAMING OF WARSAW, COSHOCTON COUNTY, OHIO, IN HONOR OF THE POLISH CAPITAL.



Warsaw map circa 1870 Jefferson Township Public Domain accessed on OHGenWeb

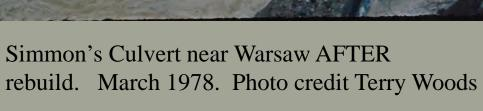
Many thanks to Brenda and Dale Dean from the Walhonding Valley Historical Society. ety!











Simmon's Culvert near Warsaw PRIOR to rebuild. 1970s. Photo credit Terry Woods

Back on the bus around 1:30 pm Mike Morthorst will share about roads in general and US 36 in particular after lunch, on the way to see Crooked Run Culvert.....



Crooked Run Culvert facing east. March 1978. Photo credit Terry Woods

Crooked Run Culvert facing east. Feb 2018 Photo credit: CSO





Return to Roscoe






Canals are serious business as evidence by briefcase! Photo from Coshocton Sesquicentennial magazine. 1961




FIGURE 28.—Triple Locks, Coshorton, January 1998 photo.

Replacement footbridge completed in 1976 by Benton Bridge Company of Wooster, OH. 326 feet long and 12 ft wide. Abutments remain, but stone piers had fallen/were removed.

O & E Walhonding Aqueduct ca 1880s photo credit UofA Louis Baus Collection To quote Frank Gieck "...annual spring chore to replace rotted timber and rusted bolts..."



O & E Walhonding Aqueduct Repair crew ca 1880s Photo credit Univ of Akron Louis Baus collection



Our Saturday Adventure!

Bus will be open for boarding at 7:30am. We depart at 8:00 am. LOCATION: Coshocton Inn and Suites.


PLEASE bring water or other liquids you will need during the day.
Sturdy shoes and hiking sticks as needed.

Any volunteers to write tour highlights for CSO newsletters?

Sunday – Optional tour led by local historian Alice Hoover
Caldersburg Cemetery

Mark your calendars for <u>UPCOMING events</u> – *See website for more.....**July 14, 2018 Trustee Meeting and Mini-Tour in Pennsylvania
*Oct. 19-21, 2018 Canal Society of Ohio Fall Tour in Portage Lakes

Slides of other features we don't have access to......



TWoods Walhonding Lock 6 right wall looking down canal April 1977

Walhonding Lock 8 aka Frasey's Date unknown. Figure Ted Findley? Photo cred: UofAkron Ted Dettling collection





Lock 8 and Ted Kasper 1978

Lock 8 and Larry Turner 2018



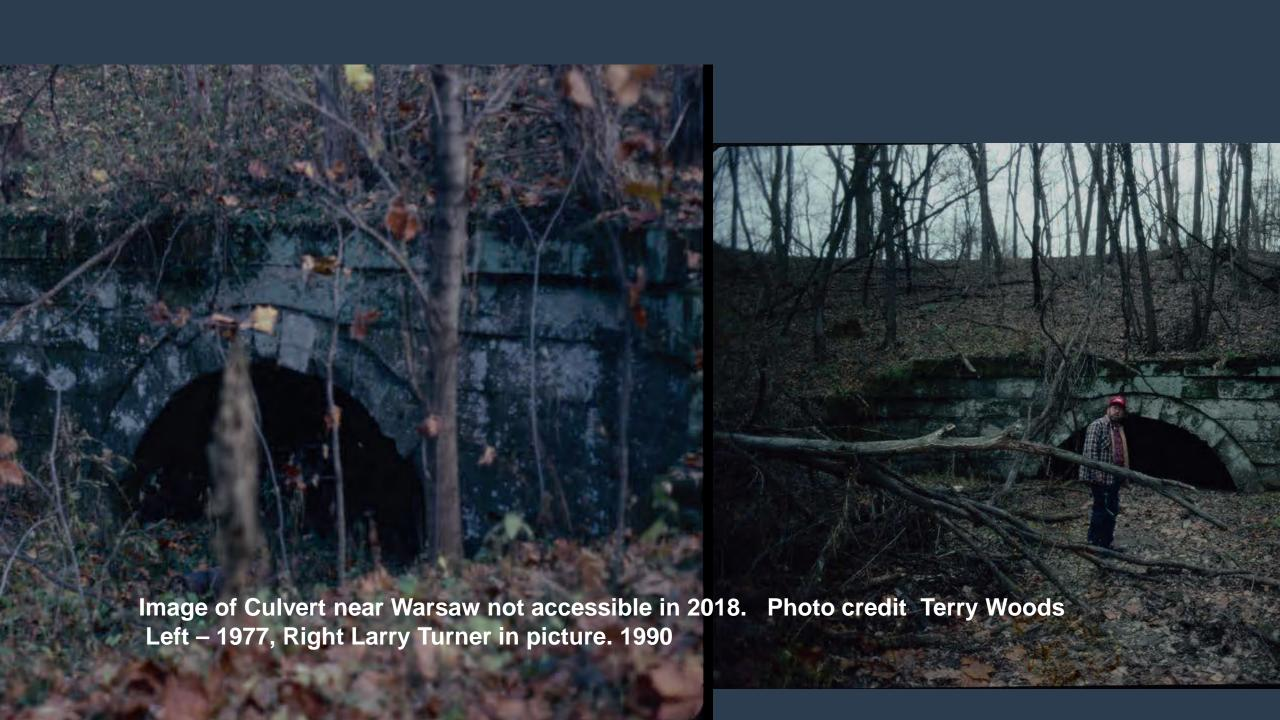
















Mother Nye and Pearl Nye



Pearl Nye at Camp Charming built upon Lock 26 O & E. Source: Summit Memory? Note in distance: RR bridge still up, and Lee Mill standing







