## Land for Sale

The UP land for sale is in Ontonagon County in two connecting parcels. They are in Township 49N, Range 38W:

Parcel 1: 120 Acres Section 18 SE 1/4 of NW 1/4 and E 1/2 of SW 1/4

Parcel 2: 40 Acres Section 19 NE 1/4 of NW 1/4.

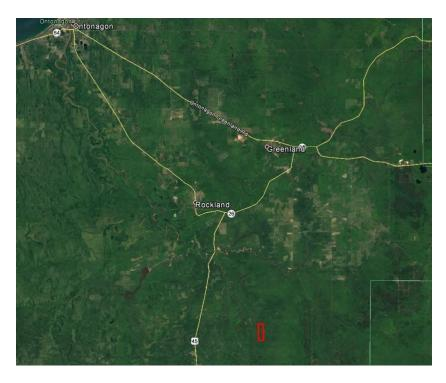
Stannard Township FR 850 Mass City, MI 49948

Ottawa National Forest Ontonagon Ranger District 1209 Rockland Road Ontonagon, MI 49953

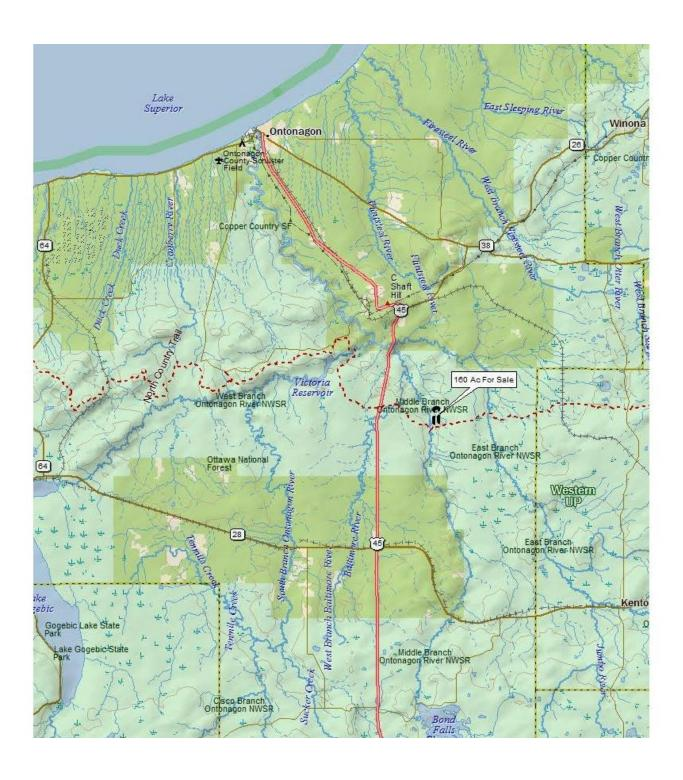
Recreational Land Ten miles out in the woods. No utilities within miles of this area, used mostly for hunting.

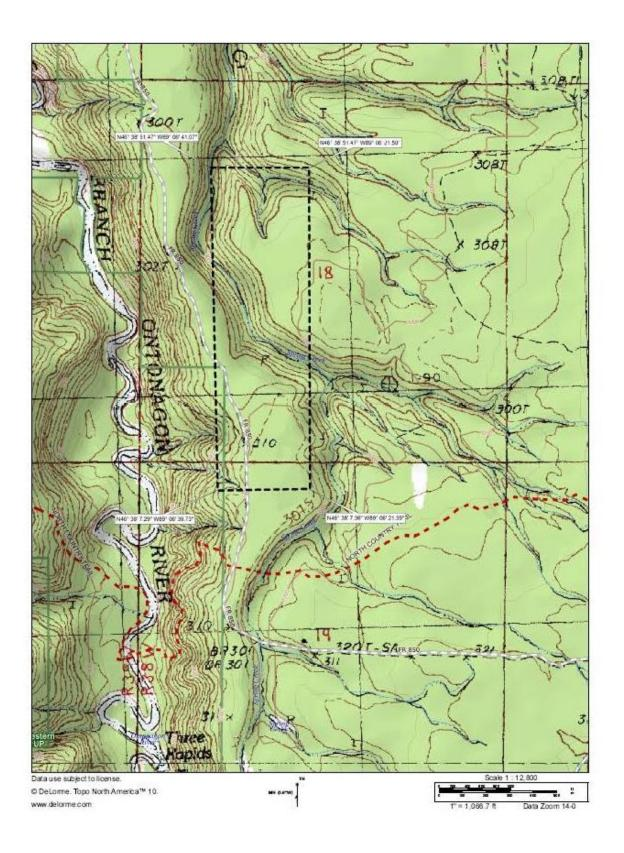
Recreation forestland in Stannard Township just East of Middle Branch Ontonagon River and just North of North Country Trail. Not near a public road. Travel in 4WD on dirt forest road to reach edge of property then use 4-wheeler or walk within the property. Land is currently used for public hunting.

PIN 11-800-019-20-2008 S18-T49N-R38W (120 Ac) PIN 11-800-020-00-2008 S19-T49N-R38W (40 Ac) Land is for public use right now, could be used privately. Also could be split for some private and some public use.










## DNR

## COMMERCIAL FOREST PROGRAM LANDS

T49N-R38W Ontonagon County

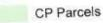


Map Legend

Sections



Water



Commercial Forest (CF) information comes from the Department of Natural Resources (DNR) CF Program database. Information displayed on this map is intended for general planning purposes only. Specific identification of CF Program lands should be verified by contacting the DNR.

