

FOR SALE or RENT 47-55 58 STREET, WOODSIDE, NY, 11377 (Block# 2318 Lot# 9)


Btw: Queens Blvd & BQE (Laurel Hill Blvd) Walking distance to the Roosevelt Ave Subway

\$7,850,000

PROPERTY VIDEO: https://youtu.be/aK_Xn9cPKjU (Highlight link and open in new window)

Description: Woodside/Queens 2 STORY fully Detached 20,000 Sq.Ft BLOCK THRU Warehouse, with 2 loading docks, 1 drive-in entrance and 3 regular door entrances. Building has 1,000 Amps power, and an electric lift from the lower level to the upper level. There is nearly 5,000 SF of parking. A unique property, in a fabulous location, minutes from Manhattan, Brooklyn, Bronx & Long Island. Walk 5 blocks to Roosevelt Ave subway.

IDEAL USE: Warehouse- manufacturing-religious-school-retail-headquarters-food-gym-etc.



The asking price for the property was based on the information obtained from sources we deem reliable. Because Re/Max Team cannot guarantee this information, we suggest that the purchaser(s) do their own independent study on this property pertaining to size, zoning analysis, etc.,



47-55 58 St Overview

Address		Building	
Primary address	4755 58th St	Building class	All Parking Garages (G1)
Zip code	11377	Building sqft	20,000
Neighborhood	Woodside	Building dimensions	125.44 ft x 144 ft
Borough	Queens	Buildings on lot	1
Block & lot	02318-0009	Stories	1
		Ceiling Height 1st floor Ceiling Height lower Level	13 fee 11 fee
		Structure type	Short term parking
		Construction type	Masonry
		Grade	C
		Use	
Property Taxes		Commercial units	1
Tax class	4	Garage sqft	20,000
Property tax	\$69,816	The last	
Lot		Floor Area Ratio (FAR)	
Lot sqft	14,250	Via di Britis	4.20
Lot dimensions (irregular)	125 ft x 144 ft	Residential FAR	1.25
Ground elevation	116 ft	Facility FAR FAR as built	4.54
Corner lot	No	Allowed usable floor area	1.61 17,812
			22,942
Zoning		Usable floor area as built Unused FAR	-5,130
Zoning districts	R5		
Zoning map	9d		

The asking price for the property was based on the information obtained from sources we deem reliable. Because Re/Max Team cannot guarantee this information, we suggest that the purchaser(s) do their own independent study on this property pertaining to size, zoning analysis, etc.,

DEPARTMENT OF BUILDINGS

BOROUGH OF QUEENS , THE CITY OF NEW YORK

Na 9 136576

Date 9-9-60

CERTIFICATE OF OCCUPANCY

(Standard form adopted by the Board of Standards and Appeals and issued pursuant to Section 646 of the New York Charter, and Sections C.26-181.0 to C26-187.0 inclusive Administrative Code 2.1.3.1, to 2.1.3.7,

This certificate supersedes C. O. No.

To the owner or owners of the building or premises:

THIS CERTIFIES that the new THORE delice building premises located at 47-55 - 58 St., E/S., 163.44' N/O. 48 Ave.

Block 2318 Let 9

of the building code and all other laws and ordinances, and of the rules and specifications, and to the requirements and Appents, applicable to a building of its class and kind at the time the permit was issued; and CERTIFIES FURTHER that, any provisions of Section 646F of the New York Charter have been complied with as cartified by a report of the Fire Commissioner to the Borough Superintendent.

N.B. OCKAN No.- N.B. 2101/59

Construction classification Non-Fire

Occupancy classification— Commercial . Height 1 & Bant. stories, 17-6 feet.

Date of completion— 9-8-60

Use District.

C Area 11 . Height Zone at time of issuance of permit

This certificate is issued subject to the limitations hereinafter specified and to the following resolutions of the Board of Standards and Appeals: (Colorer motion to be insent here)

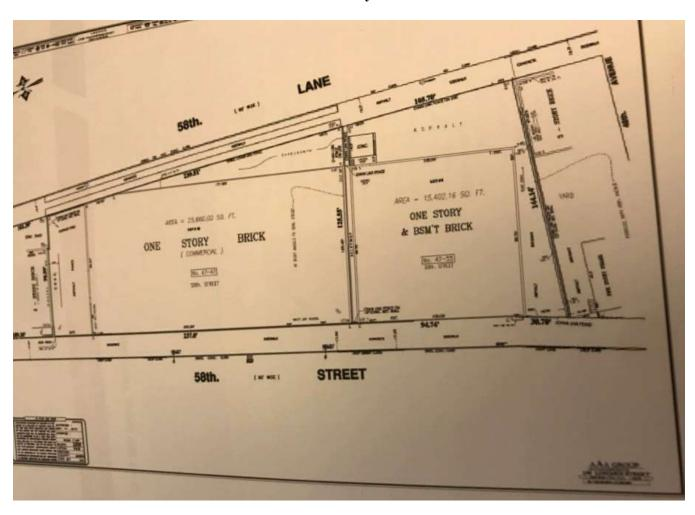
PERMISSIBLE USE AND OCCUPANCY

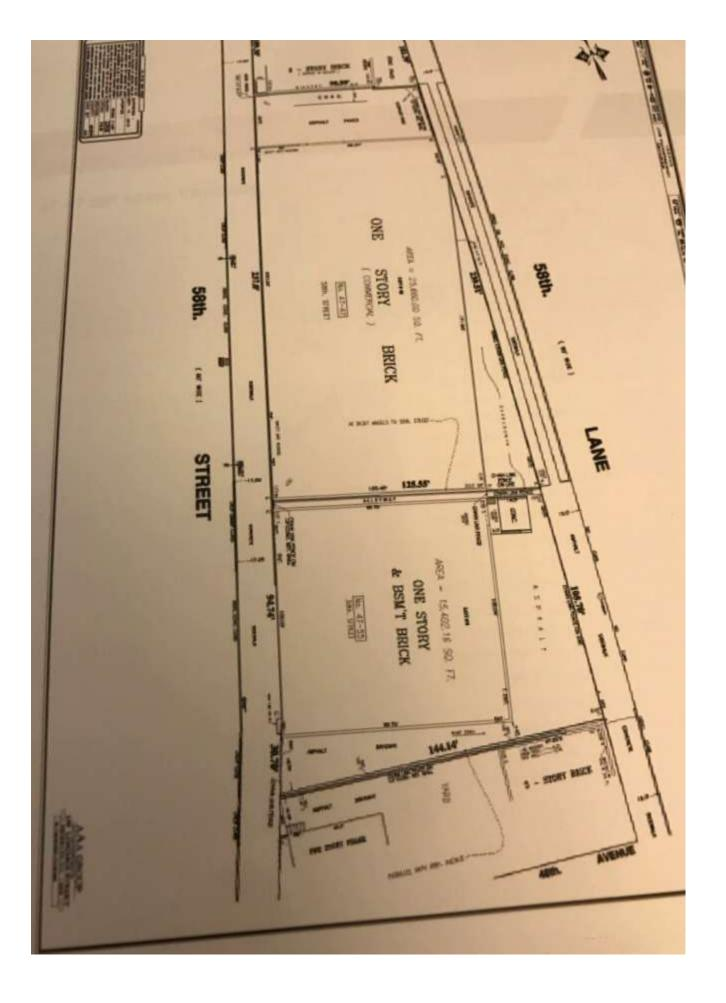
STORY Lin per Sq. Vi	LIVE LOADS	PERSONS ACCOMMODATED		CATAGOM	
	Lin. per Sq. Yt.	MALE	PRMALE	TOTAL	USE
asement	On gr.	5	5	10	Pactory, Warehouse, Shipping & Distribution.
1	120	20	5	25	Factory, Warehouse, Shipping, Distribution & Offices.
					Parking, loading & Unloading Space Plot - 144.14' x 105.70' x 125.5' x 94.74' & 30.70.
,					NOTE: MANUFACTURING LIMITED TO ANY FACTORY USE NOT PROHIBITED I ART. 2, SEC. 4 OF THE ZONING RESOLUTION.
					0.000

CERTIFICATE WILL BE NULL AND VOID IF ALTERED IN ANY MANNER OR ADDITIONS ARE MADE THERETO. (Page 1)




Survey







360 AERIAL VIEW





58th Street Front View



58th Lane View





58 Street North to South side View



58TH Street Roosevelt Ave subway distance view





North to South View




South to North View





South to North View of the driveway







OVERHEAD DOOR and Ramp From 58th STREET entrance







1st floor







1st floor Panoramic views











1st floor Bathroom

Lower Level Bathroom



1st floor Bathroom













Freight Lift between 1st Floor and Lower level





Lower Level Panoramic view











MODERN BOILER



Updated ELECTRIC (1,000 AMPS)

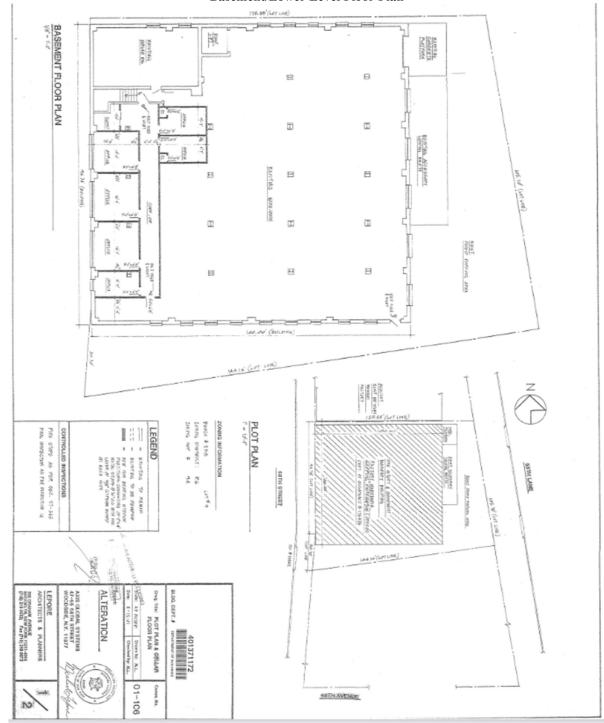


GAS LINES






Basement/Lower Level Floor Plan



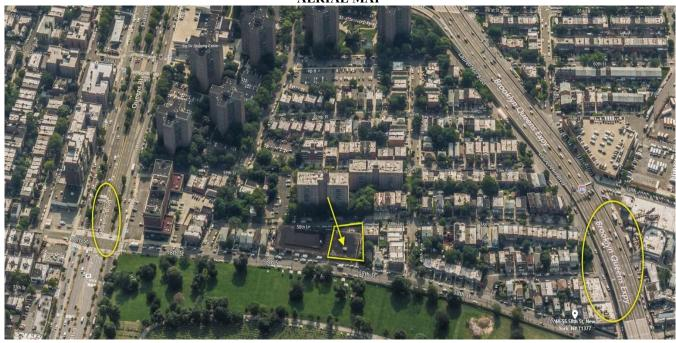


First Floor Plan

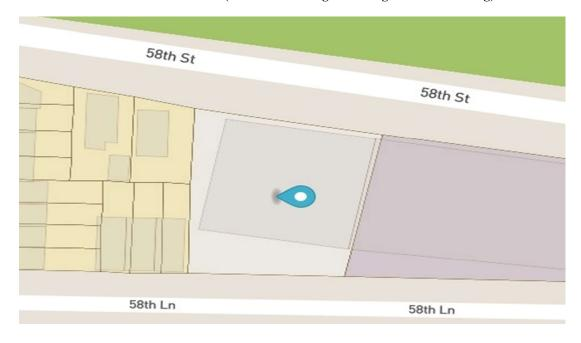




AERIAL MAP

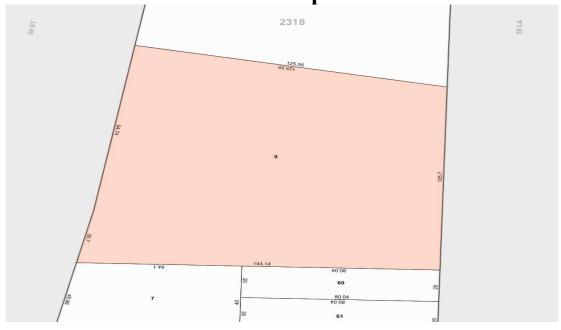


BUILDING OUTLINE (Windows 360 degree through-out the building)





Tax Maps







MAP OF AREA

