

Victor Weinberger 917-806-7040 (cell) or 866-308-6699 (Toll Free Office)

Website: <a href="www.VictorWeinberger.com">www.VictorWeinberger.com</a> E-Mail: <a href="www.VictorWeinberger.com">Victor@VictorWeinberger.com</a>

94-30 Albert Road, Ozone Park, NY., 11417 (Block 11545.... Lots 35)

For Sale: Builder or User Live and Work opportunity

- \* Can have an additional home on the Lot Next to the existing home
- \* Lot is on the border of Howard Beach-Lindenwood-Ozone Park
  - \* Located 2 blocks from Cross Bay Blvd & North Conduit Exit
- \* Rear Garage has Certificate of Occupancy for Auto Repair Shop \* ZONING: R4 (F.A.R. = .9)
- \* Possibly infill with huge houses surrounding the subject property.
- \* You can build 2nd house without demolishing the existing house.
- \* The existing 1,200 SF House can be expanded into a larger home or just transfer the air rights to the new home.

**Lot Size: 50 x 100** 

Video can be seen at: https://youtu.be/x6Q0\_VOqtAk \$935,000

Price Reduced too: \$875,000



The asking price for the property was based on the information given to us by the owner(s) of the property and obtained from sources we deem reliable. Because Re/Max Team cannot guarantee this information, we suggest that the purchaser(s) do their own independent study pertaining to size, zoning analysis, as well as, the proper buildable square footage allowed on these properties.

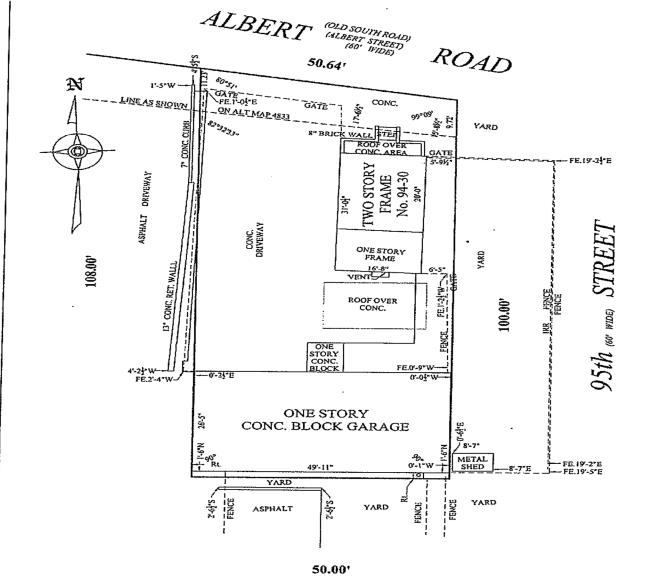


## 94-30 Albert Road Overview

Address		Building	
Primary address Zip code Borough Block & lot Sanborn map Tax map Owner Name Address Purchase date Purchase price	9430 Albert Rd 11417 Queens 11545-0035 418 035 45004	Building class  Building sqft  Building dimensions  Year built  Stories  Has garage  Certificates of Occupancy  Style  Construction type  Exterior wall  Exterior condition  Use	Two Stories Detached (Small or Moderate Size, With or Without Attic) (A1) 1,248 26 ft x 24 ft 1840 2 Yes Old Style Frame Aluminum/Vinyl Low Average
Tax class Tax assessor's market value Projected tax assessor's market value	1 \$601,000 \$534,000	Residential units Residential sqft Average residential unit size Lot	1 1,248 1,248
Current tax bill Projected tax bill Neighborhood	\$3,784 \$3,813	Lot sqft Lot shape Lot dimensions	5,000 Regular 50.42 ft x 100 ft
Neighborhood Community district Closest police station	Ozone Park 10 0.84 Miles -	Corner lot Buildings on lot Zoning	SW 1
Closest fire station School district number Census tract Hazards & Environment	0.85 Miles - 27	Zoning districts Zoning map Floor Area Ratio (FAR)	R4 <u>18b</u>
Toxic site on this property Neighboring toxic sites	No No	Residential FAR Facility FAR FAR as built Allowed usable floor area Usable floor area as built	0.9 2 0.25 4,500 1,250



### **SURVEY**



Note:
This survey is intended to be used for Title purposes only and is subject in whatever a more complete title search may reveal.
It is not to be used to locate new construction.
Unauthorized afteration or addition to a survey map bearing a licensed land Surveyor's seal is a violation of section 7209, subdivision 2, of the New York State Education Law.

TITLE NO: CLC 81803Q

#### CERTIFIED TO:

Class Abstract Services, Inc. Old Republic National Title Insurance Company Arbo Realty Holdings, LLC ROBERT MECABE, HIS SUCCESSORS AND/OR ASSIGNS AS THEIE INTERESTS MAY APPEAR

**BLOCK 11545** LOT 35 BOROUGH OF QUEENS

STATE OF NEW YORK

Surveyed: June 15, 2016

#### Carlyle Ian Douglas

Licensed Land Surveyor 206 Lenox Road Brooklyn, NY 11226 Tel: (718) 469-3034

Fax: (718) 462-6125

NEW YORK LICENSE No. 050438

**CERTIFICATE OF OCCUPANCY (for the rear garage)** Form 54-C (Rev. 4/62)-80M-601036(62) 114 DEPARTMENT OF BUILDINGS BOROUGH OF , THE CITY OF NEW YORK **QUEENS** Tananas Tanasijoso sva Esu Sestambo o Date 2/20/73 CERTIFICATE OF OCCUPANCY NO CHANGES OF USE OR OCCUPANCY NOT CONSISTENT WITH THIS CERTIFICATE BE MADE UNLESS FIRST APPROVED BY THE BOROUGH SUPERINTENDENT This certificate supersedes C. O. No. THIS CERTIFIES that the new altered existing building premises located at 94-30 Albert Road Block 11545
That the zoning lot and premises above referred to are situated, bounded and described as follows: Block 11545 Lot BEGINNING at a point on the side of South Albert Road distant Mapped Zoro icet Wost from the corner formed by the intersection of 95th Street Albert Road \_\_\_\_feet; thence . running thence S. 100 N. 108.05 feet; thence thence . running thence to the point or place of beginning, conforms substantially to the approved plans and specifications, and to the requirements of the Building Code, the Zoning Resolution and all other laws and ordinances, and of the rules of the Board of Standards and Appeals, applicable to a building of its class and kind at the time the permit was issued; and CERTIFIES FURTHER that, any provisions of Section 646F of the New York Charter have been complied with as certified by a report of the Fire Commissioner to the Borough Superintendent. NER EKAlt. No.-ALT. 5/72 Construction classification-Non-fireproof Occupancy classification— . Height Comm. stories, 16 Date of completion— . Located in 1/30/73 Zoning District. B-I at time of issuance of permit. This certificate is issued subject to the limitations hereinafter specined and to the following resolutions of the Board of Standards and Appeals: (Calendar numbers to be inserted here) and The City Planning Commission: PERMISSIBLE USE AND OCCUPANCY Off-Street Parking Spaces ... Off-Street Loading Berths LIVE LOADS PERSONS STYNRY ACCOMMODATED Lbs. per Sq. Ft. lst 5 On Ground Automobile Repair Shop (UG 16) MI PERFORMANCE STANDARDS ARE TO BE COMPLIED WITH.

PHIS CERTIFICATE OF OCCUPANTION AND SE POSTED

WITHIN THE DUBLISS OF SE

OF THE DEPARTMENT PAGE

OFFICE COPY—DEPARTMENT OF BEILDINGS

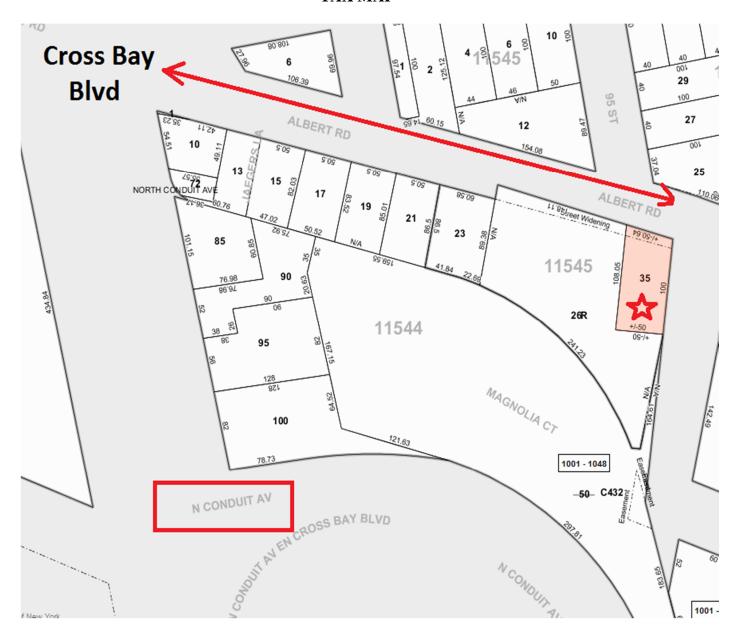
4. Long Signer

Brough Superintendent

& Bellom

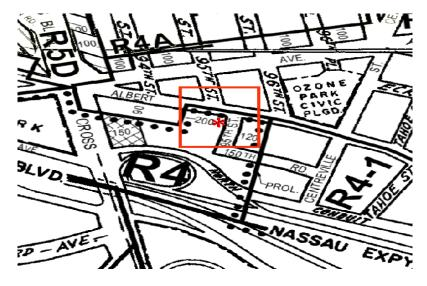


### TAX MAP





## **ZONING MAP**













# **VISUAL MAP OF AREA**





### Subway MAP for Crossbay Blvd and Rockaway Blvd (0.8 Miles from subject) Bus on the corner - 2 blocks away.

