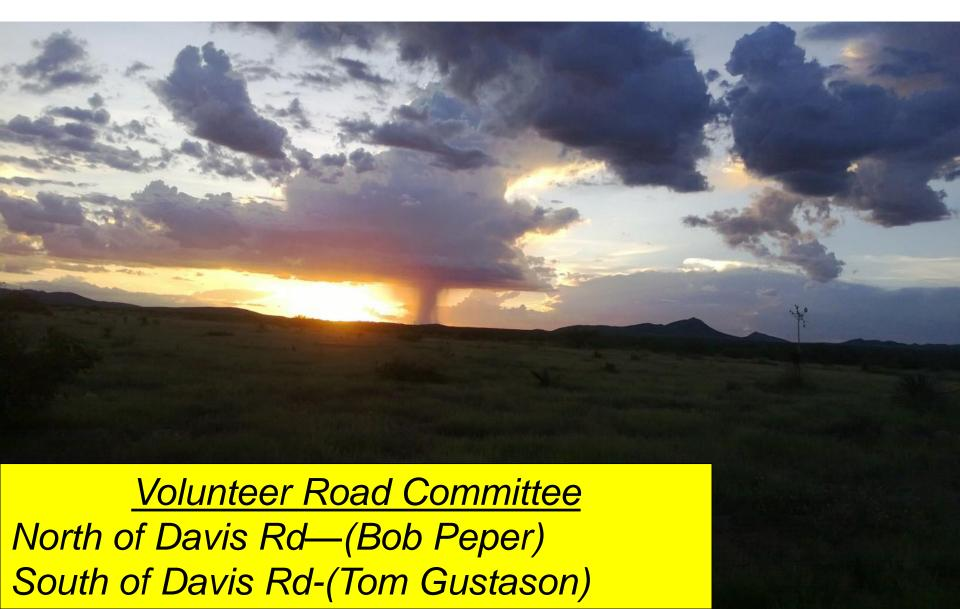


### WELCOME



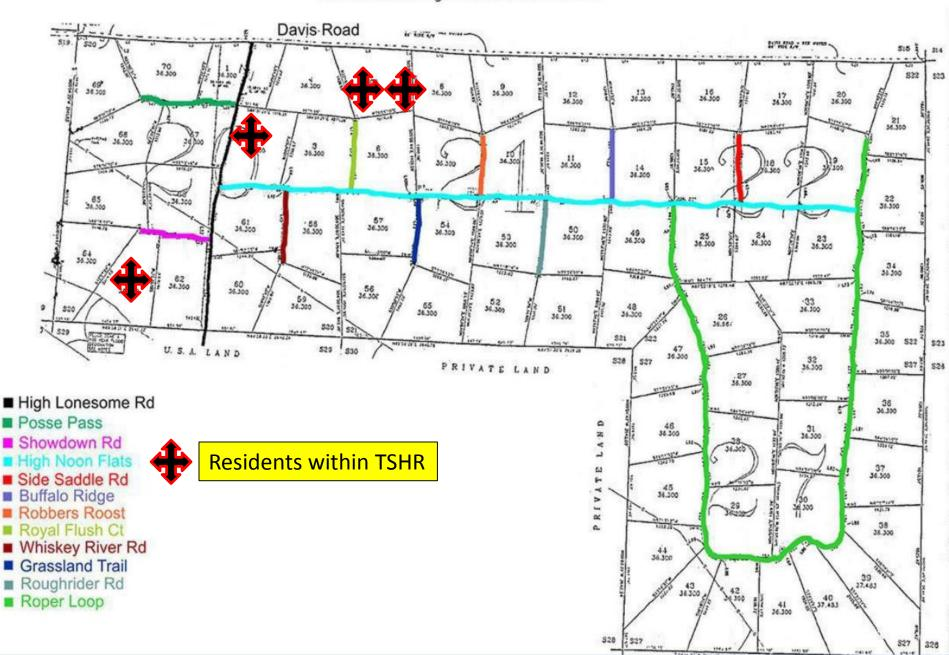


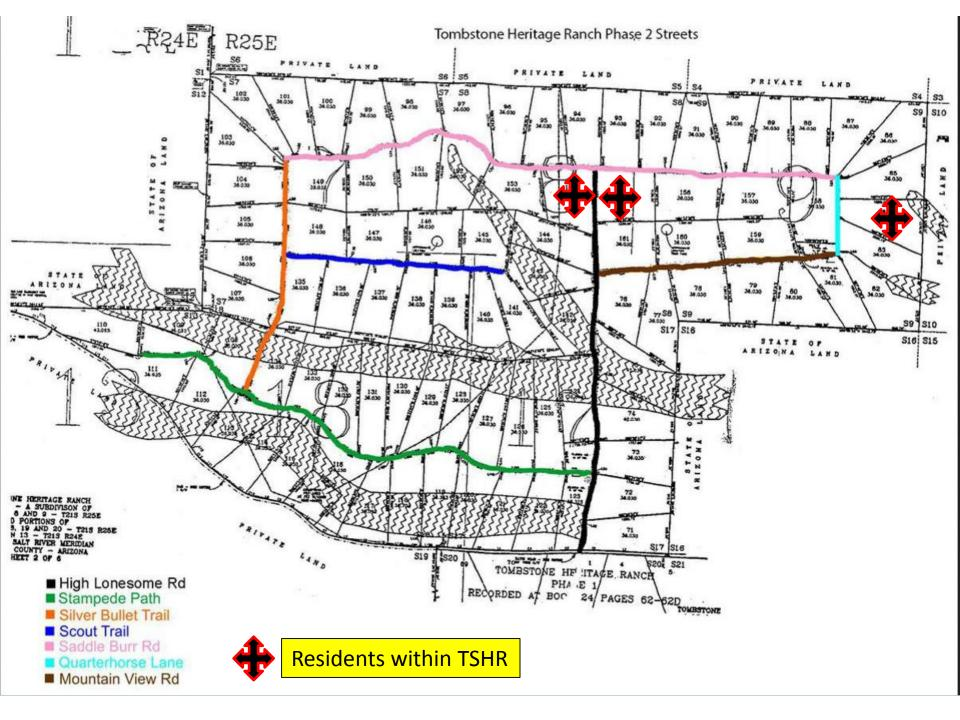


### **AGENDA**



- Map of Residents living within TSHR
- Road Survey Conducted on main Road HLR & Right of ways at corners. via (Benson)
- Mesquite trees grubbed along HLR Rd and corners
- Photos/Flood Sections Corrections







### Old Look to TSHR





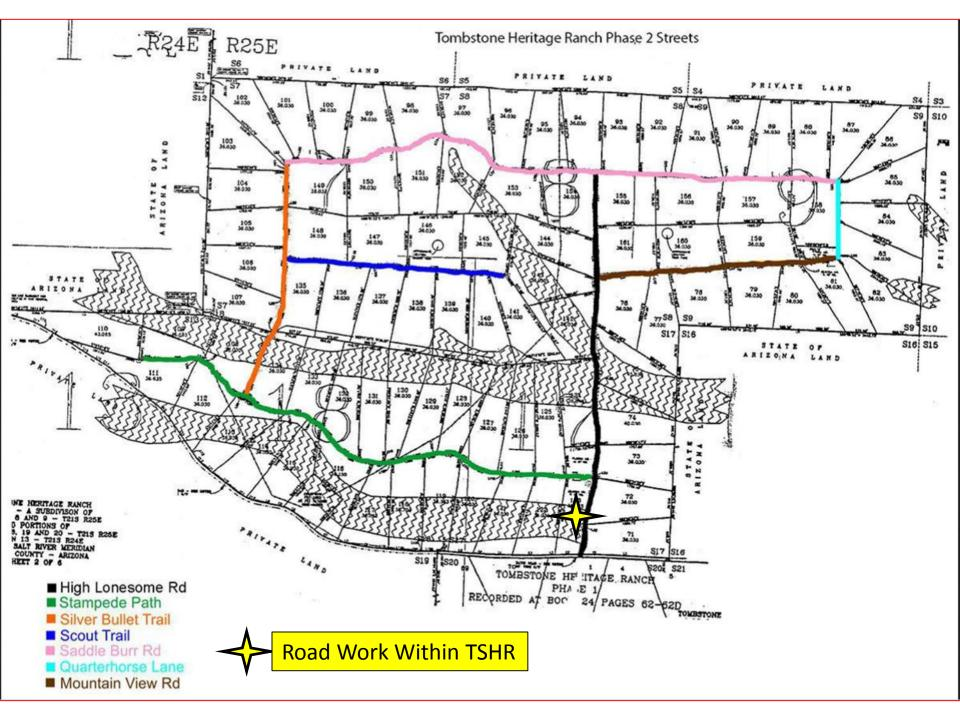




# South Entrance TSHR









### Flood Section Lot 71,72









### **Blocked Water Flow**





MZ



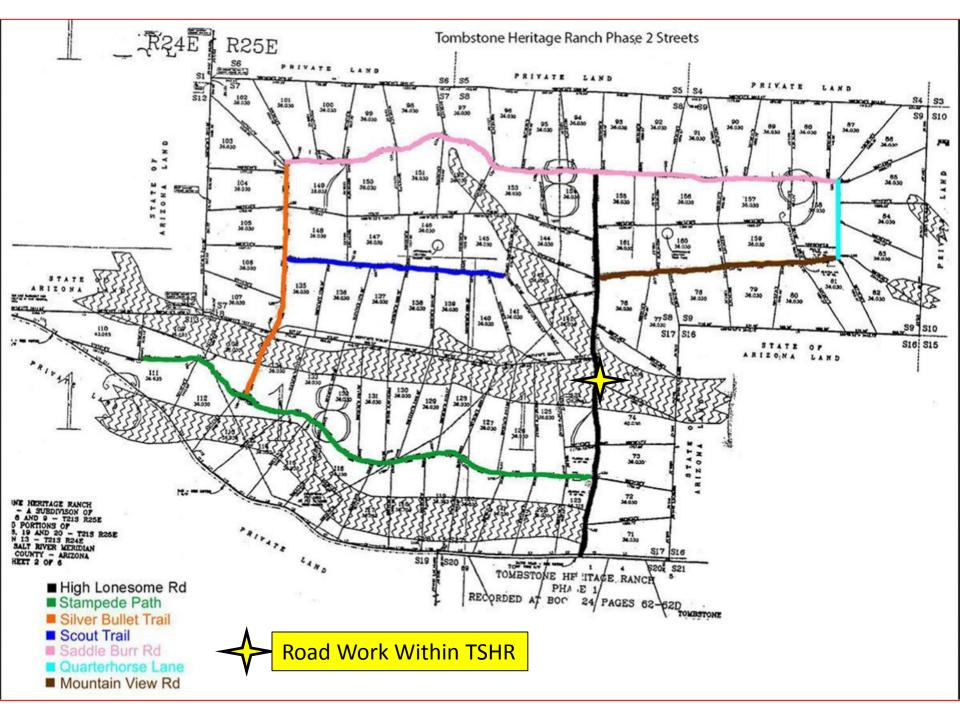
### **Corrected Water Flow**



Corrected water flow & Widened Road









## Largest Wash & Water Flow



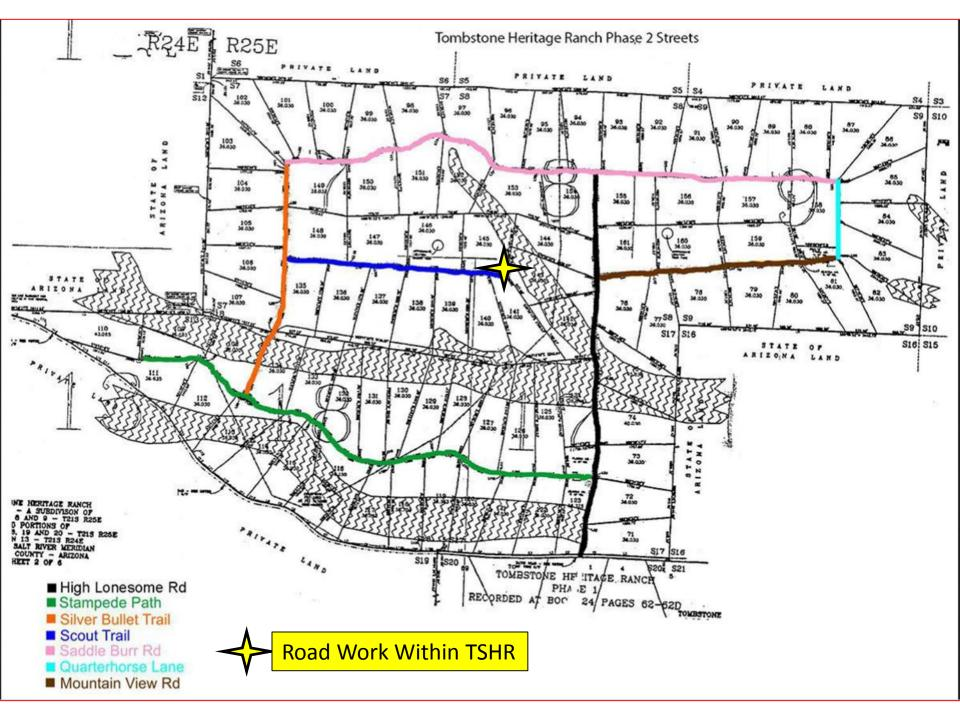




# Closeup









# Scout Trail Turn Around Incorrect







### **Scout Trail Corrected**



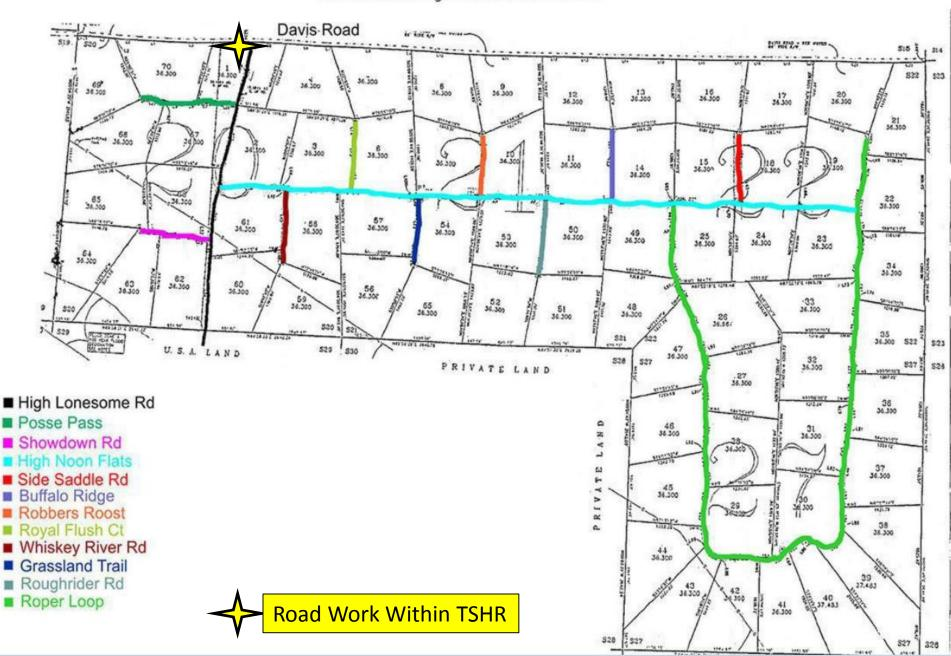




### Scout Trail Road Incorrect





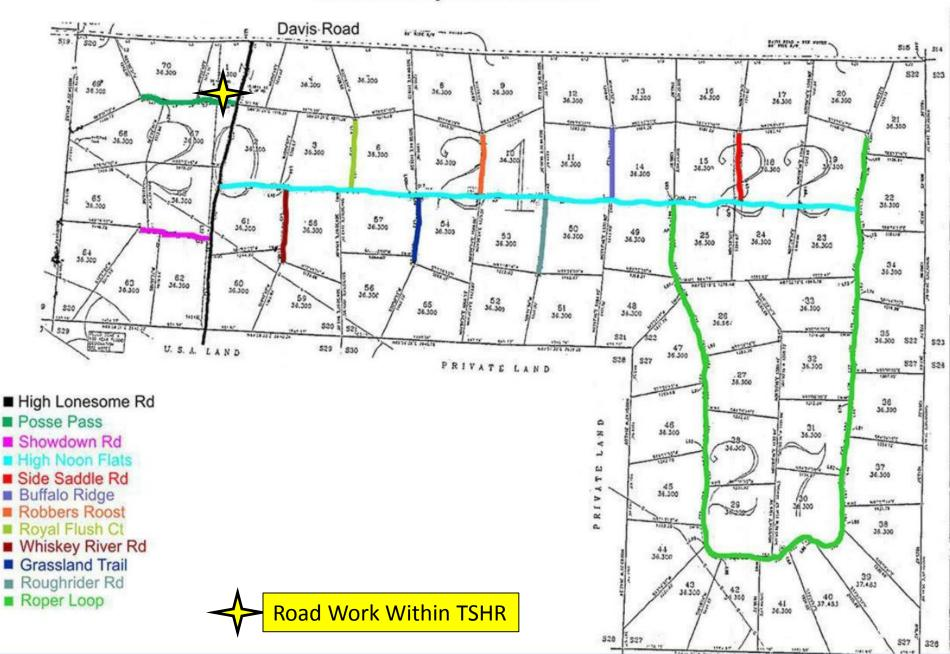




### Looking North TSHR Entrance






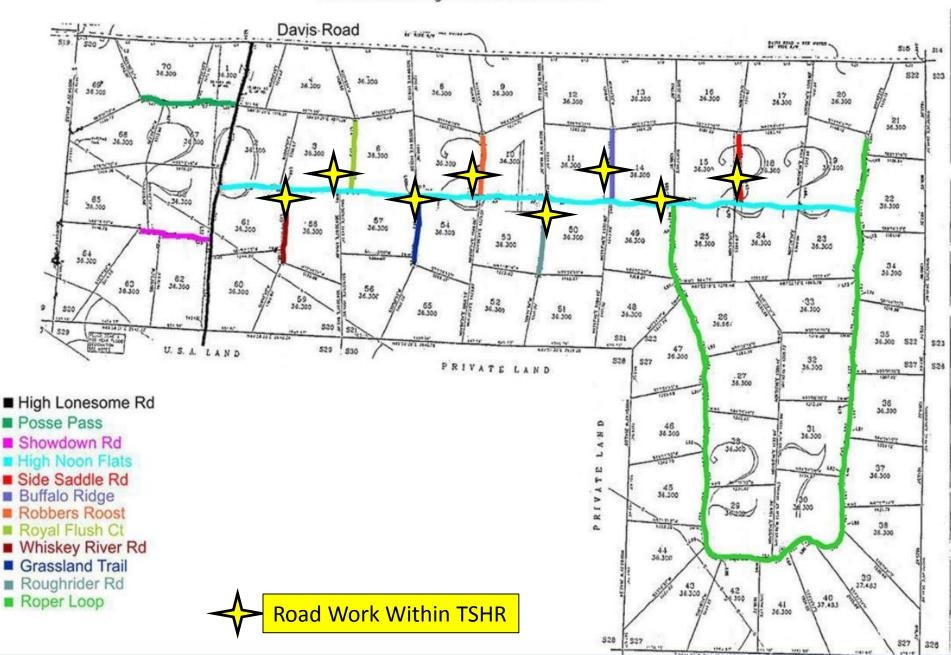




### Posse Pass









### Roper Loop Old







### Roper Loop New





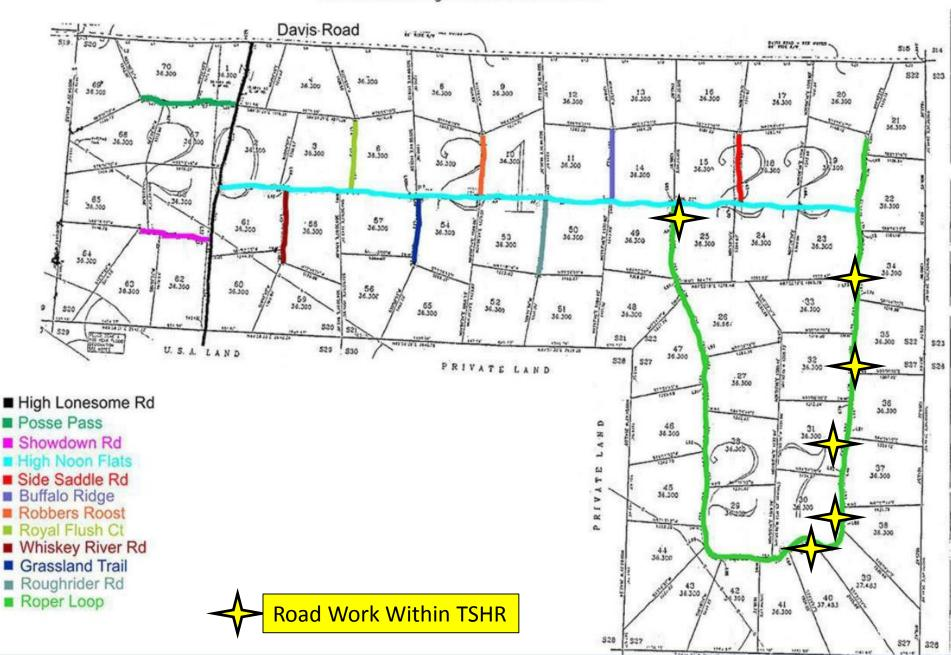


### Rough Rider & Side Saddle











### Roper Loop Old & New









### Questions



