# Muni Route Sheet & Map

# 25 TREASURE ISLAND

DIVISION: WOODS IN EFFECT: 08-11-19 REVISED: 02-03-20

# **LINE ROUTES**

# INBOUND FROM AVE H & 13<sup>TH</sup> ST (TREASURE ISLAND) TO TRANSIT CENTER (BUS

<u>**DECK)**:</u> Via Avenue "H", Gateview Ave., L-Avenue "B", L-9<sup>th</sup> St, R-Avenue "H", R-California Ave., L-Avenue of the Palms, through Treasure Island Main Gate, Treasure Island Rd, R-Bay Bridge (West) on-ramp, exit Fremont/Folsom St off-ramp, Stay to the left and take ramp to Transit Center, and continue into the Transbay Terminal to designated bus bay 27 to drop off.

OUTBOUND FROM TRANSIT CENTER (BUS DECK) TO AVE H & 13TH ST (TREASURE

**ISLAND):** Via From Bay 27, move up to Bay 29 and pick-up, then via Terminal loop, L-bus ramp towards I-80, I-80 (East) Bay Bridge on-ramp, (from left lane) exit Treasure Island Rd off-ramp, L-Treasure Island Rd, continue through Treasure Island Main Gate, Avenue of the Palms, R-California Ave., L-Avenue "H" to terminal.

# LATE NIGHT OWL TRIPS - TRANSBAY TERMINAL From 12:00 midnight to 5:59 am - Nightly

INBOUND FROM AVE H & 13<sup>TH</sup> ST (TREASURE ISLAND) TO TRANSIT CENTER (BUS

**PLAZA):** Via Avenue "H", Gateview Ave., L-Avenue "B", L-9th St, R-Avenue "H", R-California Ave., L-Avenue of the Palms, through Treasure Island Main Gate, Treasure Island Rd, R-Bay Bridge (West) on-ramp, exit Fremont St off-ramp, L-Fremont, and drop off all passengers at Mission, near side, then R-Mission, R-Beale, R-into southern entrance to TRANSIT CENTER and procced to Bay E.

OUTBOUND FROM TRANSIT CENTER (BUS PLAZA) TO AVE H & 13<sup>TH</sup> ST (TREASURE

**ISLAND):** Via Terminal, R-Fremont, L-Mission, L-1<sup>st</sup>, I-80 (East) Bay Bridge on-ramp, (from left lane) exit Treasure Island Rd off-ramp, L-Treasure Island Rd, continue through Treasure Island Main Gate, Avenue of the Palms, R-California Ave., L-Avenue "H" to terminal.

**RELIEF POINT:** Salesforce Transit Center (Bus Deck Bay 27/29)

# **RESTROOM LOCATION AND HOURS:**

Transit Center (Bus Plaza) SFMTA Facility Daily 24 hours
Transit Center (Bus Deck) License Daily 24 hours

(By Bay 36/shared with AC/WestCat) Key Code (4589) both upstairs and bus plaza.

# SIGNS NO. ROUTE & DESTINATION

<u>IB</u> OB

2501 DOWNTOWN S F

2502 TREASURE ISLAND

# **EMERGENCY DETOUR DUE TO TI RAMP CLOSURES**

<u>EMERGENCY ROUTE INBOUND:</u> Via Treasure Island Road at Macalla Road, continue on Treasure Island Road and stay to the <u>Left</u> (towards Oakland), Hill Crest Road, I-80 East, then take **the first exit towards the Caltrans Parking lot, take the first Left (just before the Bay Bridge Toll Plaza).** From the parking lot, <u>Left</u> onto I-80 Westbound, move far right, continue towards San Francisco and resume regular route after Yerba Buena Island.

**EMERGENCY ROUTE OUTBOUND:** Via Bay Bridge (I-80), continue towards Oakland via the **Left** lane, take **the first exit towards the Caltrans Parking lot and take the second Left** (**just before the Bay Bridge Toll Plaza**). From the parking lot, **Left** onto I-80 Westbound, and proceed to Yerba Buena Island/Treasure Island via **Right** lane, take Yerba Buena Island/Treasure Island exit off-ramp (Exit 4), L-Macalla Rd., R-Forest Rd., R-Hillcrest Road, R-Treasure Island Road to Treasure Island and resume **Regular Route**.

# **WOODS PULL-OUT AND PULL-IN ROUTES**

**PULL-OUT TO TRANSIT CENTER (BUS DECK):** Via garage, R-23<sup>rd</sup>, L-Iowa, L-25<sup>th</sup>, L-Indiana, L-280 Fwy (North) on-ramp, exit King St off-ramp, King, L-3<sup>rd</sup>, R- Bus Ramp entrance at AC Transit Bus Storage Faciltiy on 3<sup>rd</sup> between Bryant & Harrison (the entrance is on 3<sup>rd</sup> St, just before Perry), **(Operator must punch code: #4208 to open gate)**, then via Ramp, Stay to the left and take ramp to Transit Center, and continue into the Transit Center to Bus Bay 27 (for Drop/Off Layover) or Bus Bay 29 to pick up.

**PULL-OUT TO TRANSIT CENTER (BUS DECK) (ALT 1):** Via garage, L-23<sup>rd</sup>, L-3<sup>rd</sup>, R- Bus Ramp entrance at AC Transit Bus Storage Faciltiy on 3<sup>rd</sup> between Bryant & Harrison (the entrance is on 3<sup>rd</sup> St, just before Perry), **(Operator must punch code: #4208 to open gate),** then via Ramp, Stay to the left and take ramp to Transit Center, and continue into the Transit Center to Bus Bay 27 (for Drop/Off Layover) or Bus Bay 29 to pick up.

PULL-OUT TO TRANSIT CENTER (BUS DECK): ALTERNATE ROUTE ORACLE PARK

**EVENT:** Via garage, R-23<sup>rd</sup>, L-Iowa, L-25<sup>th</sup>, L-Indiana, L-280 Fwy (North) on-ramp exit 6<sup>th</sup> St offramp, 6<sup>th</sup>, R-Bryant, L-3<sup>rd</sup>, R- Bus Ramp entrance at AC Transit Bus Storage Faciltiy on 3<sup>rd</sup> between Bryant & Harrison (at Perry), **(Operator must punch code: #4208 to open gate)**, then via Ramp, Stay to the left and take ramp to Transit Center, and continue into the Transit Center to Bus Bay 27 (for Drop/Off Layover) or Bus Bay 29 to pick up.

# PULL-OUT TO TRANSIT CENTER (BUS DECK): ALTERNATE ROUTE CHASE CENTER

**EVENT:** Via garage, R-23<sup>rd</sup>, L-Indiana, L-22<sup>nd</sup> St., R-Pennsylvania, L-18<sup>th</sup> St, R-Mississippi, L-7<sup>th</sup> St, R-Bryant, L-3rd, R- Bus Ramp entrance at AC Transit Bus Storage Faciltiy on 3<sup>rd</sup> between Bryant & Harrison (at Perry), **(Operator must punch code: #4208 to open gate)**, then via Ramp, Stay to the left and take ramp to Transit Center, and continue into the Transit Center to Bus Bay 27 (for Drop/Off Layover) or Bus Bay 29 to pick up.

<u>PULL-OUT TO TRANSIT CENTER (BUS PLAZA)</u>: Via garage, R-23<sup>rd</sup>, L-Iowa, L-25<sup>th</sup>, L-Indiana, L-280 Fwy (North) on-ramp, exit King St off-ramp, King, Embarcadero, L-Howard, R-Main, L-Mission, L-Beale, R-into southern entrance to Bay E.

**PULL-OUT TO TRANSIT CENTER (BUS DECK):** Via garage, L-23<sup>rd</sup>, L-3<sup>rd</sup>, R-Mission, R-Beale, R-into southern entrance to Bay E.

**PULL-OUT TO TRANSIT CENTER (BUS PLAZA): ALTERNATE ROUTE ORACLE PARK EVENT:** Via garage, R-23<sup>rd</sup>, L-Iowa, L-25<sup>th</sup>, L-Indiana, L-280 Fwy (North) on-ramp exit 6<sup>th</sup> St off-ramp, 6<sup>th</sup>, R-Bryant, L-3<sup>rd</sup>, R-Mission, R-Beale, R-into southern entrance to Bay E.

PULL-OUT TO TRANSIT CENTER (BUS PLAZA): <u>ALTERNATE ROUTE CHASE CENTER</u>

EVENT: Via garage, R-23<sup>rd</sup>, L-Indiana, L-22<sup>nd</sup> St., R-Pennsylvania, L-18<sup>th</sup> St, R-Mississippi, L-7<sup>th</sup> St, R-Bryant, L-3<sup>rd</sup>, R-Mission, R-Beale, R-into southern entrance to Bay E.

**PULL-IN FROM TRANSIT CENTER (BUS DECK):** Via Terminal, L-bus ramp towards I-80, take exit ramp to Harrison (1<sup>st</sup> right) R-Harrison, L-6<sup>th</sup>, 280 Fwy (South) on-ramp, 280 Freeway, exit 25<sup>th</sup> St/C Chavez off-ramp, L- Pennsylvania, L-25<sup>th</sup>, L-Indiana to garage.

Note Traffic Cones are now placed at the top of the exit ramp for Harrison Street: See instructions below.

Scheduled pull in	Traffic cones will be removed from the top of the Harrison ramp at the following times daily: 9a-10:30am 8p-10:30pm
Unscheduled pull in	Call TMC who will in turn call the Transit Center SOC.  If cones are not moved when the operator gets to top of ramp, then operator must stop and secure coach and move the cones out of their path before proceeding through.  The Transit Center Security guards will put the cones back in place after the bus has departed.

# <u>PULL-IN FROM TRANSIT CENTER (MISSION & FREMONT): Do not use on Gamedays:</u> Via Fremont, R-Mission,

R-Embarcadero, King, 280 Fwy (South) on-ramp, exit 25<sup>th</sup> St/C Chavez off-ramp, L- Pennsylvania, L-25<sup>th</sup>, L-Indiana to garage.

# **WOODS PULL-OUT AND PULL-IN ROUTES (CONT)**

**PULL-IN FROM TRANSIT CENTER (MISSION & FREMONT)** Via Fremont, R-Mission, I-6<sup>th</sup> St, 280 Fwy (South) on-ramp, exit 25<sup>th</sup> St/C Chavez off-ramp, L- Pennsylvania, L-25<sup>th</sup>, L-Indiana to garage.

# **DEADHEAD ROUTES**

**FROM MARKET & STEUART (7X) TO STC BUS DECK:** Via Steuart, R-Mission, L-4<sup>th</sup>, L-Bryant, L-3<sup>rd</sup>, R- Bus Ramp entrance at AC Transit Bus Storage Faciltiy on 3<sup>rd</sup> between Bryant & Harrison (the entrance is on 3<sup>rd</sup> St, just before Perry), (**Operator must punch code: #4208 to open gate),** then via Ramp, Stay to the left and take ramp to Transit Center, and continue into the Transit Center to Bus Bay 27 (for Drop/Off Layover) or Bus Bay 29 to pick up.

# NOTE: PERMANENT RE-ROUTE DUE TO THE MACALLA ROAD CLOSURE UNTIL FURTHER NOTICE.

**SHUTTLE:** CalTrans will provide a shuttle from the Treasure Island Main Gate to Macalla Road daily. Direct passengers to alight at the TI Main Gate stop and proceed to Building One inside of the Main Gate. There will be a free Caltrans shuttle that will transport riders between the Main Gate and the regular 25 Stops. The contact number for the shuttle is posted on Main Gate.

# BULLETIN #94-018 - "OPERATORS SHALL ANNOUNCE ALL MAJOR STOPS, TRANSFER POINTS, AND REQUESTED STOPS AT ALL TIMES."

### **TRANSFER POINTS**

# **INBOUND:**

TRANSIT CENTER: 5, 5R, 7, 14, 14R, 14X, 38, 38R, GOLDEN GATE TRANSIT, AC TRANSIT, SAMTRANS

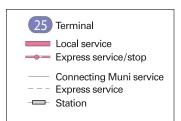




# **25 TREASURE ISLAND**

effective 8/12/2018

MAP NOT TO SCALE

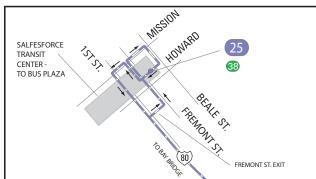


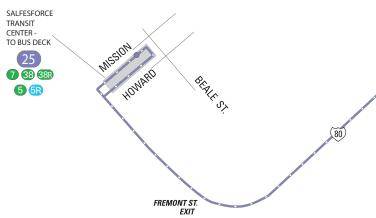
DAYTIME SERVICE TO BUS DECK, OWL SERVICE TO BUS PLAZA

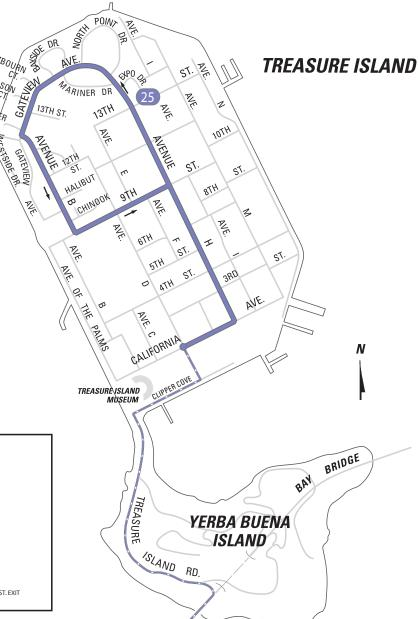




### **OWL SERVICE - TO BUS PLAZA**








# **SERVICE AREA**

BRIDGE

BAY





Entrance To Salesforce Transit center bus deck on 3<sup>rd</sup> St Entrance, just before Perry Street.

