## Austin Music Heritage Proposal for Development

Center

Brett M. Wilbur University of Texas at Austin School of Architecture Community and Regional Planning Program Visual Communication and GIS Professor Ming-Chun Lee May 2, 2012

Rodz.



## **Austin Music Heritage Center** Auditorium shores Austin, Texas

## Table of Contents

Introduction Austin Music Scene Problem Statement Site Suitability Analysis North Brushy Creek Proposal South Downtown Proposel Auditorium Shores Renderings

## Introduction



Brett M. Wilbur University of Texas at Austin

venue for music, arts, and community gathsphere with dining and listening stations, the proposed Austin Music Heritage Center affords an upclose opportunity for assembly and fun.



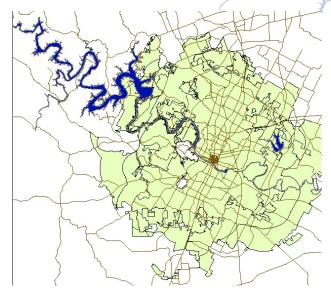
Austin is the "Live Music Capital of the World" The proposed Austin Music Heritage Center will with over 1900 musicians living in or around have the mission of highlighting the contributhe city. From blues to indie rock, country to tions of Austin musicians to the musical herijazz, rock en español and more, Austin's nearly tage of Texas, the nation and the world. It is an 200 live music venues draw locals and tourists undeniably rich and prestigious undertaking. A alike. From Sixth Street to the Red River and large portion of Austin's early musical heritage Warehouse Districts, the East Side to South La- began in the German Beer Gardens and Halls in mar, some are quintessential live music venues. the late 1800's, places such as Scholz's Garden The problem is that the numerous museums and Hall (the hall later to become Saengurrunde and memorials do not clinch the entire Austin Hall) and further up the road at Dessau Hall. Desmusic scene. Only the Texas Music Museum sau Hall peaked in the 1940's and 1950's with comes close, and it is an indoor walk-as -you- acts as diverse as Glenn Miller, Hank Williams, may museum. The need is for an intimate and Elvis Presley. Other major venues for country music included Big Gil's on South Congress erings. Combined with a museum-like atmo- and The Skyline on North Lamar. Local singer/ yodeler Kenneth Threadgill opened Threadgill's in 1933 on North Lamar, a venue that later hosted Folk/Country jams where Janis Joplin participated in her early days. On the African American East Side of town other music venues such as the Victory Grill, Charlie's Playhouse, Big Mary's, Ernie's Chicken Shack, and Doris Miller Auditorium featured local and touring acts. These destinations, which were part of the "chitlin circuit" featuring big bands, jazz and blues, became famous for later hosting musical legends including Duke Ellington, Ray Charles, Bobby Bland, B.B. King, Ike Turner and Tina Turner.

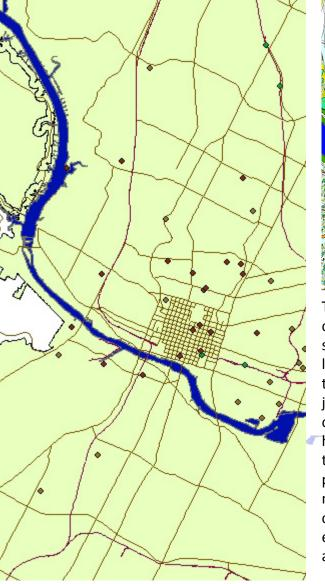


In 1964, the Broken Spoke, opened featuring country acts such as Bob Wills, Ernest Tubb, and the young Willie Nelson. The late-1960s and 1970s saw the country music popularized by Willie Nelson and others being joined by a host of other music brought by the more liberal inhabitants, who migrated to Austin during these two decades. Specifically, Roky Erickson and his 13th Floor Elevators helped bring in the psychedelic era in Texas. Its far reaching implications on contempory times is unyet charted...

### **Problem Statement**


As previously stated, and to emphasis the point, the majority of music venues and museums are located near downtown and to the south and east. A music venue located on the north side of town would be beneficial for economic and cultural reasons. However, a heritage center and museum for downtown would enliven the already rich cultural flare of downtown. Unfortunately, the farther north one proceeds, the fewer "neighborhood" venues can be found. It was the specific purpose of this exercise to find select and analyze potential sites. Very little GIS data is available for the north end of town and adjacent cities. the following depicts the processes and procedures from which I gathered my data, and began to articulate this process.








The original idea was to develop the heritage center in the neighborhood located south of Cesar Chavez and east of I-35. This area is culturally, architecturally and historically rich; however, the parks along the north side of Lady Bird Lake, just south of the neighborhood, are fully developed and appear to stand well for neighborhood recreation along the lake front. Though the location is intriguing and offers a world of possibilities for cultural centers, an existing neighborhood recreation center exists in this location. No sites that fit the criteria were selected once the data was analyzed. I therefore did a wider search which included the entire city.





The streetscape is bounded by a diverse and eclectic set of patchwork houses, retail, and neighborhood amenities including parks, banks, a library and a YMCA. The style is turn of the century Austin Victorian; bungalows and twostory plantation type homes and converted homes into retail and service shops. It is brightly colored, as it has taken on the cultural flavor of a Hispanic township, an entertainment-type thoroughfare. Its proximity to downtown, as shown in the image to the left, alludes to the rich diversity and auspicious possibilities that this neighborhood invokes.



## The Program

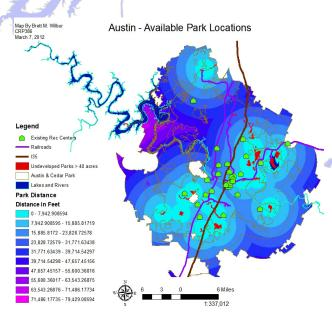
It is required that the site accommodate a facility with the following spaces and amenities:

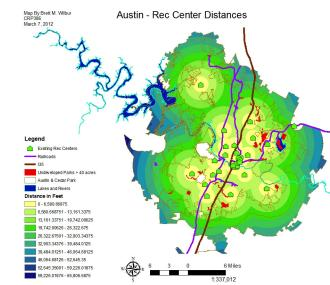
Community Center Gift Shop and Cafe Museum Interactive Tours and Listening Stations Meeting Rooms Outdoor 300 seat amphitheater. Parking and Plaza

## **Requirements for new Heritage Center:**

Within City of Austin Undeveloped Parkland Lot Over 10 Acres Near Transportation and Accessibility Metrorail Bike / Walking Paths Major Arterials Interstate Near other Amenities Museums **Developed Community Centers** arks Concert venues

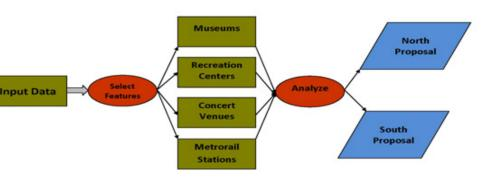
The analysis was performed in two parts. First, all COA undeveloped parks over 10 acres were isolated, and reviewed according to their proximity to the other selected features. I began with an overall schematic review of the available data, and hence the data needed to extract the reguired criteria. Several Selections by Attributes were performed to isolate the museums, recreation centers, concert venues, and available COA parkland. These sites were important to locate in order to buffer their influence on other GIS data, and important to locate their proximity to local transportation, bike routes, and main arterials. Access to/from the site was critical.





Upon further analysis, two sites, a north and south site, would need to be analyzed further in order to completely understand the complexities of the multi-dimensionally relevant data. According to the selection criteria and the selection operations performed the two sites were selected for additional analysis. One north of the city in Brushy Creek Park. a city park over 50 acres on the edge of the city limits near Cedar Park, but far from other cultural centers, transportation, and not currently listed for sale. It's access was also questionable. The other site is south of downtown, about 11 acres, near transportation, the business district, other museums, cultural centers, and parks.

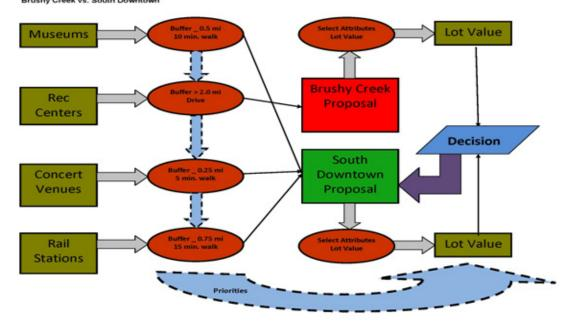
### Methodology

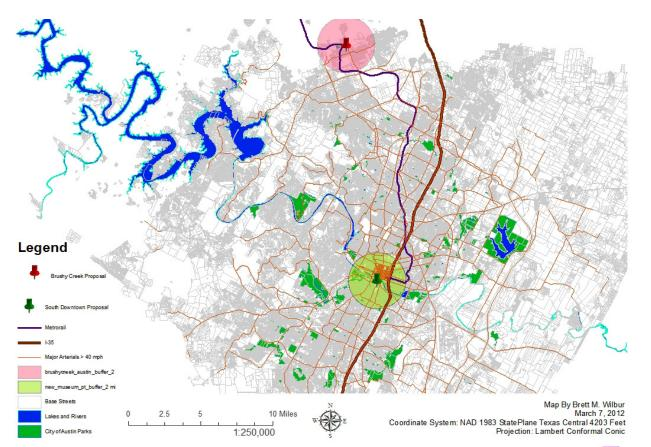


The methodology began with the programmatic and site limitation analysis. The above flow chart indicates the general process for determining which two sites to review. The following features were considered important: Location relative to museums, recreation centers. concert venues, and metrorail stations. These features were extracted from the base files and and clipped as separate analyzable data files. By sampling the desired features, a new map was determined and the sites rated according to their applicablity within the data matrix.

The methodology began with the programmatic and site limitation analysis. The above flow chart indicates the general process for determining which two sites to review. The following features were considered important: Location relative to museums, recreation centers, concert venues, and metrorail stations. These features were extracted from the base files and and clipped as separate analyzable data files. By sampling the desired features, a new map was determined and the sites rated according to their applicablity within the data matrix.

## Proposal Analysis Brushy Creek vs. South Downtown





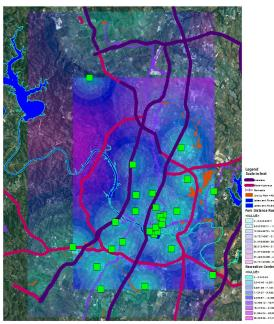
An overlay of buffers, at 2 miles, was conduct- An overlay of all COA undeveloped parks ed and reviewed for an analytical and visual was conducted and reviewed for size, locaaccount of each site in terms of proximity to tion and proximity to other features. The other features. The evidence which selected two selected sites were overlaid to indicate these two sites is indicated in the slide above their proximity to larger cultural and rec-

reational centers. This is demonstrated in the buffer analysis in the slide to the right.

### Austin Buffer Analysis Potential Sites

An overlay of all COA undeveloped parks was conducted and reviewed for size, location and proximity to other features. The two selected sites were overlaid to indicate their proximity to larger cultural and recreational centers. This is demonstrated in the buffer analysis in the slide to the right.

The two sites selected were based on their proximity to the programmed features but were also selected based on the intuitive aspects of analysis. The north site was specifically selected because it is the farthest undeveloped park that is not reserve, land, and had to be within the city limits.



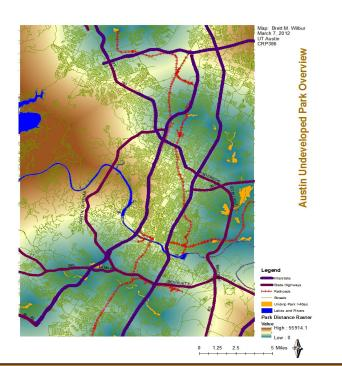
0 0.51 2 Miles

UT Austin CRP386

## Austin Buffer Analysis

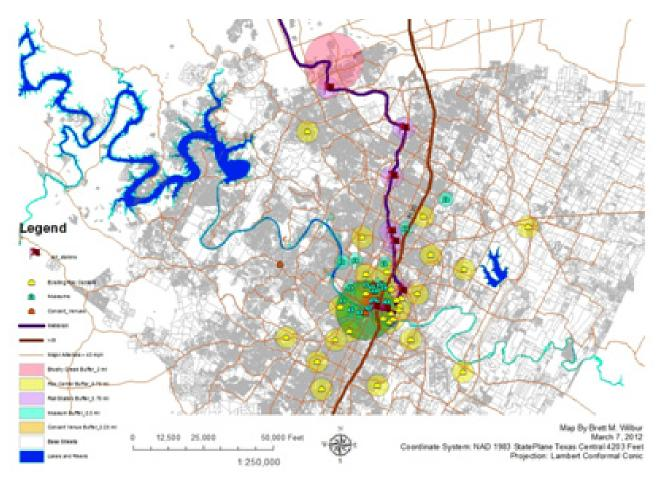
Potential Site Overlay

An overlay of buffers, at 2 miles, was conducted and reviewed for an analytical and visual account of each site in terms of proximity to other features. The evidence which selected these two sites is indicated in the slide below.



Brett M. Wilbur University of Texas at Austin

An overlay of all COA undeveloped parks was conducted and reviewed for size, location and proximity to other features. The two selected sites were overlaid to indicate their proximity to larger cultural and recreational centers. This is demonstrated in the buffer analysis in the slide to the right.

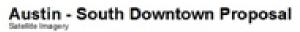


An overlay of all COA undeveloped parks was conducted and reviewed for size, location and proximity to other features. The two selected sites were overlaid to indicate their proximity to larger cultural and recreational centers. This is demonstrated in the buffer analysis in the slide to the right.

An overlay of buffers, at 2 miles, was conducted and reviewed for an analytical and visual account of each site in terms of proximity to other features. The evidence which selected these two sites is indicated in the slide above

## South Downtown Proposal

Acreage: 11.7 acres Value: \$2,345, 270 Zoning: Undeveloped Parkland Owner: City of Austin Jurisdiction: City of Austin Distance to MetroRail: 3/4 mi



500

1.5,000

254

1,000 Feet

8



## **Brushy Creek Proposal**

Acreage: 56.8 total acres Value: Unknown, not listed. Zoning: Undeveloped Parkland Owner: City of Austin Jurisdiction: City of Austin Distance to MetroRail: 2 mi

Legend C Statute - And Annual State Street Stre States of the local division of the local di Contract, New York South Dispersions, Print, Base Diverse Lances and Alberta

Map By Brett M. Villour March 7, 2012 Coordinate System: NAD 1983 StatePlane Texas Central 4283 Feet Projection: Lambert Conformal Conic

## Austin - Brushy Creek Proposal

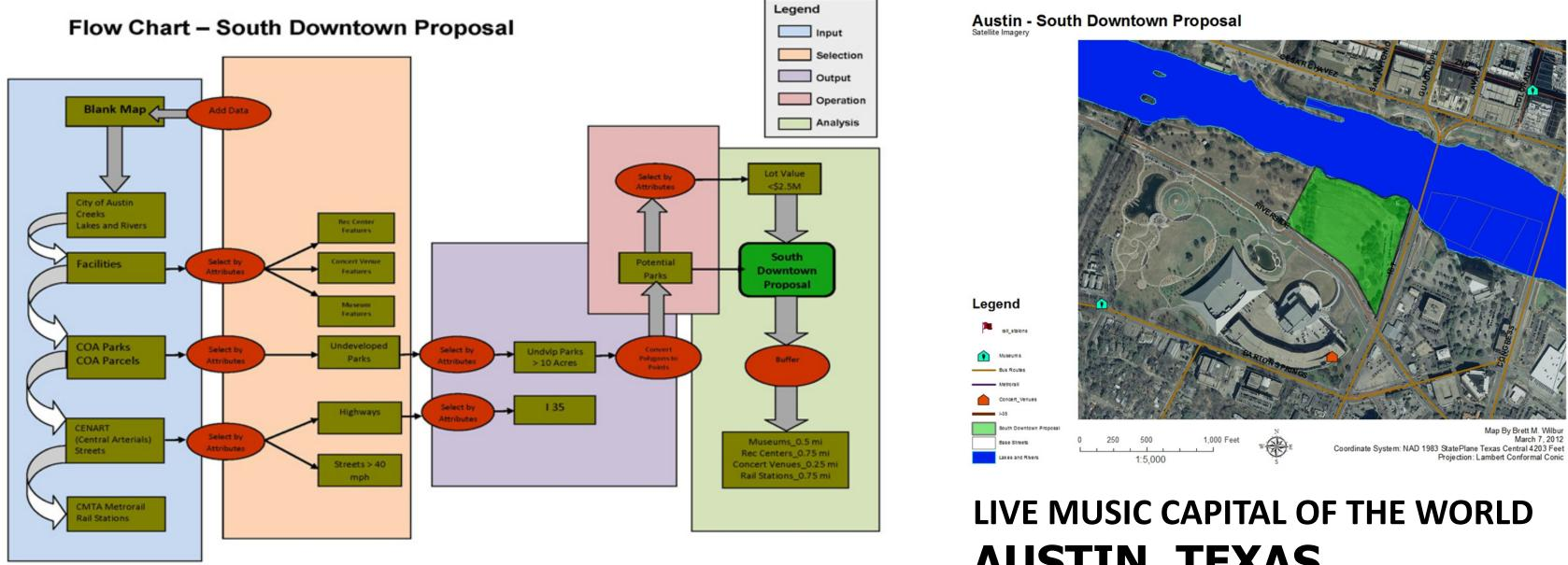


· And

Map Analysis

Brett M. Wilbur University of Texas at Austin

## South Proposal South Downtown



16

# **AUSTIN, TEXAS**

## Auditorium Shores at Town

In 2009, the city began conversations with the neighborhoods and stakeholders concerning redevelopment of this noteworthy property, several disappointing porposals were introduced. To further this exploration, this report identifies a simple and elegant solution. It is the prime parcel of park land still available. The proposal both allows for continued use of the park for gathering and frollicking. The personable Music heritage Center would take less than one-quarter of the parcel, including the outdoor amphitheater for 300 music appreciaters. TheCenter would also be an awesome backdrop to any other outdoor festivals conducted there. It would also offer much needed concessions and restrooms for the venue.



**Visual Communication and GIS** May 2, 2012

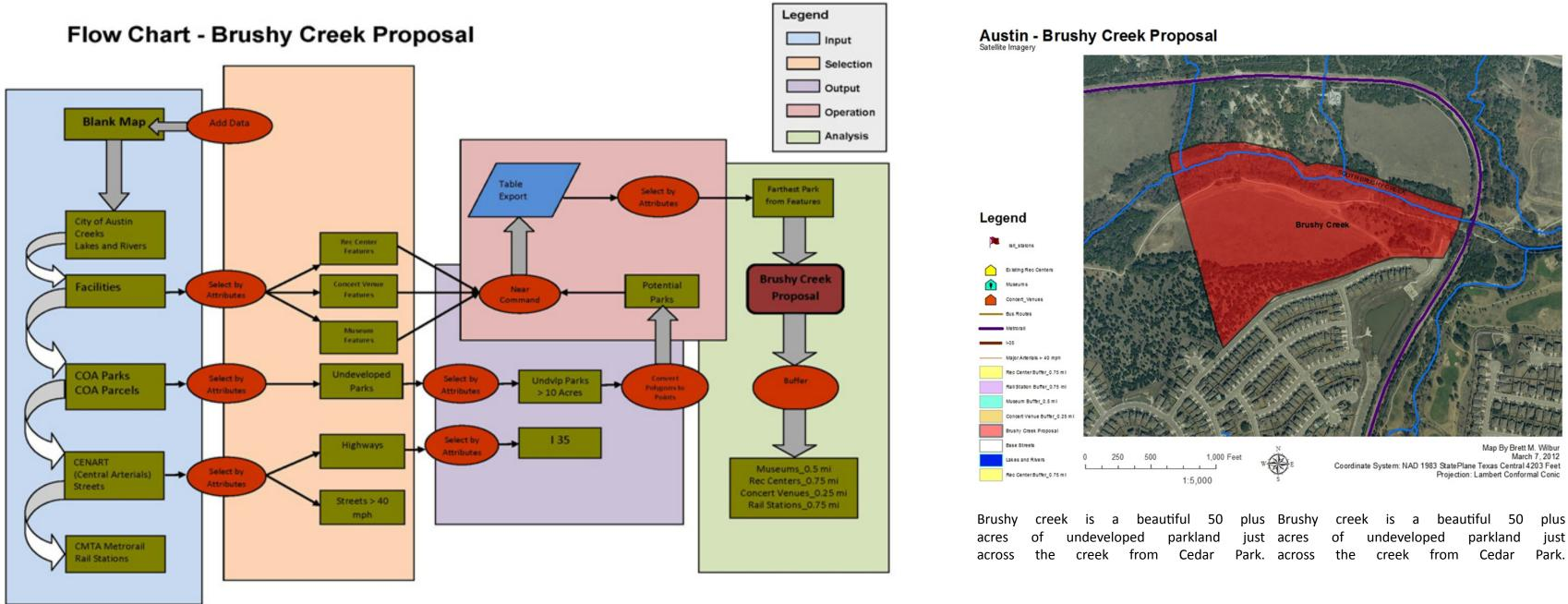
and z

Map Analysis

Brett M. Wilbur University of Texas at Austin

## North Proposal Brushy Creek Park

Professor Ming-Chun Lee Community and Regional Planning Program Visual Communication and GIS May 2, 2012

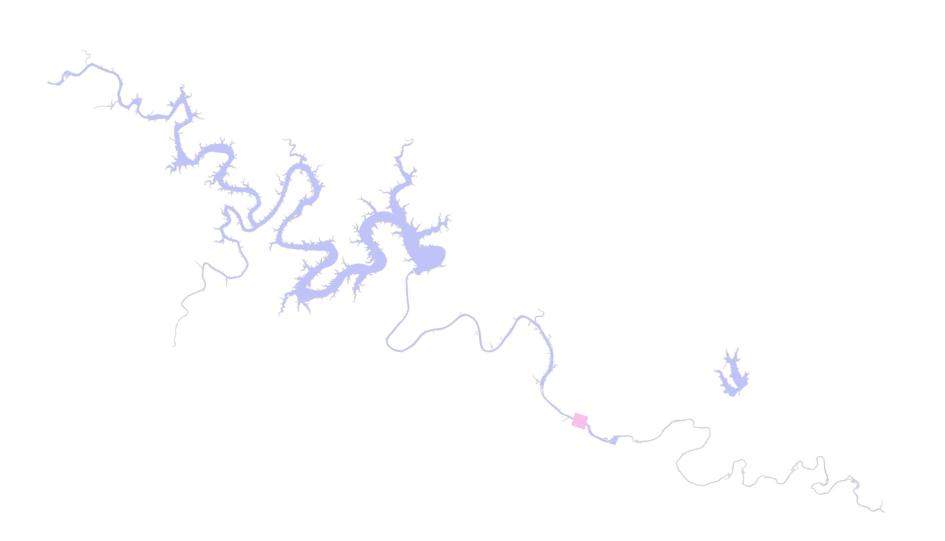


2

Brett M. Wilbur University of Texas at Austin

THHe sun going up again and the sun going down. Shine through my window. Shine through your window. Shine through my window.







Brett M. Wilbur University of Texas at Austin

In the pages to follow a proposal for a new

The Austin Music Heritage Center at Auditorium Shores

n

0

## Χ

City this, proximity that, and stuff, stuffed

marshmallows and such., like snow and lightening. The site is extremly prestigious, as you can see with the green highlight over downtown and the project site. This information was taken from the City of austin GIS site. It is from 1997. Not very current.



### The Austin Music Heritage Center at Auditorium Shores

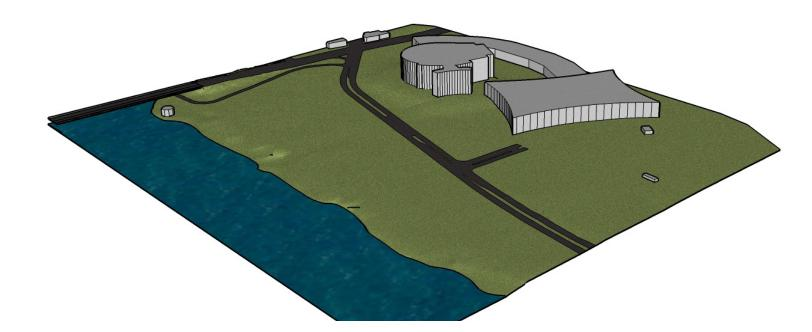
## 0

## n

sits the Long Center for the permong Arts and nest to it the the Palmer Auditorium

Diagonnlay across the lake is the Antoine Pred- The first concept was crude by norml stan- The new model is significantly more renod but not yeild to this temptiming artifact. rial and context from city hall, but yet is signifi-To the south but up the hill from the lake, cantly tied to the Long Center across the drive.

ock COA City Hall. Its de-orthangonized plan dards, the extrustions out the buildings coming fined and sofficticated. The modeling of inspired the pre-concept for the new heritage out of ArcMap were unrefined. however, they the exiting buildings and garage, become center, Its color and texture were culturaly at helped with scale and placement of the model the context and embedded environment the heart of austin. The heritage center would to come. The proposal borrows form, mate- for the new building and its inhabitants.



andz.

Renderings

Brett M. Wilbur University of Texas at Austin

## Austin Music Heritage Center at Auditorium Shores

Professor Ming-Chun Lee Community and Regional Planning Program Visual Communication and GIS May 2, 2012

## The Austin Music Heritage Center at Auditorium Shores

34

The subsequent attempts at percision led to the realization and acceptance that the south proposal would and could be benefical to the city. However, the data obtained from the city GIS website did not show the existing layout.

> The three buildings, the Palmer Auditorium, the Long Center for the Performing Arts, and the Long garage needed more detailed articulation. Neither the Austin GIS website nor Google Earth represented current conditions.

### TEXT SHOULD FLOW ACROSSS THE PAGE AND SHOULD REP-RESENT ANOTHER SET OF IMAGES THAT MUST BE DESIGNED



## The Austin Music Heritage Center at Auditorium Shores



## Long Center for the Performaing Arts

## Long Center for the Performaing Arts



BOLD

30

be should Images



## be **EPIC** should

Images

## Long Parking Garage

## Austin Music Heritage Center





**View from Palmer Auditorium** 






Sometimes, two images per page shows empahsis more certain on

Sometimes, two images per page shows more empahsis on certain **features.** 









## New Austin Music Heritage Center

## Auditorium Shores Panarama



or and

Brett M. Wilbur University of Texas at Austin

## Metadata

US Census Bureau American Fact Finder http://factfinder2.census.gov

US Census Bureau Tiger/Line Shapefiles http://www.census.gov/geo/www/tiger/tgrshp2011/tgrshp2011.html

Capital Metro Geospatial Data http://www.capmetro.org/gisdata/gisdata.asp

City Of Austin GIS Data ftp://ftp.ci.austin.tx.us/GIS-Data/Regional/coa\_gis.html

Downloaded: March 1, 2012 – March 6, 2012

University of Texas at Austin School of Architecture © Brett M. Wilbur 2012