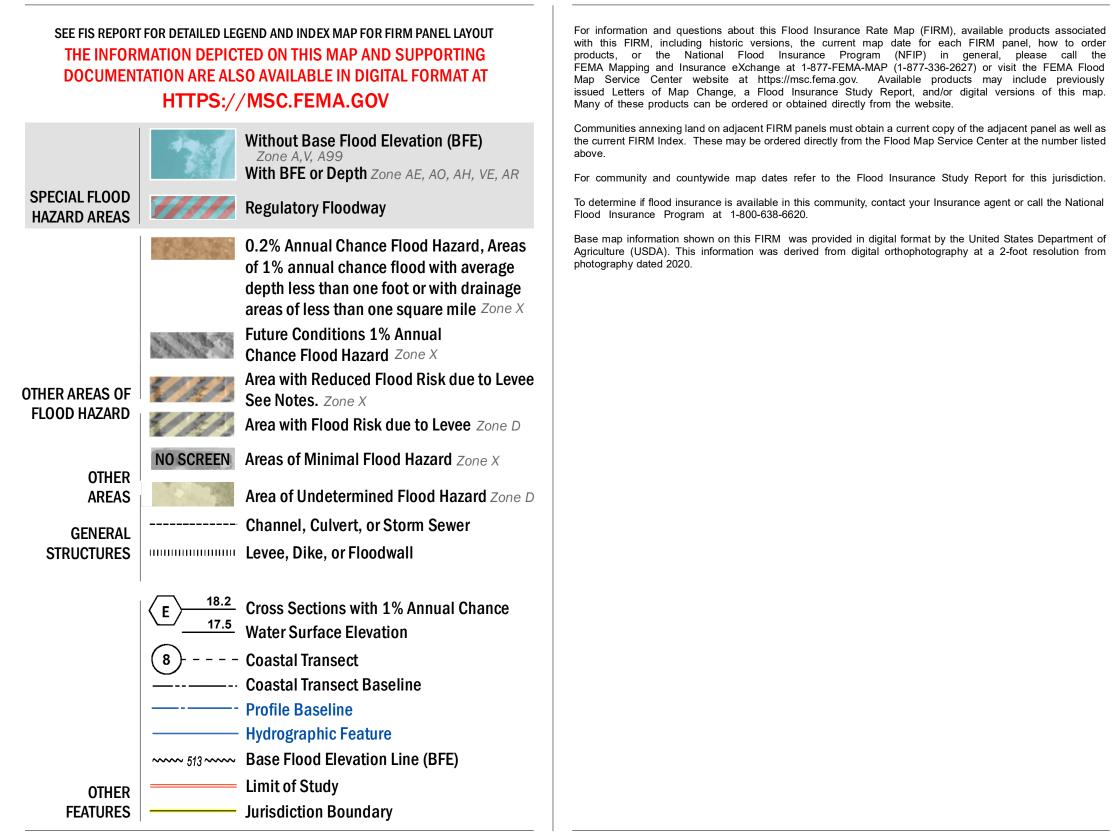


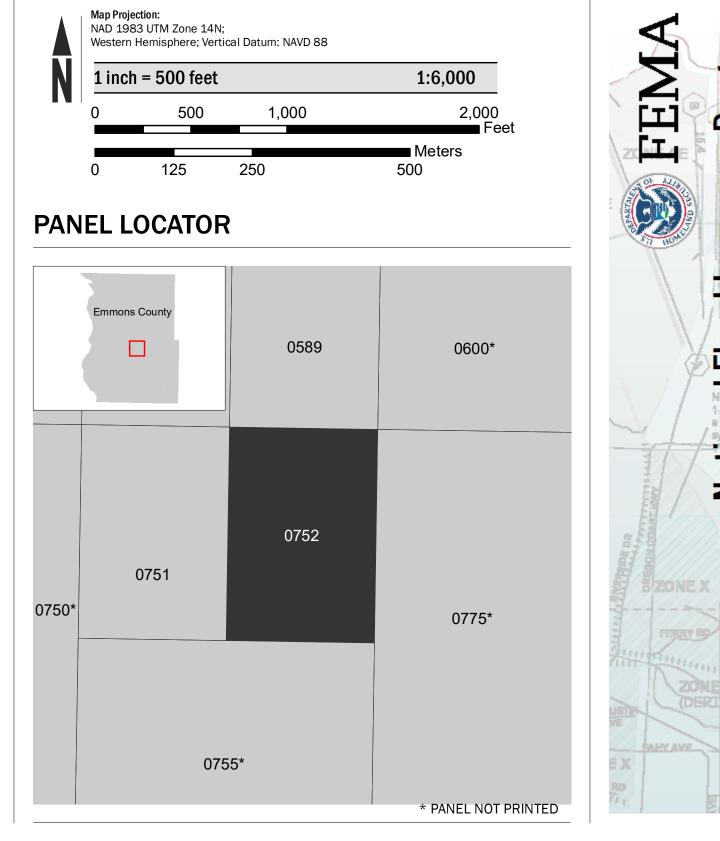
100° 11' 15"

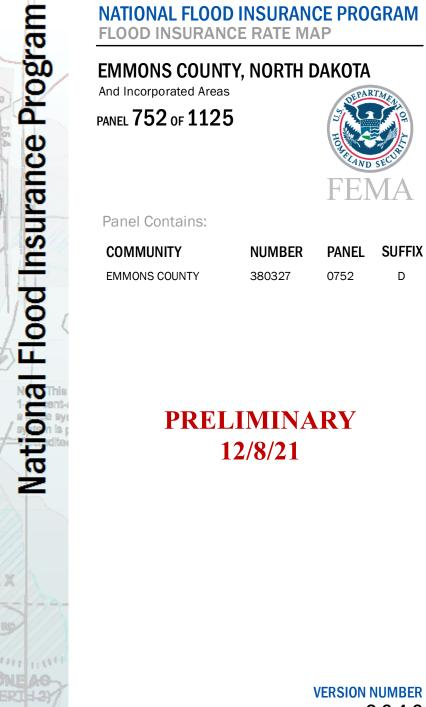
FLOOD HAZARD INFORMATION

NOTES TO USERS



SCALE





VERSION NUMBER 2.6.4.6

MAP NUMBER 38029C0752D

D

EFFECTIVE DATE