



Geos

## **UAS Technology**

**Speaker:** Eric Gakstatter *Contributing Editor – GPS World* Editor - *Geospatial Solutions* 

**Presented at: Oregon GNSS User Group** Salem, OR, August 23, 2016

brought to you by

©Copyright 2016


ERIC

GAKSTAT





#### **UAS FAA Regulatory Environment**









**UAS Regulations** 



Geosp

1.Hobby use

**1.Government use** 

**1.Commercial use** 

 The same UAS can be used by all three. It's mostly about intent, not about technology.


brought to you by

ERIC GAKSTATTER





#### Hobby/Recreational UAS Rules





brought to you by









Geos

#### AC 91-57a Circular(2015)

-Flown for hobby/rec use.

ERIC

- -Less than 55 lbs
- -400' AGL

©Copyright 2016

-Coordinate with airport when within 5 miles.

brought to you by

-Give right-of-way to manned aircraft.

GAKSTA



The Business and Technology of Global Navigation and Positioning





Geospatial

brought to you by GPS WOT C




ERIC GAKSTATTER PRESENTATION





#### Public/Government UAS Rules









**Government/Public** 



#### Decision Flowchart for Government Ops

-CoA issued for particular purpose in a particular area. Typical government CoA is issued in 60 business days.

-Agency to provide the FAA with a "declaration letter" from the city, county, or state attorney's office assuring the FAA that the proponent is recognized as a political subdivision of the government of the State under Title 49 USC

brought to you by

©Copyright 2016

ERIC

G



**Government/Public** 



Geos

# -Government ops by government for government.

-Includes public universities.

ERIC

GAKSTAT

-Examples of government/public CoAs issued.

HPS


brought to you by







#### **Commercial UAS Rules**













- -The only way to fly UAS commercially today in the US is via a FAA 333 Exemption <u>and</u> Certificate of Waiver or Authorization (CoA).
- -Current approval process is about six months.
- -My 333 Exemption request was ~14 pages and took just under three months to be approved (April 3 – June 26, 2015). It's valid for two years unless "sooner superseded, rescinded or canceled."

brought to you by

©Copyright 2016

ERIC







Gee

- The 333 Exemption carries the following requirements (highlighted list):
- -PIC must be a FAA licensed pilot w/current FAA medical certificate.
- -There must be a Visual Observer.

GAKST

-PIC and VO must maintain visual line of sight (VLOS) while stationary and without aid (eg. binoculars).

brought to you by

-Daytime-only operations.

ERIC





Gee

- -Fly at least 500 ft vertically and 2,000 ft horizontally from clouds.
- -Return-to-Home feature on UAS if comms lost.

brought to you by

- -Give way to all manned aircraft.
- -500 ft from all non-participating people, vessels, vehicles, structures unless granted permission by said owner.
- -Permission from property owner.

ERIC









Gee

#### The CoA.

- -A CoA is required in addition to 333 Exemption.
- -The FAA has been issuing standard, nationwide CoAs along with 333 Exemptions. If you want to operate outside of the CoA limitations, a separate CoA must be applied for.

brought to you by

-The standard, nationwide CoA includes the following limitations:

©Copyright 2016

ERIC





Geo

- -Visual Flight Rules (500 ft vertical, 2,000 ft hor)
- -UAV weighing 55 lbs or less.
- -At or below 400 ft AGL
- -5 nautical miles from airport with tower
- -3 nautical miles from airport with published instrument procedure, no tower.

brought to you by

- -2 nautical miles from airport with neither.
- -2 nautical miles from heliport.

GA

ERIC





Gee

#### \*\*\*New FAA UAS Rules as of Aug. 29, 2016\*\*\*

- -Remote (drone) pilot certificate obtained at
  FAA facility. At least 16 yrs old. Valid for two yrs.
  -TSA background check.
- -No observer (second person) required.
- -Operator not required to have a Remote Pilot Cert, but certificated pilot must be present.

brought to you by

- -Max 400 ft AGL.
- -VLOS only, airspace limitations.

GAKST

ERIC





Geo

#### \*\*\*New FAA UAS Rules as of Aug. 29, 2016\*\*\*

- -Can't fly over non-participants.
- -Can't fly from a moving vehicle unless rural.
- -Less than 55 lbs.
- -Rules begin August 29, 2016.
- -FAA "How to Use the Rule"

ERIC

G

https://www.faa.gov/uas/media/AC\_107-2 AFS-1 Signed.pdf

brought to you by







Geo

#### \*\*\*New FAA UAS Rules as of Aug. 29, 2016\*\*\*

-Oregon FAA Knowledge Test Centers:

Aurora, Bend, Corvallis, Creswell, Hillsboro, Independence, McMinnville, Newberg, Roseburg, Troutdale.

-60 questions, two hour limit. Passing is 70%. -\$150 fee.

brought to you by

©Copyright 2016

ERIC



## **Sample Questions**



Geo

- -What effect does density altitude have on the efficiency of a UA propeller?
- A Propeller efficiency is increased.
- B Propeller efficiency is decreased.

ERIC

C – Density altitude does not affect propeller efficiency.

brought to you by



## Sample Questions



Gee

-To avoid a possible collision with a manned airplane, you estimate that your small UA climbed to an altitude greater than 600 feet AGL. To whom must you report the deviation??

A – Air Traffic Control.

ERIC

B – The National Transportation Safety Board.

brought to you by

C – Upon request of the FAA.

G



### **UAS Websites**



Geos

#### -FAA UAS Getting Started

https://www.faa.gov/uas/getting\_started/

ERIC GAKSTATTER

PRESENTATION

brought to you by

H


-www.airmap.io







#### UAV Technology Airframes, Sensors, and Software





brought to you by





## **UAS Airframe**



Geosp

#### Rotorcraft vs. Fixed wing vs. Hybrids





PS

H

brought to you by



PRESENTATION









Geos

- -Easier to learn to fly.
- -Easier to launch and land.

ERIC

G

- -Easier to comply with VLOS requirement.
- -More suitable for inspection tasks.
- -Limited flight time (20 minutes) due to battery.

brought to you by

-Limited coverage area per mission due to battery.









Geo


- -Longer flight times.
- -Can cover a much greater area.
- -Easier to accommodate multiple sensors.
- -More difficult to land.

ERIC

-VLOS requirement more difficult to manage.

brought to you by

-Greater expertise required to operate.









Geos

## -Combines the advantages of rotorcraft and fixed-wing UAS.

#### -Limited airframe availability.

ERIC GAKSTATTER



HPS W

brought to you by



## **Flight Controller**



Geosp

#### -iPads and other tablets.

#### -Comms link (Wifi frequencies are common).



brought to you by

ERIC GAKSTATTER





## **Mission Software**



GEOS

-Manufacturer-supplied. Typically generic functionality (as opposed to mapping/surveying).

-Third-party. Dronedeploy, Mapsmadeeasy, etc. Support for specific make/model UAS is important.

#### -Open source. https://conservationdrones.org/

brought to you by

©Copyright 2016

ERIC

GAKSTA



## **Mission Software**



Geo

- -Video of sample mission.
- https://www.mapsmadeeasy.com/drone\_mapping

- -Photo overlap. 60/70/80/90% overlap.
- -Homogeneous surfaces (water, trees) confused the image processing software.

brought to you by

-Battery management.

ERIC





©Copyright 2016





Geo

-RGB digital camera. Phantom has a 12MP Sony. Orthophotos and Phodar (3D and volumes).

brought to you by

- -Thermal. Heat-sensing.
- -Lidar. Surface mapping.
- -NDVI. Characterizing vegetation.
- -Industry-specific sensors.

ERIC

G



## Image Processing



GEOS

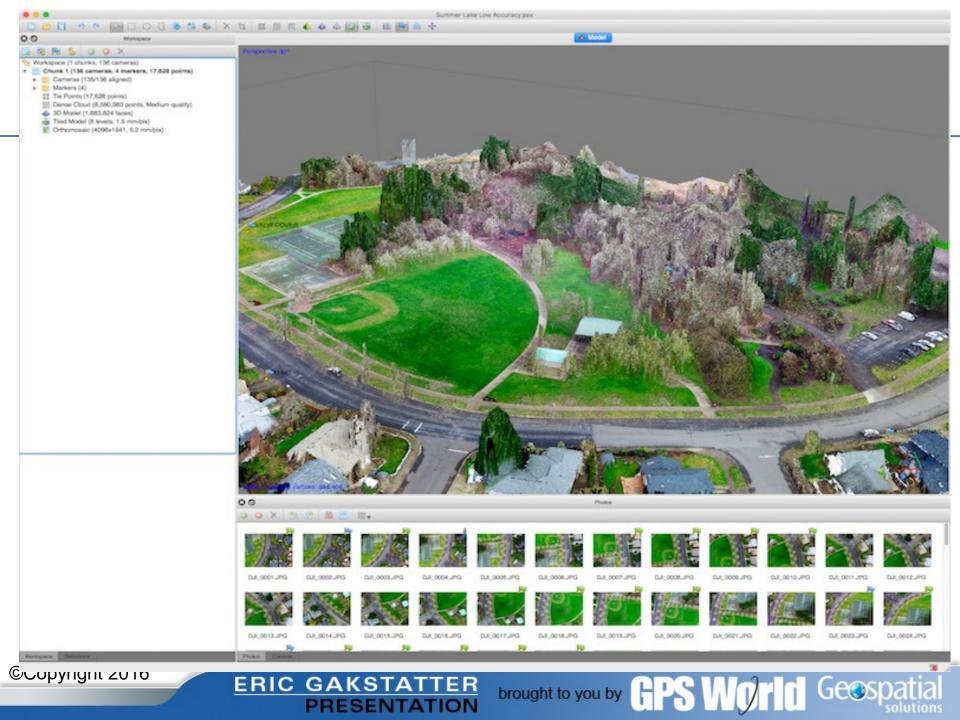
- -Standard photogrammetry toolset optimized for UAS.
- -Pix4D or Agisoft PhotoScan Pro. QGIS.
- -Match images efficiently and accurately.
- -Incorporates ground control.

ERIC GAKSTA

- -Produce DEMs/DSMs.
- -Produce orthophotos, 3D models, volumes and elevation contours.

brought to you by

-Processing computer (CPU/Memory/Video)







Geosp

GPS Worl


brought to you by

## Project Examples:

ERIC GAKSTATTER

PRESENTATION

#### What's Possible with a Consumer UAS?








# What quality of data can I squeeze from a \$1,000 consumer drone?





ERIC

GAKSTAT









Geo

- -DJI Phantom UAV quadcopter.
- -Mission planning software.
- -iPad Mini tablet computer w/ArcGIS Collector.
- -RTK GNSS receiver.

ERIC

GA

-Pix4D (Drone2Map) or Agisoft PhotoScan Pro image processing software.

brought to you by








brought to you by GPS WOT Geosp

#### Sample Projects

ERIC GAKSTATTER

PRESENTATION









Geo

- -Project YF. 30 acres.
- -Goal: produce orthophoto and 4K video of a stream tributary.

-Challenges: limited batteries (2), rental car didn't support charger, tried to do too much.

brought to you by

-Result: Success, with exception.

G

ERIC





# **First Mission**



#### **Google Earth**

#### 2cm/Pixel UAS







The Business and Technology of Global Navigation and Positioning

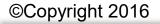
## **First Mission**



Geospatial



brought to you by GPS WOT C






The Business and Technology of Global Navigation and Positioning

## **First Mission**



Geospatial



brought to you by GPS WORLD







brought to you by



Geo

#### -Project RR. 5 acres.

# -Goal: produce orthophoto and elevation contours. Integrate with Google Earth.

## -Challenges: Weather, people.


-Result: Success.


ERIC


G

















Gee

- -Project WASCO. 160 acres.
- -Goal: Produce orthophoto and one foot elevation contours.
- -Challenges: Weather (rain, snow, temp, wind), homogeneous ground cover, batteries.
- -Result: Mostly success.

ERIC

-Lesson learned: Adjust camera settings to deal with low-light conditions.

brought to you by

# **GPS World** Third Mission

ERIC GAKSTATTER PRESENTATION



Geospatial



brought to you by GPS WOT



brought to you by GPS WOT'L

Geospatial utions

Geospatial

The Busin Global Na

**GPS World** 



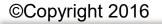
ERIC GAKSTATTER PRESENTATION

# **GPS World**

The Business and Technology of Global Navigation and Positioning



brought to you by GPS WOTIC Geospatial



# **GPS World** Third Mission



brought to you by GPS WORL Geospatial

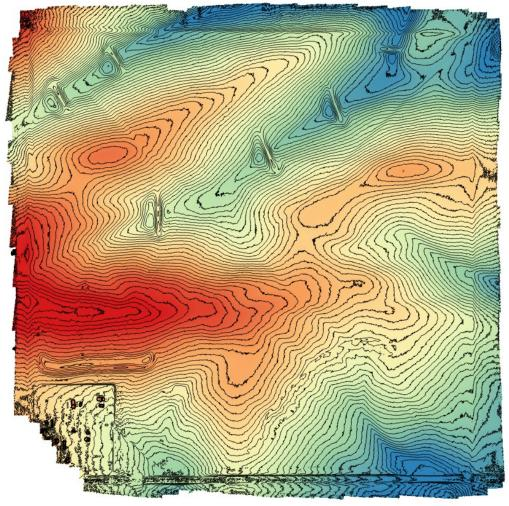


ERIC GAKSTATTER PRESENTATION





Geospa



ERIC GAKSTATTER

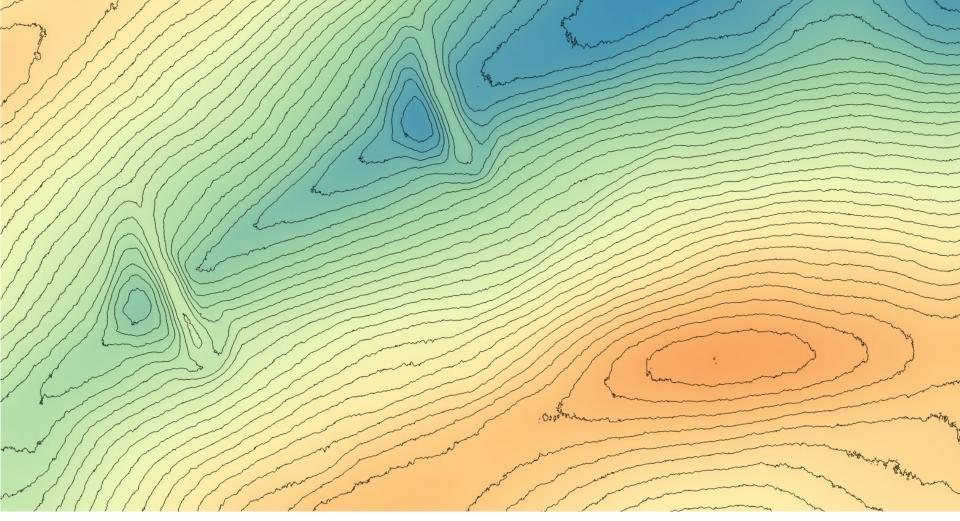
PRESENTATION

brought to you by GPS WOT C

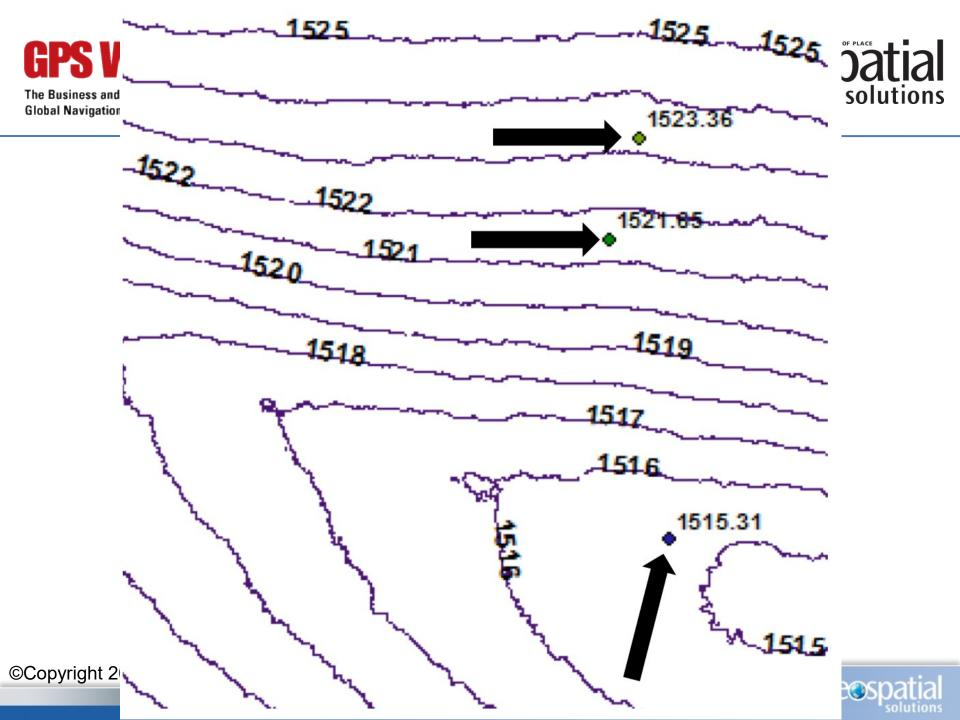


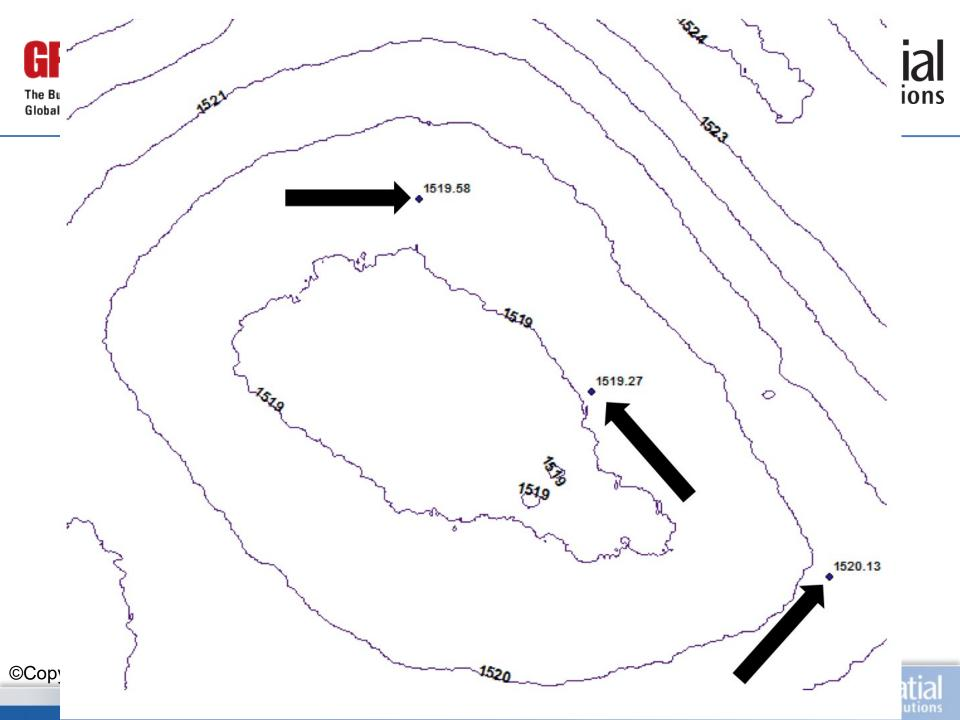
ERIC GAKSTATTER PRESENTATION

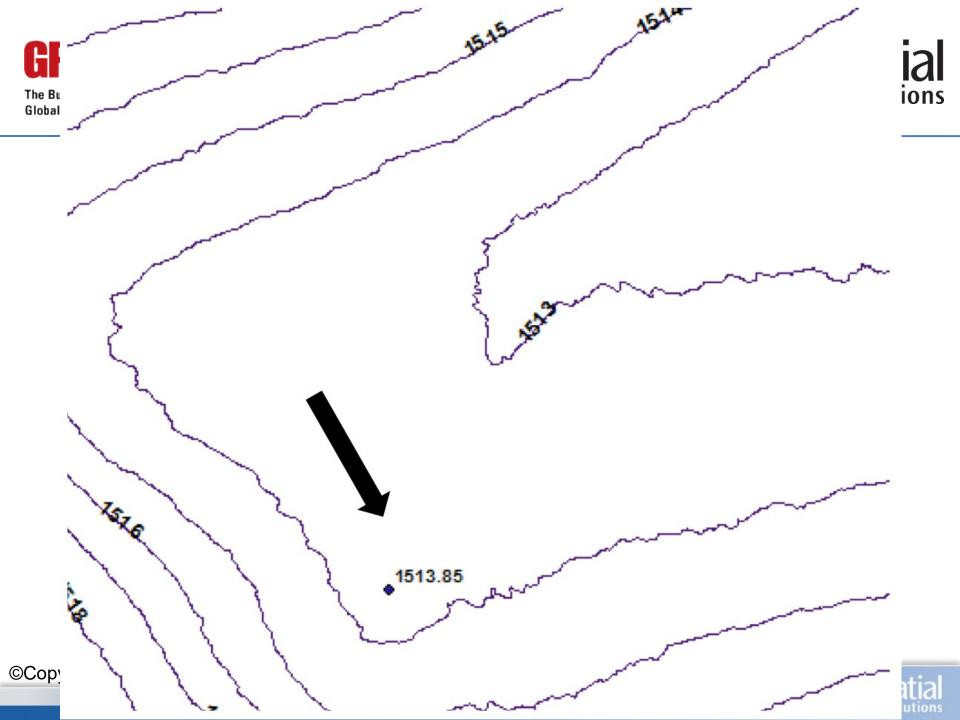














# Fourth Mission



Gee

- -Project KAN. ~300 acres.
- -Goal: Produce orthophoto and one foot elevation contours.
- -Challenges: Weather (rain, wind), batteries, timing (low-tide), birds, image processing.
- -Result: In progress.

ERIC

-Lesson learned: Adjust camera settings to deal with variable-light conditions.

brought to you by












Geosp

brought to you by

## Inspection – UAVs aren't all about mapping

ERIC GAKSTATTER

PRESENTATION


















## **UAS GOTCHAS**














Geo

#### -Batteries.

- -UAS and Controller (tablet computer)
- -300 acre project was at least 9 UAS battery swaps. On-site charging takes one hour per pack. Multi-pack charger is valuable.
- -Set hard limit on battery time. Battery capacity is 23 minutes. I set to 18 minutes.

brought to you by



ERIC







Gee

- -Weather.
- -Wind, rain and snow are a problem.
- -Ideally wind below 10mph.

ERIC

G

-No rain.

Image processing software has a difficult time when the images are blanketed by snow/dirt/trees. Images may not match up.
Camera control for varied light conditions.

brought to you by







Gee

- -Processing a lot of images takes a lot of computer horsepower.
- -300 acres produces about 3,000 JPG images @ 5MB each (12MP camera) when flown in one direction at 80% overlap.
- -A dedicated high-end "gaming" computer takes several hours to process the data.

brought to you by




ERIC

## Comments?

brought to you by GPS WOLL Geospa


# Questions?







Geos



Eric Gakstatter Contact Information: egakstatter@gpsworld.com

brought to you by

Subscribe to Survey Scene and Geospatial Weekly Newsletters at **www.gpsworld.com/newsletters** 

Subscribe to GPS World Magazine at www.gpsworld.com/subscribemag

ERIC GAKSTAT