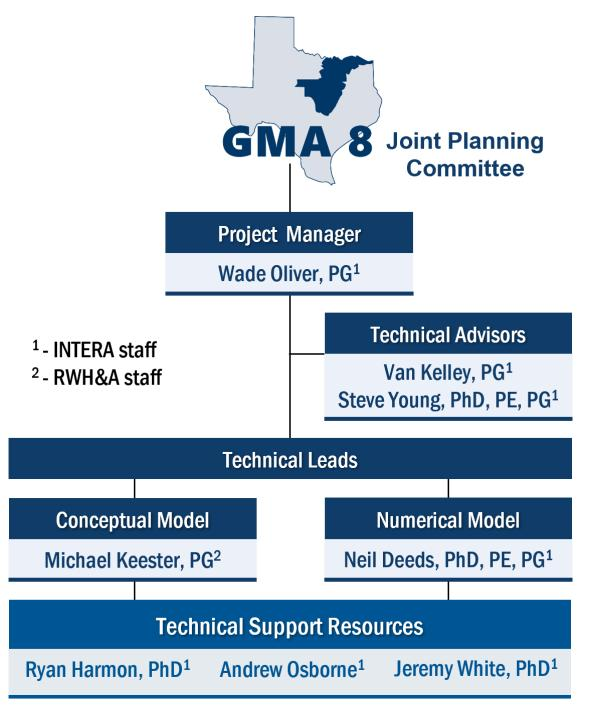
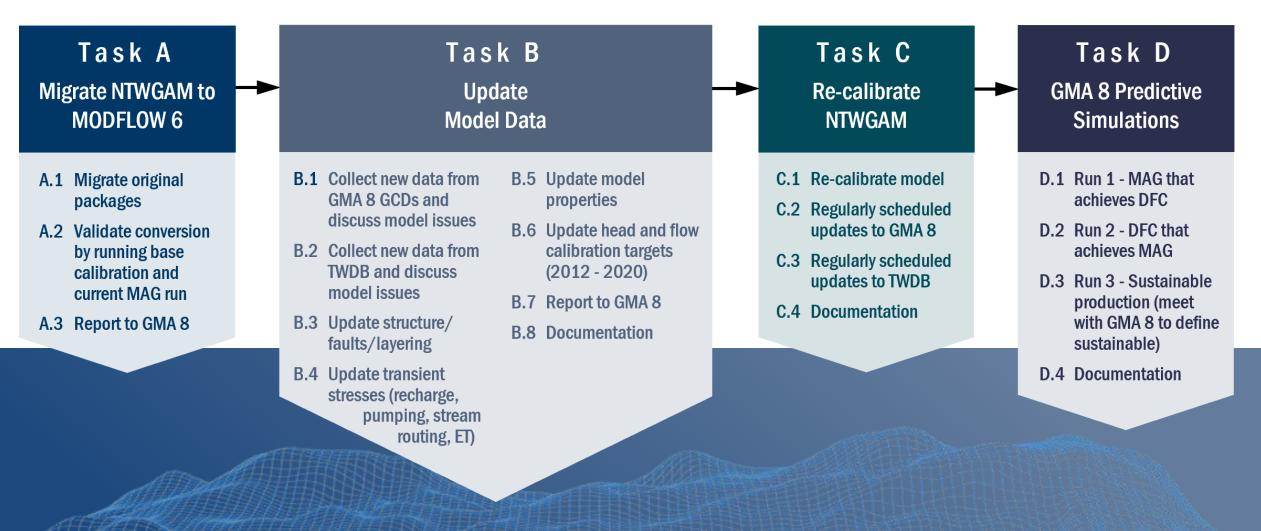
Groundwater Management Area 8 June 27, 2023 Northern Trinity and Woodbine Aquifers GAM Update Stakeholder and Kickoff Meeting

Model Objectives

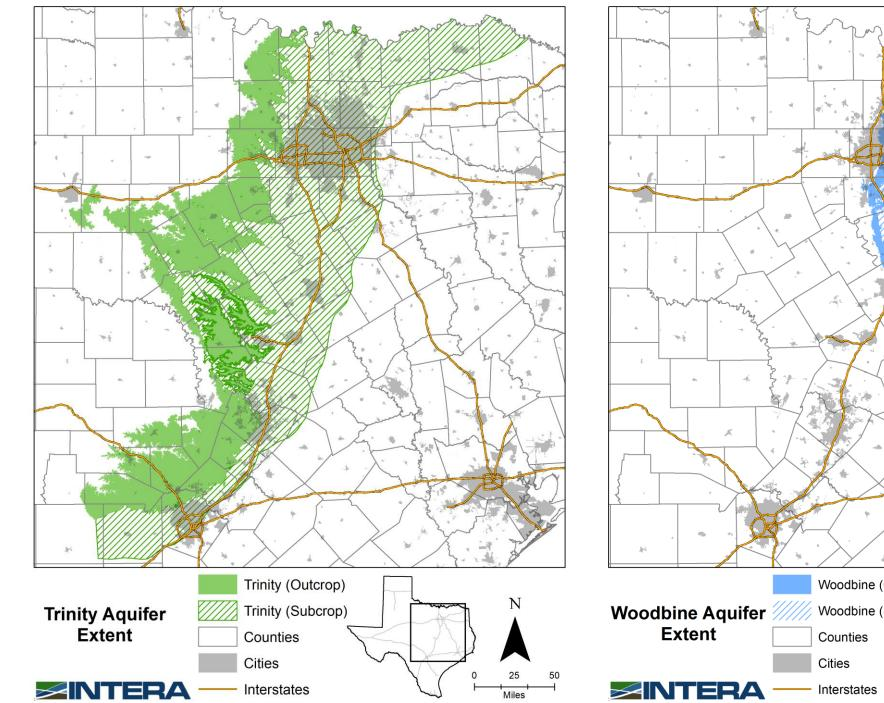
- Improve conceptual understanding of flow in the Trinity and Woodbine Aquifers
- Provide up-to-date tool for use in developing desired future conditions (DFCs) and modeled available groundwater (MAG)
- Develop tool useful for water planning by both public and private entities

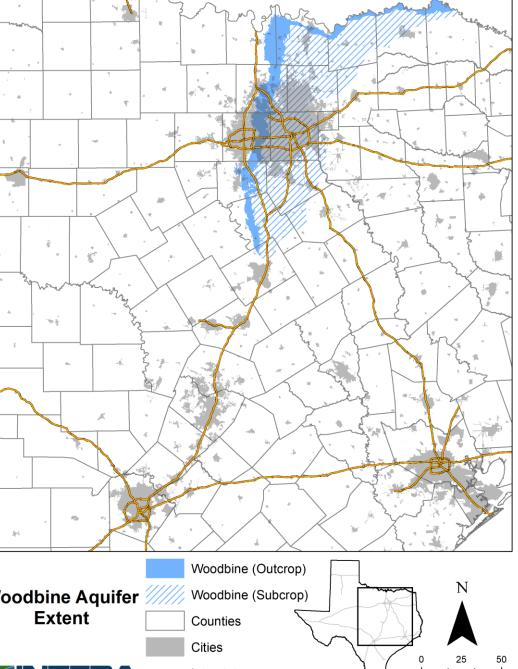


Workflow

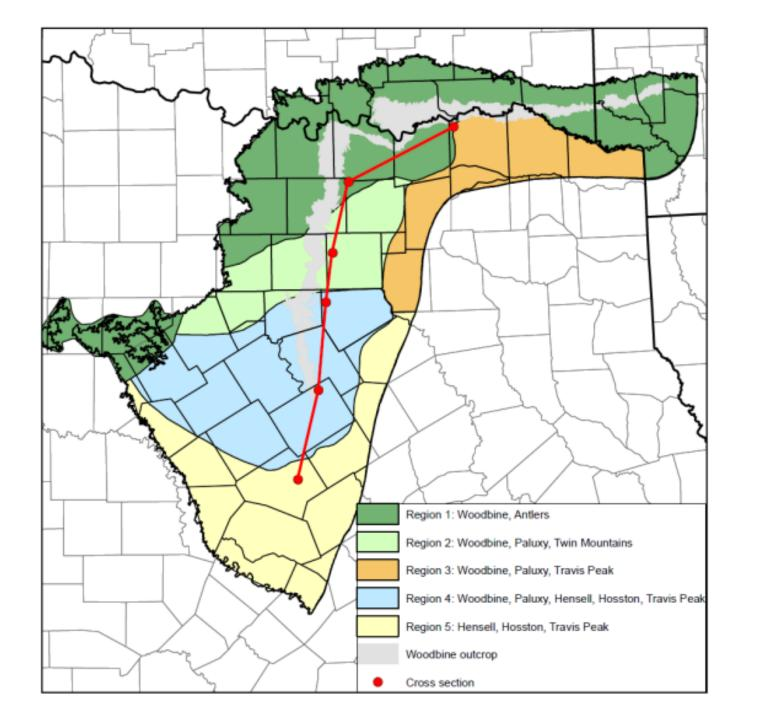






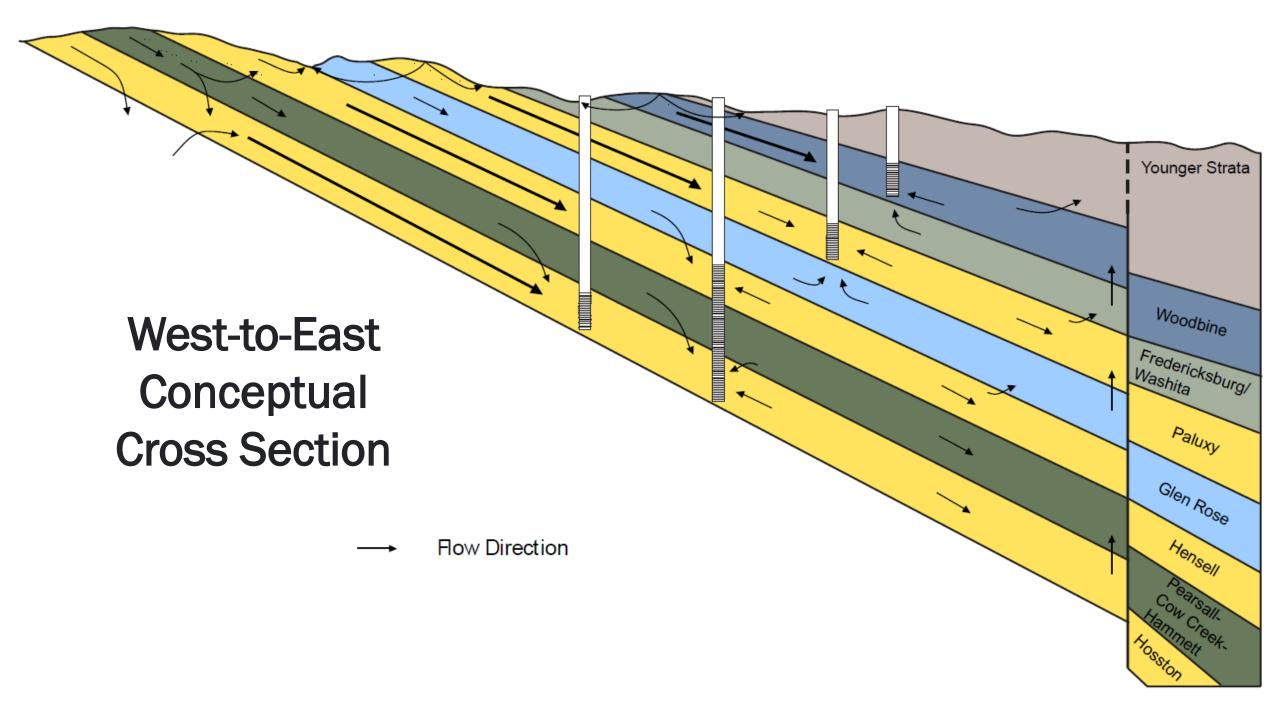


Miles



Aquifer Regions





Groundwater Availability Modeling (GAM) Program

Dynamic tools for water planning in Texas

Purpose

To develop tools that can be used to help Groundwater Conservation Districts, Regional Water Planning Groups, and others understand and manage their groundwater resources.

Periodically Updated

GAMs are updated when new relevant data becomes available



Freely Available

GAM reports are available online and all models are standardized and well documented

Public Process

Transparent development process where model development is recorded in steps





Groundwater Availability:

Desired Future Conditions (DFCs) +Groundwater Availability Model

(GAM)

=

Modeled Available Groundwater (MAG)

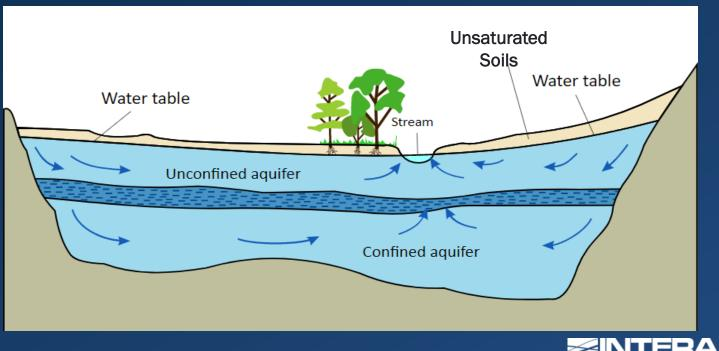


Groundwater Modeling



Aquifers and Confining Units


- An <u>aquifer</u> is a body of permeable rock which contains or transmits an economically viable quantity of groundwater
- Aquifers can be either <u>unconfined</u> (in communication with surface air pressure) or <u>confined</u> (isolated from surface air pressure)
- A <u>confining unit</u> is an impermeable rock layer which prevents flow between rock layers




Aquifer Properties

- Hydraulic conductivity
 - the ease with which water is conducted through a porous material
 - related to permeability and transmissivity

Gravel and Coarse Sand



Finer Sands



Clay and Silt



Less Permeable Lower Conductivity

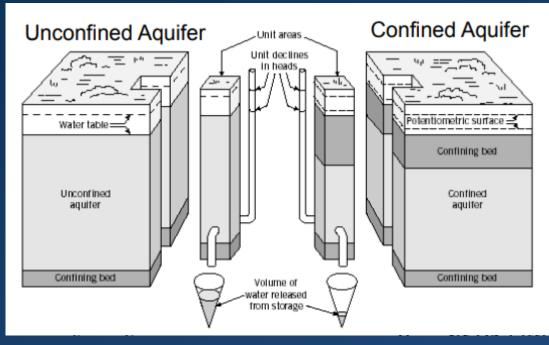


More Permeable Higher Conductivity

Aquifer Properties

- Storativity
 - The volume of water released from a confined aquifer per unit area of the aquifer and per unit reduction in hydraulic head

- Specific Yield
 - The volume of water released from an unconfined aquifer per unit area of the aquifer and per unit reduction in water table elevation



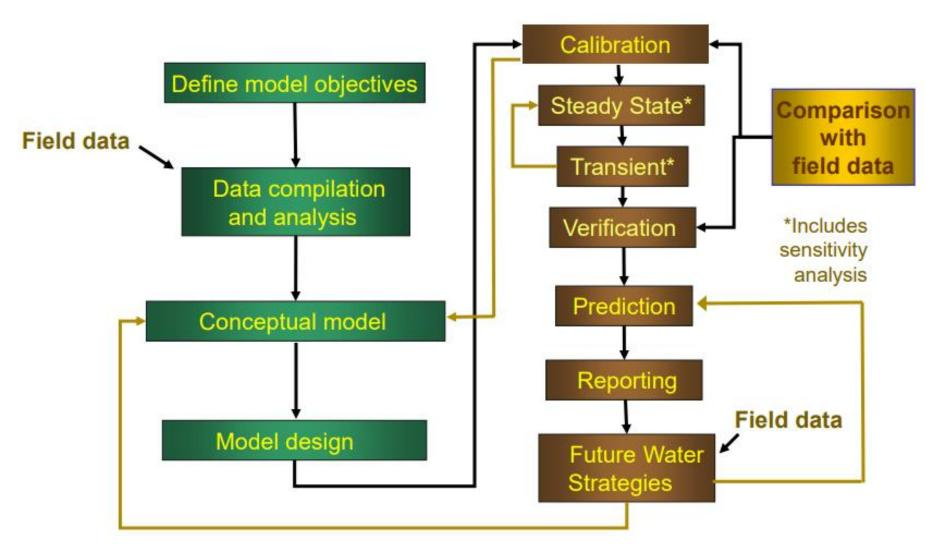
Heath (1983)

Why Groundwater Flow Models?

- Groundwater is more difficult to observe and measure than surface water
- Aquifers are complex, and predicting groundwater behavior depends on their physical properties
- Groundwater models are tools which aim to integrate dozens of variables dictating the flow within the aquifer(s) of interest
- The aim is to provide a comprehensive and accurate estimate of groundwater behavior through time

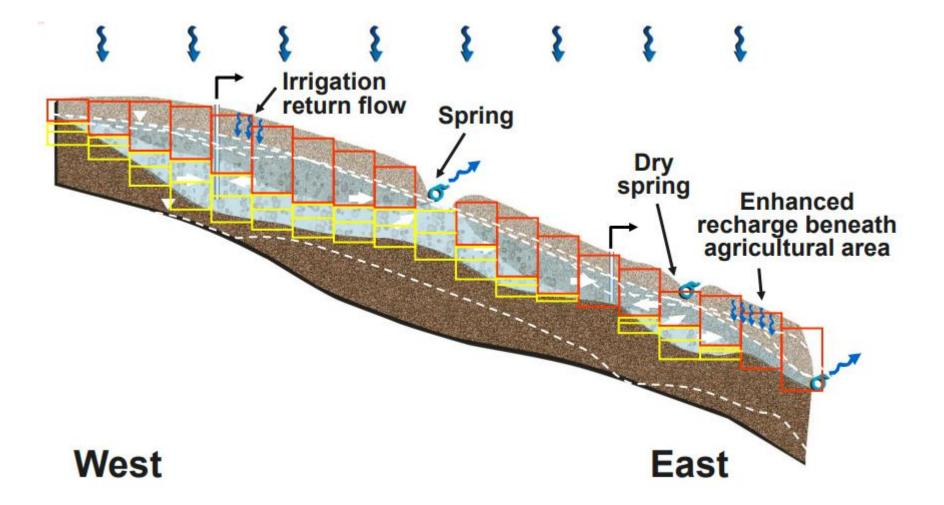


Modeling Protocol





Start with Conceptual Model, Divide into Cells





Progress Update

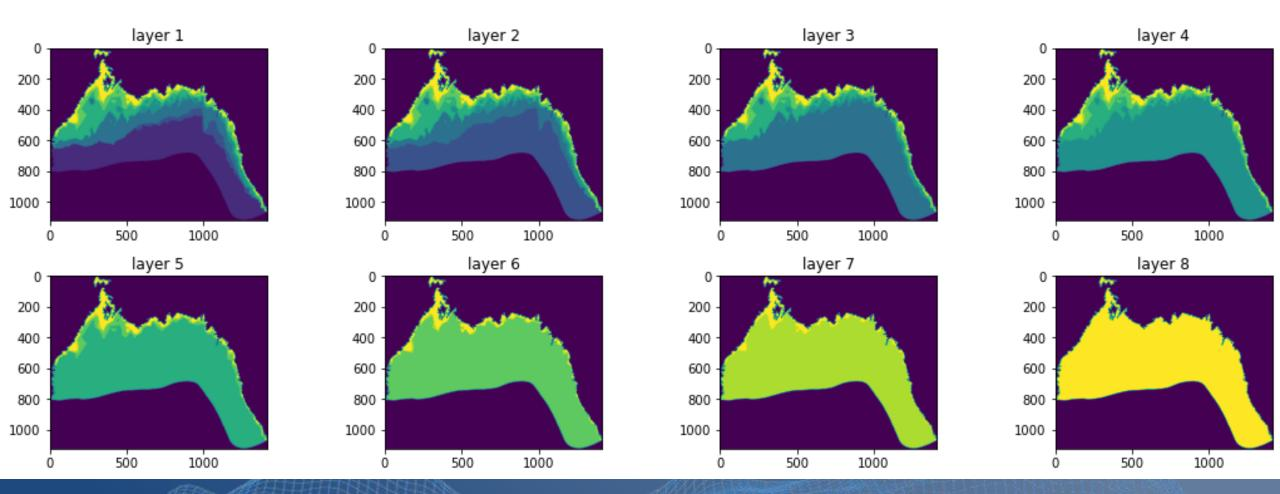
- The NWT model was converted to MF6 and the properties match.
- The pass-through layers were changed to -1 in MF6 IDOMAIN.
- The NWT calibrated model runtime is ~3hrs. The MF6 model runtime is 1.7 hr with the -1s in IDOMAIN.
- Currently working on generating simulated observations corresponding to NWT calibration targets.
- Simulated heads with MF6 are not identical to NWT but head maps do look identical.
- Both the "total water in" and "total water out" is different by only 0.41% between MF6/NWT. The greatest difference is in the RIV inflows by 2%



MODFLOW NWT to MODFLOW 6 Conversion

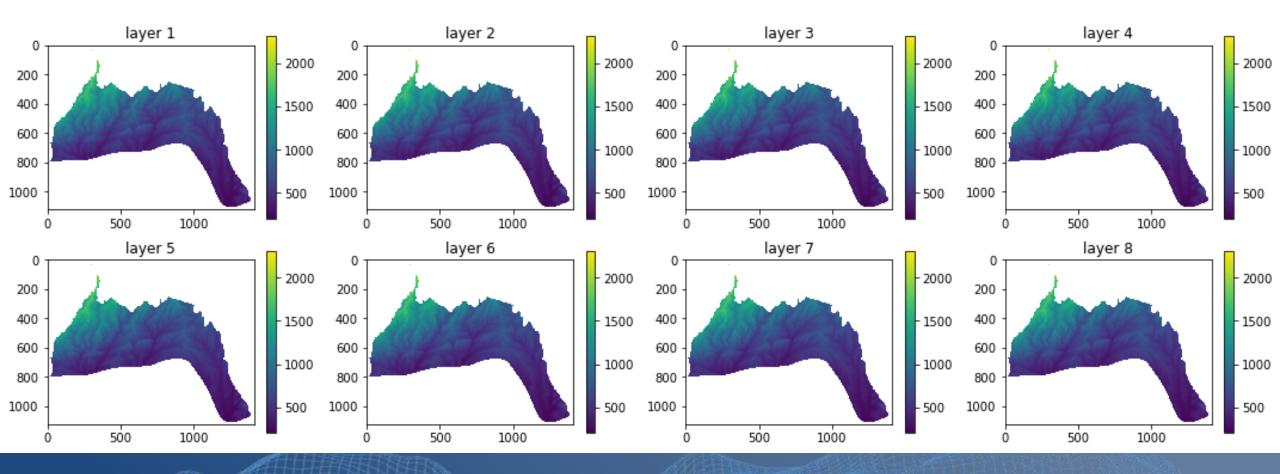


MODFLOW NWT - IBOUNDS






MODFLOW NWT – Starting Heads



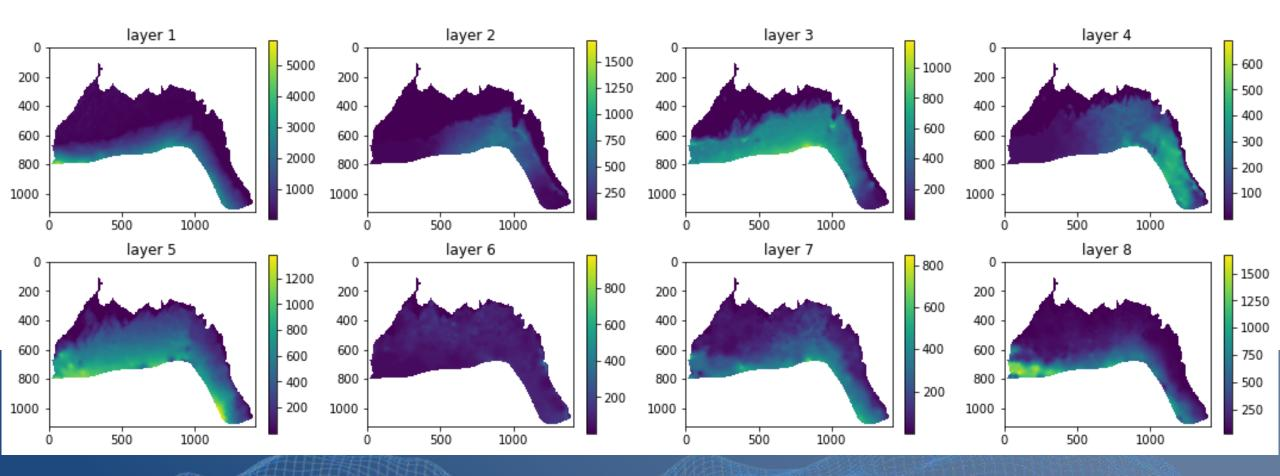


MODFLOW 6 – Starting Heads



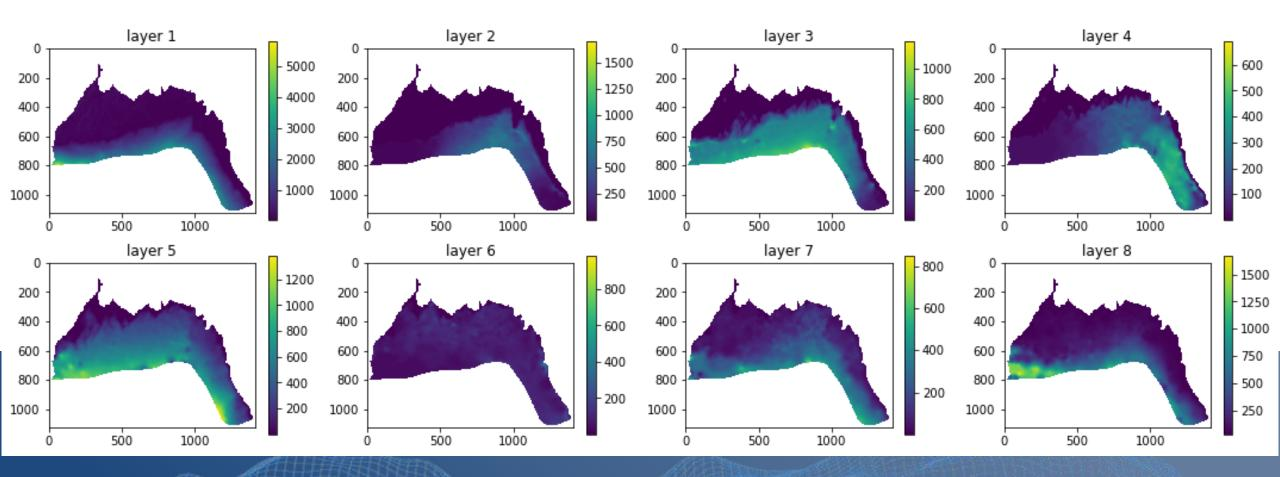


MODFLOW NWT – Thickness



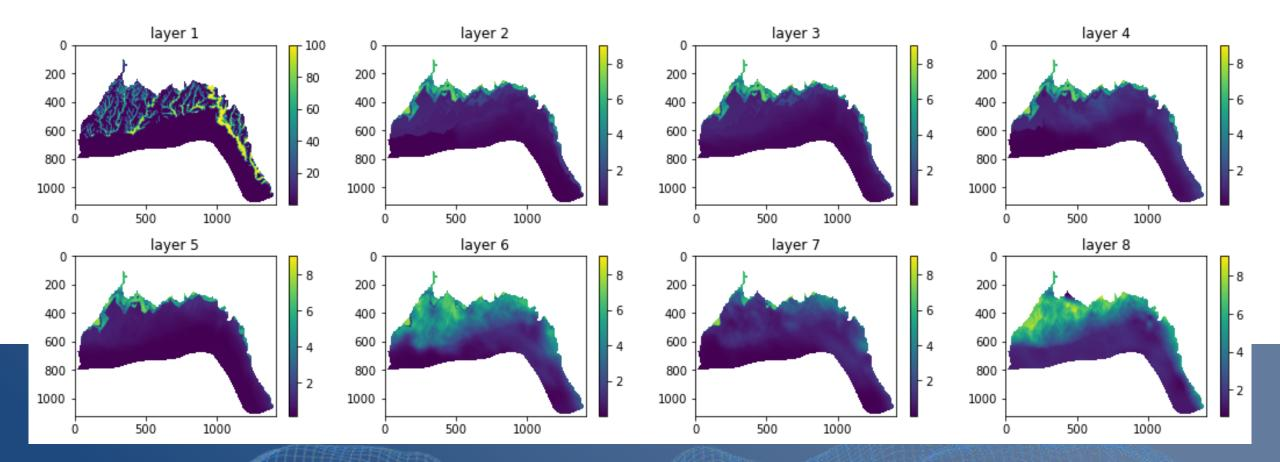


MODFLOW 6 – Thickness



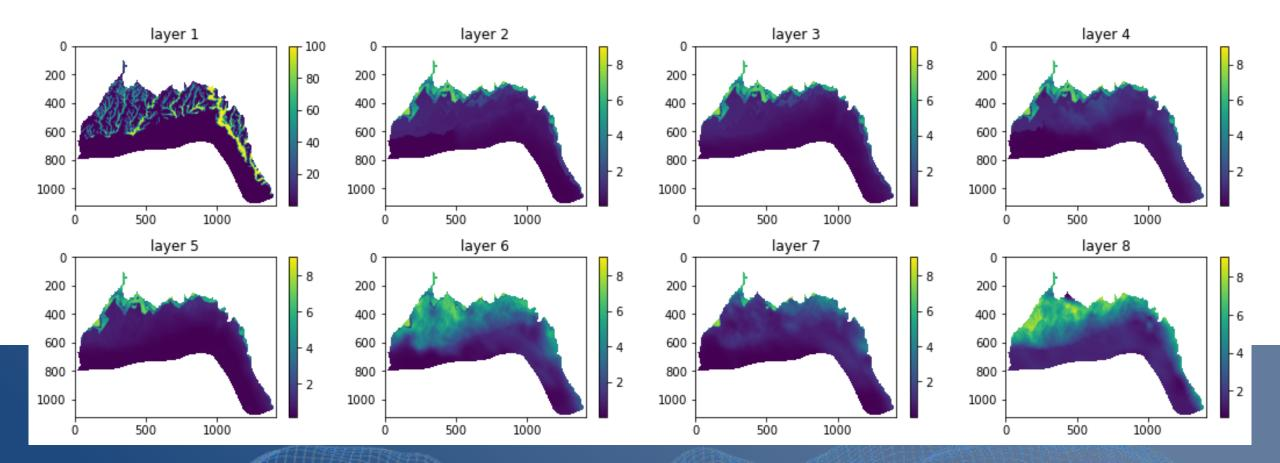


MODFLOW NWT – Horiz. Hydraulic Conductivity





MODFLOW 6 – Horiz. Hydraulic Conductivity





Data Request – Need by July 31st

- Measured water levels if you have any that are not available through the TWDB Groundwater Database
- Geophysical logs LAS format is best, but images work as well.
- Pumping records This is one of the most difficult items in model development.
- Aquifer test data This includes single or multiple-well tests.
- Spring flow measurements Please include flow rate, date, location, and spring name (if applicable).
- **Relevant district-scale reports** If your District has completed or funded studies that pertain to the Trinity and/or Woodbine aquifers since the last model was developed, please share these.
- Other relevant information



Timeline Driver – Joint Planning

Not later than May 1, 2021, and every five years thereafter, the districts shall consider groundwater availability models and other data or information for the management area and shall propose for adoption desired future conditions for the relevant aquifers within the management area. (TWC 36.108(d))

Relevant Dates for Last Round of Joint Planning

- October 27, 2020: Proposed DFCs for adoption
- July 6, 2022: Adopted by GMA 8 (modified)



Model Update Schedule

| | Mar-23 | Apr-23 | May-23 | Jun-23 | Jul-23 | Aug-23 | Sep-23 | Oct-23 | Nov-23 | Dec-23 | Jan-24 | Feb-24 | Mar-24 | Apr-24 | May-24 | Jun-24 | Jul-24 |
|--|--------|--------|--------|--------|--------|--------|--------|--------|--------|--------|--------|--------|--------|--------|--------|--------|----------|
| Task A : Migrate NTGAM to MODFLOW6 | | | | | - | | | | | | | | | | | - | <u> </u> |
| Task B : Update Model Data | | | | | | | | | | | | | | | | | |
| Task C : Recalibrate NTGAM | | | | | | | | | | | | | | | | | |
| Task D : GMA 8 Predictive Simulations | | | | | | | | | | | | | | | | | |
| Task E : Meetings and Coordination | | | | | | | | | | | | | | | | | |



Questions?