

WEST VIRGINIA DEVELOPMENT OFFICE 1900 Kanawha Boulevard East Charleston, WV 25305-0311 Toll free: (800) 982-3386 Office: (304) 558-2234 • WVDO.org

AVAILABLE SPACE POINT PLEASANT DEPOT



POINT PLEASANT, WEST VIRGINIA

LOCATION

Address - 2601 Madison Avenue Point Pleasant, WV 25550

Located in City Limits - No

Zoning - M-2 General Industry

County - Mason

Located in Business/Industrial Park - Yes

Can the Buildings be Multi-Tenant - Yes

SIZE

Total Available Sq. Ft. - 220,500 +/- (25 buildings total, 8 warehouses, 3 maintenance buildings, 1 administrative office, several support buildings and 1 prefabricated guard house)

Total Available Acres - 83.70

TRANSPORTATION

Interstate/4 Lane Highway - 3.6 miles to US Route 35 Commercial Airport - 61 miles to Yeager Airport Railroad - CSX Railroad Siding - None Navigable Waterway - Ohio River

On-Site Barge Facility - None

UTILITIES

Electricity - Appalachian Power Company Voltage -

Phase -

Gas - Mountaineer Gas Company

Size of Service Line -

Gas Pressure -

Water - City of Point Pleasant

Size of Service Line -

Static Pressure -

Residual Pressure -

Excess Capacity of Treatment Plant (GPD) -

Sewer - City of Point Pleasant

Size of Service Line -

Excess Capacity of Treatment Plant (GPD) -

Telephone Supplier - Frontier

Switching -

Broadband Service -

SALE/LEASE

Sale Price - For lease only

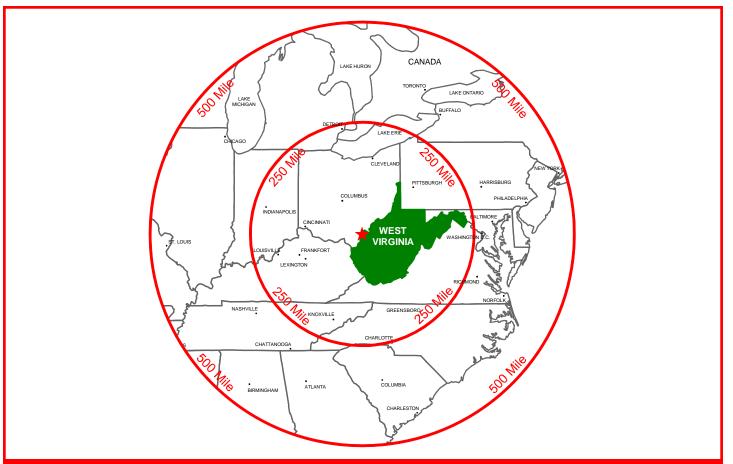
Sale Terms - For lease only

Lease Price - Negotiable

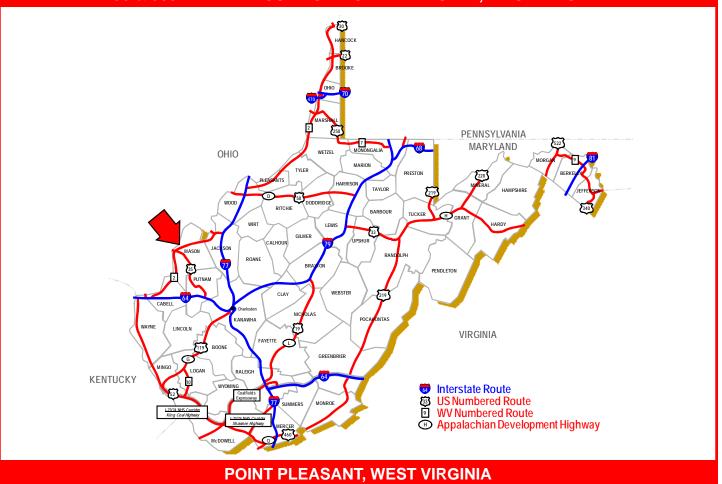
Lease Terms - Negotiable

Available Purchase or Lease Date - Immediately

FOR FURTHER INFORMATION CONTACT
Name:
Company:
Address:
Phone:
Mobile:
Fax:
Email:
Website:
REMARKS
Disclaimer: The information contained herein is from multiple sources and is provided as a convenient guide. It is deemed reliable, but is not
Disclaimer: The information contained herein is from multiple sources and is provided as a convenient guide. It is deemed reliable, but is not guaranteed, and is subject to change without notice. It is your responsibility to independently confirm its accuracy and completeness.



250 & 500 MILE RADIUS FROM POINT PLEASANT, WEST VIRGINIA



Legal Description

Being a tract or parcel of land situate on the waters of the Ohio River at the mouth of the Old town creek, in the town of Point pleasant and Lewis district. Mason County, West Virginia and being more particularly described as follows:

Being at a fence post. Found, on the Western Right of Way Line the B & O Raid road,; thence with said right of way

S 10° - 30' W 3922.05 feet to a 5/8-inch diameter Rebar & Cap, set; thence

N 79° - 33' W 50.00 feet to a one inch Iron Pipe, found, corner to Amherst Industries,;

N 10° - 30° E 1425.02 feet to a point from which a 5/8-inch diameter Rebar & Cap, set bears N 79° 30' W 0.39 feet; thence

N 11° - 25' W 161.72 feet to a 4 inch gate post, found,; thence

N 69° - 29' W passing an Iron Rail, found, at 890.82, 950.00 feet more or less to a point at the Ohio River; thence with sais river in an upstream direction

N 07° - 10' W 836.06 feet to a point; thence

N 08° - 21' W 520.07 feet to a point; thence

N 11° - 21' W 279.96 feet to a point; thence

N 16° - 11' W passing the mouth of Old town Creek at 340 feet, 779.43 feet in all to a point; thence leaving said river

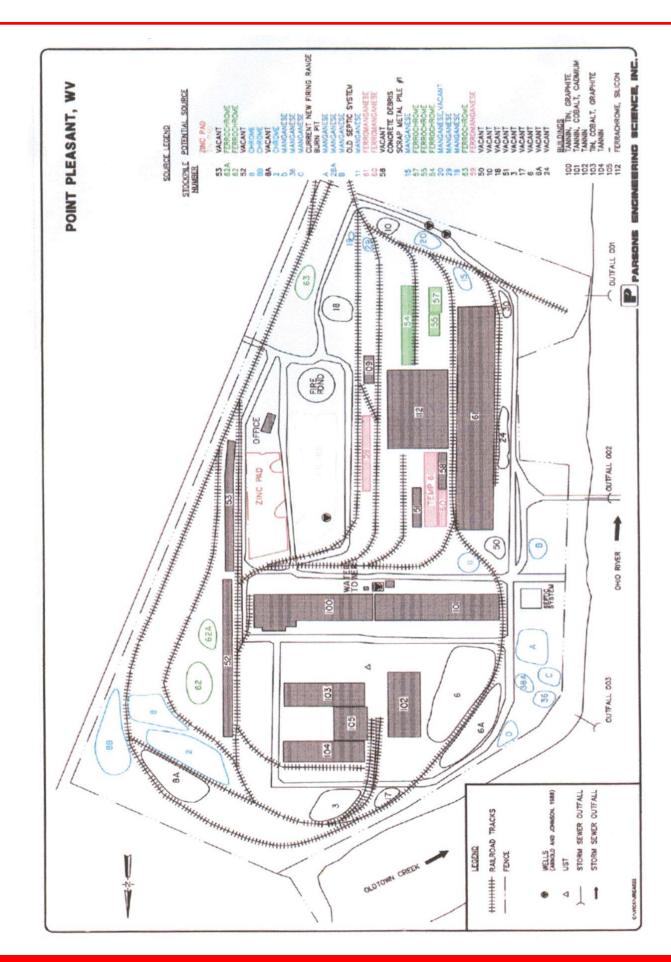
N 89° - 13' E passing a 5/8-inch diameter Rebar & Cap, set at 66.1 feet, 565.50 feet in all to a 5/8 inch diameter Rebar & Cap, set; thence

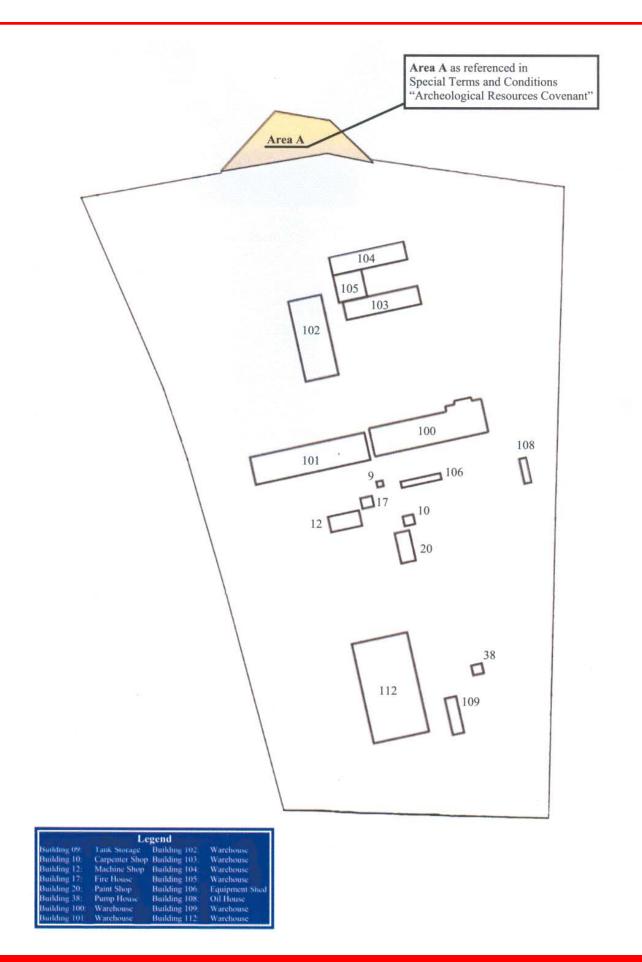
N 53° - 21' E 314.83 feet to a fence post, found,; thence

S 73° - 11 E 224.58 feet to a fence post, found,; thence

S 40° - 31' E 219.53 feet to a fence post, found,; thence

S 73° - 49' E 777.70 feet to a place of beginning and containing 83.70 Acres more or less as surveyed by Timothy H. Kinder of American Land Surveying Inc. and as shown on a plat hereto and made part of the description.







Adjacent Property



Mineral Ore Pad



Pump House



Warehouse Building # 102




Warehouse Buildings # 103, 104, 105 Loading Docks



Ore Pile



Building # 102 and 103



Maintenance Warehouse



Maintenance Warehouse



Railcar Mover