## Exhibit \$1 Sidewalk Section

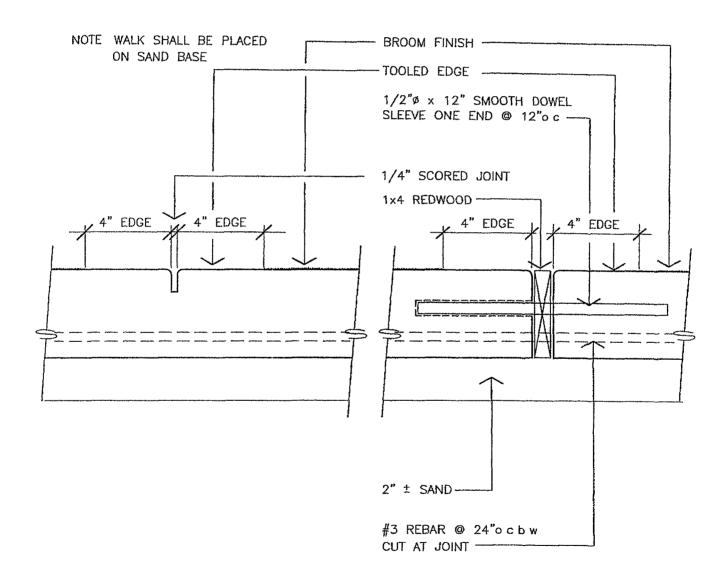


Exhibit F1
Upgraded Wood Fence Section

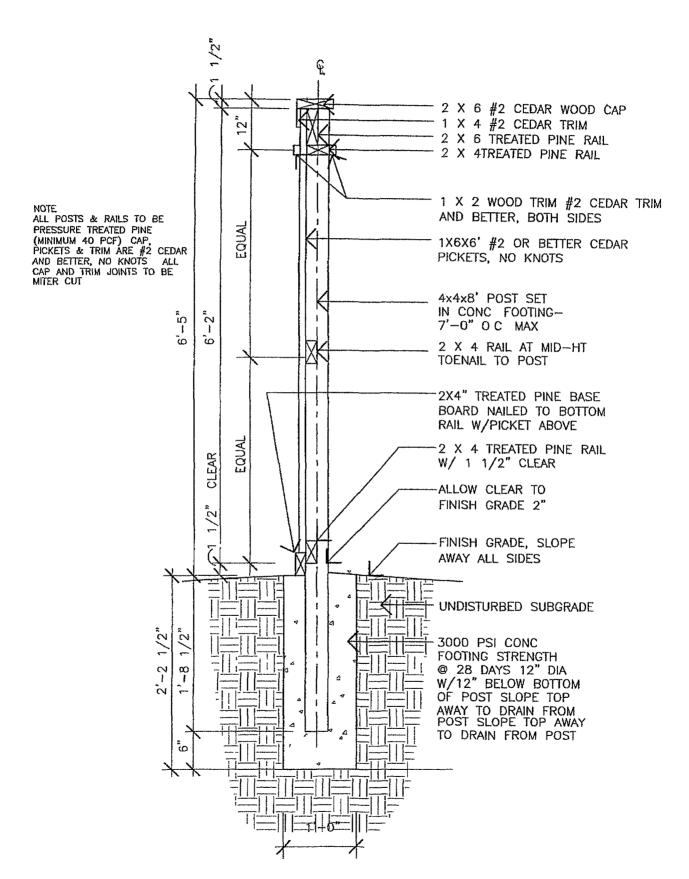


Exhibit F2
Upgraded Wood Fence/ Elevation

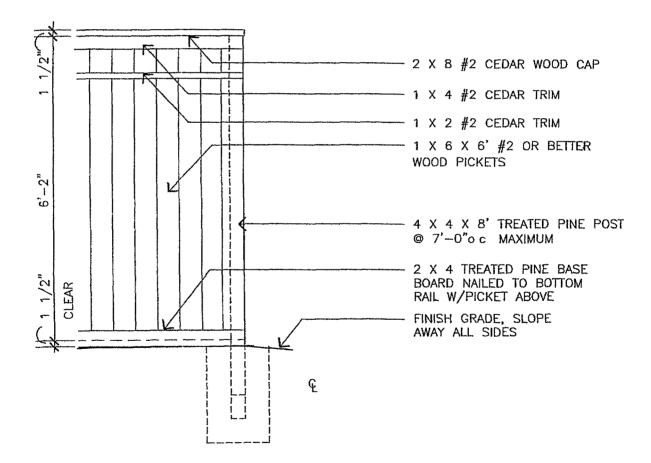


Exhibit F3
Upgraded Wood Fence/ Plan View @ Column

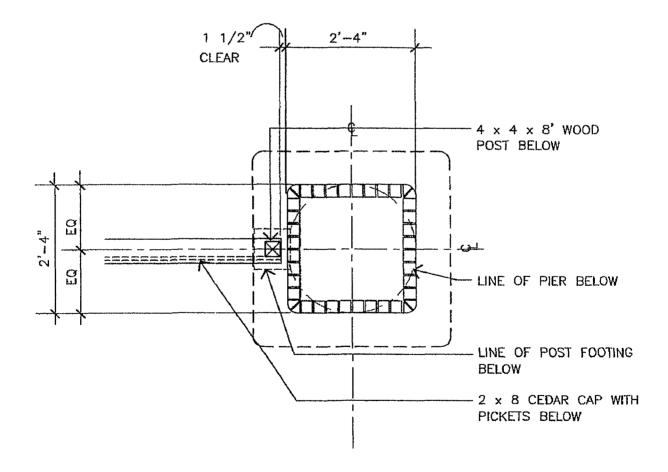


Exhibit F4
Wood Fence/ Elevation

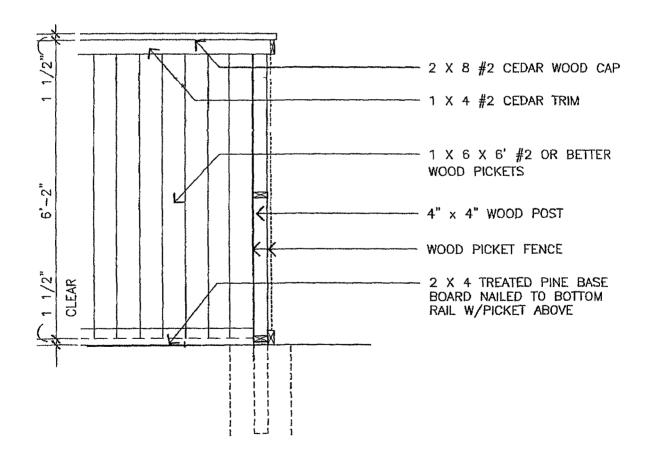
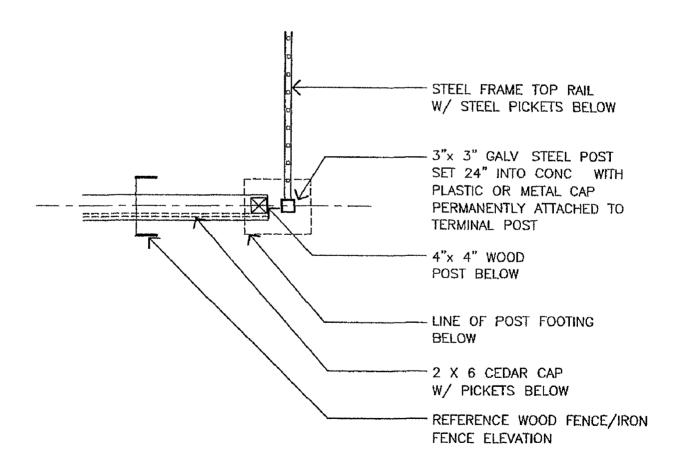


Exhibit F5
Wood Fence @ Iron Fence/ Plan View



## Exhibit F6 Iron fence @ Column

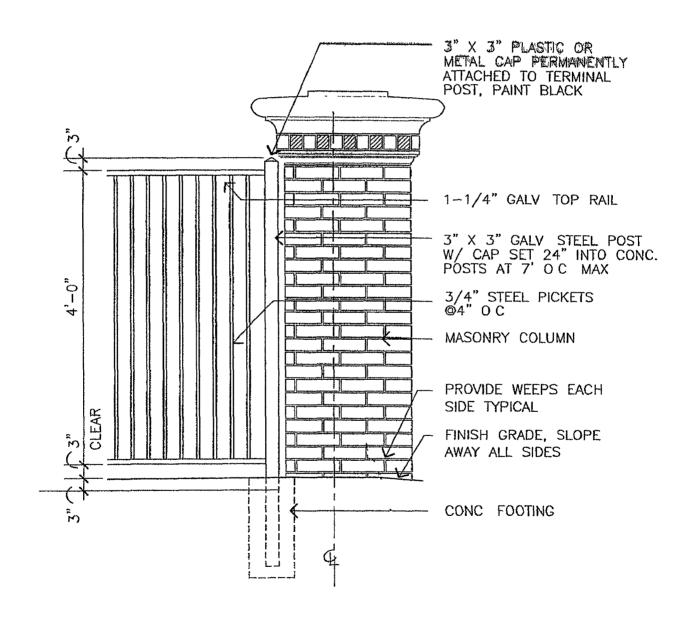
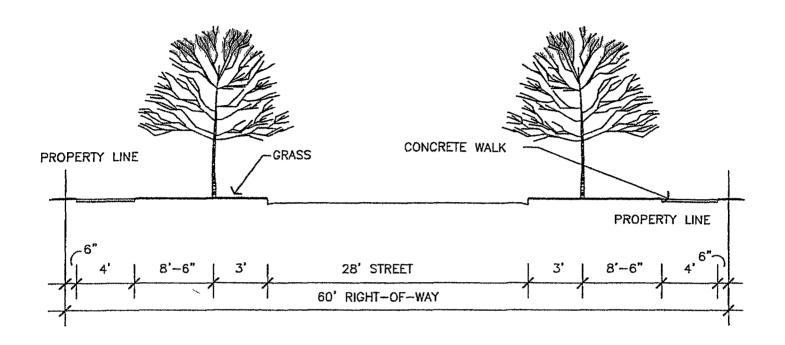


Exhibit L1
Street Tree Planting @ 60' r.o.w.



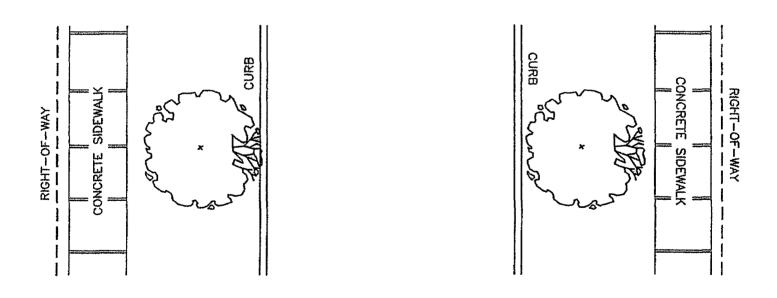
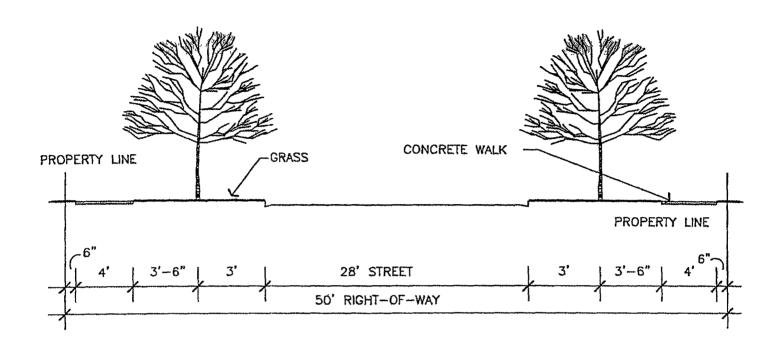


Exhibit L2 Street Tree Planting @ 50' r.o.w.



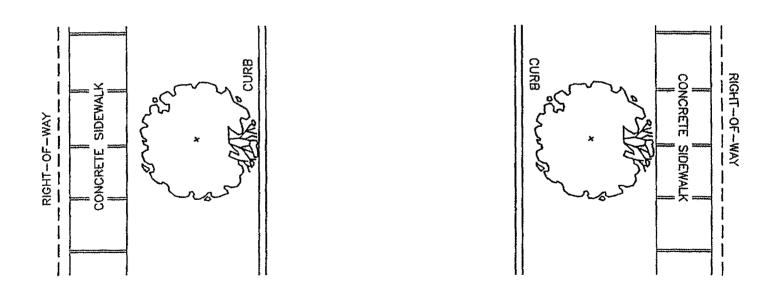


Exhibit L3
Production Lot Planting Plan/Interior Lot

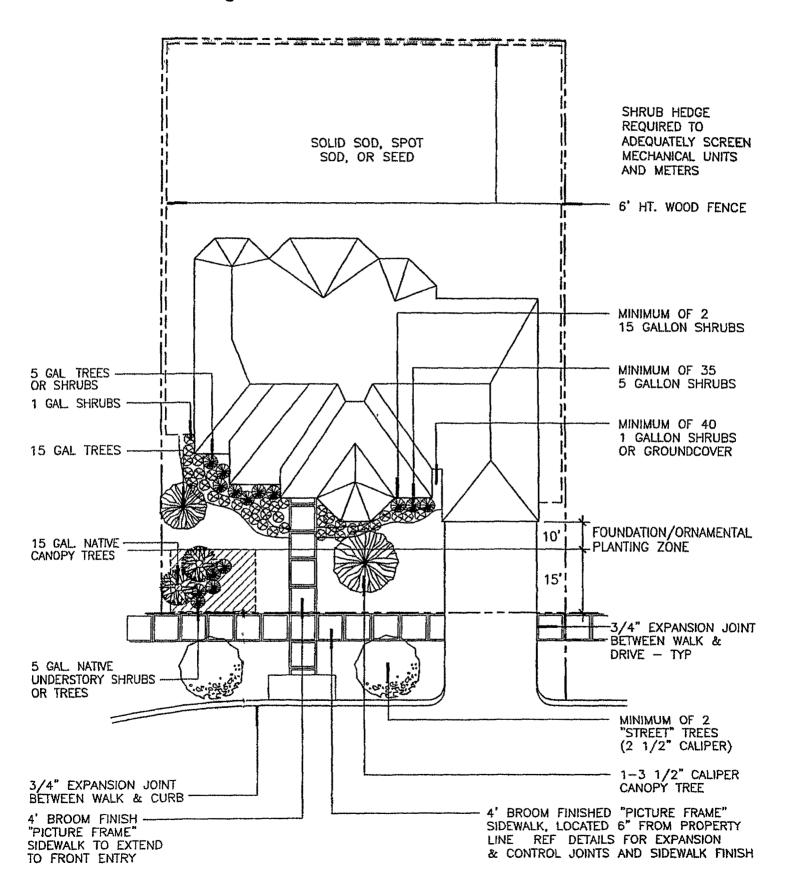


Exhibit L4
Production Lot Planting Plan/ Corner Lot

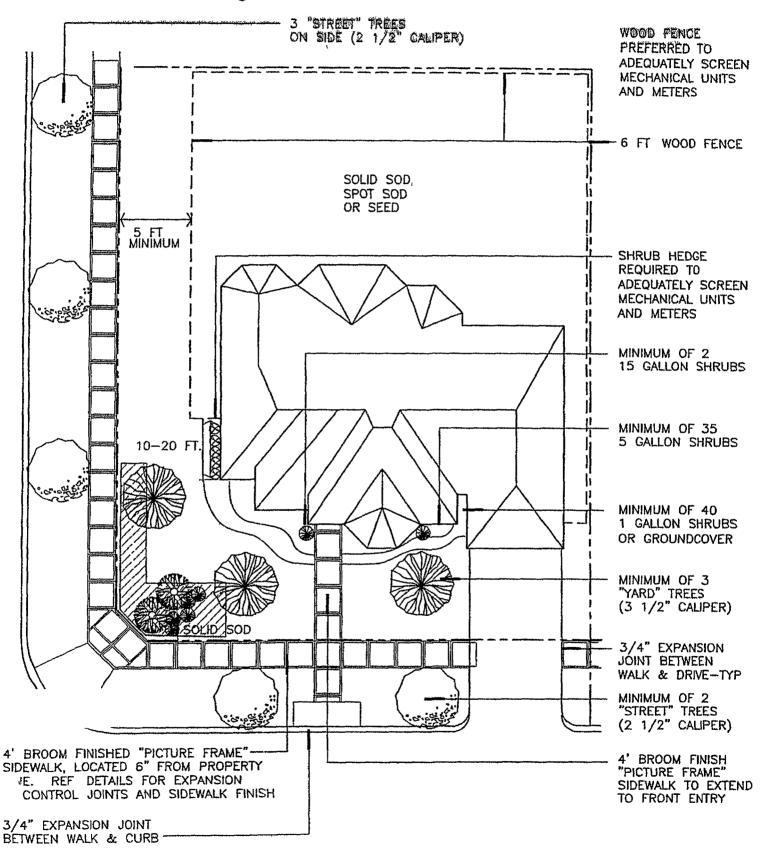


Exhibit L5
Screening Plan for Adjacent Garages

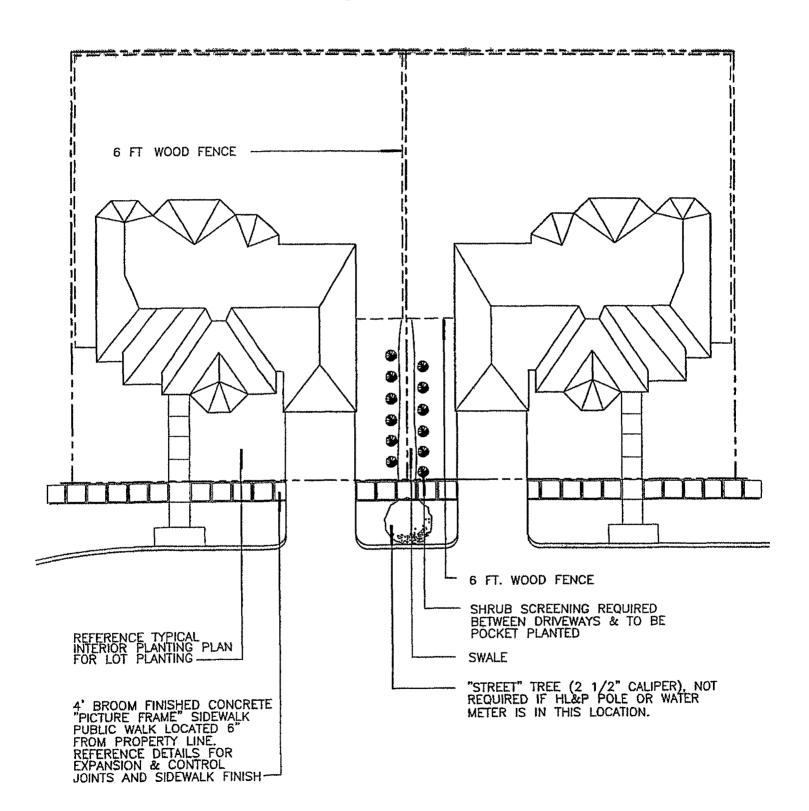
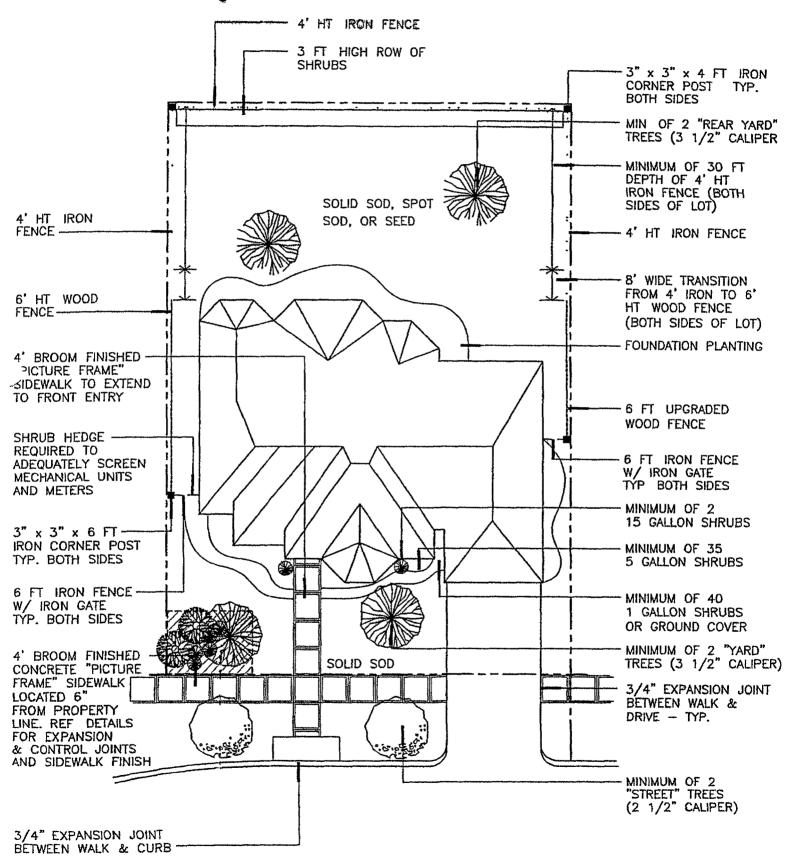
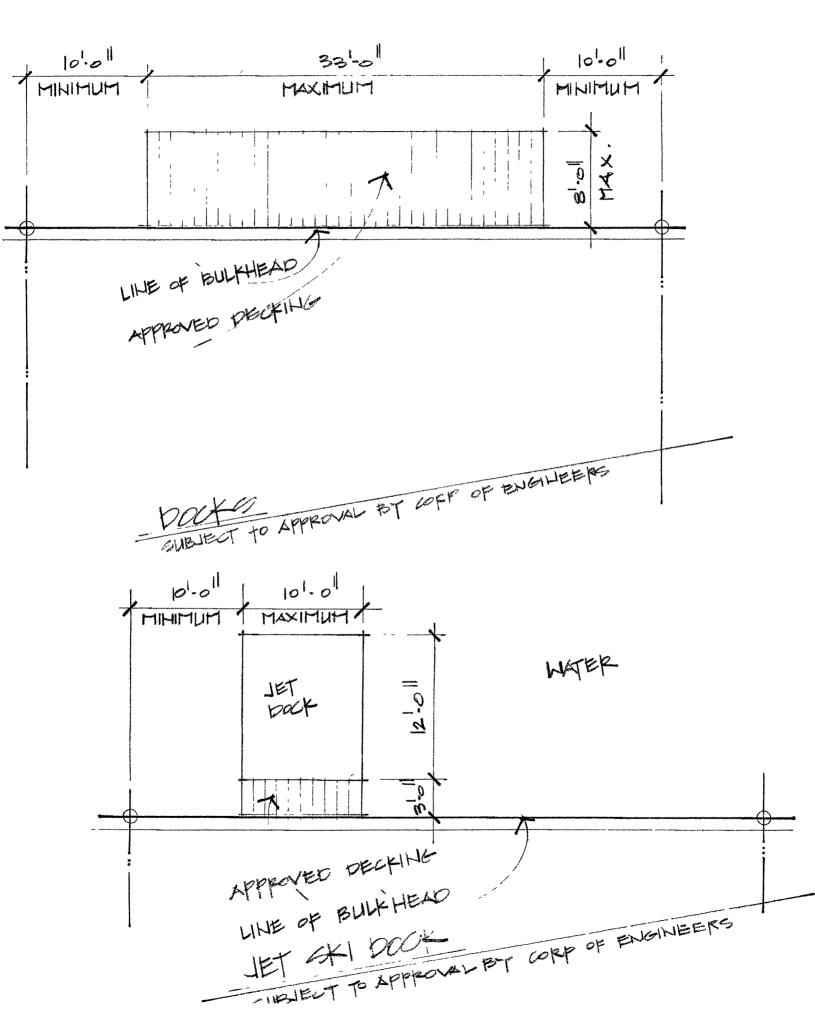
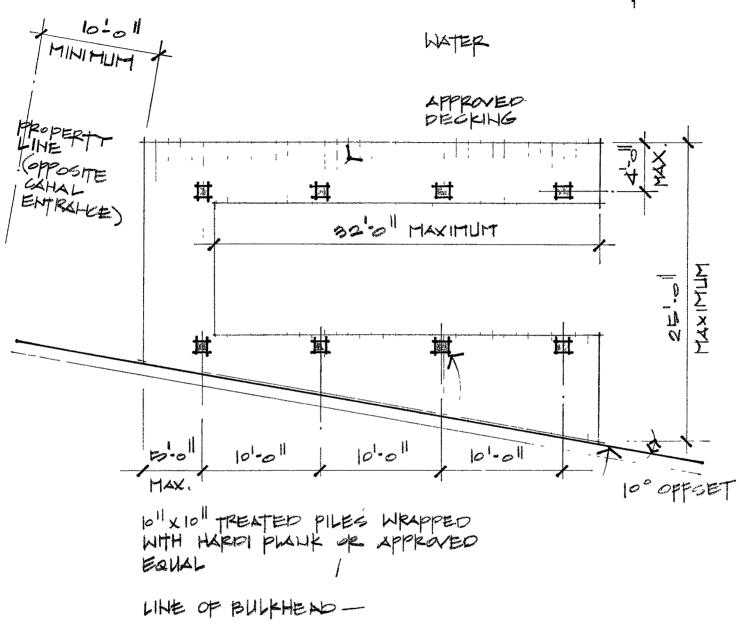


Exhibit L6
Custom Lot Planting Plan





CAHAL EHTRAHCE



BOXT DOCK / BOXT HO JOSE

SUBJECT TO APPROVAL BY COSEP OF ENGINEERS

PROPERT-