Implementation on Soil Classification Crop Suggestion By Machine Learning Algorithm

Snehal Mule, Prof. Mandar Sohani

Department of Computer Engineering, Vidyalankar Institute of Technology, Wadala, Mumbai

Abstract: Agriculture is the essential source of food flexibly in all the nations of the world-regardless of whether immature, creating or created. Other than giving food, this area has commitments to pretty much every other division of a nation. As per the report, 2017, around 17 % of the nation's Gross Domestic Product (GDP) is a commitment of the Agricultural segment, and it utilizes over 45% of the complete work power. Considering the diminishing yield creation and lack of food over the world, one of the pivotal standards of horticulture now-a-days is choosing the correct harvest for the correct real estate parcel at the ideal time. In this way, in our examination we have proposed a technique which would help recommend the most reasonable crop(s)for a particular land dependent on the investigation of the information on certain influencing parameters like temperature, humidity, air quality and PH of soil using machine learning. In this paper we used geometric progression for predicting best suited crop in field. A GUI is developed in Python to suggest a crop which can be grown in farm according to condition of farm. Geometric progression algorithm is used for predicting crop.

Keywords: Geometric progression, Python, machine learning, soil classification

I. INTRODUCTION

In our nation, agribusiness is a significant wellspring of food creation to the developing interest of the human populace. In agribusiness, water system is a basic procedure that impacts crop creation by providing water to the required land. Ranchers need to visit their territory to check how much measure of water is required for their field. This water system strategy takes a lot of time and exertion especially when a rancher needs to inundate various horticulture fields circulated in various topographical regions. Generally ranchers will introduce in their fields to do water system process. Be that as it may, these days' ranchers need to deal with their rural action alongside different occupations. Mechanization in water system framework makes rancher work a lot simpler. Sensor-based mechanized water system framework gives a promising answer for ranchers where the nearness of rancher in the field isn't obligatory.

For a country, one of the most crucial aspects of its development circles around its capacity to produce food. For decades, agriculture has been associated with the production of essential food crops. The rate of urbanization at present is by-far the most superior aim of our civilization. In doing this, we are ignorantly diminishing our capacity for agriculture; especially in terms of land and fertility. As the amount of land will not be increasing in this era of urbanization and globalization, we will have to focus on making the most of what we have. Due to this issue, we have to device neways to farm arable lands and extract the absolute most from these limited land resources. In this age of technology and data-science, if implemented properly, the agricultural sector may also be greatly affected. It is true that a farmer is the best decider of crop selection and crop cultivation. However, machine learning techniques can be applied in this field for far greater precision and stability of selection. In this research, we have attempted to come up with a few techniques that will lead us to choose suitable crops based on specific state, specific district, season, and some other environmental aspects. In a number of engineering problems, such as geo technics, petroleum engineering, etc., the conventional techniques to identify soil could be inadequate, majorly due to a continuous requirement of an expert for efficient classification. In this paper the approach is develop for automating the classification procedure of soil. Soil is tested to identify the composition, availability of nutrients content, and other components which are placed in the soil. Soil testing is very important to save the environment and optimize crop production.

II. LITERATURE SURVEY

In the paper Crop yield is an exceptionally unpredictable attribute controlled by different factors, for example, genotype, condition, and their collaborations. Precise yield expectation requires key comprehension of the practical connection among yield and these intelligent components, and to uncover such relationship requires both complete datasets and amazing calculations. In the 2018 Syngenta Crop Challenge, Syngenta discharged a few huge datasets that recorded the genotype and yield exhibitions of 2,267 maize half breeds planted in 2,247 areas somewhere in the range of 2008 and 2016 and requested that members anticipate the yield execution in 2017. As one of the triumphant groups, we

planned a profound neural system (DNN) approach that exploited cutting edge displaying and arrangement procedures. Our model was found to have an unrivaled forecast exactness, with a root-mean-square-blunder (RMSE) being 12% of the normal yield and half of the standard deviation for the approval dataset utilizing anticipated climate information. With flawless climate information, the RMSE would be decreased to 11% of the normal yield and 46% of the standard deviation. We likewise performed include choice dependent on the prepared DNN model, which effectively diminished the component of the info space without critical drop in the forecast precision. Our computational outcomes recommended that this model altogether outflanked other famous techniques, for example, Lasso, shallow neural systems (SNN), and relapse tree (RT) [1].

In this paper, to know the status of yield creation, in this work we perform distinct examination on farming information utilizing different AI strategies. Harvest yield gauges incorporate assessing crop yields from accessible verifiable information, for example, precipitation information, soil information, and memorable harvest yields. This expectation will assist ranchers with predicting crop yield before cultivating. [2].

The controller shows the number of hours it should work and a number of times it should water the field and the duration between each cycle, after selecting these parameters the status of the motor is to be selected. IOT based smart farming system can turn out to be extremely useful for agriculturists since over and in addition less water system isn't useful for cultivating [3].

Edge esteems for climatic conditions like stickiness, temperature, dampness can be settled in light of the ecological states of that specific district. This framework creates water system plan in light of the detected constant information from field and information from the climate store. This framework can prescribe agriculturist whether or not, is there a requirement for water system [4].

For future enhancements it very well may be redesigned by working up this structure for colossal segments of place that is known for land. Moreover the system can be composed to check the idea of the earth and the advancement of reap in soil. The sensors and microcontroller are viably interfaced and remote correspondence is cultivated between various centers. All observations and test tests show that this endeavor is a whole response for field activities and water framework issues. Utilization of such a structure in the field can improve the yield of the harvests and general age [5].

ISSN: 2393-9028 (PRINT) | ISSN: 2348-2281 (ONLINE)

The system incorporates a custom sensor plan for control efficiency, cost ampleness, poor sections, and furthermore flexibility end comfort. In future there are a couple of assignments that should be done and would develop the system to a more create state. The structure may be furthermore connected for outside use [6].

'Web of Things' is far and wide castoff in relating contraptions and get-together bits of knowledge. This cultivation watching structure fills in as a strong and successful system and healing move can be made. The made system is increasingly successful and favorable for agriculturists. It gives the information about the temperature, tenacity of the air in country field through MMS to the farmer, if it result from perfect range. The use of such system in the field can drive the gather of the harvests and overall creation [7].

The automated water framework structure has been laid out and executed in this paper. The system made is significant and works in monetarily shrewd manner. It reduces the water usage to a progressively noticeable degree. It needs unimportant upkeep. The force use has been reduced specifically. The system can be used as a piece of green houses. The System is amazingly useful in regions where water deficiency is a critical issue. The alter proficiencyincreases and the wastage of harvests is especially diminished using this water framework system. The made structure is progressively helpful and gives increasingly pragmatic results [8].

This paper [9] talked about the improvement of a framework that could address these issues. It likewise talked about the plan necessities and the procedure on the best way to union the outline with promptly accessible devices. The brilliant water system controller was appeared to have the capacity of remote organization of programming. This capacity will give a helpful method to make updates to the framework without pestering the end client. Programming has been made and transferred to the controller for manual utilize. The subsequent stage will be further growing the product's usefulness and begin taking a shot at information stockpiling also, examination for mechanization purposes. With the improvement of innovation, agrarian field picked up significance in limiting the human power.

In that way IOT and Image handling innovation has been utilized to recognize the plant sicknesses. The worldwide water system situation is arranged by expanded interest for higher horticultural profitability, poor execution and diminished accessibility of water for agribusiness. Be that as it may, our plan will build the execution of horticultural field and keeping up the field keeping from illnesses [10].

III. PROPOSED SYSTEM

Data of different parameters affecting soil like temperature, humidity, air quality and PH of soil are stored in excel sheet. According to value of different parameters of soil, a list of best suited crop is selected from all crops. Values of monitoring parameters are adjusted according to optimal condition required for particular crop. All the data is stored on database. A GUI is developed in Python to suggest a crop which can be grown in farm according to condition of farm. Geometric progression algorithm is used for predicting crop.

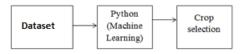


Fig.1. proposed system

SVM- Selection of features and classification system is a successful classification. perquisite for Commonly classification systems are designed on the basis of user's needs, spatial resolution of sensed data and algorithms available for preprocessing and classification. SVM is a supervised learning method which generated an input/output mapping function Ofrom a set of labeled data. This generated mapping function can either be a classification function or a regression function. SVM plots each feature as a point in n-dimensional space. The ultimate goal of SVM is to design a hyper plane (Decision boundaries) that classifies the training vectors into two classes. The best choice of the decision boundary being the one which leaves maximum margin from both the classes so as to reduce misclassification in new data. It ability to control over fitting by soft margin separating plane. SVM has various advantages such as: effectiveness in high dimension spaces and the instances where no. of dimensions are greater than no. of samples, availability of different kernel functions for various decision functions, ability to add kernels to achieve complex hyper planes and memory efficiency by using subset of training points.

Chemical attributes-This chemical attributes are needed in large amount for supplying plant nutrients.

Attribute	Details
PH	PH value of soil
Organic matter	Percentage
potassium	Mil equivalent
Calcium	Mil equivalent
Magnesium	Mil equivalent

ISSN: 2393-9028 (PRINT) | ISSN: 2348-2281 (ONLINE)

Geometric Progression

A geometric sequence is a sequence such that any element after the first is obtained by multiplying the preceding element by a constant called the common ratio which is denoted by r. The common ratio (r) is obtained by dividing any term by the preceding term, i.e.

$$r = \frac{a_2}{a_1} = \frac{a_2}{a_1} = \dots = \frac{a_n}{a_{n-1}}$$

first term

where

R

ิล1

mst term	
second term	
third term	
	second term third term

common ratio

an-1 the term before the n th term

An the n th term

The geometric sequence is sometimes called the geometric progression or GP, for short.

For example, the sequence 1, 3, 9, 27, 81 is a geometric sequence. Note that after the first term, the next term is obtained by multiplying the preceding element by 3.

The	geometric	sequence	has	its	sequence
formati	on: a_1, a_1r, a_1	$_{1}r^{2},, a_{1}r^{n-1}$	$^{-1}, a_1 r^n$		

To find the nth term of a geometric sequence we use the formula:

$$a_n = a_1 r^{n-1}$$

where	R	common ratio	
	a1	first term	
	an-1	the term before the n th term	
	Ν	number of terms	

Finding the sum of terms in a geometric progression is easily obtained by applying the formulas:

nth partial sum of a geometric sequence

$$S_n = \frac{a_1(1-r^n)}{1-r}, \qquad r \neq 1$$

sum to infinity

$$S_{\infty} = \sum_{n=1}^{\infty} ar^{n-1} = \frac{a_1}{1-r}, -1 < r < 1$$

where Sn sum of GP with n terms

INTERNATIONAL JOURNAL OF RESEARCH IN ELECTRONICS AND COMPUTER ENGINEERING A UNIT OF I2OR 89 | P a g e

- S_{∞} sum of GP with infinitely many terms
- a1 the first term
- r common ratio
- N number of terms

IV. RESULT AND ANALYSIS

The proposed model is depended on soil and crop database



Fig. 2. Home Page



Fig.3. Registration Page



Fig.4. Login Page

ISSN: 2393-9028 (PRINT) | ISSN: 2348-2281 (ONLINE)

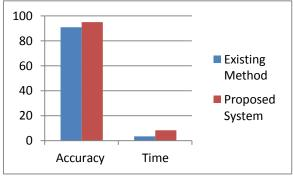


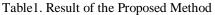
Fig. 5. Predicated Results

Comparative Analysis

Several machine learning methods areapplied separately to recognize the soil class of test sample.From experimental results, we see that though SVM and Geometric Progression shoes comparative accuracy, but SVM showsbetter accuracy than other methods used here. The classification accuracy is shown in table of the following.

	Accuracy	Time
Existing Method	94.95	3.5
Proposed System	95.87	8.17





V. CONCLUSION

Our model is proposed for foreseeing soil arrangement and give reasonable harvest yield expectation to that unmitigated soil. The precision of Soil characterization and furthermore the proposal of harvests for explicit soils are more fitting than existing strategies. We have utilized geometric movement to foresee the yield and it gives high exactness. What's more, soils are effectively ordered utilizing SVM calculation. To know the sort of soil, in this work we perform enlightening investigation on agrarian information utilizing different AI procedures.

VI. REFERENCES

- Saeed Khaki 1,*, Lizhi Wang Crop Yield Prediction Using Deep Neural Networks arXiv:1902.02860v3 [cs.LG] 10 Jun 2019
- [2] Renuka, SujataTerdal Evaluation of Machine Learning Algorithms for Crop Yield Prediction International Journal of Engineering and Advanced Technology (IJEAT) ISSN: 2249 – 8958, Volume-8 Issue-6, August 2019
- [3] N SeenuManju Mohan Jeevanath V S, "Android Based Intelligent Irrigation System", International Journal of Pure and Applied Mathematics Volume 119 No. 7 2018, 67-71
- [4] AkshayAtole, ApurvaAsmar, Amar Biradar, Nikhil Kothawade, SambhajiSarodeRajendra G. Khope "Iot Based Smart Farming System" Journal of Emerging Technologies and Innovative Research (JETIR) April 2017, Volume 4, Issue 04.
- [5] Dr.N.Suma,2 Sandra Rhea Samson,3 S.Saranya, 4 G.Shanmugapriya,5 R. Subhashri "IOT Based Smart Agriculture Monitoring System" International Journal on Recent and Innovation Trends in Computing and Communication IJRITCC | February 2017 Volume: 5 Issue: 2 177 – 181, 177.
- [6] Vaishali S, Suraj S, Vignesh G, Dhivya S and Udhayakumar S "Mobile Integrated Smart Irrigation Management and Monitoring System Using IOT" International Conference on Communication and Signal Processing, April 6-8, 2017, India.
- [7] Prathibha S R1, AnupamaHongal 2, Jyothi M P, "IOT BASED MONITORING SYSTEM IN SMART AGRICULTURE" 2017 International Conference on Recent Advances in Electronics and Communication Technology IEEE2017.
- [8] Mrs.S.DeviMahalakshmi, Rajalakshmi.P "IOT Based Crop-Field Monitoring and Irrigation Automation".
- [9] Jason Parmenter, Alex N. Jensen, and Steve Chiu "Smart Irrigation Controller" 978-1-4799-4774-4/14 ©2014 IEEE.
- [10] Ramkumar.R#1 Kaliappan.S*2 Vignesh.L#3 "IoT Based Smart Irrigation System using Image Processing" SSRG International Journal of Electrical and Electronics Engineering (SSRG-IJEEE) – volume 4 Issue 3 – March 2017