Entry #: 459897 12/14/2017 11:35:18 AM

RESTRICTIVE COVENANTS

Page: 1 of 17 FEE \$86.00 BY SADDLEBACK PASTURES LC Jerry Houghton, Tooele County Recorder

When recorded, please mail to:

PASTURES AT SADDLEBACK P.U.D. HOMEOWNERS' ASSOCIATION c/o Christopher F. Robinson P. O. Box 540478 North Salt Lake, Utah 84054

Tooele County Tax Parcel Nos.: 05-016-0-0029

# DECLARATION OF COVENANTS, CONDITIONS AND RESTRICTIONS FOR WATER CONSERVATION AT THE PASTURES OF SADDLEBACK P.U.D. PLAT 5

THIS DECLARATION OF COVENANTS, CONDITIONS AND RESTRICTIONS FOR WATER CONSERVATION AT THE PASTURES OF SADDLEBACK P.U.D. PLAT 5 (the "Water Declaration") is made effective as of December 17, 2017 (the "Effective Date"), by SADDLEBACK PASTURES, L.C., a Utah limited liability company (referred to herein as "Declarant"), with respect to the following:

WHEREAS, the Declarant has recorded the Pastures at Saddleback P.U.D. Plat 5 (the "<u>Plat</u>") upon the Land in order to subdivide it into thirty-seven (37) single-family residential Lots (a "<u>Lot</u>" or if more than one, "<u>Lots</u>"), according to the official plat thereof on file in the official records of the Recorder of Tooele County, Utah (the "Official Records");

WHEREAS, pursuant to that certain Plat 5 Amendment the Amended and Restated Declaration of Covenants, Conditions and Restrictions of Pastures at Saddleback P.U.D. (the "Plat 5 Amendment") dated December 14 2017, which was recorded as Entry No. on December 14th, 2017 in the Official Records, which amends that 459896 certain Amended and Restated Declaration of Covenants, Conditions and Restrictions of Pastures at Saddleback P.U.D., dated August 4, 2015, which was recorded in the Office of the Recorder of Tooele County, Utah on August 4, 2015 as Entry No. 416674, as amended by that certain Plat 3 Amendment To The Amended and Restated Declaration of Covenants, Conditions and Restrictions of Pastures At Saddleback P.U.D. dated November 10, 2016, and filed with the Recorder's Office on November 10, 2016, as Entry No. 439190, as further amended by that certain Plat 4 Amendment To The Amended and Restated Declaration of Covenants. Conditions and Restrictions of Pastures At Saddleback P.U.D. dated June 26, 2017, and filed in the Official Records on June 26, 2017, as Entry No. 450801, as further amended by that certain First Amendment to the Amended and Restated Declaration of Covenants, Conditions and Restrictions of Pastures At Saddleback P.U.D. dated November 10, 2016, and filed with the Recorder's Office on November 10, 2016, as Entry No. 439193, as further amended by that certain Second Amendment to the Amended and Restated Declaration of Covenants, Conditions and Restrictions of Pastures At Saddleback P.U.D. dated July 17, 2017, and filed in the Official Records on July 17, 2017, as Entry No. 451892 (collectively with the Plat 5 Amendment, the "Master Declaration"; capitalized terms in this Water Declaration shall have the same meaning as in the Master Declaration, unless otherwise defined herein);

WHEREAS, pursuant to Section 7.10 of the Master Declaration, the Owner of each Lot has the right to submit and have approved by the Committee a Landscape Plan;

WHEREAS, water service to the Lots within the Plat is provided by OQUIRRH MOUNTAIN WATER COMPANY, a Utah non-profit mutual water company ("OMWC");

WHEREAS, the initial Owner of each Lot shall receive at the time of purchase of the same from Declarant the number of shares of OMWC Class B Common Stock ("OMWC Class B Stock") as provided for and defined below as the Overall Water Allowance;

WHEREAS, one (1) share of OMWC Class B Stock entitles the holder thereof to one (1) acre foot ("<u>AF</u>") of water annually, which equates to approximately 325,851 gallons of water per year;

WHEREAS, water is a relatively scarce and valuable resource in the State of Utah and the Declarant desires to promote and ensure its conservation and efficient use on the Lots;

WHEREAS, this Water Declaration is intended to assist the Owners of Lots in designing, implementing, and operating a Landscape Plan that will be aesthetically pleasing while at the same time one that can be sustained over the long run within the Overall Water Allowance;

WHEREAS, if an Owner exceeds his or her annual Overall Water Allowance, OMWC's overuse or overage rates will apply, which are structured to be more costly to the Owners (compared with the standard assessments per share) in order to encourage the conservation of water;

WHEREAS, based upon the average water use of an homeowner in the OMWC's service area, residential customers on average consume for Indoor Use (defined below) approximately zero point two five (0.25) AF or 81,463 gallons of water per year (the "Indoor Use Allowance");

WHEREAS, the Declarant desires to file this Water Declaration in order to promote water conservation and to specify the manner in which water may be used upon the Lots within the Plat.

NOW, THEREFORE, Declarant hereby declares that all of the Land and the Lots created therein are hereby subjected to the provisions of this Water Declaration and shall be sold, transferred, conveyed, used, leased, occupied, developed, resided upon, landscaped, mortgaged, or otherwise hypothecated or otherwise encumbered, and held subject to the terms of this Water Declaration hereinafter set forth, and which shall run with the title to, the Land and Lots hereby or hereafter made subject hereto. This Water Declaration shall be binding on all persons having any right, title, or interest in all or any portion of the Land and Lots now or hereafter made subject hereto, their respective heirs, legal representatives, successors, successors-in-title, and assigns.

- 1. DEFINITIONS. The following words, when used in this Water Declaration shall have the following meanings:
- (a) "<u>Bubbler</u>": An irrigation head that delivers water to the root zone by "flooding" the planted area, usually measured in gallons per minute. Bubblers exhibit a trickle, umbrella or short stream pattern.
- (b) "<u>Drip Emitter</u>": Drip irrigation fittings that deliver water slowly at the root zone of the plant, usually measured in gallons per hour.

- (c) "<u>Extra-Drought Tolerant Plant</u>": A plant that can survive without irrigation throughout the year once established, although supplemental water may be desirable during drought periods for improved appearance and disease resistance.
- (d) "<u>Grading Plan</u>": The Grading Plan shows all finish grades, spot elevations as necessary and existing and new contours with the developed landscaped area.
- (e) "<u>Ground Cover</u>": Material planted in such a way as to form a continuous cover over the ground that can be maintained at a height not more than 12 inches.
- (f) "<u>Hardscape</u>": Patios, decks and paths. Does not include driveways and sidewalks.
- (g) "Indoor Use": Use of water within the residential dwelling on a Lot for domestic purposes, excluding Outdoor Use of water.
- (h) "<u>Irrigation Efficiency</u>": The measurement of the amount of water beneficially applied, divided by the total amount of water applied. Irrigation efficiency is derived from measurements and estimates of irrigation system hardware characteristics and management practices.
- (i) "<u>Irrigation Plan</u>": The Irrigation Plan shows the components of the irrigation system with water meter size, backflow prevention, Precipitation Rates, flow rate and operating pressure for each irrigation circuit, and identification of all irrigation equipment.
- (j) "<u>Landscape Plan</u>": The preparation of a graphic and written criteria, specifications, and detailed plans to arrange and modify the effects of natural features such as plantings, ground and water forms, circulation, walks and other features to comply with the provisions of this Water Declaration. The Landscape Plan may include a Planting Plan, an Irrigation Plan, a Grading Plan, and an Irrigation Schedule.
- (k) "<u>Landscape Zone</u>": A portion of the landscaped area having plants with similar water needs, areas with similar microclimate (i.e., slope, exposure, wind, etc.) and soil conditions, and areas that will be similarly irrigated. A Landscape Zone can be served by one irrigation valve, or a set of valves with the same schedule.
- (l) "Landscaping": Any combination of living plants, such as trees, shrubs, vines, ground covers, flowers, or grass; natural features such as rock, stone, or bark chips; and structural features, including but not limited to, fountains, reflecting pools, outdoor art work, screen walls, fences or benches.
- (m) "Mulch": Any material such as bark, wood chips or other materials left loose and applied to the soil.
- (n) "Outdoor Use": The use of water on a Lot for irrigation of Landscaping and other uses outside of a residential dwelling, but excluding Indoor Use.
- (o) "Planting Plan": A Planting Plan identifies and locates new and existing trees, shrubs, Ground Covers, Turf areas, driveways, sidewalks, Hardscape features, and fences.

- (p) "Precipitation Rate": The depth of water applied to a given area, usually measured in inches per hour.
- (q) "Rain Shut-Off Device": A device wired to the automatic controller that shuts off the irrigation system when it rains.
- (r) "Runoff": Irrigation water that is not absorbed by the soil or landscape area to which it is applied and which flows onto other areas.
  - (s) "Spray Sprinkler": An irrigation head that sprays water through a nozzle.
- (t) "<u>Stream Sprinkler</u>": An irrigation head that projects water through a gear rotor in single or multiple streams.
  - (u) "Turf": A surface layer of earth containing mowed grass with its roots.
- (v) "<u>Water Audit</u>": An on-site survey and measurement of irrigation equipment and management efficiency, and the generation of recommendations to improve Irrigation Efficiency.
- 2. WATER ALLOCATIONS. At the time of conveyance of each Lot to the initial Owner, the Declarant shall sell, assign, and transfer to such Owner zero point five five (0.55) shares of OMWC Class B Stock (which equates to 0.55 AF), which allows the Owner the use of approximately 179,218 gallons of water annually for both Indoor Use and Outdoor Use (the "Overall Water Allocation"). Subtracting the Indoor Use Allocation of 0.25 AF per year from the Overall Allocation of 0.55 AF per year leaves an allowance for outdoor water use of approximately 0.30 AF or approximately 97,755 gallons per year (the "Outdoor Water Allocation").
- 3. LANDSCAPE PLAN. Pursuant to Section 7.10 of the Master Declaration, each Owner may prepare and submit a Landscape Plan to the Committee for its review and approval as a part of the Plans. The Landscape Plan may include, but is not required to include, the following items:
- (a) Planting Plan. A detailed Planting Plan drawn at a scale that clearly identifies the following:
- (i) Location of all plant materials, a legend with botanical and common names, and size of plant materials;
  - (ii) Property lines and street names;
- (iii) Existing and proposed buildings, walls, fences, utilities, paved areas and other site improvements;
  - (iv) Existing trees and plant materials to be removed or retained;
  - (v) Designation of Landscape Zones;

- (vi) Details and specifications for tree staking, soil preparation, and other planting work; and
  - (vii) Location of all area within a Lot to be left in native vegetation.
- (b) Irrigation Plan. A detailed Irrigation Plan drawn at the same scale as the Planting Plan may contain, but is not required to contain, the following information:
- (i) Layout of the irrigation system and a legend summarizing the type and size of all components of the system, including manufacturer name and model numbers;
- (ii) Static water pressure in pounds per square inch (psi) at the point of connection to OMWC's water supply;
- (iii) Flow rate in gallons per minute and design operating pressure in psi for each valve and Precipitation Rate in inches per hour for each valve with Spray Sprinklers or Stream Sprinklers; and
  - (iv) Installation details for irrigation components.
- (v) The Irrigation Plan, when taken together with other Outdoor Uses of water, should be designed not to use more than the Outdoor Water Allocation.
- (c) Grading Plan. A Grading Plan drawn at the same scale as the Planting Plan may contain, but is not required to contain, the following information:
- (i) Property lines and street names, existing and proposed buildings, walls, fences, utilities, paved areas and other site improvements, and
- (ii) Existing and finished contour lines and spot elevations as necessary for the proposed site improvements.
- (d) Irrigation Schedule. Declarant recommends that a monthly Irrigation Schedule be prepared that covers the initial 120-day plant establishment period and the typical long-term use period. This schedule may contain, but is not required to contain, a table with the following information for each valve:
  - (i) Plant type (for example, Turf, trees, low water use plants);
  - (ii) Irrigation type (for example, Sprinklers, Drip Emitters, Bubblers);
  - (iii) Flow rate in gallons per minute;
  - (iv) Precipitation Rate in inches per hour (sprinklers only);
  - (v) Run times in minutes per cycle or per station per day;
  - (vi) Number of water days per week;
  - (vii) Cycle time to avoid Runoff; and

- (viii) Estimated monthly Outdoor Use water consumption.
- 4. LANDSCAPE DESIGN STANDARDS. Declarant recommends that the Landscape Plan be based upon the following Landscape Design Standards:
- (a) Plant Selection. Plants selected for landscape areas should consist of plants that are well-suited to the microclimate and soil conditions at the Land. Plants with similar water needs should be grouped together as much as possible. A partial list of recommended plant species is included in <a href="Exhibit">Exhibit "B"</a> attached hereto. Furthermore, Owners and their landscape designers are encouraged to visit: <a href="http://www.waterwiseplants.utah.gov/">http://www.waterwiseplants.utah.gov/</a> and <a href="http://www.conservewater.utah.gov/">http://www.conservewater.utah.gov/</a> for additional input and guidance. It is recommended that areas landscaped with Turf be minimized.
- (b) Transition Areas. For projects located at the interface between urban areas and natural open space (non-irrigated), Extra-Drought Tolerant Plants should be selected that will blend with the native vegetation and are fire resistant or fire retardant. Plants with low fuel volume or high moisture content should be emphasized. Plants that tend to accumulate excessive amount of dead wood or debris should be avoided.
- (c) Mulch. After completion of all planting, all irrigated non-Turf areas should be covered with a minimum four inch layer of Mulch to retain water, inhibit weed growth, and moderate soil temperature. Non-porous material should not be placed under the mulch.
- (d) Soil Preparation. Soil preparation should be suitable to provide healthy growing conditions for the plants and to encourage water infiltration and penetration. Soil preparation should include scarifying the soil to a minimum depth of six inches and amending the soil with organic material as needed.
- 5. IRRIGATION DESIGN STANDARDS. Declarant recommends that the Irrigation Plan be based upon the following Irrigation Design Standards:
- (a) Automatic Controller. All irrigation systems should include an electric automatic controller with multiple program and multiple repeat cycle capabilities and a flexible calendar program. All controllers should be equipped with an automatic Rain Shut-Off Device.
- (b) Distinct Valves. Each valve should irrigate a landscape with similar site, slope and soil conditions and plant materials with similar watering needs. Turf and non-Turf areas should be irrigated on separate valves. Drip Emitters and Bubblers, Spray Sprinklers, and Stream Sprinklers should be placed on separate valves.
- (c) Tree Irrigation. Drip Emitters or a Bubbler should be provided for each tree. Bubblers should not exceed 1.5 gallons per minute per device. Bubblers for trees should be placed on a separate valve.
- (d) Sprinklers. Sprinklers should have matched Precipitation Rates with each control valve circuit.
- (e) Drip Irrigation Lines. Drip irrigation lines are generally located above ground but covered by Mulch. Filters and end flush valves should be provided as necessary.

- (f) Irrigation Hours. Valves with Spray Sprinklers or Stream Sprinklers should be scheduled to operate between 6 p.m. and 10 a.m. to reduce water loss from wind and evaporation.
- (g) Repeat Cycles. Program valves for multiple repeat cycles should be utilized where necessary to reduce Runoff, particularly on slopes and soils with slow infiltration rates.
- 6. INDOOR WATER USE. To stay within the Indoor Water Allocation, it is recommended that Owners utilize water conserving appliances and fixtures.
- 7. TURF LIMITATIONS; PLANTER AREAS. It is recommended that the amount of Turf area should not exceed 3,000 square feet in order to stay within the Overall Water Allocation and avoid water overage fees. The landscaping diagrams attached hereto as Exhibit "C" provide examples of a possible landscaping configurations for typical Lots. Planter areas should conform as closely as possible to the Planting Plan (or requirements of the Planting Plan if a Planting Plan had been prepared).
- 8. WATER AUDITS. Declarant and/OMWC shall have the right to perform Water Audits at any time before, during or after the irrigation system and landscape installation, and recommend corrective measures to the applicable Owner to maximize water conservation.
- 9. PERSONS BOUND BY THIS WATER DECLARATION. The covenants, conditions, and restrictions in Section 2 hereof pertaining to water allocations shall run with the land, and all Owners, purchasers or occupants thereof shall, by acceptance of contracts or deeds, possession or occupancy, be conclusively deemed to have consented and agreed with the present and future Owner(s) of each Lot and Declarant, and with their respective successors and assigns to conform to and observe the covenants, conditions, restrictions and stipulations set forth in Section 2 of this Water Declaration. All other provisions of this Declaration are intended by Declarant to be non-binding guidelines and recommendations.
- 10. DURATION. The provisions of this Water Declaration shall be and remain effective in perpetuity.
- 11. AMENDMENT. This Water Declaration may be changed, altered or amended, at any time by the affirmative action of the Owners of 67% of the eligible votes of Owners of Lots within the Plat, using the voting procedures as outlined in the Master Declaration. Any amendment so authorized shall be accomplished through the recordation with the Official Records of an instrument executed by the Association (as defined in Section 1.2 of the Master Declaration). In such instrument, the Association shall certify that the vote required by this Section for amendment has occurred, and, if approval of a specified percentage of eligible mortgagees is required for such amendment, that such approval has been obtained.

IN WITNESS WHEREOF, the undersigned, as the Owner of the Land, has executed this Water Declaration as of the Effective Date.

> SADDLEBACK PASTURES, L.C., a Utah limited liability company

Manager

STATE OF UTAH

: SS. COUNTY OF Took &

On the 14 day of December, 2017, personally appeared before me CHRISTOPHER F. ROBINSON who being by me duly sworn did say is the manager of SADDLEBACK PASTURES, L.C., a Utah limited liability company, and that the within and foregoing instrument was signed on behalf of said limited liability company.

Residing at: Tope

My Commission Expires:

Notary Public Commission #685609 My Commission Expires November 21, 2019 State of Utah

#### **EXHIBIT "A"**

#### TO WATER DECLARATION

#### LEGAL DESCRIPTION FOR THE LAND

The following parcel located in Tooele County, State of Utah:

Beginning at a point which lies South 00°18'28" West along the section line 343.69 feet to the south right-of-way line of Sunset Road and South 89°11'19" East along said south line 74.92 feet from the Northwest Corner of Section 1, Township 2 South, Range 4 West, Salt Lake Base and Meridian, Tooele County, Utah, (basis of bearing being South 00°18'28" West between the Northwest Corner and West Quarter Corner of Section 1, T2S, R4W), and running thence South 89°11'19" East along said south line 195.54 feet; thence South 00°26'06" West 142.91 feet; thence South 00°17'46" West 170.44 feet; thence South 00°14'29" West 110.00 feet; thence South 00°37'03" West 60.00 feet; thence South 00°52'39" West 500.20 feet; thence South 00°06'04" East 60.00 feet; thence South 00°17'07" East 109.83 feet; thence South 89°42'14" East 36.57 feet; thence South 00°17'46" West 120.26 feet; thence South 43°41'56" East 68.56 feet; thence southwesterly along the arc of a 20.00 foot radius non-tangent curve to the left, the center of which bears South 00°47'29" West, through a central angle of 131°36'12" a distance of 45.94 feet; thence South 40°48'43" East 102.56 feet; thence South 89°42'14" East 168.07 feet; thence South 85°57'06" East 60.10 feet; thence South 89°16'00" East 137.00 feet; thence South 00°44'00" West 328.85 feet; thence southerly along the arc of a 1,988.39 foot radius non-tangent curve to the left, the center of which bears South 80°08'54" East, through a central angle of 06°04'56" a distance of 211.07 feet to the northeast corner of Parcel A as defined in Pastures at Saddleback P.U.D. Plat 2 as recorded in the office of the Tooele County Recorder as Entry No. 402261; thence along the north line of said Plat 2 and the extension thereof North 67°31'15" West 199.27 feet to the east line of Lot 1, Ally Acres Minor Subdivision recorded in the office of the Tooele County Recorder as Entry No. 318694; thence along said Lot 1 the following two courses and distances: 1) northerly along the arc of a 240.00 foot radius non-tangent curve to the left, the center of which bears North 67°37'30" West, through a central angle of 17°33'06" a distance of 73.52 feet and 2) North 89°28'45" West 114.62 feet; thence North 00°31'15" East 75.30 feet; thence North 42°50'27" West 515.00 feet; thence North 31°29'00" West 203.96 feet to the section line; thence North 00°18'28" East along the section line 424.39 feet; thence North 00°52'39" East 333.96 feet; thence North 00°14'29" East 327.48 feet; thence North 15°55'25" East 33.82 feet; thence North 27°10'01" East 59.59 feet; thence North 45°36'51" East 50.57 feet to the point of beginning.

Containing 569,616 Square Feet or 13.077 Acres, 37 Lots, 4 Open Space Parcels, and 6 streets.

Tooele County Tax Parcel No 05-016-0-0028 29

## **EXHIBIT "B"**

## TO WATER DECLARATION

# List of Recommended Landscape Plant Species

## [SEE ATTACHED]

# WATER-WISE PLANTS FOR UTAH

The following plant list was compiled by the Utah Water-Wise Plants Committee for use with its **Water-Wise Plant Tagging Program**. Please use this list to find plants that are appropriate for Utah's climate and conditions. For specific plant information and design ideas please visit **www.waterwiseplants.utah.gov**.

#### ALPHA BY LATIN NAME

#### **CONIFEROUS TREES**

Abies concolor
Calocedrus decurrens
Cedrus atlantica glauca
Cedrus libani
Cupressus arizonica
Juniperus osteosperma
Juniperus scopulorum

White Fir Incense Cedar Blue Atlas Cedar Cedar of Lebanon Arizona Cypress Utah Juniper Rocky Mountain Juniper Pinus aristata
Pinus edulis
Pinus flexilis
Pinus monophylla
Pinus nigra
Pinus ponderosa
Pinus sylvestris

Bristlecone Pine
Pinyon Pine
Limber Pine
Single-Needled Pinyon
Austrian Pine
Ponderosa Pine
Scotch Pine

#### **DECIDUOUS TREES**

Acer campestre
Acer ginnala
Acer grandidentatum
Acer tataricum
Acer truncatum
Amelanchier sp.
Catalpa speciosa
Celtis occidentalis
Chilopsis linearis
Corylus columa
Cotinus obovatus
Crataegus douglasii
Fraxinus anomala
Ginkgo biloba

Hedge Maple
Amur Maple
Bigtooth Maple
Tatarian Maple
Shantung Maple
Serviceberry
Western Catalpa
Common Hackberry
Desert Willow
Turkish Filbert
American Smoke Tree
Douglas Hawthome
Single-Leaf Ash
Ginkgo

Utah Agave

Gymnocladus dioicus
Koelreuteria paniculata
Maclura pomifera
Parrotia persica
Ptelea trifoliata
Quercus gambelii
Quercus macrocarpa
Quercus muchlenbergii
Robinia neomexicana
Sophora japonica
Syringa reticulata
Ulmus parvifolia (parviflora)
Zelkova serrata

Krascheninnikovia lanata

Kentucky Coffee Tree
Goldenrain Tree
Osage Orange
Persian Ironwood
Hop Tree
Gambel Oak
Bur Oak
Chinkapin Oak
New Mexico Locust
Japanese Pagoda Tree
Japanese Lilac Tree
Lacebark/Chinese Elm
Zelkova

Winterfat

Oregon Grape

#### **SHRUBS**

Agave utahensis Amorpha canescens Artemisia cana Artemisia filifolia Artemisia frigida Artemisia nova Artemisia tridentata Atriplex canescens Atriplex confertifolia Buddleia davidii Caragana arborescens Caryopteris x clandonensis Ceanothus martinii Cercocarpus intricatus Cercocarpus ledifolius Cercocarpus montanus Chamaebatiaria millefolium Cotinus coggygria Cotoneaster apiculatus Cotoneaster dammeri Cotoneaster divaricatus Cotoneaster horizontalis Cytisus scoparius Ephedra viridis Éricameria nauseosus Fallugia paradoxa Forestiera neomexicana Genista hispanica Genista pilosa Genista tinctoria Holodiscus dumosus Iliamna rivularis Juniperus sp.

Kolkwitzia amabilis

Leadplant Silver Sage Sand Sage Fringed Sage Black Sage Big Sage Fourwing Saltbrush Shadscale **Butterfly Bush** Siberian Peashrub Blue Mist Spirea Utah Mountain Lilac Little-Leaf Mtn Mahogany Curl-Leaf Mtn Mahogany Alder-Leaf Mtn Mahogany Fernbush Smoke Bush Cranberry Cotoneaster Bearberry Cotoneaster Spreading Cotoneaster Rock Cotoneaster Scotch Broom Green Mormon Tea Rubber Rabbitbrush Apache Plume New Mexican Privet Spanish Broom Silky-Leaf Broom Common Woadwaxen Mountain Spray Maple Mallow Juniper Beauty Bush

Mahonia aquifolium Mahonia fremontii Peraphyllum ramosissimum Philadelphus microphyllus Physocarpus malvaceus Physocarpus opulifolius Pinus mugo Potentilla fruticosa Prunus pumila v. besseyi Purshia mexicana Quercus turbinella Rhus aromatica Rhus glabra Rhus trilobata Rhus typhina Ribes aureum Rosa glauca (rubrifolia) Rosa rugosa Rosa woodsii Rubus deliciosus Salvia dorrii Shepherdia argentea Sorbaria sorbifolia Symphoricarpos orbiculatus Symphoricarpos oreophilus Symphoricarpos x chenaultii Syringa vulgaris

Vibumum lantana

Yucca sp.

Vibumum rhytidophylloides

Vibumum rhytidophyllum

Zizophora clinopodioides

Fremont Holly Sqaw Apple Littleleaf Mockorange Mallow-leaved Ninebark Ninebark Mugo Pine Shrubby Cinquefoil Sand Cherry Cliffrose Shrub Live Oak Fragrant Sumac Smooth Sumac Squawbush Staghorn Sumac Golden Currant Shrub Rose Rugosa Rose Woods Rose Rocky Mtn Thimbleberry Dorr Sage Silver Buffaloberry False Spirea Coralberry Mountain Snowberry Snowberry Lilac Wayfaring Tree Blackhaw Leather-Leaf Viburnum Yucca Blue Mint Bush

#### **PERENNIALS**

Achillea filipendula 'Gold Plate' Achillea millefolium Achillea tomentosa Achillea x 'Coronation Gold' Achillea x 'Moonshine' Aethionema schistosum Agastache rupestris Alchemilla sp. Allium sp.

Amsonia tabemaemontana Anacyclus depressus Anaphalis margaritacea Aquilegia sp.

Arabis caucasica Arenaria macradenia Armeria maritima Asclepias tuberosa Aster x frikartii 'Monch'

Aster x frikartii 'Wonder of Staffa'

Astragalus sp. Aubrieta hybrids Aurinia saxatilis Baileva multiradiata Ballota pseudodictamnus Bergenia cordifolia Berlandiera lyrata Brodiaea sp.

Callirhoe involucrata Calylophus sp. Castilleja sp.

Catananche caerulea Centranthus ruber Colchicum autumnale Coreopsis grandiflora Coreopsis verticillata

Corydalis lutea Crocus sp. Delosperma sp. Dianthus deltoides Dianthus gratianopolitanus Dianthus plumarius Dianthus x allwoodii

Diascia integerrima 'Coral Canyon'

Dictamnus albus Echinops ritro Epimedium sp. Erigeron compositus Erigeron speciosus Eriogonum heracleoides Eriogonum jamesii Eriogonum ovalifolium Eriogonum umbellatum Erygium amethystinum Gaillardia aristata Gaillardia pinnatifolia Gaillardia x grandiflora Gaura lindheimeri Geranium endressii Geranium macrorrhizum Geranium sanguineum Geranium viscosissimum

Helianthemum nummularium

Hemerocallis hybrid

'Gold Plate' Yarrow Common Yarrow Wooly Yarrow

'Coronation Gold' Yarrow 'Moonshine' Yarrow Stonecress Sunset Hyssop

Lady's Mantle Allium/Ornamental Onion

Willow Blue Star Mount Atlas Daisy Pearly Everlasting Columbine **Rock Cress Showy Sandwort** Sea Pinks/Thrift **Butterfly Weed** 'Monch' Aster

'Wonder of Staffa' Aster Utah Ladyfinger Purple Rock Cress Basket-of-Gold **Desert Marigold** Horehound Bergenia

Chocolate Flower

Brodiaea

Poppy Mallow/Wine Cups

Indian Paint Brush Cupid's Dart Jupiter's Beard **Autumn Crocus** 

Large-flowered Coreopsis Thread-Leaf Coreopsis Yellow Corydalis

Crocus Ice Plant Maiden Pinks Cheddar Pinks Cottage Pinks Border Pinks

'Coral Canyon' Twinspur

Gas Plant Globe Thistle Barrenwort Fernleaf Fleabane Showy Fleabane Hercules Buckwheat James Buckwheat Silver Buckwheat Sulfur Buckwheat Amethyst Sea Holly Blanket Flower Hopi Blanket Flower Blanket Flower

Gaura

**Endress Cranesbill** Bigroot Cranesbill Bloody Cranesbill Sticky Geranium Baby's Breath Utah Sweetvetch Orange Sneezeweed

Sun Rose Daylily

Hesperaloe parvifolia Heuchera sp. Hymenoxis acaulis Iberis sempervirens

Iris sp.

Kniphofia uvaria Lavandula angustifolia Leucojum aestivum Liatris punctata Liatris scariosa Liatris spicata Limonium latifolium Linum lewisii Linum perenne

Melampodium leucanthum Mirabilis multiflora Monardella odoratissima

Narcissus sp. Nepeta x faassenii Oenothera caespitosa Oenothera howardii Oenothera macrocarpa Oenothera pallida Origanum sp. Papaver orientale Penstemon barbatus

Penstemon caespitosus

Penstemon cobaea

Penstemon cyananthus Penstemon eatonii Penstemon mexicali hybrids

Penstemon palmeri Penstemon pinifolius

Penstemon pseudospectabilis Penstemon rostriflorus Penstemon sepalulus Penstemon strictus Penstemon utahensis Penstemon whippleanus Perovskia atriplicifolia

Phlomis sp. Potentilla sp. Psilostrophe tagetina

Pulsatilla vulgaris Ratibida columnifera Salvia aurea Salvia nemorosa Salvia officinalis Santolina sp. Scabiosa caucasia

Sedum acre Sedum kamtschaticum Sedum spurium Sedum x 'Autumn Jov' Sempervivum tectorum

Smilacina racemosa Sphaeralcea sp.

Tetraneuris (Hymenoxys) acaulis Teucrium chamaedrys

Tithonia rotundifolia Tulipa sp. Veronica spicata Viquiera multiflora Zauschneria sp.

Zinnia grandiflora

Red Yucca Coral Bells Sundancer Daisy Candytuft

Red-Hot Poker/Torch Lily English Lavender Summer Snowflake Dotted Blazing-Star Tall Gayfeather Spike Gayfeather Sea Lavender Lewis Flax Blue Flax **Blackfoot Daisy** 

Desert Four O'Clock Little Bee Balm Daffodils/Narcissus Catmint

White Evening Primrose Bronze Evening Primrose Missouri Evening Primrose

Pale Evening Primrose Oregano Oriental Poppy Common Beardtongue Mat Penstemon Foxglove Penstemon Wasatch Penstemon

Firecracker Penstemon Mexicali Penstemon Palmer Penstemon Pine-Leaf Penstemon Canyon Penstemon **Bridges Penstemon** Littlecup Penstemon Rocky Mtn Penstemon Utah Penstemon

Whipple's Penstemon Russian Sage Jerusalem Sage Cinquefoil/Potentilla Paper Flower Pasqueflower Mexican Hat Blue Sage

Violet Sage Garden Sage Cotton Lavender Pincushion Flower Gold Moss Sedum Kamschatka Stonecrop Two-Row Stonecrop 'Autumn Joy' Sedum Hens and Chicks False Solomon Seal Desert Globemallow Sundancer Daisy

Germander Mexican Sunflower Tulip

Spike Speedwell Showy Goldeneye Hummingbird Flower Desert Zinnia

#### **GROUNDCOVERS**

Gypsophila paniculata

Hedysarum boreale

Helenium hoopesii

Antennaria sp. Arctostaphylos uva-ursi Cerastium tomentosum Pussytoes Bearberry Snow-in-Summer Erigeron flagellaris Hypericum calycinum Juniperus horizontalis

Trailing Fleabane St. Johns Wort Horizontal Juniper Mahonia repens Phlox subulata Stachys byzantina Creeping Mahonia Creeping Phlox Lamb's Ear Thymus sp. Veronica liwanensis Veronica prostata Thyme Turkish Veronica Creeping Veronica

#### **GRASSES**

Achnatherum hymenoides
Andropogon gerardii
Aristida purpurea
Arundo donax
Bouteloua curtipendula
Bouteloua gracilis
Buchloe dactyloides
Calamagrostis acutiflora
Deschampsia caespitosa
Festuca ovina glauca (cinerea)
Helictotrichon sempervirens

Indian Rice Grass
Big Bluestem
Purple Three-Awn
Giant Reed Grass
Sideoats Grama Grass
Blue Grama Grass
Buffalograss
Feather Reed Grass
Tufted Hair Grass
Blue Fescue
Blue Oat Grass

Hesperostipa comata
Leymus cinereus
Miscanthus sinensis
Molina sp.
Nassella (Slipa) tenuissima
Panicum virgatum
Saccharum (Erianthus) ravennae
Schizachyrium scoparium
Sorghastrum nutans
Sporobolus airoides

Needle-and-Thread Grass Great Basin Wildrye Maiden Grass Purple Moor Grass Mexican Feather Grass Switch Grass Ravenna Grass Little Bluestem Indian Grass Alkali Sacaton Grass

#### VINES

Campsis radicans Clematis ligusticifolia Clematis tangutica Trumpet Vine White Virgins-Bower Golden Clematis Polygonum aubertii Wisteria floribunda Silverlace Vine Japanese Wisteria

#### **CACTI**

Dasylirion wheeleri Echinocereus englmannii Echinocereus triglochidiatus Opuntia basilaris Sotol/Desert Spoon Engelmann Hedgehog Claretcup Cactus Beavertail Cactus Opuntia erinacea Opuntia phaeacantha Opuntia polyacantha Hedgehog Prickly Pear Prickly Pear Cactus Plains Prickly Pear Cactus

#### Brought to you by:

- · Utah Division of Water Resources
- Utah State University Center for Water-Efficient Landscaping
- · Central Utah Water Conservancy District
- · Utah Water Conservation Forum
- · Washington County Water Conservancy District
- Jordan Valley Water Conservancy District
- US Bureau of Reclamation

- · Utah State University Extension
- \*Utah Nursery and Landscape Association
- Utah Botanical Center
- Red Butte Garden
- Salt Lake City Corporation
- Utah Native Plant Society
- · Wasatch Community Gardens

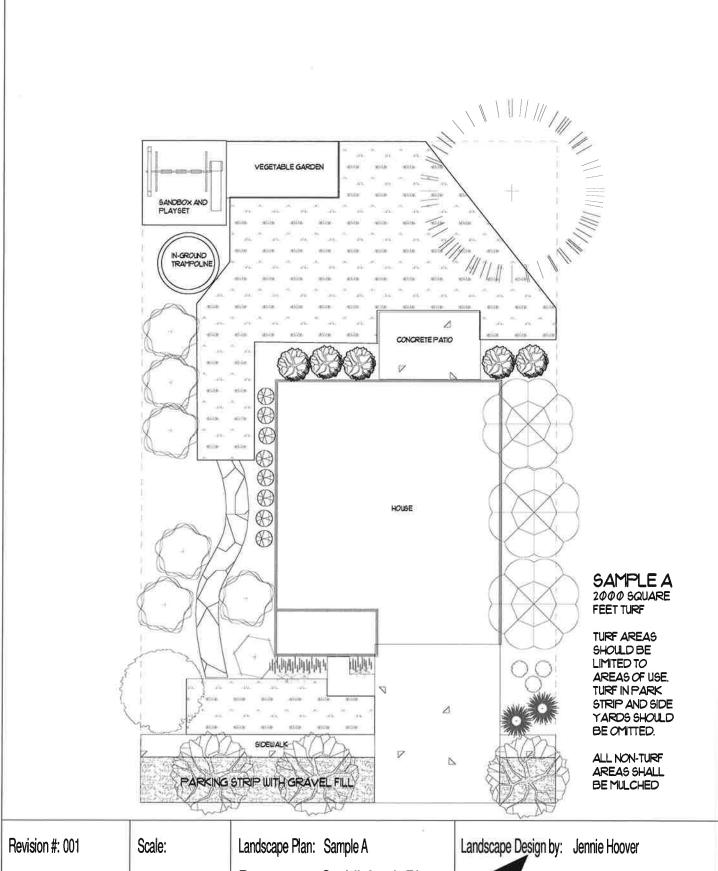


## **EXHIBIT "C"**

### TO WATER DECLARATION

# Sample Landscape Designs

[SEE ATTACHED]

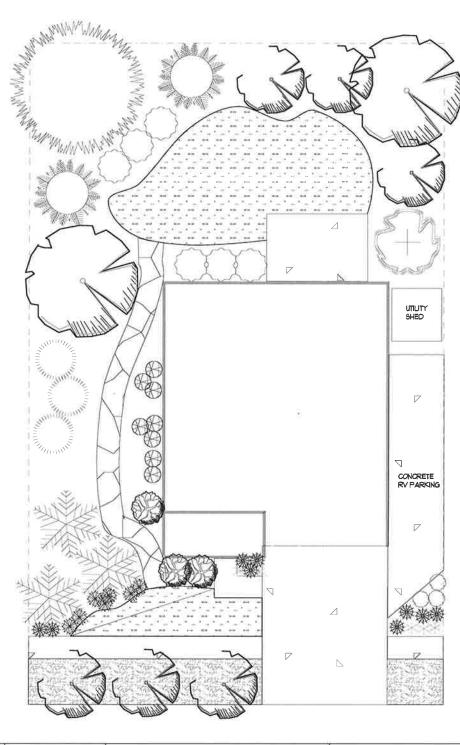


Date: 5/22/2017

1/16" = 1'

Pastures at Saddleback Plat 5





SAMPLE B 1500 SQUARE FEET TURF

LIMIT TURF TO USABLE AREAS

TURF SHOULD BE OMITTED FROM PARK STRIP

Revision #: 001

Date: 5/22/2017

Scale:

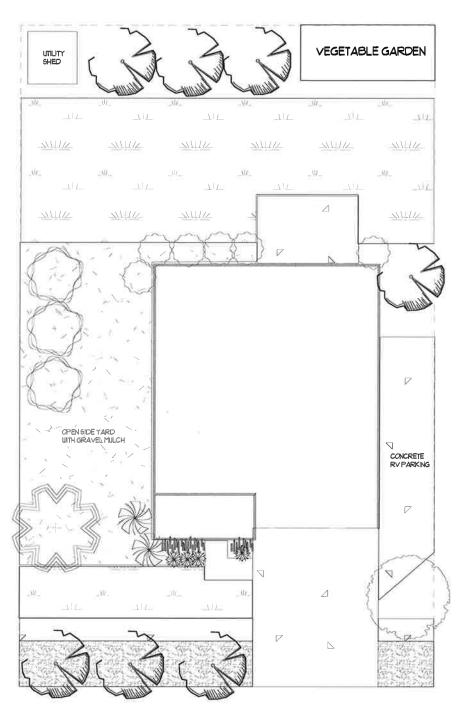
1/16" = 1'

Landscape Plan: Sample B

Pastures at Saddleback Plat 5

Landscape Design by: Jennie Hoover





### SAMPLE C

2200 SQUARE FEET TURF

TURF SHOULD BE LIMITED TO AREAS OF USE

TURF IN PARK STRIP SHOULD BE OMITTED

Revision #: 001

Date: 5/22/2017

Scale:

1/16" = 1'

Landscape Plan: Sample C

Pastures at Saddleback Plat 5

Landscape Design by: Jennie Hoover

