

PROJECT OVERVIEW

Residents and planners have worked for years to envision a **SAFE**, **INVITING**, **SUSTAINABLE**, & **COMFORTABLE** road that provides transportation **CHOICES** for all users. This project implements ideas and designs first discussed more than a decade ago.

2005 —

Sugar House Community Master Plan

2013 -

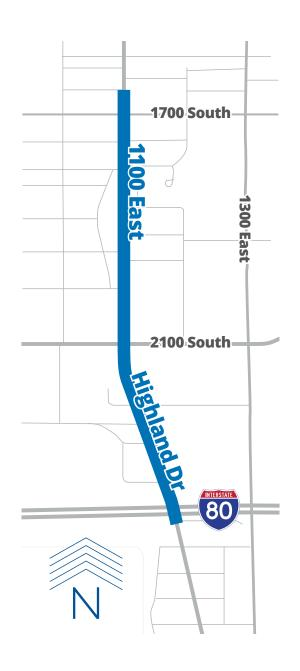
Sugar House Circulation & Streetscape Amenities Plan

2018 -

Sugar House Design Standards Memorandum

2020 -

Local Link Update

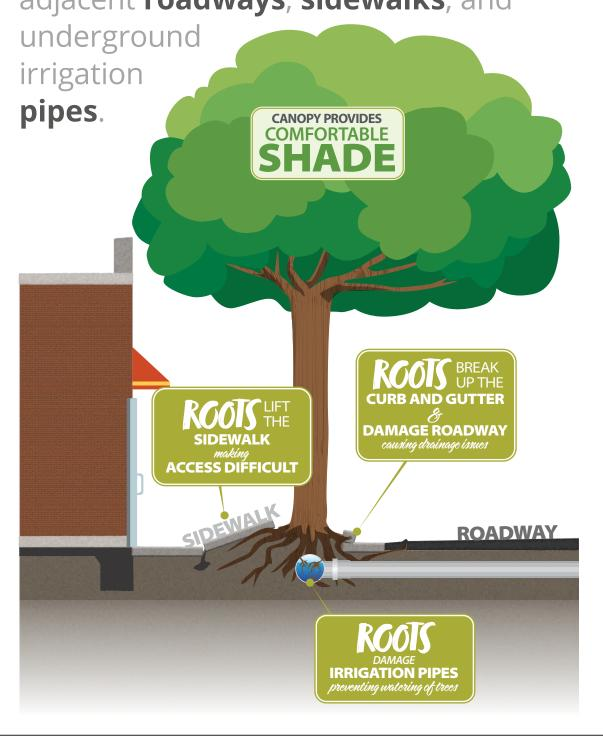






INFRASTRUCTURE

ROOTS from **ICONIC TREES** can damage adjacent **roadways**, **sidewalks**, and

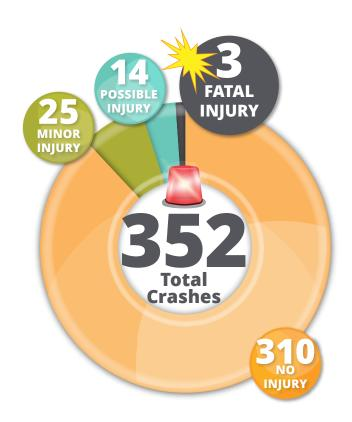






PEDESTRIAN SAFETY

Over **500 pedestrians per day** cross 2100 South at Highland Drive.




Over 5 years, this road has averaged one crash per week, resulting in two pedestrian fatalities.





BICYCLE ROUTES

Parley's Trail is incomplete at Highland Drive as it passes through Salt Lake City.







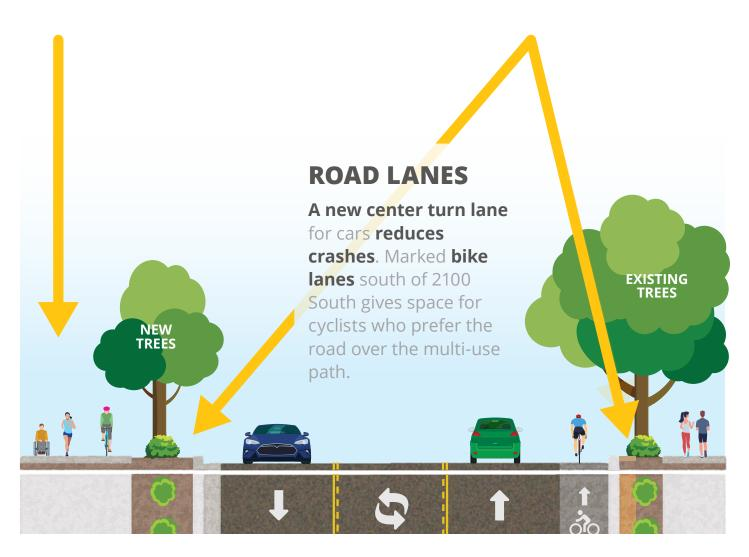
NEW DESIGN (1)

PATHS

A Multi-Use Path on the west of the road encourages active transportation, such as walking, cycling, and jogging, and completes
Parley's Trail as it passes through the city.

PARK STRIPS

Park Strips on both sides of the road protect pedestrians while preserving trees.



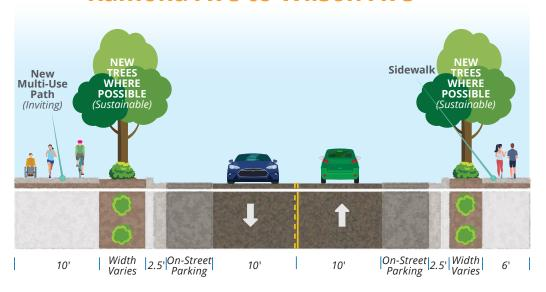




NEW DESIGN (2)



Ramona Ave to Wilson Ave

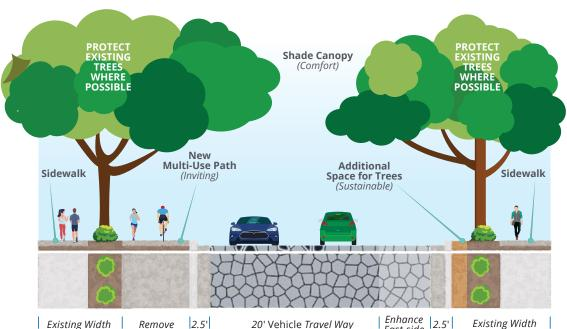






NEW DESIGN (3)

2100 South to Ramona Ave



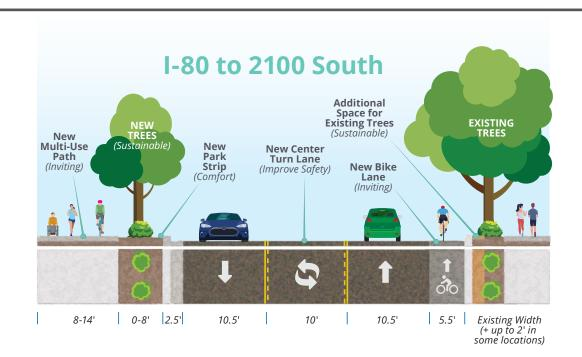
Existing Width

Remove West-side On-street Parking (~8')

(Safer)

Enhance |2.5'| East-side On-street Parking

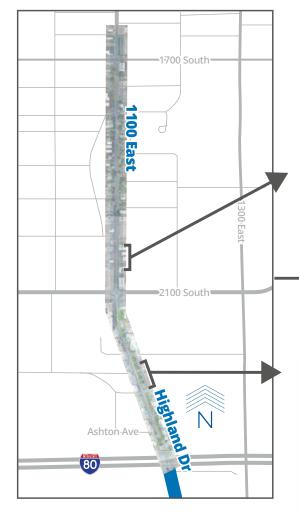
Existing Width (+ up to 2')







NEW DESIGN (4)





1100 East & Hollywood

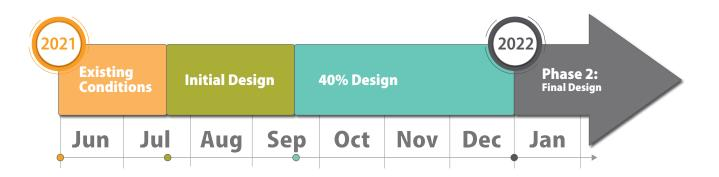


Highland Dr. & Sugarmont





TIMELINE



Road designs to be finalized in 2022.

Construction is planned for 2023.

