



March 21-22, 2017 Juneau, Alaska

Ethan Roth

R/V Sikuliaq Technical Services

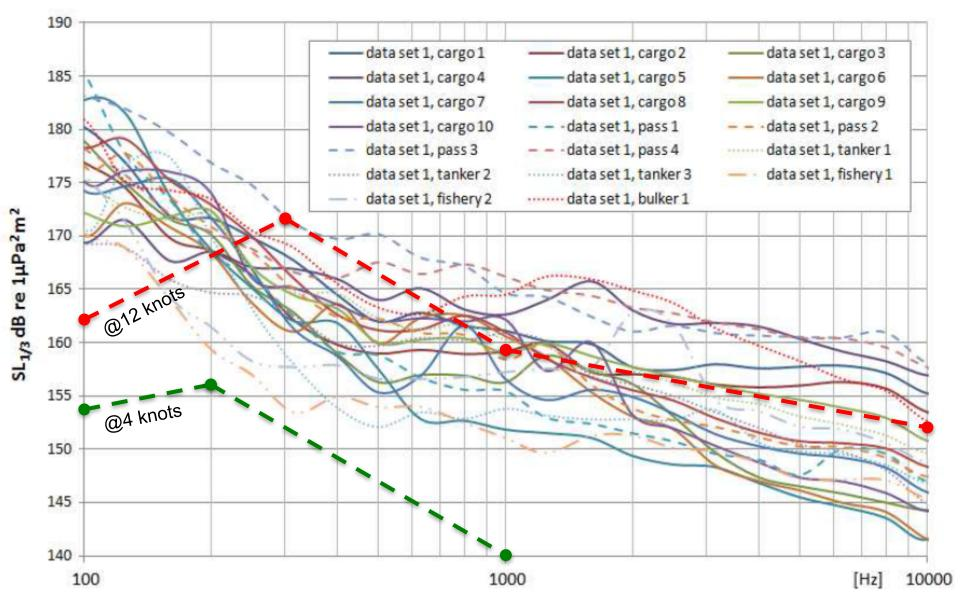
E-mail: ehroth@alaska.edu

Approach to Noise in Waterways

- Marine Strategy Framework Directive, 2008
- Good Environmental Status (GES)
- Guidelines for assessing and mitigating underwater noise
- Radiation, propagation and perception of underwater sound are *frequency* dependent phenomena.







Source levels of 20 vessels of different type at a shipping route close to Rotterdam. (SONIC D2.5, 2015), TNO

Underwater Radiated Ship Noise

 Cavitation inception measured at 9 knots (225 rpm) on both propellers.

Peak source level during maximum operating conditions,
 172 dB (re: 1uPa @ 1m) at 300 Hz

Mechanical isolation to address noise abatement





Active Sound Sources

- Suite of advanced echo sounding technology
 - Higher frequencies (2 200 kHz)
 - Parametric sources
 - Narrow and directional beams
- Adaptive configurations
 - Adjust transmission intervals
 - Reduce source level output
 - Ramping feature (i.e. 'whale' warning).





Passive Acoustic Monitoring

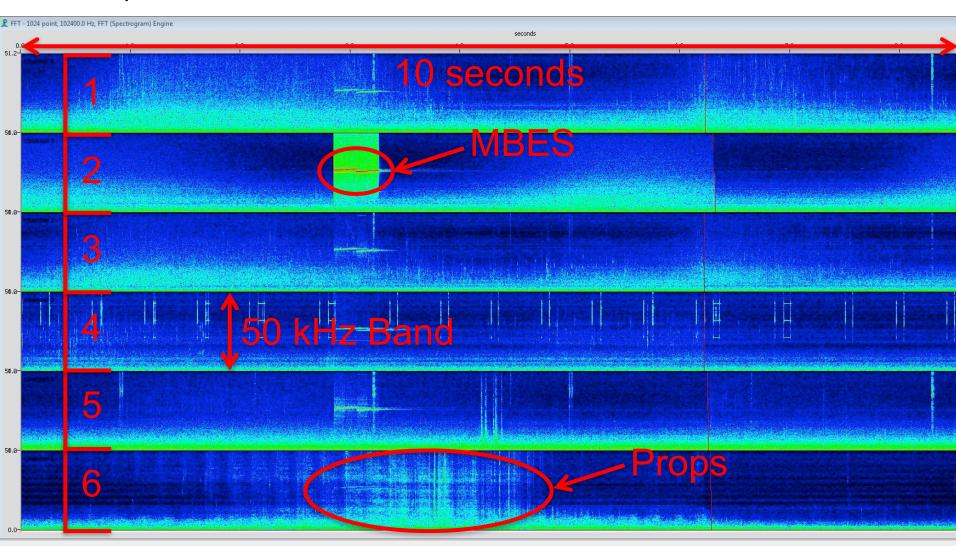
- Built-in self-noise monitoring system
- 6 calibrated hydrophones integrated into vessel's hull
- PAMGUARD software running 24/7 on dedicated PC
- Data can be recorded and made available to users
- Marine mammal vocalizations have been detected when in close proximity of the ship.





Sikuliaq PAMGUARD

Open source software – www.pamguard.org Sample Rate = 102.4 kHz



Monitoring & Mitigation

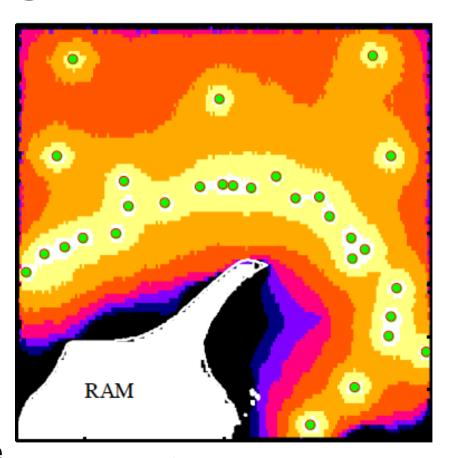
Power condition =

Vessel speed / Design speed

AIS ship traffic –

Noise footprint and sound maps for marine spatial planning tools

- •Solutions for:
 - 1. Propeller noise
 - 2. Engine & machinery noise





University of Alaska Fairbanks





Thank you. Questions or comments?



