GMA 8 Boundary Change Possibilities

Natalie Ballew Groundwater Management Area 8 meeting February 26, 2020



What's the deal?

Aquifer slivers – teeny tiny portions of aquifers in a GMA

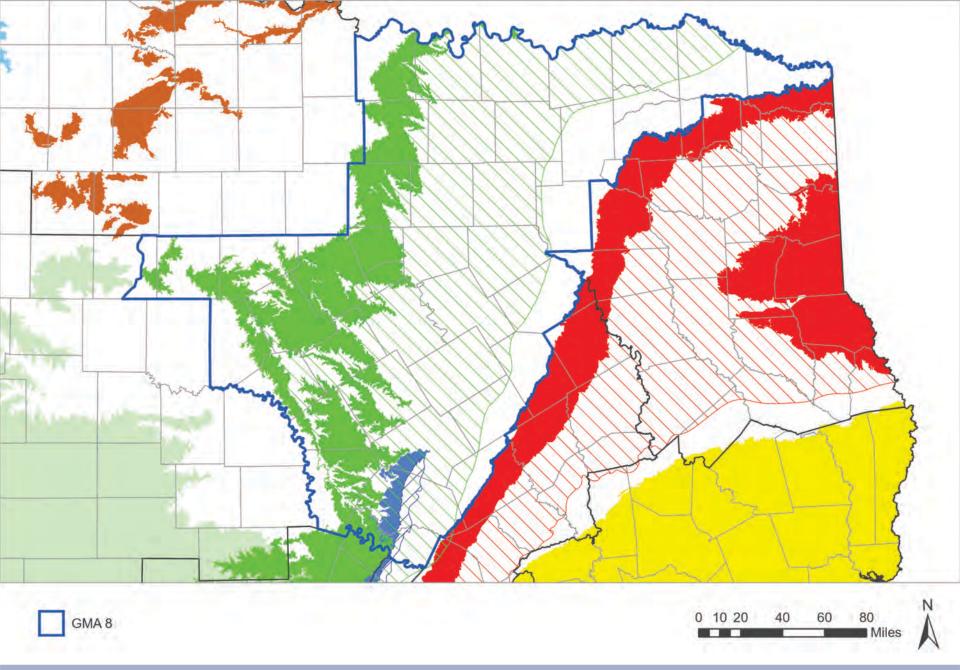
Misaligned boundaries

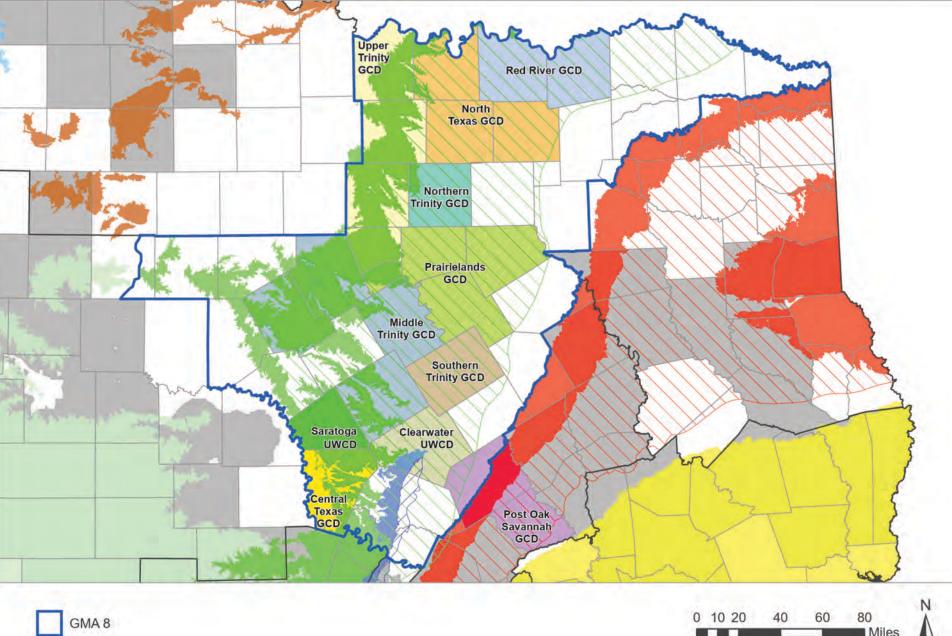
New aquifer – Cross Timbers

GMA designation by the TWDB

"...To the extent feasible, the groundwater management area shall coincide with the boundaries of a groundwater reservoir or a subdivision of a groundwater reservoir..."

Texas Water Code Section 35.004(a)

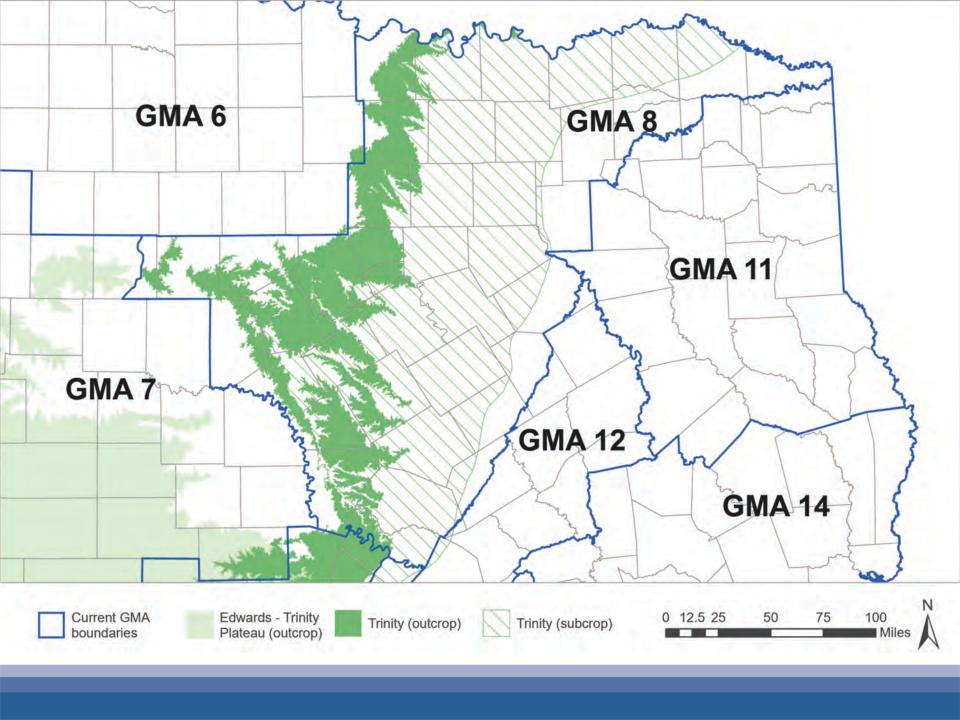


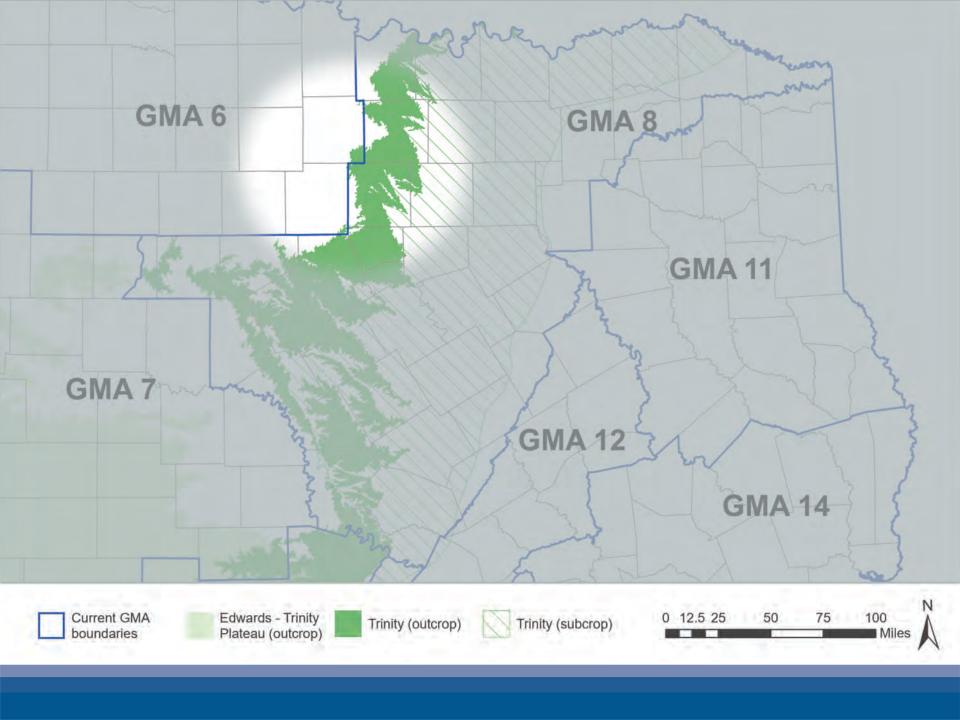


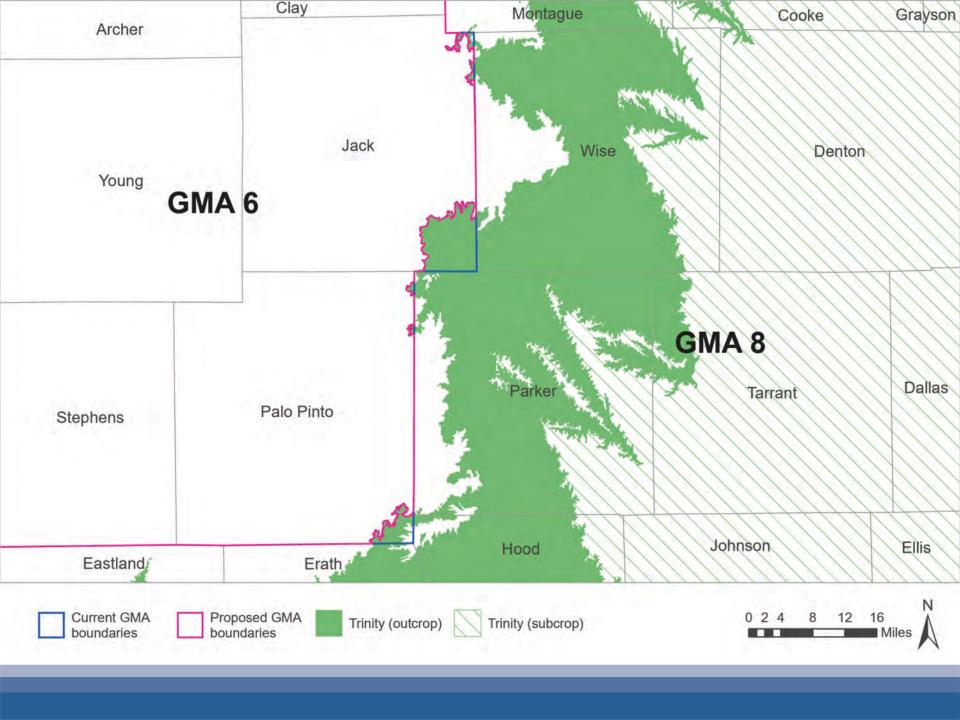
Boundary change for aquifer slivers – selection criteria

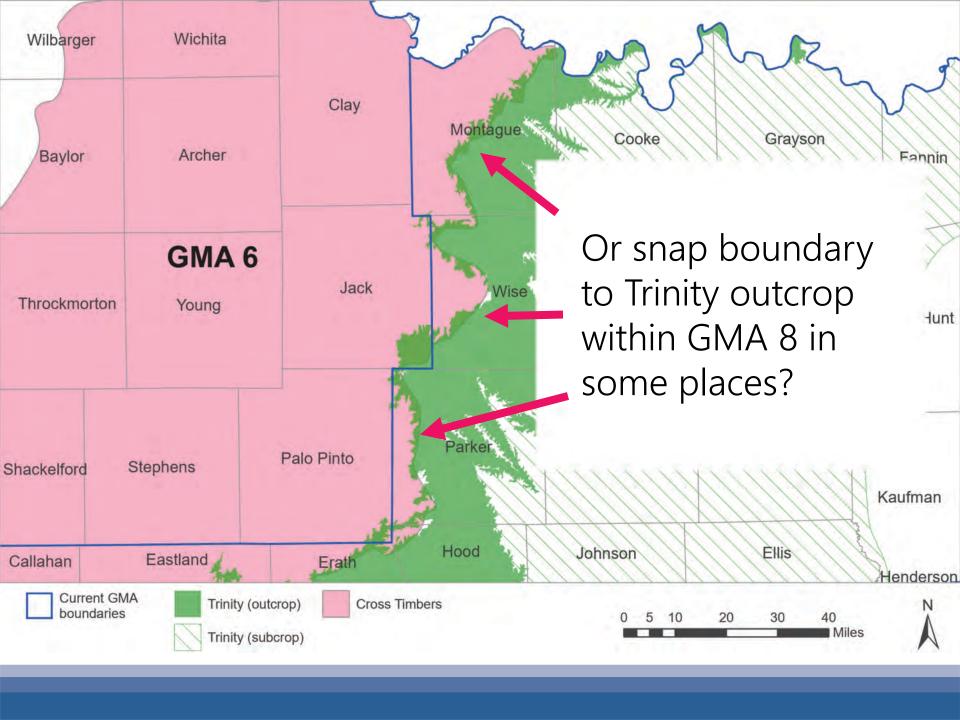
Considered if sliver is not located in a GCD **or** if sliver is located in a GCD that is part of more than one GMA.

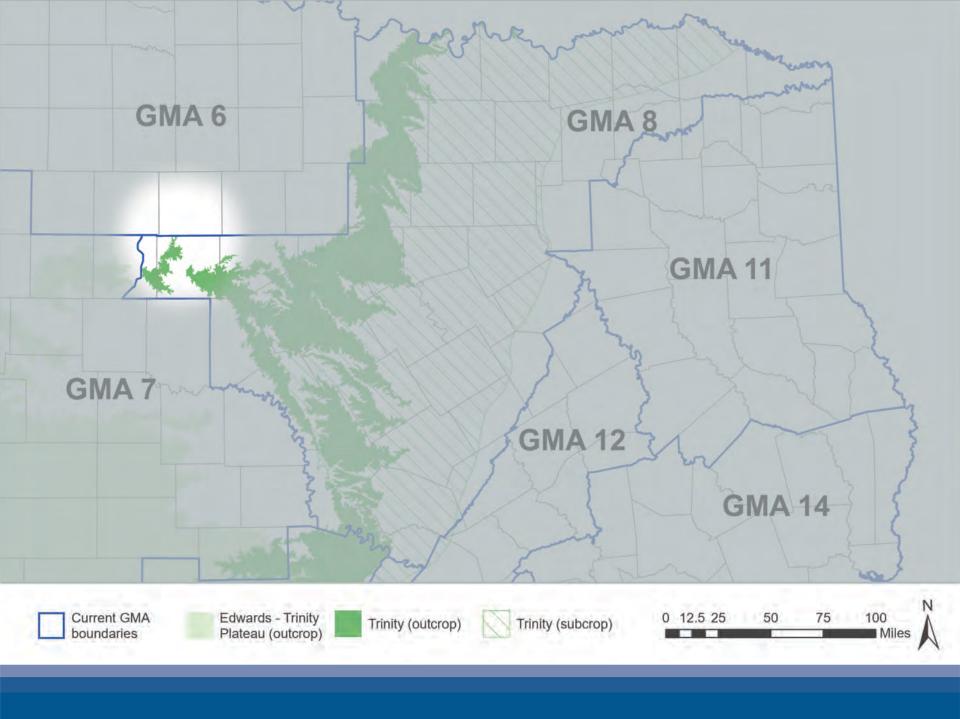
If either of the above are true **and** if all other slivers of the same aquifer in the GMA also met one of the criteria \rightarrow boundary redrawn

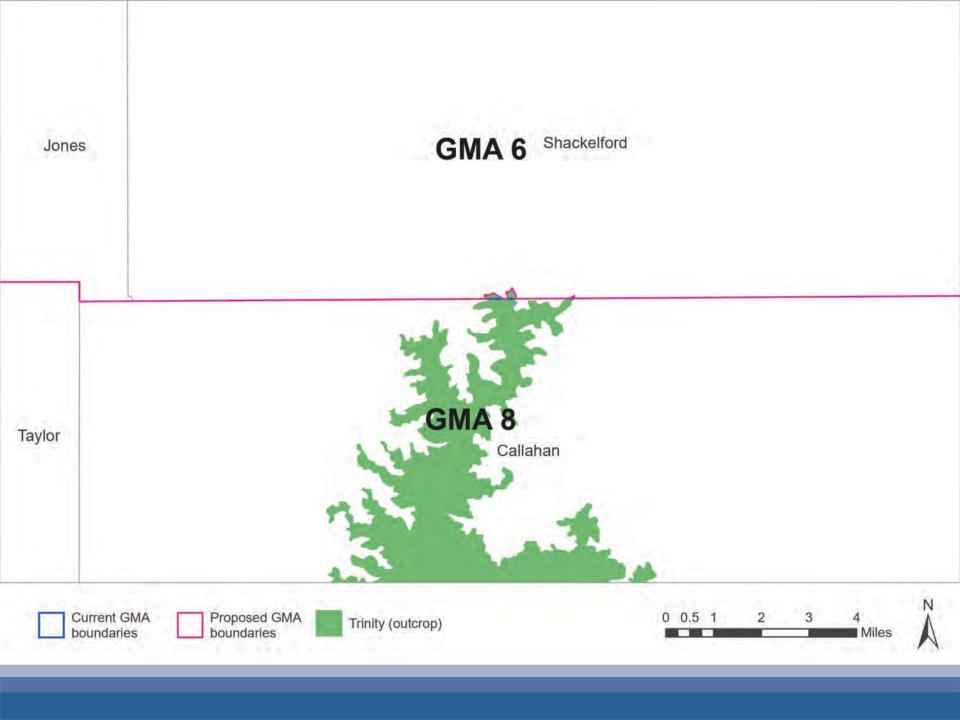


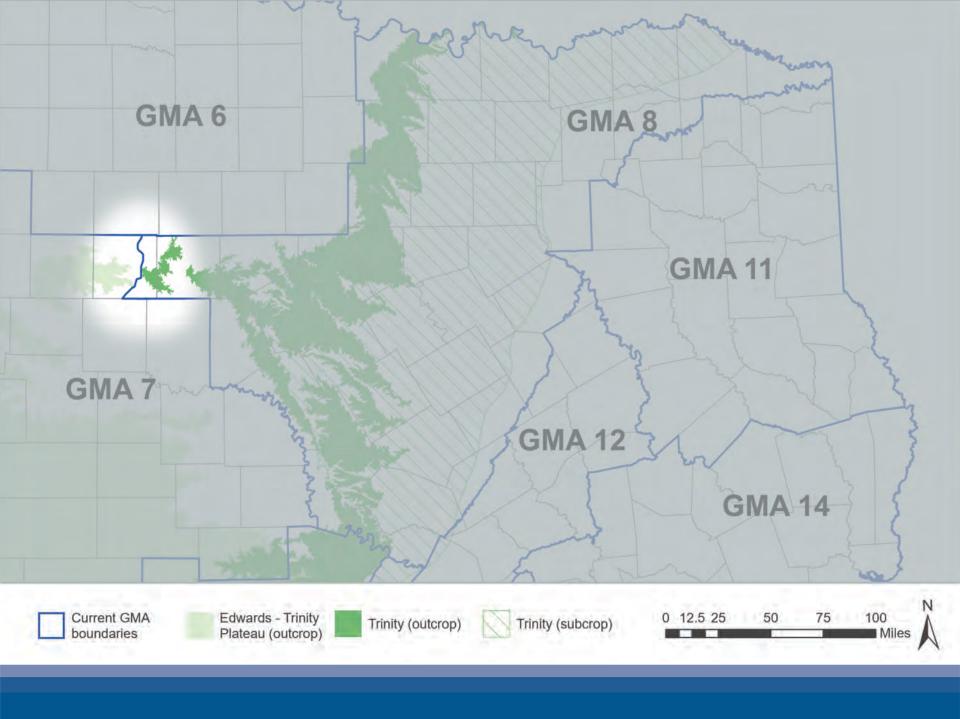


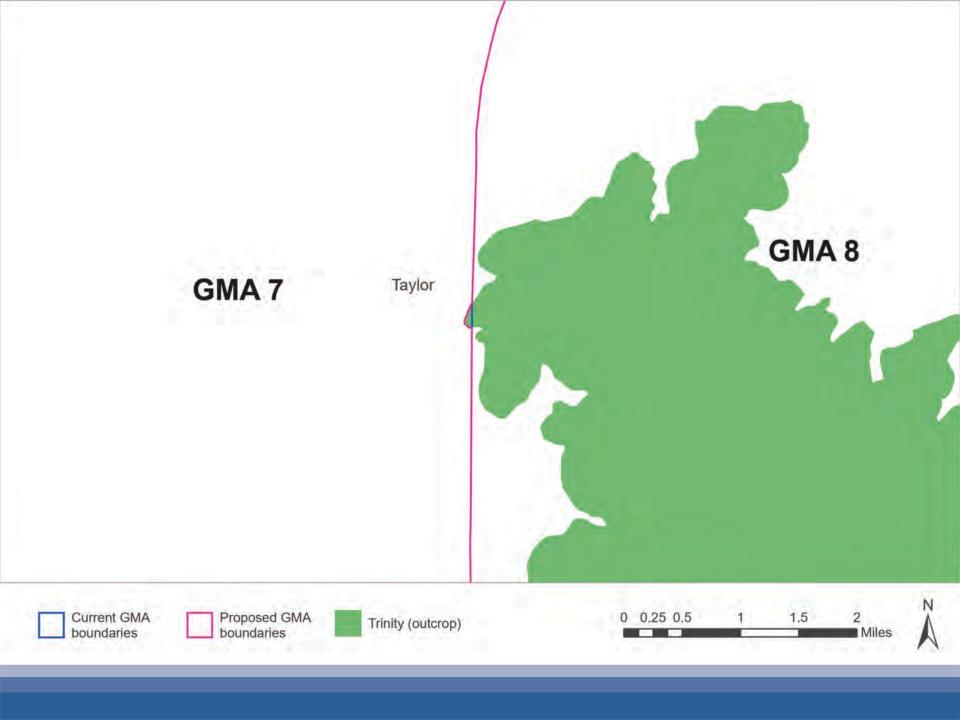




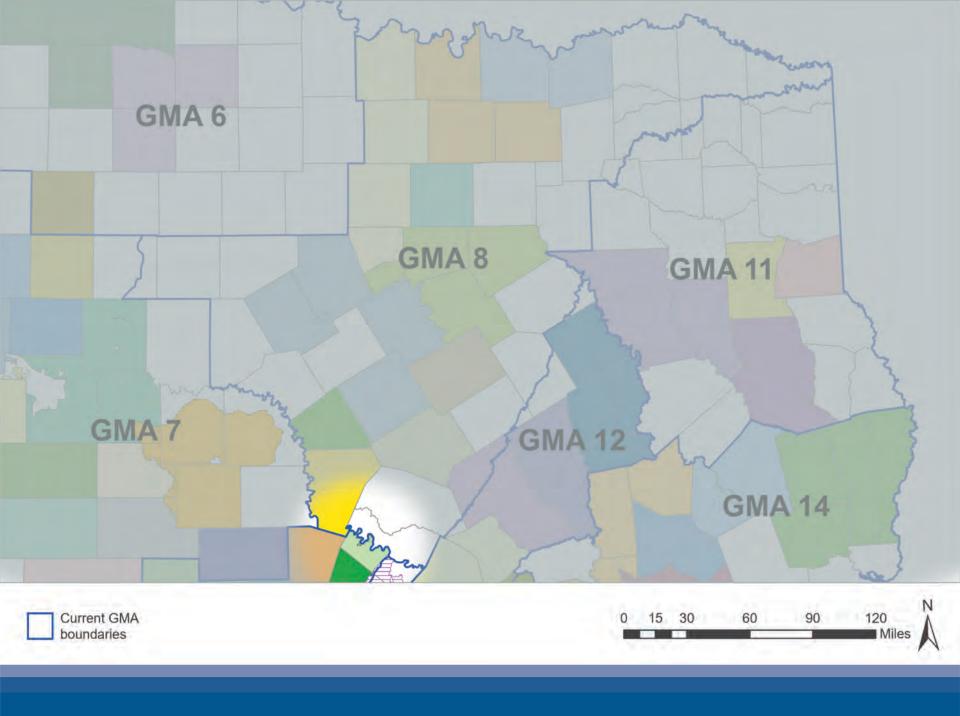


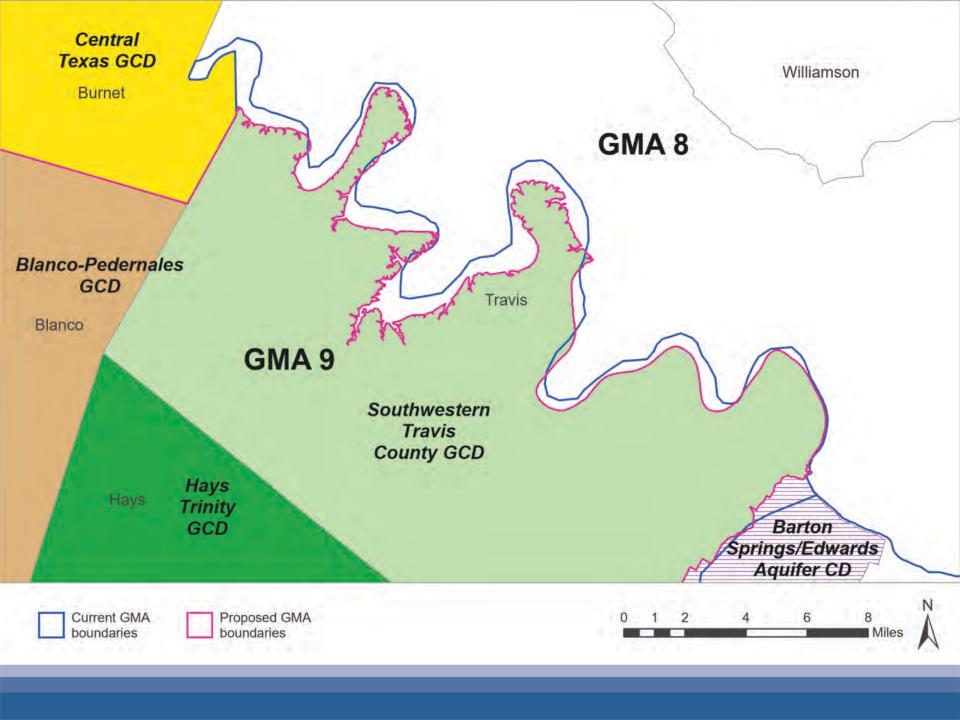


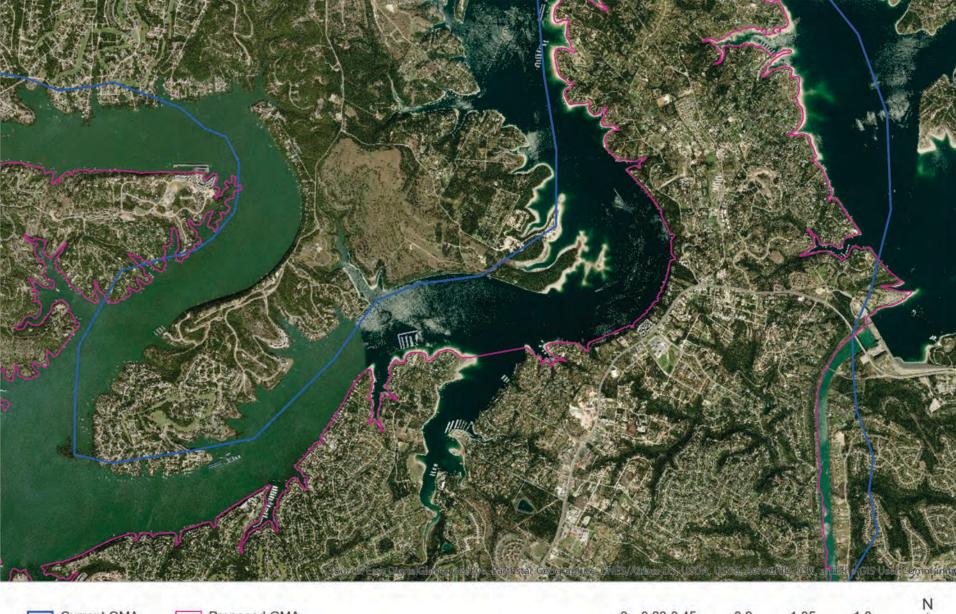





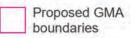

















To request boundary amendments

Texas Administrative Code §356.22

Send to TWDB Executive Administrator

- 1. Signed resolutions from each GMA
- 2. Supporting evidence that geographic and hydrogeologic conditions require the change
- 3. Copies of meeting notices and minutes

Boundary	County	Aquifer	MAG?
Aquifer slivers			
6-8	Jack	Trinity	No
6-8	Palo Pinto	Trinity	Non-relevant
6-8	Shackelford	Trinity	No
7-8	Taylor	Trinity	MAG in GMA 8
8-7	Taylor	Edwards-Trinity (Plateau)	MAG in GMA 7
Misaligned boundaries			
8/9/10	Travis		
New aquifer – Cross Timbers			
8-6			

Natalie Ballew

Groundwater Technical Assistance Manager natalie.ballew@twdb.texas.gov
512-463-2779

