Case 18-T-0604 - Application of Deepwater Wind South Fork, LLC

for a Certificate of Environmental Compatibility and Public Need for the Construction of Approximately 3.5 Miles of Submarine Export Cable from the New York State Territorial Waters Boundary to the South Shore of the Town of East Hampton in Suffolk County and Approximately 4.1 Miles of Terrestrial Export Cable from the South Shore of the Town of East Hampton to an Interconnection Facility with an Interconnection Cable Connecting to the Existing East Hampton Substation in the Town of East Hampton, Suffolk County.

Interrogatory/Document Request

Publically available information. Not to be restricted to settlement negotiations.

Request Number:	Si Kinsella #11
Request Title:	PFAS & Other Contamination – Shaw Aero
Addressed To:	NYS Dept. of Environmental Conservation
From:	Simon Kinsella
Date of Request:	January 13, 2020

Background

New York State Department of Environmental Conservation (NYS DEC) failed to test contamination concentration levels at a <u>probable</u> source of significant PFAS contamination and a <u>possible</u> source of other contamination in its Site Characterization Report, East Hampton Airport, published November 30, 2018. This source of contamination is adjacent to and immediately north of the Beach Lane Route A Cable Corridor where Deepwater Wind South Fork, LLC (the Applicant) proposes to run its 138-kilovolt export cables (please see Appendices A and B).

Shaw Aero Devices, Inc/Shaw Aero Development, Inc/Shaw Aero Development, LLC (collectively referred to as "Shaw Aero") manufactured parts for commercial, military, construction and mining vehicles and aircraft from the mid-to-late 1950's through to 1993 (please see Appendices A, F and G).

According to National Biennial RCRA Hazardous Waste Report published by Environmental Protection Agency (EPA) for two years (1991 and 1993), Shaw Aero generated over 42 tons of hazardous waste (please see Appendices A and E).

The former Shaw Aero site is located at or near number 39 Industrial Road in Wainscott and adjacent to and immediately north of the Applicant's preferred Beach Lane Route A Cable Corridor (please see Appendices A, C and D at pages 2, 9 and 11).

The groundwater near the former Shaw Aero site generally flows from the northwest to the southeast. Please see Appendices A and B (Fig 10 at page 16). Contamination from this site would flow generally from the former Shaw Aero facility in a south-easterly direction towards the Applicant's preferred Beach Lane Route A Cable Corridor.

List of Appendices

Please see the following documents (attached) –

Appendix A – Info Graphic based on NYS DEC's Site Characterization Report, East Hampton Airport, published November 30, 2018 (see Fig 8) prepared by Si Kinsella (Jan Page 4 12, 2020).

Appendix B – NYS DEC's Site Characterization Report, East Hampton Airport, prepared by AECOM, published November 30, 2018 (pages 1-35, only). Page 5

> To download the complete Site Characterization Report, please click on the following link –

DEC Site Characterization Report, East Hampton Airport (pages 1-268)

Appendix C – Wainscott Water Distribution System Improvement Engineering Report by Page 34 Suffolk County Water Authority (see Fig 10 at page 16)

Appendix D – EPA FRS Facility Detail Report for Shaw Aero devices, Inc (ID: 11017238130) Page 57

Appendix E – EDR Radius Map for Stephen Hands Path Wells Nos. 1 & 2 (at pp. 2, 9 and 11).

Appendix F – EPA National Biennial RCRA Hazardous Waste Report: Based on data from Page 75 1991 and 1993

Appendix G – About Shaw Arrow Development, LLC (source: www.ShawParts.com)

Page 77

Appendix H – NYS Department of State, Division of Corporations, Entity Information – Shaw Page 80 Aero Development, Inc.

Information Request

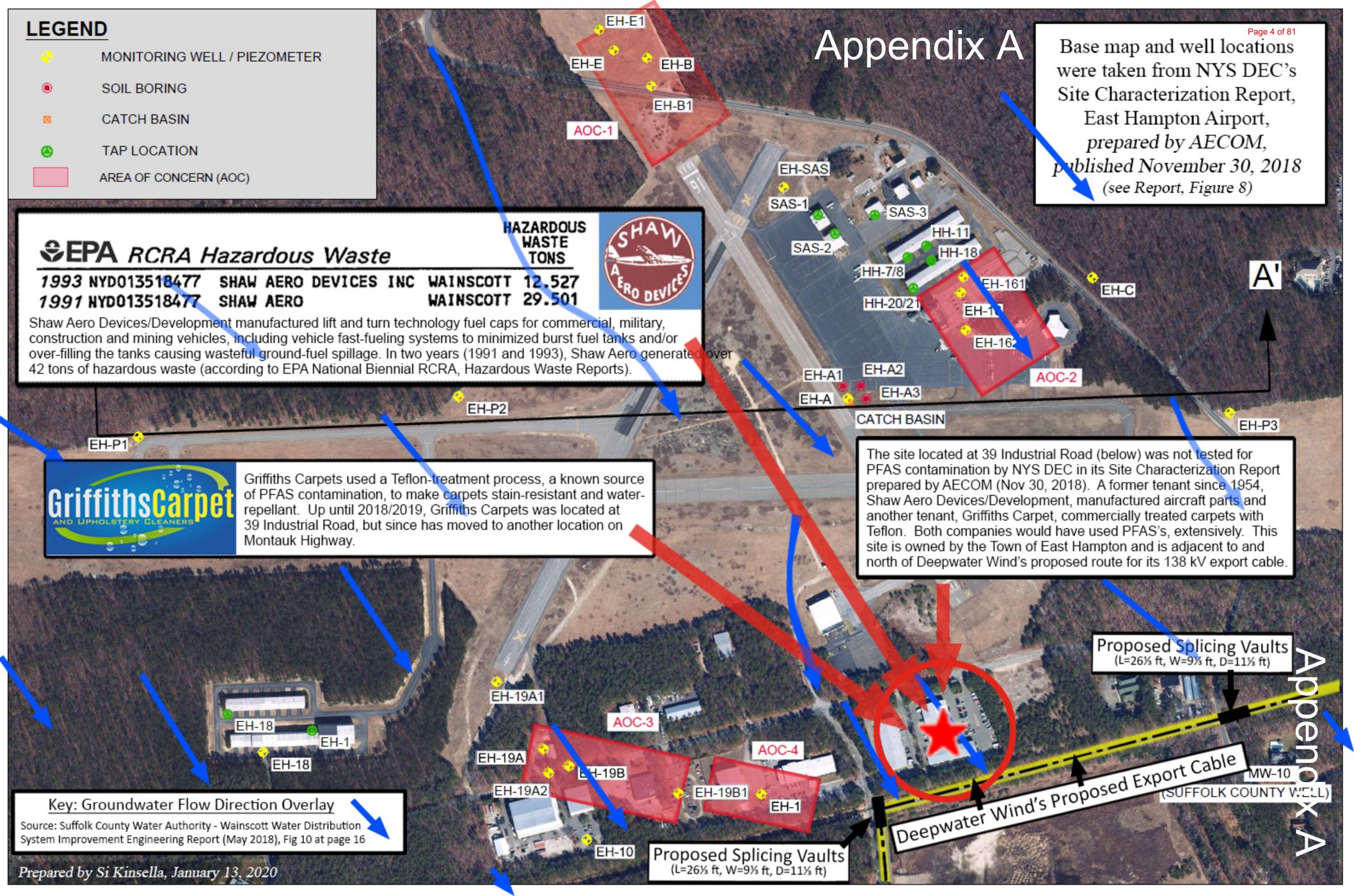
- 1) Has NYS DEC tested soil and/or groundwater for PFAS contamination or for any other contamination at the former Shaw Aero site on industrial Road in Wainscott? If NYS DEC tested soil and/or groundwater for contamination, please provide all laboratory test results and any report(s) based on said test results.
- 2) Has NYS DEC performed any analysis on soil and/or groundwater at the former Shaw Aero site on industrial Road in Wainscott? If NYS DEC performed any analysis on soil and/or groundwater, please provide the analysis and any report(s) based on said analysis.

- 4) Has NYS DEC endeavoured to "find and determine ... the nature of the probable environmental impact" from contamination at the former Shaw Aero site? If NYS DEC has endeavoured to find and determine the nature of such environmental impact, please provide documentary evidence supporting NYS DEC's findings and determinations.
- 5) Has NYS DEC considered any environmental impact at the former Shaw Aero site? If NYS DEC has considered such environmental impact, please provide documentary evidence supporting NYS DEC's considerations.

Response:

-

¹ NY CLS Public Service Law § 126 (1)(b)



Page 5 of 81

AECOM Imagine it.
Delivered.

Appendix B

Site Characterization Report

East Hampton Airport Wainscott, Suffolk County, New York

New York State Department of Environmental Conservation Division of Environmental Remediation

November 30, 2018

Quality information

Prepared by	Checked by	Verified by	Approved by
Alexandra Golden and Caroline Bardwell, CPG, CHMM	Lindsay Mitchell, P.E. Project Manager	Daniel Servetas, P.E. Certifying Engineer	Lindsay Mitchell, P.E. Project Manager

Revision History

Revision	Revision date	Details	Authorized	Name	Position
1	12/11/2018	Appendix C – Soil Boring Logs only	12/11/2018	Lindsay Mitchell	AECOM Project Manager
Distribution	List				

Table of Contents

1.1 Site Location 1 1.2 Site Background 1 1.3 Site Characterization Objectives 2 1.4 Scope of Work 2 1.5 Report Organization 2 1.6 Regulatory Framework 2 2. Field Activities 4 2.1 Site Review 4 2.2 Mobilization/Utility Clearance 5 2.3 Drinking Water Tap Sampling 6 2.4 Drilling Program 6 2.4.1 Soil Sampling 6 2.4.2 Temporary MW Installation 6 2.5 Groundwater Monitoring Program 6 2.6 Quality Assurance/Quality Control 7 2.7 Site Survey 7 3. Physical Setting 8 3.1 Site Topography and Drainage 8 3.2 Site Geology and Hydrogeology 8 4. Analytical Results 9 4.1 Drinking Water 9 4.2 Soil 9 4.3	1.	Introduction	.1
1.3 Site Characterization Objectives 2 1.4 Scope of Work 2 1.5 Report Organization 2 1.6 Regulatory Framework 2 2. Field Activities 4 2.1 Site Review 4 2.2 Mobilization/Utility Clearance 5 2.3 Drinking Water Tap Sampling 6 2.4 Drilling Program 6 2.4.1 Soil Sampling 6 2.4.2 Temporary MW Installation 6 2.5 Groundwater Monitoring Program 6 2.6 Quality Assurance/Quality Control 7 2.7 Site Survey 7 3. Physical Setting 8 3.1 Site Topography and Drainage 8 3.2 Site Geology and Hydrogeology 8 4. Analytical Results 9 4.1 Drinking Water 9 4.2 Soil 9 4.3 Groundwater 9 4.4 Data Quality 9 4.5 Elect	1.1	Site Location	.1
1.4 Scope of Work 2 1.5 Report Organization 2 1.6 Regulatory Framework 2 2. Field Activities 4 2.1 Site Review 4 2.2 Mobilization/Utility Clearance 5 2.3 Drinking Water Tap Sampling 6 2.4 Drilling Program 6 2.4.1 Soil Sampling 6 2.4.2 Temporary MW Installation 6 2.5 Groundwater Monitoring Program 6 2.6 Quality Assurance/Quality Control 7 2.7 Site Survey 7 3. Physical Setting 8 3.1 Site Topography and Drainage 8 3.2 Site Geology and Hydrogeology 8 4. Analytical Results 9 4.1 Drinking Water 9 4.2 Soil 9 4.3 Groundwater 9 4.4 Data Quality 9 4.5 Electronic Data Deliverables 10 5. Conclusio	1.2	Site Background	. 1
1.5 Report Organization 2 1.6 Regulatory Framework 2 2. Field Activities 4 2.1 Site Review 4 2.2 Mobilization/Utility Clearance 5 2.3 Drinking Water Tap Sampling 6 2.4 Drilling Program 6 2.4.1 Soil Sampling 6 2.4.2 Temporary MW Installation 6 2.5 Groundwater Monitoring Program 6 2.6 Quality Assurance/Quality Control 7 2.7 Site Survey 7 3. Physical Setting 8 3.1 Site Topography and Drainage 8 3.2 Site Geology and Hydrogeology 8 4. Analytical Results 9 4.1 Drinking Water 9 4.2 Soil 9 4.3 Groundwater 9 4.4 Data Quality 9 4.5 Electronic Data Deliverables 10 5. Conclusions and Recommendations 11 5.1	1.3	Site Characterization Objectives	.2
1.6 Regulatory Framework 2 2. Field Activities 4 2.1 Site Review 4 2.2 Mobilization/Utility Clearance 5 2.3 Drinking Water Tap Sampling 6 2.4 Drilling Program 6 2.4.1 Soil Sampling 6 2.4.2 Temporary MW Installation 6 2.5 Groundwater Monitoring Program 6 2.6 Quality Assurance/Quality Control 7 2.7 Site Survey 7 3. Physical Setting 8 3.1 Site Topography and Drainage 8 3.2 Site Geology and Hydrogeology 8 4. Analytical Results 9 4.1 Drinking Water 9 4.2 Soil 9 4.3 Groundwater 9 4.4 Data Quality 9 4.5 Electronic Data Deliverables 10 5. Conclusions and Recommendations 11 5.1 Conclusions 11	1.4	Scope of Work	.2
2. Field Activities 4 2.1 Site Review 4 2.2 Mobilization/Utility Clearance 5 2.3 Drinking Water Tap Sampling 6 2.4 Drilling Program 6 2.4.1 Soil Sampling 6 2.4.2 Temporary MW Installation 6 2.5 Groundwater Monitoring Program 6 2.6 Quality Assurance/Quality Control 7 2.7 Site Survey 7 3. Physical Setting 8 3.1 Site Topography and Drainage 8 3.2 Site Geology and Hydrogeology 8 4.1 Drinking Water 9 4.2 Soil 9 4.3 Groundwater 9 4.4 Data Quality 9 4.5 Electronic Data Deliverables 10 5. Conclusions and Recommendations 11 5.1 Conclusions 11	1.5	Report Organization	.2
2.1 Site Review. 4 2.2 Mobilization/Utility Clearance. 5 2.3 Drinking Water Tap Sampling. 6 2.4 Drilling Program. 6 2.4.1 Soil Sampling. 6 2.4.2 Temporary MW Installation. 6 2.5 Groundwater Monitoring Program. 6 2.6 Quality Assurance/Quality Control. 7 2.7 Site Survey. 7 3. Physical Setting. 8 3.1 Site Topography and Drainage. 8 3.2 Site Geology and Hydrogeology. 8 4. Analytical Results. 9 4.1 Drinking Water. 9 4.2 Soil. 9 4.3 Groundwater. 9 4.4 Data Quality. 9 4.5 Electronic Data Deliverables 10 5. Conclusions and Recommendations 11 5.1 Conclusions 11	1.6	Regulatory Framework	.2
2.2 Mobilization/Utility Clearance 55 2.3 Drinking Water Tap Sampling 66 2.4 Drilling Program 66 2.4.1 Soil Sampling 66 2.4.2 Temporary MW Installation 66 2.5 Groundwater Monitoring Program 66 2.6 Quality Assurance/Quality Control 7 2.7 Site Survey 7 3. Physical Setting 8 3.1 Site Topography and Drainage 8 3.2 Site Geology and Hydrogeology 8 4. Analytical Results 9 4.1 Drinking Water 9 4.2 Soil 9 4.3 Groundwater 9 4.4 Data Quality 9 4.5 Electronic Data Deliverables 10 5 Conclusions and Recommendations 11 5.1 Conclusions 11	2.	Field Activities	4
2.3 Drinking Water Tap Sampling 6 2.4 Drilling Program 6 2.4.1 Soil Sampling 6 2.4.2 Temporary MW Installation 6 2.5 Groundwater Monitoring Program 6 2.6 Quality Assurance/Quality Control 7 2.7 Site Survey 7 3. Physical Setting 8 3.1 Site Topography and Drainage 8 3.2 Site Geology and Hydrogeology 8 4. Analytical Results 9 4.1 Drinking Water 9 4.2 Soil 9 4.3 Groundwater 9 4.4 Data Quality 9 4.5 Electronic Data Deliverables 10 5 Conclusions and Recommendations 11 5.1 Conclusions 11	2.1	Site Review	.4
2.4 Drilling Program 6 2.4.1 Soil Sampling 6 2.4.2 Temporary MW Installation 6 2.5 Groundwater Monitoring Program 6 2.6 Quality Assurance/Quality Control 7 2.7 Site Survey 7 3. Physical Setting 8 3.1 Site Topography and Drainage 8 3.2 Site Geology and Hydrogeology 8 4. Analytical Results 9 4.1 Drinking Water 9 4.2 Soil 9 4.3 Groundwater 9 4.4 Data Quality 9 4.5 Electronic Data Deliverables 10 5 Conclusions and Recommendations 11 5.1 Conclusions 11	2.2	Mobilization/Utility Clearance	.5
2.4.1 Soil Sampling 6 2.4.2 Temporary MW Installation 6 2.5 Groundwater Monitoring Program 6 2.6 Quality Assurance/Quality Control 7 2.7 Site Survey 7 3. Physical Setting 8 3.1 Site Topography and Drainage 8 3.2 Site Geology and Hydrogeology 8 4. Analytical Results 9 4.1 Drinking Water 9 4.2 Soil 9 4.3 Groundwater 9 4.4 Data Quality 9 4.5 Electronic Data Deliverables 10 5. Conclusions and Recommendations 11 5.1 Conclusions 11	2.3	Drinking Water Tap Sampling	.6
2.4.2 Temporary MW Installation 6 2.5 Groundwater Monitoring Program 6 2.6 Quality Assurance/Quality Control 7 2.7 Site Survey 7 3. Physical Setting 8 3.1 Site Topography and Drainage 8 3.2 Site Geology and Hydrogeology 8 4. Analytical Results 9 4.1 Drinking Water 9 4.2 Soil 9 4.3 Groundwater 9 4.4 Data Quality 9 4.5 Electronic Data Deliverables 10 5. Conclusions and Recommendations 11 5.1 Conclusions 11	2.4	Drilling Program	.6
2.5 Groundwater Monitoring Program 6 2.6 Quality Assurance/Quality Control 7 2.7 Site Survey 7 3. Physical Setting 8 3.1 Site Topography and Drainage 8 3.2 Site Geology and Hydrogeology 8 4. Analytical Results 9 4.1 Drinking Water 9 4.2 Soil 9 4.3 Groundwater 9 4.4 Data Quality 9 4.5 Electronic Data Deliverables 10 5. Conclusions and Recommendations 11 5.1 Conclusions 11	2.4.1	Soil Sampling	.6
2.6 Quality Assurance/Quality Control. 7 2.7 Site Survey. 7 3. Physical Setting. 8 3.1 Site Topography and Drainage. 8 3.2 Site Geology and Hydrogeology. 8 4. Analytical Results. 9 4.1 Drinking Water. 9 4.2 Soil. 9 4.3 Groundwater. 9 4.4 Data Quality. 9 4.5 Electronic Data Deliverables. 10 5. Conclusions and Recommendations. 11 5.1 Conclusions. 11	2.4.2	Temporary MW Installation	.6
2.7 Site Survey 7 3. Physical Setting 8 3.1 Site Topography and Drainage 8 3.2 Site Geology and Hydrogeology 8 4. Analytical Results 9 4.1 Drinking Water 9 4.2 Soil 9 4.3 Groundwater 9 4.4 Data Quality 9 4.5 Electronic Data Deliverables 10 5 Conclusions and Recommendations 11 5.1 Conclusions 11	2.5	Groundwater Monitoring Program	.6
3. Physical Setting 8 3.1 Site Topography and Drainage 8 3.2 Site Geology and Hydrogeology 8 4. Analytical Results 9 4.1 Drinking Water 9 4.2 Soil 9 4.3 Groundwater 9 4.4 Data Quality 9 4.5 Electronic Data Deliverables 10 5 Conclusions and Recommendations 11 5.1 Conclusions 11	2.6	Quality Assurance/Quality Control	.7
3.1 Site Topography and Drainage 8 3.2 Site Geology and Hydrogeology 8 4. Analytical Results 9 4.1 Drinking Water 9 4.2 Soil 9 4.3 Groundwater 9 4.4 Data Quality 9 4.5 Electronic Data Deliverables 10 5 Conclusions and Recommendations 11 5.1 Conclusions 11	2.7	Site Survey	.7
3.2 Site Geology and Hydrogeology. 8 4. Analytical Results. 9 4.1 Drinking Water. 9 4.2 Soil. 9 4.3 Groundwater. 9 4.4 Data Quality. 9 4.5 Electronic Data Deliverables. 10 5. Conclusions and Recommendations. 11 5.1 Conclusions. 11	3.	Physical Setting	.8
4. Analytical Results 9 4.1 Drinking Water 9 4.2 Soil 9 4.3 Groundwater 9 4.4 Data Quality 9 4.5 Electronic Data Deliverables 10 5 Conclusions and Recommendations 11 5.1 Conclusions 11	3.1	Site Topography and Drainage	.8
4.1 Drinking Water 9 4.2 Soil 9 4.3 Groundwater 9 4.4 Data Quality 9 4.5 Electronic Data Deliverables 10 5 Conclusions and Recommendations 11 5.1 Conclusions 11	3.2	Site Geology and Hydrogeology	.8
4.2 Soil	4.	Analytical Results	.9
4.3 Groundwater 9 4.4 Data Quality 9 4.5 Electronic Data Deliverables 10 5. Conclusions and Recommendations 11 5.1 Conclusions 11	4.1	Drinking Water	.9
4.4Data Quality94.5Electronic Data Deliverables105.Conclusions and Recommendations115.1Conclusions11	4.2	Soil	.9
4.5 Electronic Data Deliverables 10 5. Conclusions and Recommendations 11 5.1 Conclusions 11	4.3	Groundwater	.9
5. Conclusions and Recommendations 11 5.1 Conclusions 11	4.4	Data Quality	.9
5.1 Conclusions	4.5	Electronic Data Deliverables	10
5.1 Conclusions	5.	Conclusions and Recommendations	11
	5.1		
	5.2		

Figures

Figure 1 Site Location Plan

Figure 2 Existing Site Features

Figure 3 Section A-A'

Figure 4 Groundwater Contour Map

Figure 5 Tap Water Analytical Results

Figure 6 Soil Analytical Results

Figure 7 Groundwater Analytical Results

Figure 8 Identified Areas of Concern

Tables

Table 1 Groundwater Sample Data

Table 2 Tap Water Sample Data

Table 3 Soil Sample Data

Appendices

Appendix A Field Photographs

Appendix B Daily Reports

Appendix C Soil Boring Logs

Appendix D Groundwater Sampling Logs

Appendix E Data Usability Summary Reports

Appendix F Suffolk County Groundwater PFAS Data

List of Acronyms and Abbreviations

AFFF aqueous film-forming foam

AOC Area of Concern

ARFF Aircraft Rescue and Firefighting

bgs below ground surface COC chain of custody

DER Division of Environmental Remediation
DUSR Data Usability Summary Report

ft. foot/feet

GPR ground penetrating radar
HAL US EPA Health Advisory Level

I.D. inside diameter

IDW investigation-derived waste

MS/MSD matrix spike/matrix spike duplicate

MW monitoring well nanograms per gram

ng/L nanograms per liter (parts per trillion)

NYCRR New York Codes, Rules and Regulations

NYSDEC New York State Department of Environmental Conservation

NYSDOH New York State Department of Health PFAS per- and polyfluoroalkyl substances

PFC perfluorinated compound PFOA perfluorooctanoic acid PFOS perfluorooctane sulfonate

PVC polyvinyl chloride

QA/QC quality assurance/quality control

SC site characterization

SCDHS Suffolk County Department of Health Services

SCR Site Characterization Report

SOW scope of work

US EPA United States Environmental Protection Agency

VOC volatile organic compound

Site Characterization Report Certification

I, Daniel Servetas, certify that I am currently a NYS registered professional engineer as defined in 6 NYCRR Part 375 and that this Site Characterization Report was prepared in accordance with all applicable statutes and regulations and in substantial conformance with the Division of Environmental Remediation Technical Guidance for Site Investigation and Remediation (DER-10) and that all activities were performed in full accordance with the DER-approved work plan and any DER-approved modifications.

Respectfully submitted,

AECOM Technical Services Northeast, Inc.

Daniel Servetas

Registered Professional Engineer New York License No. 079068 Date

unber 30, 2018

WARNING: It is in violation of New York State Education Law, Article 145, Section 7209, Special Provision 2, for any person unless he is acting under the direction of a Licensed Professional Engineer or Land Surveyor to alter an item in any way. If an item bearing the seal of an Engineer or Land Surveyor is altered, the altering Engineer or Land Surveyor shall affix to the item his/her seal and notation "Altered By" followed by his/her signature and date of such alteration, and a specific description of the alteration.

1. Introduction

This Site Characterization Report (SCR) documents the findings of the 2018 site characterization (SC) completed by AECOM USA, Inc. at the East Hampton Airport in Long Island, New York on behalf of the New York State Department of Environmental Conservation (NYSDEC). The purpose of the SC was to identify the presence or absence of perand polyfluoroalkyl substances (PFAS) contamination so that a determination could be made as to whether the site poses a significant threat to public health and/or the environment that warrants further investigation or remedial action. As a group, PFAS are chemicals with broad application, primarily in the manufacture of commercial products that resist heat or chemical reactions and repel oil, stains, grease and water. Perfluorooctanoic acid (PFOA) is a specific PFAS compound found in various industrial products (aerospace, automotive, building, and electronics industries) that is commonly used in nonstick cookware, stain-resistant carpeting and fabrics, and paper and cardboard. PFOA was also used in some formulations of aqueous film-forming foam (AFFF), a common and effective firefighting agent. Perfluorooctane sulfonic acid (PFOS) is the primary PFAS compound used in firefighting foam. This SC was undertaken due to the documented presence of AFFF at the East Hampton Airport for firefighting and fire training activities, either currently or historically, and the associated potential for chemical discharge at concentrations that could present a risk for public health or the environment. Site characterization activities were performed between April and September 2018. The remainder of this section outlines the Site Description, Site Background, SC Objectives, Scope of Work, Report Organization and Regulatory Framework.

1.1 Site Location

The approximately 610-acre Site (Draft Master Plan Report, Savik & Murray, LLP, April 2007) is located at 200 Daniels Hole Road in the hamlet of Wainscott in Suffolk County, New York (Figure 1), approximately 3.4 miles west of the Village of East Hampton on the South Fork of Long Island. The Site, owned by the Town of East Hampton, includes the airport and the East Hampton Industrial Park at the southern end of the airport along Industrial Road. Various commercial/industrial businesses lease the buildings from the owner. Coordinates for the approximate center of the Site are 40°57'37.2" N, 72°15'03.7" W. The nearest residential properties are located south of the Site beyond the railroad tracks and there are additional residential parcels to the west on Town Line Road. At the time of the SC field activities, a majority of the nearby residences obtained their potable water from private groundwater wells. The public water supply network is currently being expanded to service these homes.

The Atlantic Ocean lies to the south of Wainscott; the Village of Sagaponack is located to the west; and the Village of East Hampton is to the east. Other communities that border Wainscott are East Hampton and Northwest Harbor to the northeast, the village of Sag Harbor to the north, and Noyack and Bridgehampton to the west (north of Sagaponack).

The airport property is zoned Commercial/Industrial according to the Town zoning map. Surrounding properties are used for residential and commercial purposes with areas of open, unoccupied land.

1.2 Site Background

Originally built in the late 1930s, the airport is capable of handling small general aviation aircraft. The site property consists of a public use airport with a parking lot, airport terminal and various support buildings. Additionally, several parcels to the south of the airfield are leased for commercial/industrial and public service tenants. The public service tenants include the East Hampton Fire District Training Facility, the Aircraft Rescue and Firefighting (ARFF) facility, and the East Hampton Police.

In the fall of 2017, the Suffolk County Water Authority initiated a drinking water investigation for PFAS, which included sampling private water supply wells and the installation of monitoring wells. Several residences in East Hampton had detectable levels of PFAS contaminants in their well water, with the highest concentrations exhibited at houses situated in close proximity (south/southwest) to the airport property. The Site has not previously been investigated for the presence of PFAS.

1.3 Site Characterization Objectives

The objective of the SC was to determine if the Site has the potential to be a significant threat to public health and/or the environment. The findings of this investigation are necessary to evaluate the need for further action or investigation.

1.4 Scope of Work

In general, the final scope of work (SOW) for SC included the following tasks:

- Site Review: Identify potential historical events with AFFF use, such as training events, plane/car crashes on airport property where AFFF was applied, as well as current/former AFFF storage areas. Select proposed sample locations with final placement to be established during site visits
- Preliminary Activities: Attend on-site meeting with NYSDEC personnel to discuss proposed sampling locations based on research findings. Solicit subcontractor bids, formalize budget, and prepare health and safety plan
- Mobilization/Utility Clearance: Mark proposed temporary monitoring well (MW) locations on-site; conduct public and private utility markout of proposed locations and adjust as necessary
- Drinking Water Screening: Collect tap water samples at hangar spaces leased by the airport to private tenants and submit for PFAS laboratory analysis
- Drilling Program (two phases): Advancement and continuous sampling of soil borings, collection and analysis of soil samples near ground surface and above the water table, placement of polyvinyl chloride (PVC) well screen in temporary MWs for future sampling
- Groundwater Monitoring Program (two phases): Gauge water level at all temporary MWs and piezometers to calculate groundwater elevation, collect groundwater samples for PFAS laboratory analysis at temporary wells and Suffolk County Water Authority well MW-10
- Surface water/Sediment Sampling: Collect surface water sample at a catch basin near EH-A and corresponding sediment sample, if possible
- Survey: Oversee land survey activities

1.5 Report Organization

This SCR is organized into the following Sections, followed by Figures, Tables, and Appendices:

- Section 1: includes background information and a synopsis of Site characteristics and the SOW.
- Section 2: includes a description of activities that occurred during each phase of the SC fieldwork.
- Section 3: includes a description of the subsurface conditions at the Site.
- Section 4: includes a description and summary of the analytical results for samples collected during SC activities.
- Section 5: describes the SC findings, presents conclusions, and summarizes recommendations for further action, if proposed.

1.6 Regulatory Framework

PFAS are not currently regulated at the federal level and are not regulated in soil and groundwater in New York. Effective March 3, 2017, the NYSDEC added PFOA and PFOS to New York State's 6 New York Codes, Rules and Regulations (NYCRR) Part 597 List of Hazardous Substances. While the Final Rule lists PFOS and PFOA as hazardous substances, no screening or clean-up criteria are provided.

The United States Environmental Protection Agency (US EPA) has established a lifetime Health Advisory Level (HAL) of 70 nanograms per liter (ng/L) for PFOS and PFOA, individually or combined, to protect against potential risk from

Site Characterization Report

exposure to drinking water contaminated by these compounds. There are no regulatory criteria for the other 19 PFAS compounds analyzed for in this SC; therefore, report discussion focuses primarily on PFOA and PFOS.

2. Field Activities

Field activities for the SC were performed between February 19, 2018 and August 10, 2018, during multiple site mobilizations. This Section provides detail on the investigation tasks completed during that timeframe. The following subcontractors provided services during the SC:

- Drilling Cascade Drilling Company (Cascade), AECOM Subcontractor
- Ground Penetrating Radar (GPR) Advanced Geological Services (AGS), AECOM Subcontractor
- Surveying C.T. Male Associates (CT Male), AECOM Subcontractor
- Chemical Laboratory Analyses ALS Environmental, Inc. (ALS), NYSDEC call-out contractor

All field activities were performed or supervised by an AECOM geologist. Photographs of field activities are included in **Appendix A** and daily reports are provided in **Appendix B**.

2.1 Site Review

Based on information gathered by the NYSDEC, Town of East Hampton officials, and AECOM regarding recorded and other potential uses of AFFF on Site property, temporary MW locations were selected for the purpose of site characterization. Potential well locations were sited based on historical information provided by site contacts and municipal officials, including, for example, historical photographs of crash sites (Appendix A). Existing geological and hydrogeological information (e.g., groundwater flow direction, depth to groundwater), including data collected from the Suffolk County Water Authority, was utilized to guide the development of the SC SOW.

Temporary MW locations were finalized and marked in the field by an AECOM geologist on-site on August 6, 2018. All prospective MW locations were evaluated for the presence of subsurface utilities by Advanced Geological Services. Any conflicts and MW locations were adjusted accordingly. These activities were overseen by an AECOM geologist.

Using information provided by local, county, and state contacts along with available topographic and geologic mapping, AECOM staff identified several target areas that warranted subsurface investigation, including known areas of AFFF discharge. Additional locations were selected for a second phase of investigation after initial results were reviewed. The following table presents the justification behind each soil boring, piezometer, temporary well location, and water supply well sample.

Target Area	Location ID	Justification	Drilling Phase
North Field (Area	EH-E	Location of a plane that crash landed	Initial Phase
E and Area B)	EH-B	Fire Department mass casualty exercise using AFFF and small bus	Initial Phase
	EH-E1	Upgradient of EH-E	Second Phase
	EH-B1	Downgradient of EH-B	Second Phase
Airport Parking Lot (Parcel 16)	EH-16	Fire Department training exercise location with AFFF and a large bus	Initial Phase
	EH-161	Upgradient of EH-16	Second Phase
	EH-162	Downgradient of EH-16	Second Phase
Northeast Woods (Area C)	EH-C	Historical vehicle incident where car left road and entered the woods, marked by a break in the fence. The Fire Department had been called as a precautionary measure	Initial Phase
Aircraft/Helicopter Taxiway (Area A)	EH-A	Previous car fire with documented AFFF discharge (Area A). The potential runoff of AFFF off of the tarmac into nearby grass warranted placement of 3 additional soil borings (SB-1, SB-2 and SB-3)	Initial Phase

Target Area	Location ID	Justification	Drilling Phase
ARFF (Parcel 19)	EH-19A	Located near the Fire Department garage where AFFF and fire trucks are stored	Initial Phase
	EH-19B	Located near the Fire Department garage where AFFF and fire trucks are stored	Initial Phase
	EH-19A1	Upgradient of EH-19A	Second Phase
	EH-19A2	Downgradient of EH-19A	Second Phase
	EH-19B1	Downgradient of Parcel 19 and upgradient of Parcel 1. On East Hampton Fire District Training Facility parcel	Second Phase
East Hampton Police Dept. (Parcel 1)	EH-1	Fire training structure where AFFF may have been discharged.	Initial Phase
Local Television Inc. (Parcel 10)	EH-10	This location was sampled to investigate potential impacts from AFFF runoff from the historical use at fire garage. The temporary well is located downgradient of the fire garage.	Initial Phase
East End Hangars (Parcel 18)	EH-18	Downgradient of hangar buildings	Initial Phase
Upgradient of Water Supply well	EH-SAS	Upgradient of drinking water supply well associated with tap sample SAS-1	Second Phase
Piezometers	EH-P1, EH-P2, EH-P3	Installed across the site to supplement groundwater elevation data collected during the SC	Initial Phase
Soil Borings	EH-A1, EH-A2, EH-A3	Evaluate runoff from Area A (Taxiway) where a historical car fire occurred	Initial Phase
Storm Drain Sample	Catch Basin	Evaluate runoff from Area A (Taxiway) where a historical car fire occurred	Initial Phase
Supply Well Tap Samples	HH-20/21, HH- 18, SAS-1, SAS-2, SAS-3, EH-1	At least one sample was collected from each of six drinking water supply wells that service leased hangar spaces at Parcel 16 and Parcel 18. Taps located at Hangars 7, 8 and 18 (HH-7/8 and EH-18) were inaccessible during sampling activities.	Initial Phase/ Second Phase
Existing County Well	MW-10	To supplement SC water quality and elevation data with permanent off-site well location	Initial Phase

For the initial phase of investigation, prospective boring locations were flagged and marked by AECOM personnel while escorted by East Hampton Airport Staff. The following day all prospective locations were checked for subsurface utility interference by AGS. Any conflicts resulted in adjustment of the location to a more favorable position. These activities were overseen by an AECOM geologist. The final temporary well locations are depicted on **Figure 2**.

2.2 Mobilization/Utility Clearance

During the investigation, extensive precautions were used to eliminate the potential for cross-contamination from PFAS-containing materials. This preparation included ensuring field staff used perfluorinated compound (PFC)-free clothing, equipment, and supplies during SC activities and using certified PFC-free water during drilling and sampling (supplied by Cascade).

Prior to commencing any intrusive activities, AECOM arranged for utility mark-outs through Dig Safely New York, Inc. and a subcontractor, Advanced Geological Services. The locations for some of the temporary MW locations were adjusted after GPR results indicated they may be situated too close to an underground utility.

2.3 Drinking Water Tap Sampling

Several hangars on the airport property are leased to private tenants and some of them have installed potable water supply wells. As an initial screening measure, AECOM collected samples from tap locations at six spaces, to avoid any unnecessary disruption of tenant operations.

On April 25, 2018, the tap water samples were collected by an AECOM Geologist from Sound Aircraft Services (SAS-1, SAS-2, SAS-3), Hampton Hangars (HH-20/21 and HH-18), and East Hampton Hangars (EH-1). Sample locations are shown on **Figure 2**. An East Hampton Airport employee escorted AECOM personnel throughout the process. The tap was purged for a brief period to ensure sampled water was coming from the well and not the piping. The samples were preserved on ice, packaged, and submitted under standard chain of custody (COC) to ALS Environmental for PFAS analyses. On August 7, 2018, tap location SAS-1 was resampled by AECOM based on the initial analytical results, which showed higher concentrations than other samples.

2.4 Drilling Program

2.4.1 Soil Sampling

Between April 30, 2018 and May 4, 2018, soil borings were advanced to depths ranging from 25 to 45 feet below ground surface (bgs) by Cascade using a track-mounted Geoprobe® unit equipped with a macrocore sampler. Continuous soil samples were collected in acetate liners in 5-foot intervals during the drilling of temporary MWs and piezometers for the initial phase. Two soil samples were collected for each of the initial ten borings, with an additional sample collected at EH-B. An AECOM field geologist logged soil descriptions and screened soil for the presence of volatile organic compounds (VOC) using a Photoionization Detector. Soil samples were collected in laboratory-supplied bottleware, placed on ice, and submitted to ALS for laboratory analysis under standard COC protocols. Investigation-derived waste (IDW) was placed in a labeled drum for later characterization and off-site disposal. Soil boring logs are presented in Appendix C and well locations are provided on Figure 2.

After reviewing analytical results from the initial phase of drilling, AECOM coordinated with the NYSDEC to identify target areas where elevated concentrations of PFAS were reported. At each of these areas, one upgradient and one downgradient temporary well were installed during a second phase of investigation on August 8 and 9, 2018. This exercise resulted in advancement of eight additional temporary MWs. Soil sampling was not completed at these additional borings, with the exception of EH-19B1. Additionally, EH-SAS was installed upgradient of the water supply well for tap sample SAS-1; however, no downgradient well was installed.

2.4.2 Temporary MW Installation

After the depth to groundwater was confirmed at each of the 18 borings, a 1.75-inch inside diameter (I.D.) PVC well screen was placed in the borehole to act as a temporary MW to keep the borehole open and facilitate groundwater sampling. Each MW was constructed with 10-ft. length sections of 0.010-inch slot well screen and capped with a 4-inch steel protective casing, with locking cap secured in place. Field observations, measurements, and well construction timetables were recorded in the Daily Notes in Appendix B.

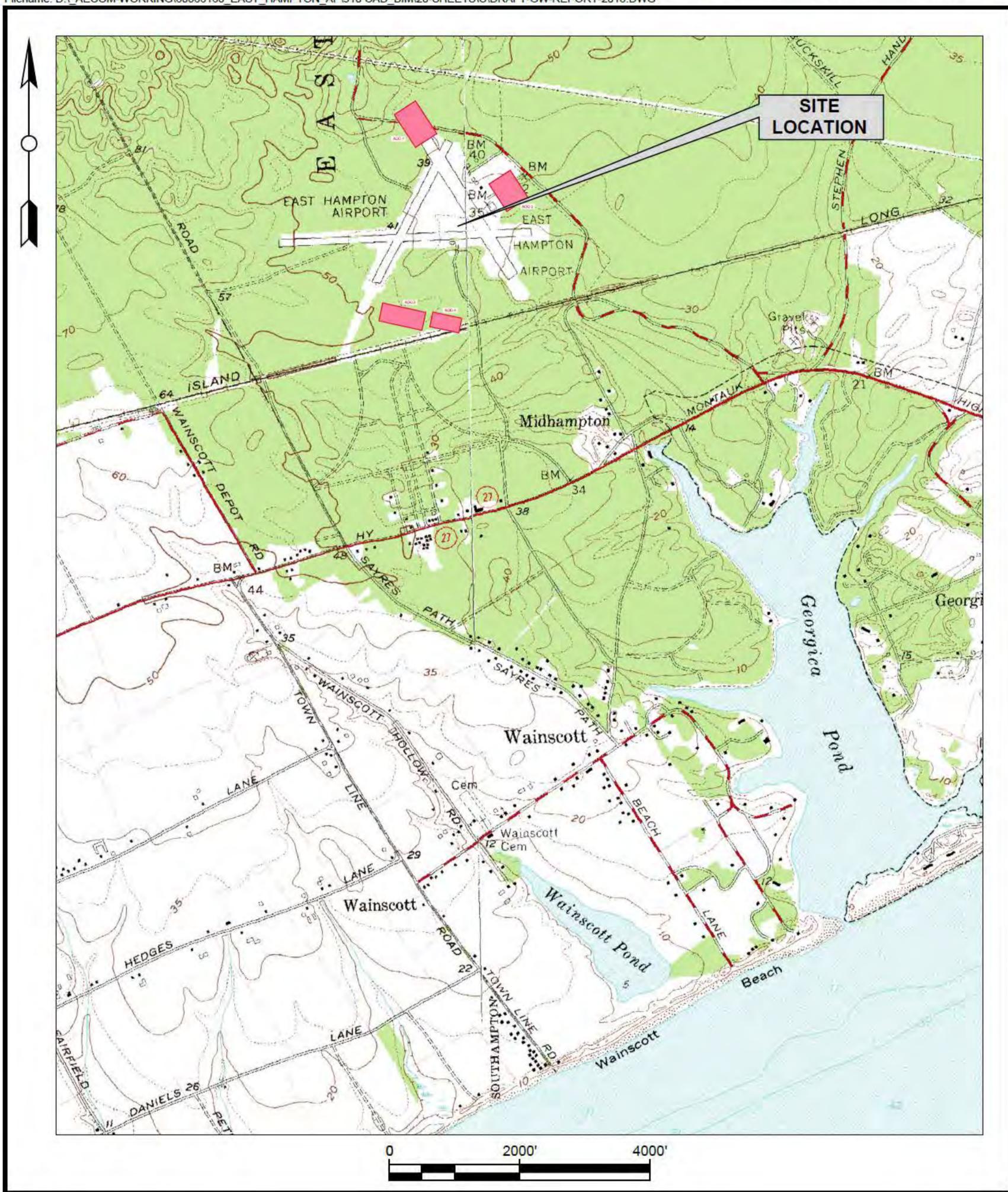
Once the depth to groundwater was determined for each soil boring, Cascade set a 10 ft. PVC screen, the depth of which was recorded by an AECOM geologist. Each monitoring well was constructed with 10-ft. length sections of 0.010-inch slot, Schedule 40 well screen with the exception of EH-19B1, which had a 15-ft. screen. Each well was capped with a 4-inch steel protective casing with a locking cap secured in place.

The three piezometers for groundwater monitoring (EH-P1, EH-P2 and EH-P3) were placed so that they transect the site perpendicular to the flow of groundwater. Figure 3 displays a cross-section of the groundwater present between the piezometers.

2.5 Groundwater Monitoring Program

Groundwater elevation measurements were collected and recorded prior to groundwater sampling activities in May and August 2018, which are presented in **Table 1**. Water levels were determined using an electronic water level meter, which was decontaminated before proceeding to the next well location. Measurements were referenced to the top of each PVC well riser.

FIGURES



EAST HAMPTON AIRPORT
SITE CHARACTERIZATION REPORT

New York State Department of Environmental Conservation Wainscott, Suffolk County, New York Project No.: 60566160 Date: September 2018

SITE LOCATION PLAN

AECOM

Figure: 1



EXISTING SITE FEATURES

AECOM

nt of Environmental Conservation New York

- 80

-70

-60

-50

-30

-20

50+00

SAND

42+50

45+00

47+50

37+50 22+50 25+00 27+50 30+00 32+50 20+00 35+00 40+00 SECTION A - A'

SAND

EH-P2

15+00

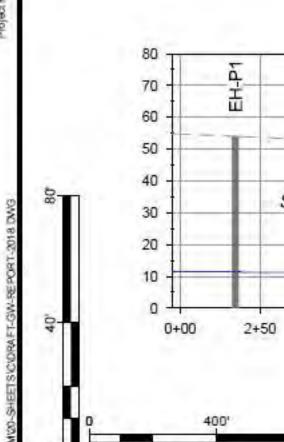
17+50

EXISTING GRADE

GROUNDWATER (AUGUST 2018)

10+00

12+50



SAND

5+00

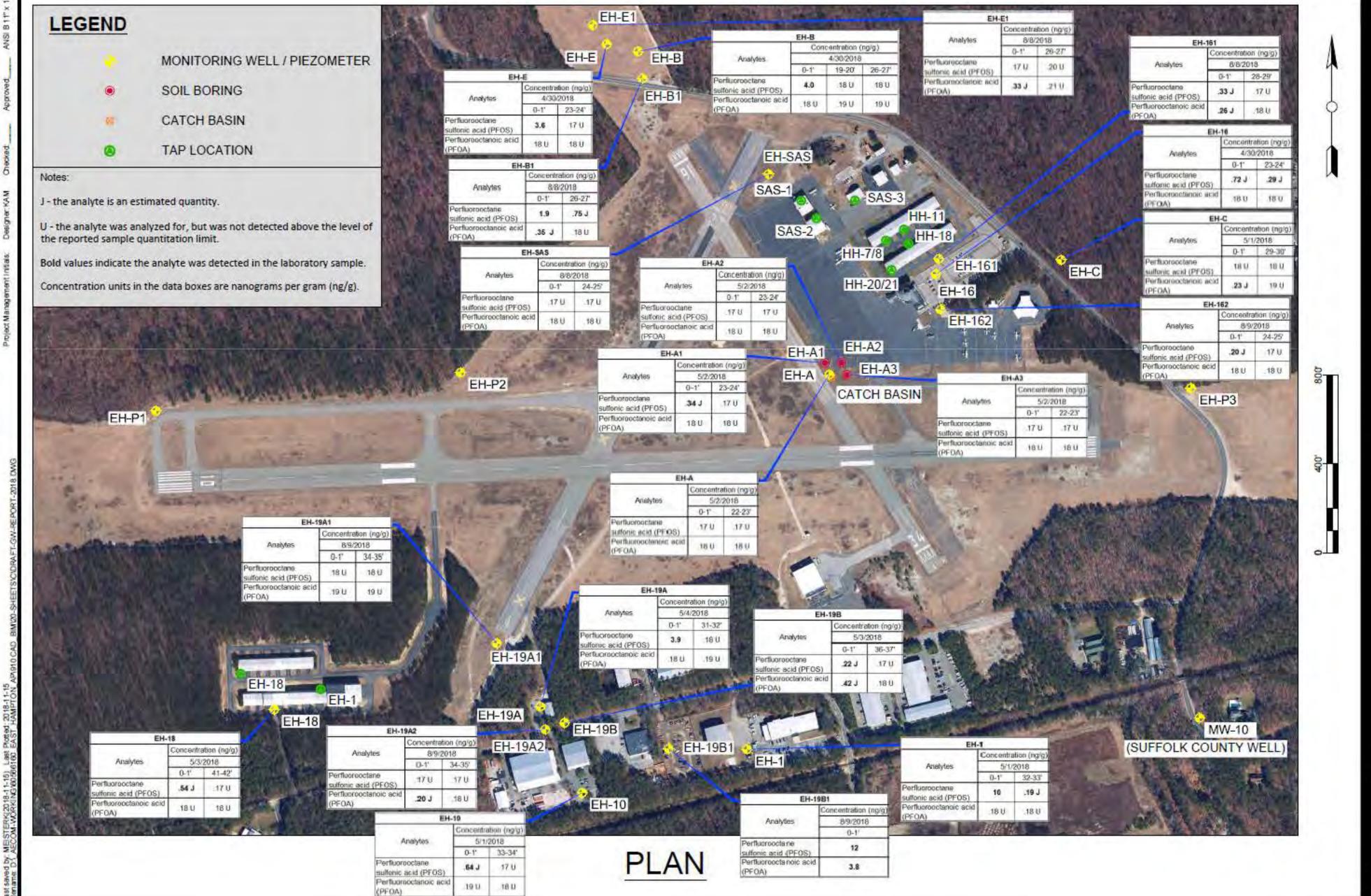
7+50



AECOM



of Environmental Conservation lew York



A=COM

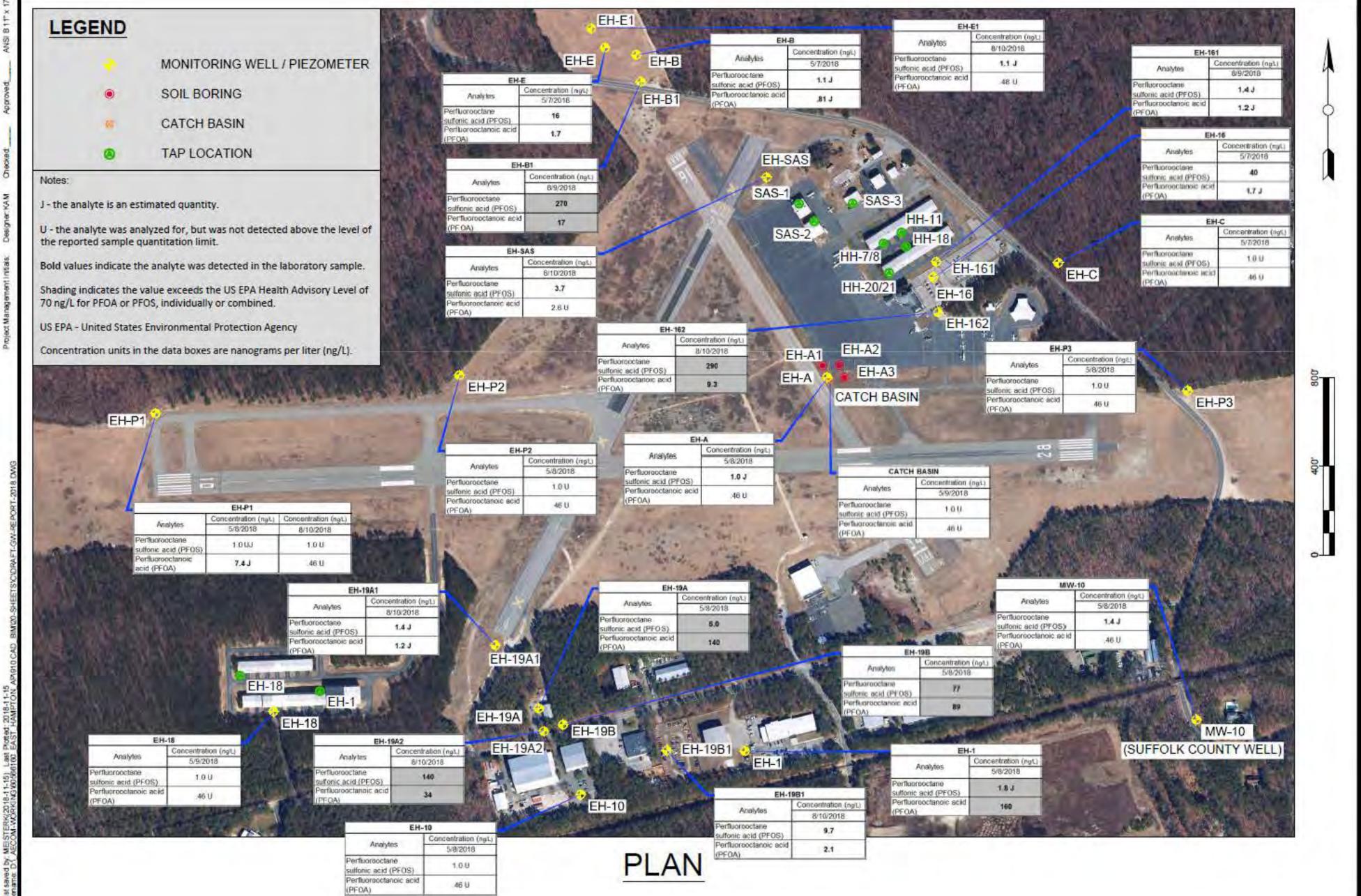
SOIL ANALYTICA RESULTS

SITE CHARACTERIZATION REPORT

New York State Department of Environmental Conservation

Wainscott, Suffolk County, New York

Project No.: 60566160 Date: September 2018



GROUNDWATER ANALYTICA RESULTS

RACTERIZATION REPORT
State Department of Environmental Conservation
Suffolk County, New York



of Environmental Conservation lew York

TABLES

								Ground	water Sam	ple Data					
Analytes	Health Advisory Water	Area		North	Field		Sound Aircraft Services	Āir	port Parking	Lot	Northwest Woods	Daniels Hole Road	East Hampton PD	Al	RFF
	Quality Standards ¹	MW ID	ЕН-В	EH-B1	EH-E	EH-E1	EH-SAS	EH-16	EH-161	EH-162	EH-C	MW-10*	EH- 1	EH-19A	EH-19A1
		Date	5/7/2018	8/9/2018	5/7/2018	8/10/2018	8/10/2018	5/7/2018	8/9/2018	8/10/2018	5/7/2018	5/8/2018	5/8/2018	5/8/2018	8/10/2018
Perfluoroalkane Sulfonic Acids															
Perfluorobutane sulfonic acid (PFBS)	NS		42	2.4 J	4.9	9.4	.90 U	.90 U	.90 U	4.2 J	.90 U	.90 U	8.3	360	12
Perfluorohexane sulfonic acid (PFHxS)	NS		130	34	52	24	1.8 J	2.1 J	1.3 J	68	.94 U	.94 U	730	240	1.5 J
Perfluoroheptane sulfonic acid (PFHpS)	NS		.88 U	2.8 J	U 88.	U 88.	.88 U	.88 U	.88 U	4.4	.88 U	.88 U	36	.88 U	.88 U
Perfluorooctane sulfonic acid (PFOS)	70		1.1 J	270	16	1.1 J	3.7	40	1.4 J	290	1.0 U	1.4 J	1.8 J	5.0	1.4 J
Perfluorodecane sulfonic acid (PFDS)	NS		1.3 U	1.3 U	1,3 U	1.3 U	1.3 U	1.3 U	1.3 U	1.3 U	1.3 U	1.3 U	1.3 U	1.3 U	1.3 U
Perfluoroalkane Carboxylic Acids															
Perfluorobutanoic acid (PFBA)	NS		37	6.5 J	5.6 J	2.7 U	2.7 U	5.4 J	2.7 U	4.2 J	2.7 U	2.7 U	37	710	3.9 J
Perfluoropentanoic acid (PFPeA)	NS		120	5.9	17	8.1	1.1 U	1.1 U	1.1 U	3.0 J	1.1 U	1.1 U	76	2600	1.1 U
Perfluorohexanoic acid (PFHxA)	NS		150	13	17	11	.92 U	2.0 J	.92 U	8.9	.92 U	.92 U	65	2800	1.9 J
Perfluoroheptanoic acid (PFHpA)	NS		8.9	2.7 J	2.2 J	1.2 U	1.2 U	2.1 J	1,2 U	3.3 J	1.3 J	1.2 U	40	1500	1.2 U
Perfluorooctanoic acid (PFOA)	70		.81 J	17	1.7	.48 U	2.6 U	1.7 J	1.2 J	9.3	,46 U	.46 U	160	140	1.2 J
Perfluorononanoic acid (PFNA)	NS		.94 U	1.0 J	1.7 U	.94 U	1.5 J	1.5 U	.94 U	.94 U	.99 U	.94 U	1.2 U	7.0 U	.94 U
Perfluorodecanoic acid (PFDA)	NS		.92 U	.52 U	1.6 U	.52 U	.60 U	1.0 U	.70 J	.52 U	1.1 U	.67 U	.82 U	1.8 U	.52 U
Perfluoroundecanoic acid (PFUnDA)	NS		1.6 U	.31 U	1.1 U	.31 U	.31 U	1.8 U	1.6 J	.31 U	1.1 U	1.0 U	1.4 U	2.6 U	.31 U
Perfluorododecanoic acid (PFDoDA)	NS	11111	.76 U	.46 U	.87 U	.46 U	.46 U	1.4 U	.46 U	.46 U	.78 U	.89 U	1.2 U	1.1 U	.46 U
Perfluorotridecanoic acid (PFTrDA)	NS		.83 U	.75 U	.82 J	.75 U	.75 U	.94 J	.75 U	.75 U	1.2 J	.75 U	.90 U	1.7 U	.75 U
Perfluorotetradecanoic acid (PFTeDA)	NS		1.2 U	1.2 U	1.2 U	1.2 U	1.2 U	1.2 U	1.2 U	1.2 U	1.2 U	1.2 U	1.2 U	1.2 U	1.2 U
Perfluoroalkyl Sulfonamides															
Perflurooctane sulfonamide (FOSA)	NS		.35 U	.35 U	.35 U	.35 U	.35 U	.35 U	.35 U	.35 U	.35 U	.35 U	.35 U	.35 U	.35 U
N-Methyl perfluorooctane sulfonamidoacetic acid	NS	1 1 13	4.2 UJ	4.2 UJ	4.2 UJ	4.2 U	4.2 U	4.2 UJ	4.2 UJ	4.2 U	4.2 UJ	4.2 UJ	4.2 UJ	4.2 UJ	4.2 UJ
N-Ethyl perfluorooctane sulfonamidoacetic acid	NS		.83 U	.83 U	.83 U	.83 U	.83 U	.83 U	.83 U	.83 U	8.3 U	.83 U	.83 U	,83 U	.83 U
(n:2) Fluorotelomer Sulfonic Acids															
6:2 Fluorotelomer sulfonic acid (6:2 FTS)	NS		1,2 U	1.2 U	1.2 U	1.2 U	1.6 J	1.2 U	1.2 U	1.2 U	1.2 U	1.2 U	7.0	7.0	1.6 J
8:2 Fluorotelomer sulfonic acid (8:2 FTS)	NS		.65 U	.65 U	.65 U	.65 U	.65 U	.65 U	.65 U	.65 U	.65 U	.65 U	.65 U	2.8 J	.65 U

NS - No standard exists

Detected concentrations are in bold font.

Detections exceeding the US EPA HAL of 70 ng/L for either PFOA, PFOS or a combination of both are highlighted in gray.

- J The analyte is an estimated quantity. The associated numerical value is the approximate concentration of the analyte in the sample.
- U The analyte was analyzed for, but was not detected above the level of the reported sample quantitation limit.
- UJ The analyte was analyzed for but was not detected. The reported quantitation limit is approximate and may be inaccurate or imprecise. Units are in ng/L (nanograms/liter)
- * MW-10 is a Suffolk County well installed during a previous investigation (not installed by AECOM)
- 1 United States Environmental Protection Agency (US EPA)-established Drinking Water Health Advisory Level (HAL)

Page 28 of 81^{Wainscott, New York}

							Ground	water Sam	ple Data				
Analytes	Health Advisory Water	Area		ARFF			lelicopter iway	100000	d of Main nway	Middle of Main Runway	East Field	Local Television Inc.	East End Hangars
	Quality Standards ¹	MW ID	EH-19A2	EH-19B	EH-19B1	EH-A	CATCH BASIN	EH	I-P1	EH-P2	EH-P3	EH-10	EH-18
		Date	8/10/2018	5/8/2018	8/10/2018	5/8/2018	5/9/2018	5/8/2018	8/10/2018	5/8/2018	5/8/2018	5/8/2018	5/9/2018
Perfluoroalkane Sulfonic Acids													
Perfluorobutane sulfonic acid (PFBS)	NS	7	8.5	29	8.5	.90 U	.90 U	1.0 J	.90 U	.90 U	.90 U	.90 U	.90 U
Perfluorohexane sulfonic acid (PFHxS)	NS		85	750	3.7 J	.94 U	.94 U	3.0 J	1.0 J	.94 U	1.0 J	.94 U	.94 U
Perfluoroheptane sulfonic acid (PFHpS)	NS		2.1 J	12	.88 U	.88 U	.88 U	0.88 UJ	.88 U	.88 U	.88 U	.88 U	.88 U
Perfluorooctane sulfonic acid (PFOS)	70		140	77	9.7	1.0 J	1.0 U	1.0 UJ	1.0 U	1.0 U	1.0 U	1.0 U	1.0 U
Perfluorodecane sulfonic acid (PFDS)	NS		1.3 U	1.3 U	1.3 U	1.3 U	1.3 U	1.3 UJ	1.3 U	1.3 U	1.3 U	1.3 U	1.3 U
Perfluoroalkane Carboxylic Acids													
Perfluorobutanoic acid (PFBA)	NS		82	61	8.8	2.7 U	2.7 U	3.7 J	2.7 U	2.7 U	2.7 U	2.7 U	2.7 U
Perfluoropentanoic acid (PFPeA)	NS		140	170	6.5	1.1 U	1.1 U	6.8 J	1.1 U	1.1 U	1.1 U	1,1 U	1.1 U
Perfluorohexanoic acid (PFHxA)	NS		150	200	7.7	.92 U	.92 U	9.9 J	.92 U	.92 U	.92 U	.92 U	.92 U
Perfluoroheptanoic acid (PFHpA)	NS		99	180	1.2 U	1.6 U	2.6 U	8.0 UJ	1.2 U	1.2 U	1.2 U	1.2 U	1.2 U
Perfluorooctanoic acid (PFOA)	70		34	89	2.1	.46 U	.46 U	7.4 J	.46 U	.46 U	.46 U	.46 U	.46 U
Perfluorononanoic acid (PFNA)	NS		17	14	.94 U	1.5 U	2.1 U	8.9 UJ	.94 U	1.0 U	1.1 J	.94 U	.94 U
Perfluorodecanoic acid (PFDA)	NS		4.1 J	2.3 U	.52 U	2,3 U	1.5 U	9.5 UJ	.52 U	1.0 U	.93 U	1.0 U	.71 U
Perfluoroundecanoic acid (PFUnDA)	NS		2.2 J	2.2 U	1.1 J	1,5 U	1.6 U	12 J	.43 J	1.3 U	1.1 U	1,4 U	1.2 U
Perfluorododecanoic acid (PFDoDA)	NS		.46 U	.63 U	.46 U	.67 U	1.7 U	21 J	.46 U	1.1 U	.87 U	.96 U	.86 U
Perfluorotridecanoic acid (PFTrDA)	NS	1	.75 U	1.2 U	.75 U	1.1 U	1.5 U	20 J	.75 U	1.2 U	1.3 J	1.1 U	1.3 U
Perfluorotetradecanoic acid (PFTeDA)	NS		1.2 U	1.2 U	1.2 U	1.2 U	1.2 U	19 J	1.3 J	1.2 U	1.2 U	1.2 U	1.2 U
Perfluoroalkyl Sulfonamides			-5			-355							
Perflurooctane sulfonamide (FOSA)	NS		.35 U	.35 U	.35 U	.35 U	,35 U	.35 UJ	.35 U	,35 U	.35 U	.35 U	.35 U
N-Methyl perfluorooctane sulfonamidoacetic acid	NS		4.2 UJ	4.2 UJ	4.2 UJ	4.2 UJ	4.2 UJ	4.2 UJ	4.2 U	4.2 UJ	4.2 UJ	4.2 UJ	4.2 UJ
N-Ethyl perfluorooctane sulfonamidoacetic acid	NS		.83 U	.83 U	.83 U	.83 U	.83 U	.83 UJ	.83 U	.83 U	.83 U	.83 U	.83 U
n:2) Fluorotelomer Sulfonic Acids													
3:2 Fluorotelomer sulfonic acid (6:2 FTS)	NS		3.9 J	120	1.2 U	1.2 U	1.2 U	1.4 J	1.2 U	1.2 U	1.2 U	1.2 U	1.2 U
3:2 Fluorotelomer sulfonic acid (8:2 FTS)	NS		50	14	5.0	.65 U	.65 U	.65 UJ	.65 U	.65 U	.65 U	.65 U	.65 U

Notes:

NS - No standard exists

Detected concentrations are in bold font.

Detections exceeding the US EPA HAL of 70 ng/L for either PFOA, PFOS or a combination of both are highlighted in gray.

- J The analyte is an estimated quantity. The associated numerical value is the approximate concentration of the analyte in the sample.
- U The analyte was analyzed for, but was not detected above the level of the reported sample quantitation limit.
- UJ The analyte was analyzed for but was not detected. The reported quantitation limit is approximate and may be inaccurate or imprecise. Units are in ng/L (nanograms/liter)
- *- MW-10 is a Suffolk County well installed during a previous investigation (not installed by AECOM)
- 1 United States Environmental Protection Agency (US EPA)-established Drinking Water Health Advisory Level (HAL)

Analytes	Health Advisory Water	Area						QA	/QC Sam	ples					
Analyse	Quality Standards ¹	MW ID	D	UP		EQUIPME	NT BLANK			FIELD BLAN	к		MS	/MSD	
		Date	5/8/2018	8/10/2018	5/7/2018	5/8/2018	5/9/2018	8/10/2018	5/7/2018	5/8/2018	8/10/2018	5/8/2018	5/8/2018	8/10/2018	8/10/2018
Perfluoroalkane Sulfonic Acids															
Perfluorobutane sulfonic acid (PFBS)	NS		.90 U	9.1	.90 U	.90 U	.90 U	.90 U	.90 U	.90 U	.90 U	.90 U	.90 U	.90 U	.90 U
Perfluorohexane sulfonic acid (PFHxS)	NS		.94 U	57	.94 U	.94 U	.94 U	.94 U	.94 U	.94 U	.94 U	.94 U	.94 U	.94 U	.94 U
Perfluoroheptane sulfonic acid (PFHpS)	NS	11	.88 U	1.6 J	.88 U	.88 U	.88 U	.88 U	.88 U	.88 U	.88 U	.88 U	.88 U	.88 U	.88 U
Perfluorooctane sulfonic acid (PFOS)	70		1.3 J	100	1.0 U	1.0 U	1.0 U	1.0 U	1.0 U	1.0 U	1.0 U	1.0 U	1.0 U	1.0 U	1.0 U
Perfluorodecane sulfonic acid (PFDS)	NS		1.3 U	1.3 U	1.3 U	1.3 U	1.3 U	1.3 U	1.3 U	1.3 U	1.3 U	1.3 U	1.3 U	1.3 U	1.3 U
Perfluoroalkane Carboxylic Acids															
Perfluorobutanoic acid (PFBA)	NS		2.7 U	73	2.7 U	2.7 U	2.7 U	2.7 U	2.7 U	2.7 U	2.7 U	2.7 U	2.7 U	2.7 U	2.7 U
Perfluoropentanoic acid (PFPeA)	NS		1.1 U	160	1.1 U	1.1 U	1.1 U	1.1 U	1.1 U	1.1 U	1.1 U	1.1 U	1.1 U	1.1 U	1.1 U
Perfluorohexanolc acid (PFHxA)	NS		.92 U	130	.92 U	.92 U	.92 U	.92 U	.92 U	.92 U	.92 U	.92 U	.92 U	.92 U	.92 U
Perfluoroheptanoic acid (PFHpA)	NS		1.2 U	100	1.2 U	1.2 U	1.2 U	1.2 U	1.2 U	1,2 U	1.2 U	1.2 U	1.4 J	1.2 U	1.2 U
Perfluorooctanoic acid (PFOA)	70		.46 U	28	.46 U	.46 U	.46 U	.46 U	.46 U	.46 U	.46 U	.46 U	.46 U	.46 U	.55 J
Perfluorononanoic acid (PFNA)	NS	71	.94 U	13	.94 U	.94 U	.94 U	.94 U	1.0 J	.94 U	.94 U	.94 U	1.1 J	.94 U	.94 U
Perfluorodecanoic acid (PFDA)	NS	Tarana I	.82 U	3.4 U	.52 U	.73 U	.68 U	.52 U	.71 U	.52 U	.52 U	.87 J	.84 J	.52 U	.60 J
Perfluoroundecanoic acid (PFUnDA)	NS		1.0 U	1.3 J	.85 U	.90 U	.73 U	.31 U	.94 U	.87 U	.31 U	1.1 J	1.0 J	.31 U	.31 U
Perfluorododecanoic acid (PFDoDA)	NS		.58 U	.46 U	.55 U	.80 U	.73 U	.46 U	.75 U	.46 U	.46 U	.81 J	.95 J	.46 U	.46 U
Perfluorotridecanoic acid (PFTrDA)	NS		.78 U	,75 U	.75 U	.75 U	,75 U	.75 U	.75 U	.75 U	.75 U	.75 U	.79 J	.75 U	.75 U
Perfluorotetradecanoic acid (PFTeDA)	NS		1,2 U	1.2 U	1.2 U	1.2 U	1.2 U	1.2 U	1.2 U	1.2 U	1.2 U	1.2 U	1.2 U	1.2 U	1.2 U
Perfluoroalkyl Sulfonamides															
Perflurooctane sulfonamide (FOSA)	NS	-	.35 U	.35 U	.35 U	.35 U	.35 U	.35 U	,35 U	.35 U	.35 U	.35 U	.35 U	.35 U	.35 U
N-Methyl perfluorooctane sulfonamidoacetic acid	NS		4.2 UJ	4.2 U	4.2 UJ	4.2 UJ	4.2 UJ	4.2 UJ	4,2 UJ	4.2 UJ	4.2 UJ	4.2 U	4.2 U	4.2 U	4.2 U
N-Ethyl perfluorooctane sulfonamidoacetic acid	NS		.83 U	.83 U	.83 U	.83 U	.83 U	.83 U	.83U	.83 U	.83 U	.83 U	.83 U	.83 U	.83 U
(n:2) Fluorotelomer Sulfonic Acids															
6:2 Fluorotelomer sulfonic acid (6:2 FTS)	NS		1.2 U	5.1	1.2 U	1.2 U	1.2 U	1.2 U	1.2 U	1.2 U	1.2 U	1.2 U	1.2 U	1.2 U	1.2 U
8:2 Fluorotelomer sulfonic acid (8:2 FTS)	NS		.65 U	46	.65 U	.65 U	.65 U	.65 U	.65 U	,65 U	.65 U	.65 U	.65 U	.65 U	.65 U

NS - No standard exists

Detected concentrations are in bold font.

Detections exceeding the US EPA HAL of 70 ng/L for either PFOA, PFOS or a combination of both are highlighted in gray.

- J The analyte is an estimated quantity. The associated numerical value is the approximate concentration of the analyte in the sample.
- U The analyte was analyzed for, but was not detected above the level of the reported sample quantitation limit.
- UJ The analyte was analyzed for but was not detected. The reported quantitation limit is approximate and may be inaccurate or imprecise. Units are in ng/L (nanograms/liter)
- * MW-10 is a Suffolk County well installed during a previous investigation (not installed by AECOM)
- 1 United States Environmental Protection Agency (US EPA)-established Drinking Water Health Advisory Level (HAL)

					Tap Water	Sample D	ata					
Analytes	Health Advisory Water Quality	Area	Hampton	Hangars	5	Sound Airc	craft Servic	es	East Hampton Hangars	Q.F	A/QC SAMPL	ES
	Standards ¹	Sample ID	HH-20/21	HH-18	SA	S-1	SAS-2	SAS-3	EH-1	DUP	FIELD BLANK	MS/MSD
		Date	4/25/2018	4/25/2018	4/25/2018	8/7/2018	4/25/2018	4/25/2018	4/25/2018	4/25/2018	4/25/2018	4/25/2018
Perfluoralkane Sulfonic Acids												
Perfluorobutane sulfonic acid (PFBS)	NS		.90 U	.90 U	29	8.7	.90 U	.90 U	.90 U	.90 U	.90 U	.90 U
Perfluorohexane sulfonic acid (PFHxS)	NS		5.8	6.6	160	78	1.6 J	3.8 J	1.0 J	1.3 J	.94 U	.94 U
Perfluoroheptane sulfonic acid (PFHpS)	NS		.88 U	.88 U	.88 U	.88 U	.88 U	.88 U	.88 U	.88 U	.88 U	.88 U
Perfluorooctane sulfonic acid (PFOS)	70		1.2 J	8.9	1.0 U	1.0 U	1.0 U	3.5	1.0 U	1.0 U	1.0 U	1.0 U
Perfluorodecane sulfonic acid (PFDS)	NS		1.3 U	1.3 U	1.3 U	1.3 U	1.3 U	1.3 U	1.3 U	1.3 U	1.3 U	1.3 U
Perfluroralkane Carboxylic Acids												
Perfluorobutanoic acid (PFBA)	NS		2.7 U	2.7 U	3.4 J	2.8 J	4.1 J	2.7 U	2.7 U	3.3 J	2.7 U	2.7 U
Perfluoropentanoic acid (PFPeA)	NS		1.1 U	1.1 U	8.9	3.1 J	4.2 J	1.1 U	1.1 U	3.8 J	1.1 U	1.1 U
Perfluorohexanoic acid (PFHxA)	NS		1.2 J	.92 U	22	12	4.1 J	.92 U	.92 U	3.9 J	.92 U	.92 U
Perfluoroheptanoic acid (PFHpA)	NS		1.6 J	2.0 J	7.3	2.5 J	1.7 J	1.7 J	1.2 U	1.7 J	1.2 U	1.2 U
Perfluorooctanoic acid (PFOA)	70		1.4 J	2.1	22	11	.73 J	1.7	.46 U	.71 J	.46 U	.46 U
Perfluorononanoic acid (PFNA)	NS		.94 U	1.2 J	1.0 J	.94 U	.94 U	1.0 J	.94 U	.99 J	.94 U	.94 U
Perfluorodecanoic acid (PFDA)	NS		1.0 U	.99 U	.86 U	.52 U	.87 U	.82 U	.81 U	.58 U	.84 U	.92 J
Perfluoroundecanoic acid (PFUnDA)	NS		.90 U	1.0 U	1.1 U	.31 U	.79 U	1.1 U	1.2 U	.88 U	.96 U	1.1 J
Perfluorododecanoic acid (PFDoDA)	NS		.58 U	.52 U	.83 U	.46 U	.70 U	.46 U	.68 U	.46 U	.76 U	.74 J
Perfluorotridecanoic acid (PFTrDA)	NS		.75 U	.75 U	.75 U	.75 U	.92 U	.75 U	.75 U	.75 U	.75 U	.92 J
Perfluorotetradecanoic acid (PFTeDA)	NS		1.2 U	1.2 U	1.4 J	1.2 U	1.6 J	1.2 U	1.2 U	1.2 U	1.2 U	1.2 U
Perfluoroalkyl Sulfonamides												
Perfluorooctane sulfonamide (FOSA)	NS		.37 J	.35 U	.35 U	.35 U	.35 U	.35 U	.35 U	.35 U	.35 U	.35 U
N-Methyl perfluorooctane sulfonamidoacetic acid	NS		4.2 U	4.2 U	4.2 U	4.2 UJ	4.2 U	4.2 U	4.2 U	4.2 U	4.2 U	4.2 U
N-Ethyl perfluorooctane sulfonamidoacetic acid	NS		0.83 UJ	0.83 UJ	0.83 UJ	.83 U	0.83 UJ	0.83 UJ	0.83 UJ	0.83 UJ	0.83 UJ	.83 U
(n:2) Fluorotelomer Sulfonic Acids												
6:2 Fluorotelomer sulfonic acid (6:2 FTS)	NS		1.2 U	1.2 U	1.2 U	1.2 U	1.2 U	1,2 U	1.2 U	1.2 U	1.2 U	1.2 U
8:2 Fluorotelomer sulfonic acid (8:2 FTS)	NS		.65 U	.65 U	.65 U	.65 U	.65 U	.65 U	.65 U	.65 U	.65 U	.65 U

NS - No standard exists

Detected concentrations are in bold font.

- J The analyte is an estimated quantity. The associated numerical value is the approximate concentration of the analyte in the sample.
- U The analyte was analyzed for, but was not detected above the level of the reported sample quantitation limit.
- UJ The analyte was analyzed for but was not detected. The reported quantitation limit is approximate and may be inaccurate or imprecise.

Units are in ng/L (nanograms/liter)

1 - United States Environmental Protection Agency-established Drinking Water Health Advisory Level

										So	il Samp	le Data	T									
	Area				١	lorth Fie	ld					Aircraft vices		A	irport P	arking l	ot			hwest lods	Later Control	ast ton PD
Analytes	Boring ID		ЕН-В		E	H-B1	EI	1-E	EH	-E1	EH-	SAS	EH	1-16	EH-	-161	El	1-162	E	H-C	E	H-1
	Date		/30/201	18	8/8	/2018	4/30	/2018	8/8/	2018	8/8/	2018	4/30	/2018	8/8/	2018	8/9	/2018	5/1/	2018	5/1/	2018
	Boring Interval (fbg)	0-1'	19-20'	26-27'	0-1'	26-27'	0-1'	23-24'	0-1'	26-27	0-1'	24-25'	0-1'	23-24'	0-1'	28-29'	0-1'	24-25'	0-1'	29-30'	0-1'	32-33'
Perfluoroalkane Sulfonic Acids																						
Perfluorobutance sulfonic acid (PFBS)		.17 U	.18 U	.18 U	.18 U	.17 U	.17 U	.17 U	.17 U	.20 U	.17 U	.17 U	.17 U	-17 U	.18 U	.17 U	.17 U	.17 U	.18 U	.18 U	.17 U	.17 U
Perluorohexane sulfonic acid (PFHxS)		.53 J	.22 J	.29 J	.27 U	.21 U	.25 J	.20 J	.27 U	.28 U	,18 U	.17 U	.17 U	.17 U	.20 U	.17 U	.17 U	.17 U	.18 U	.19 J	.17 U	.20 J
Perfluoroheptane sulfonic acid (PFHpS)		.14 U	.15 U	.15 U	.15 U	.14 U	.14 U	.14 U	.14 U	.16 U	.14 U	.14 U	.14 U	.14 U	.15 U	.14 U	.14 U	.14 U	.15 U	.15 U	.14 U	.14 U
Perfluorooctane sulfonic acid (PFOS)		4.0	.18 U	.18 U	1.9	.75 J	3.6	.17 U	.17 U	.20 U	.17 U	.17 U	.72 J	.29 J	.33 J	.17 U	.20 J	.17 U	.18 U	.18 U	10	.19 J
Perfluorodecane sulfonic acid (PFDS)		.17 U	.18 U	.18 U	.18 U	.17 U	.17 U	.17 U	.17 U	.20 U	.17 U	.17 U	.17 U	.17 U	.18 U	.17 U	.17 U	.17 U	.18 U	.18 U	.17 U	.17 U
Perfluoroalkane Carboxylic Acids																						
Perfluorobutanoic acid (PFBA)		.18 U	.19 U	.19 U	.19 U	.18 U	.18 U	.18 U	.18 U	.21 U	.18 U	.18 U	.18 U	.18 U	.19 U	.18 U	.18 U	.18 U	.19 U	.19 U	.18 U	.18 U
Perfluoropentanoic acid (PFPeA)		.19 U	.20 U	.20 U	.20 U	.19 U	.19 U	.19 U	.20 J	.22 U	.19 U	.19 U	.19 U	.19 U	.21 U	.19 U	.19 U	.19 U	.48 J	.20 U	.19 U	.19 U
Perfluorohexanoic acid (PFHxA)		.21 U	.22 U	.22 U	.22 U	.21 U	.21 U	.21 U	.34 J	.24 U	.21 U	.21 U	.21 U	.21 U	.23 U	.21 U	.21 U	.21 U	.51 J	.22 U	.21 U	.21 U
Perfluoroheptanoic acid (PFHpA)		.28 J	.26 J	.32 J	.23 U	.22 U	.27 J	.22 J	.22 U	.26 U	.22 U	.22 U	.23 J	.22 U	,24 U	.22 U	.22 U	.22 U	.51 J	.24 J	.24 J	.22 U
Perfluorooctanoic acid (PFOA)		.18 U	.19 U	.19 U	.35 J	.18 U	.18 U	.18 U	.33 J	.21 U	.18 U	.18 U	.18 U	.18 U	.26 J	.18 U	.18 U	.18 U	.23 J	.19 U	.18 U	.18 U
Perfluorononanoic acid (PFNA)		.32 U	.25 U	.27 U	.32 J	.18 U	.48 U	.24 U	.18 U	.21 U	.18 U	.18 U	.24 U	.19 U	.19 U	.18 U	.18 U	.18 U	.32 U	.26 U	.55 U	.25 U
Perfluorodecanoic acid (PFDA)		.41 U	.25 U	.21 U	.21 U	.20 U	.29 U	.21 U	.20 U	.23 U	.20 U	.20 U	.20 U	.20 U	.22 U	,20 U	.20 U	.20 U	,25 U	.21 U	.27 U	.21 U
Perfluoroundecanoic acid (PFUnDA)		.26 J	.26 U	.26 U	.26 U	.25 U	.25 U	.25 U	.25 U	.29 U	.25 U	.25 U	.25 U	.25 U	.27 U	.25 U	.25 U	.25 U	.26 U	.26 U	.25 U	.25 U
Perfluorododecanoic acid (PFDoDA)		.26 U	.27 U	.27 U	.27 U	.26 U	.26 U	.26 U	.26 U	.30 U	.26 U	.26 U	.26 U	.26 U	.28 U	.26 U	.26 U	.26 U	.27 U	.27 U	,26 U	.26 U
Perfluorotridecanoic acid (PFTrDA)		.24 J	.21 J	,16 U	.16 U	.15 U	.19 J	.15 U	.15 U	.18 U	.15 U	.15 U	.15 U	.15 J	.16 U	.15 U	.15 U	.15 U	.18 J	.16 U	.15 U	.15 U
Perfluorotetradecanoic acid (PFTeDA)		.38 U	.39 U	.39 U	.39 U	:38 U	.38 U	.38 U	.38 U	.44 U	.38 U	.38 U	.38 U	.38 U	.41 U	.38 U	.38 U	.38 U	.40 U	.39 U	.38 U	.38 U
Perfluoroalkyl Sulfonamides																						
Perflurooctane sulfonamide (FOSA)		.13 U	.14 U	.14 U	.14 U	.13 U	.13 U	.13 U	.13 U	.15 U	.13 U	.13 U	.13 U	.13 U	.14 U	.13 U	.13 U	.13 U	.14 U	.14 U	.13 U	.13 U
N-Methyl perfluorooctane sulfonamidoacetic		.085 U	.086 U	.088 U	.24 J	.31 J	.085 U	.085 U	.085 U.	.45 J	.085 UJ	.085 UJ		.085 U		.085 UJ		.085 UJ	-	,087 U	_	-
N-Ethyl perfluorooctane sulfonamidoacetic a	acid	.11 U	.12 U	.12 U	.12 U	.11 U	.11 U	.11 U	.11 U	1.3	.11 U	.11 U	.11 U	.11 U	.12 U	.11 U	.11 U	.11 U	.12 U	.12 U	.11 U	.11 U
(n:2) Fluorotelomer Sulfonic Acids			5.5				3.5															
6:2 Fluorotelomer sulfonic acid (6:2 FTS)		.17 U	.18 U	.18 U	.18 U	.17 U	.17 U	.17 U	.17 U	.20 U	.17 U	.17 U	.17 U	.17 U	.18 U	.17 U	.17 U	.17 U	.18 U	.18 U	.17 U	.17 U
8:2 Fluorotelomer sulfonic acid (8:2 FTS)		.22 U	.23 U	.23 U	,23 U	.22 U	.22 U	,22 U	.22 U	.26 U	.22 U	.22 U	.22 U	.22 U	.24 U	.22 U	.22 U	.22 U	,23 U	.23 U	.22 U	.22 U

Detected concentrations are in bold font.

J - The analyte is an estimated quantity. The associated numerical value is the approximate concentration of the analyte in the sample,

The depth interval of the soil sample indicates feet below grade (fbg).

U - The analyte was analyzed for, but was not detected above the level of the reported sample quantitation limit.

UJ - The analyte was analyzed for but was not detected. The reported quantitation limit is approximate and may be inaccurate or imprecise.

Units for soil results are ng/g (nanograms/gram)

Units for field and equipment blanks are ng/L (nanograms/liter)

												Soil Sa	mple Da	ata								
	Area		ocal sion Inc.			Aircra	ft/ Helic	opter '	Taxiway			1000	End gars					ARFF				
Analytes	Boring ID	EH	1-10	E	H- A	EH	I- A1	El	H-A2	EH	-A3	EH	I-18	EH	-19A	EH-	19A1	EH-	19A2	EH	-19B	EH-19B1
	Date	5/1/	2018	5/2	2018	5/2	2018	5/2	/2018	5/2/	2018	5/3/	2018	5/4/	2018	8/9/	2018	8/9/	2018	5/3	2018	8/9/2018
	Boring Interval (fbg)	0-1'	33-34	0-1'	22-23	0-1'	23-24'	0-1'	23-24'	0-1'	22-23'	0-1'	41-42	0-1'	31-32	0-1'	34-35'	0-1'	34-35	0-1	36-37	0-1'
Perfluoroalkane Sulfonic Acids																						
Perfluorobutance sulfonic acid (PFBS)		.18 U	.17 U	.17 U	.17 U	.17 U	.17 UJ	.17 U	.17 U	.17 U	.17 U	.17 U	.17 U	.17 U	.18 U	.18 U	.18 U	.17 U	.17 U	.18 U	.17 U	.18 U
Perluorohexane sulfonic acid (PFHxS)		.18 U	.17 U	.17 U	.17 U	.17 U	.17 U	.17 U	.17 U	.17 U	.17 U	.17 U	.19 J	.17 U	.18 U	.59 U	.18 U	.17 U	.17 U	.28 J	.17 J	3.8
Perfluoroheptane sulfonic acid (PFHpS)		.15 U	.14 U	.14 U	.14 U	.14 U	.14 U	.14 U	.14 U	.14 U	.14 U	.14 U	.14 U	.14 U	.15 U	.15 U	.15 U	,14 U	.14 U	.15 U	.14 U	1.9
Perfluorooctane sulfonic acid (PFOS)		.64 J	.17 U	.17 U	.17 U	.34 J	.17 U	.17 U	.17 U	.17 U	.17 U	.54 J	.17 U	3.9	.18 U	.18 U	.18 U	.17 U	.17 U	.22 J	.17 U	12
Perfluorodecane sulfonic acid (PFDS)		.18 U	.17 U	.17 U	.17 U	.17 U	.17 U	.17 U	.17 U	.17 U	.17 U	.17 U	.17 U	.17 U	.18 U	.18 U	.18 U	.17 U	.17 U	.18 U	.17 U	,18 U
Perfluoroalkane Carboxylic Acids																						
Perfluorobutanoic acid (PFBA)		.19 U	.18 U	.18 U	.18 U	.18 U	.18 U	.18 U	.18 U	.18 U	.18 U	.18 U	.18 U	.18 U	.19 U	.19 U	.19 U	.18 U	.18 U	.18 U	.18 U	.19 U
Perfluoropentanoic acid (PFPeA)		.20 U	.19 U	.19 U	.19 U	.19 U	.19 U	.19 U	.19 U	.19 U	.19 U	.19 U	.19 U	,19 U	.20 U	.20 U	.20 U	.19 U	.19 U	.19 U	.19 U	.48 J
Perfluorohexanoic acid (PFHxA)		.22 U	.21 U	.21 U	.21 U	.21 U	.21 U	.21 U	.21 U	.21 U	.21 U	.21 U	.21 U	.21 U	.22 U	.23 J	.22 U	.21 U	.21 U	,21 U	.21 U	.75 J
Perfluoroheptanoic acid (PFHpA)		.23 U	.22 U	.22 U	.22 U	.25 J	.22 U	.22 U	.22 U	.22 U	.22 U	.26 U	.22 U	.22 U	.29 U	.23 U	.23 U	.22 U	.22 U	.30 U	.22 U	.24 U
Perfluorooctanoic acid (PFOA)		.19 U	.18 U	.18 U	.18 U	.18 U	.18 U	.18 U	.18 U	.18 U	.18 U	.18 U	,18 U	.18 U	.19 U	.19 U	.19 U	.20 J	.18 U	.42 J	.18 U	3.8
Perfluorononanoic acid (PFNA)		.24 U	.18 U	.29 U	.18 U	.24 U	.25 U	.18 U	.23 U	.21 U	.23 U	.29 U	.25 U	.49 U	.22 U	.19 U	.19 U	.18 U	.18 U	.25 U	_	.49 J
Perfluorodecanoic acid (PFDA)		.21 U	.21 U	.23 U	.20 U	.20 U	.20 U	.20 U	.21 U	.25 U	.25 U	.21 U	.22 U	,21 U	.21 U	.21 U	.21 U	.20 U	,20 U	.22 U		.21 U
Perfluoroundecanoic acid (PFUnDA)		.26 U	.25 U	.25 U	.25 U	.25 U	.25 U	.25 U	.25 U	.25 U	.25 U	,25 U	.25 U	.25 U	.26 U	.26 U	.26 U	.25 U	.25 U	.26 U		.27 U
Perfluorododecanoic acid (PFDoDA)		.27 U	.26 U	.26 U	.26 U	.26 U	.26 U	.26 U	.26 U	.26 U	.26 U	.26 U	.26 U	.26 U	.27 U	.27 U	.27 U	,26 U	.26 U	.27 U		,28 U
Perfluorotridecanoic acid (PFTrDA)		.16 U	.15 U	.19 J	.20 J	.16 J	.17 J	.15 U	.15 U	.15 U	.17 J	.16 J	.15 U	.15 U	.16 U	.16 U	.16 U	.15 U	.15 U	.16 J	.20 J	.16 U
Perfluorotetradecanoic acid (PFTeDA)		.39 U	.38 U	.38 U	.38 U	.38 U	.38 U	.38 U	.38 U	.38 U	.38 U	.38 U	.38 U	.38 U	.39 U	.39 U	.39 U	.38 U	.38 U	.39 U	.38 U	.40 U
Perfluoroalkyl Sulfonamides		000		1.	-																	
Perfluroctane sulfonamide (FOSA)		.14 U	,13 U	.13 U	.13 U	.13 U	,13 U	.13 U	.13 U	.13 U	.13 U	.13 U	.13 U	,13 U	.14 U	.14 U	.14 U	.13 U	.13 U	.14 U	.13 U	.14 U
N-Methyl perfluorooctane sulfonamidoacetic	c acid	.086 U	.085 U	.085 U	.085 U	.085 L	.085 U	.085 L	.085 U	.085 U	.085 U	.085 U	.085 U	.085 U	.087 U	.086 UJ	.086 UJ	.085 UJ	.085 UJ	.087 L	.085 U	0.09 UJ
N-Ethyl perfluorooctane sulfonamidoacetic	acid	.12 U	.11 U	.11 U	.11 U	.11 U	.11 U	.11 U	.11 U	.11 U	.11 U	.11 U	.11 U	.11 U	.12 U	.12 U	.12 U	.11 U	.11 U	.12 U	.11 U	.12 U
(n:2) Fluorotelomer Sulfonic Acids																						
6:2 Fluorotelomer sulfonic acid (6:2 FTS)		.18 U	,17 U	.17 U	.17 U	,17 U	.17 U	.17 U	.17 U	.17 U	.17 U	,17 U	.17 U	.17 U	.18 U	.18 U	.18 U	.17 U	.17 U	.17 U	.17 U	.18 U
8:2 Fluorotelomer sulfonic acid (8:2 FTS)		.23 U	.22 U	.22 U	.22 U	.22 U	.22 U	.22 U	.22 U	.22 U	.22 U	,22 U	.22 U	.22 U	.23 U	.23 U	.23 U	.22 U	.22 U	.22 U	.22 U	.24 U

Motes

Detected concentrations are in bold font,

J - The analyte is an estimated quantity. The associated numerical value is the approximate concentration of the analyte in the sample.

The depth interval of the soil sample indicates feet below grade (fbg).

U - The analyte was analyzed for, but was not detected above the level of the reported sample quantitation limit.

UJ - The analyte was analyzed for but was not detected. The reported quantitation limit is approximate and may be inaccurate or imprecise.

Units for soil results are ng/g (nanograms/gram)

Units for field and equipment blanks are ng/L (nanograms/liter)

	Area Boring ID	QA/QC Samples														
Analytes		DUP-1	DUP-2	DUP	EQ- BLANK 1	EQ- BLANK 2	EQ- BLANK 3	EQ- BLANK 4	EQ- BLANK 5	EQ- BLANK	FIELD BLANK 1	FIELD BLANK 2	FIELD BLANK	MS/MSD 1	MS/MSD 2	MS/MSD
	Date	5/1/2018	5/1/2018	8/8/2018	4/30/2018	5/1/2018	5/2/2018	5/3/2018	5/4/2018	8/8/2018	5/1/2018	5/3/2018	8/8/2018	5/2/2018	5/2/2018	8/8/2018
	Boring Interval (fbg)	(92)	2.4	64	12.00	11.9111	Lati	Len	251	1 (-)	1.500	-9	80	200	10.00	ne i
Perfluoroalkane Sulfonic Acids																
Perfluorobutance sulfonic acid (PFBS)		.17 U	.17 U	.19 U	.90 U	.90 U	.90 U	.90 U	.90 U	.90 U	.90 U	.90 U	.90 U	.17 U	.17 U	.17 U
Perluorohexane sulfonic acid (PFHxS)		.17 U	.37 J	.30 U	.94 U	.94 U	.94 U	.94 U	.96 J	.94 U	.94 U	.94 U	.94 U	.17 U	.17 U	.24 J
Perfluoroheptane sulfonic acid (PFHpS)		.14 U	.14 U	.15 U	.88 U	.88 U	.88 U	.88 U	.88 U	.88 U	.88 U	.88 U	.88 U	.14 U	.14 U	,14 U
Perfluorooctane sulfonic acid (PFOS)		15	.35 J	.22 J	1.0 U	1,0 U	1.0 U	1.0 U	1.0 U	1.0 U	1.0 U	1,0 U	1.0 U	.17 U	.17 U	.17 U
Perfluorodecane sulfonic acid (PFDS)		.17 U	.17 U	.19 U	1.3 U	1,3 U	1,3 U	1.3 U	1.3 U	1.3 U	1,3 U	1,3 U	1,3 U	,17 U	.17 U	,17 U
Perfluoroalkane Carboxylic Acids		4														
Perfluorobutanoic acid (PFBA)		.18 U	.18 U	.20 U	2.7 U	2.7 U	2.7 U	2.7 U	2.7 U	2.7 U	2.7 U	2.7 U	2.7 U	.18 U	.18 U	.18 U
Perfluoropentanoic acid (PFPeA)		.19 U	.19 U	.21 U	1.1 U	1.1 U	1.1 U	1.1 U	1.1 U	1.1 U	1.1 U	1.1 U	1.1 U	.19 U	.19 U	.19 U
Perfluorohexanoic acid (PFHxA)		.21 U	.21 U	.23 U	.92 U	.92 U	.92 U	.92 U	.92 U	.92 U	.92 U	.92 U	.92 U	.21 U	.21 U	.21 U
Perfluoroheptanoic acid (PFHpA)		.25 J	.25 J	.24 U	1.2 U	1.2 U	1.2 U	1.2 U	1.2 U	1.2 U	1,2 U	1.2 U	1.2 U	.22 U	.22 J	.22 U
Perfluorooctanoic acid (PFOA)		.18 U	.18 U	.38 J	.46 U	.46 U	.46 U	.46 U	.46 U	.18 U	.18 U	.18 U				
Perfluorononanoic acid (PFNA)		.47 U	.24 U	.20 U	.94 U	.94 U	.94 U	.94 U	.94 U	.94 U	.94 U	.94 U	.94 U	.22 J	.20 J	.18 U
Perfluorodecanoic acid (PFDA)		.24 U	.21 U	.22 U	.74 U	.55 U	.54 U	.68 U	.55 U	.52 U	.69 U	.52 U	.52 U	.22 J	.21 J	.20 U
Perfluoroundecanoic acid (PFUnDA)		.25 U	.25 U	.27 U	.31 U	.31 U	.31 U	.31 U	,31 U	.31 U	.31 U	.31 U	,31 U	.27 U	.27 U	.25 U
Perfluorododecanoic acid (PFDoDA)		.26 U	.26 U	.28 U	.46 U	.46 U	.46 U	.46 U	.46 U	.46 U	.46 U	.46 U	,46 U	.28 U	.28 U	.26 U
Perfluorotridecanoic acid (PFTrDA)		.15 U	.15 U	.16 U	.75 U	.75 U	.75 U	.75 U	.75 U	.75 U	.75 U	.75 U	.75 U	.16 U	.16 U	.15 U
Perfluorotetradecanoic acid (PFTeDA)		.38 U	.38 U	.41 U	1.2 U	1.2 U	1.2 U	1,2 U	1.2 U	1.2 U	1.2 U	1.2 U	1.2 U	.41 U	.41 U	.38 U
Perfluoroalkyl Sulfonamides																
Perflurooctane sulfonamide (FOSA)		.13 U	.13 U	.14 U	.35 U	.35 U	.35 U	.35 U	.35 U	.35 U	.35 U	.35 U	.35 U	.13 U	.13 U	.13 U
N-Methyl perfluorooctane sulfonamidoacetic acid		.085 U	.085 U	.33 J	4.2 U	4.2 U	4.2 U	4,2 U	4.2 U	4.2 UJ	4.2 U	4.2 U	4.2 UJ	.085 U	.085 U	.085 U
N-Ethyl perfluorooctane sulfonamidoacetic acid		.11 U	.11 U	.12 U	.83 U	.83 U	.83 U	.83 U	.83 U	.83 U	.83 U	.83 U	.83 U	.11 U	.11 U	.11 U
n:2) Fluorotelomer Sulfonic Acids																
6:2 Fluorotelomer sulfonic acid (6:2 FTS)			.17 U	.19 U	1.2 U	1.2 U	1.2 U	1.2 U	1.2 U	1.2 U	1.2 U	1.2 U	1.2 U	.17 U	.17 U	.17 U
3:2 Fluorotelomer sulfonic acid (8:2 FTS)		.22 U	.22 U	.24 U	.65 U	.65 U	.65 U	.65 U	.65 U	.65 U	.65 U	.65 U	.65 U	.22 U	.22 U	.22 U

Detected concentrations are in bold font.

J - The analyte is an estimated quantity. The associated numerical value is the approximate concentration of the analyte in the sample,

The depth interval of the soil sample indicates feet below grade (fbg).

U - The analyte was analyzed for, but was not detected above the level of the reported sample quantitation limit.

UJ - The analyte was analyzed for but was not detected. The reported quantitation limit is approximate and may be inaccurate or imprecise.

Units for soil results are ng/g (nanograms/gram)

Units for field and equipment blanks are ng/L (nanograms/liter)

Appendix C

ENGINEERING REPORT - DISTRIBUTION SYSTEM IMPROVEMENT


Proposal to install approximately 45,000 feet of 16", 12", 8" and 6" inch water mains and 1", 1 ½" and 2" water services on various streets and properties in Wainscott, Town of East Hampton.

Suffolk County, New York Implementation Agency:

Suffolk County Water Authority Oakdale, New York 11769 Joseph M. Pokorny, P.E. Deputy CEO of Operations

Prepared By:

Suffolk County Water Authority
Engineering Department
PO Box 38
Great River, New York



I. EX	ECUTIVE SUMMARY	1
II. PR	ROJECT BACKGROUND AND HISTORY	2
A.	Background	2
B.	SITE INFORMATION	
1.	Location	
1.	Natural Resources On or Near Project Site	
C.	OWNERSHIP AND SCWA SERVICE AREA	6
1.	SCWA Service Area	
2.	Population Trends and Growth	8
3.	Proposed Town of East Hampton Wainscott Water Supply District	8
4.	Growth Inducing Impact and Zoning	10
5.	Land Use	
6.	Non-Community Water Supply Systems	12
D.	EXISTING FACILITIES AND PRESENT CONDITIONS	13
1.	South Fork Low Physical System	
E.	DEFINITION OF THE PROBLEM	
1.	Water Quality in the Wainscott Water Supply System	
F.	SECONDARY PROJECT BENEFITS	
1.	Fire Flows	
2.	Resilience and Redundancy	
G.	FINANCIAL STATUS	
1.	Town of East Hampton Finance Plan	
2.	Suffolk County Water Authority Estimate for Water Service	19
III.	ALTERNATIVES ANALYSIS	20
1.	Point of Use and Point of Entry Water Treatment	20
2.	No Action	

I. Executive Summary

The Suffolk County Water Authority (SCWA) proposes to install new water mains and services on various streets in Wainscott in the Town of East Hampton for purposes of supplying public water to existing homes and businesses with private wells. Approximately 520 private wells in this area are threatened by contamination from perfluorinated chemicals. These include the emerging contaminates PFOS and PFOA, which have been found in a number of private wells, in some cases at concentrations above health advisory levels. In order to serve the impacted homes and businesses it will be necessary to extend the existing public water supply system of water mains into these areas. It will also be necessary to install water service lines between the water main and the structure to be served. Existing private wells will be disconnected from the structure's internal plumbing system so as to prevent a potential cross contamination of the structure and the public water system. The proposed 16", 12", 8" and 6" water main will be ductile iron pipe along with directional drills that utilize 16" and 8" H.D.P.E (DR-9) and 24" steel casing. Within the project area, the 1", 1 1/2" and 2" water services will connect both existing water mains and the new water mains, within the road right of way and on private properties into existing structures. Water services will be copper and HDPE. The plans for all work contemplated under this project shall be developed in accordance with applicable AWWA standards, NYS Department of Health standards and Ten States standards.

The water mains to be installed will supply properties in an area of Wainscott south of East Hampton Airport in the Town of East Hampton. The project area is delineated on the north by Industrial Road, on the west by Town Line Road and the East Hampton Town line and eastern boundary of the Incorporated Village of Sagaponack, south by the Atlantic Ocean and east by Georgica Pond and Daniels Hole Road. The estimated cost of the main installation and water services is estimated to be \$24,344,878, which is proposed to be financed by the issuance of bonds of the Town.

The SCWA performed a State Environmental Quality Review Act review of the project by preparing and reviewing a Long Environmental Assessment Form Parts I, II and III. The SCWA coordinated its review with the Town and Environmental Facilities Corporation (EFC). On May 4, 2018 the SCWA declared itself Lead Agency and issued a Negative Declaration. The EFC directed SCWA to review this project as a Type I action under SEQRA. The EFC was included within the SEQRA review because it is anticipated that the Town and the SCWA will apply jointly for an EFC Intermunicipal Grant to pay for some or all of this project.

II. Project Background and History

A. Background

The Hamlet of Wainscott lies to the south of the Town of East Hampton Airport. The project area is delineated on the north by Industrial Road, on the west by Town Line Road and the East Hampton town line, south by the Atlantic Ocean and east by Georgica Pond, Montauk Highway and Daniels Hole Road. Within this area are approximately 520 residential and commercial properties that are served by private wells. Sampling of these wells by the Suffolk County Department of Health services has revealed the presence of the compounds PFOS and PFOA in these wells. The current EPA Health Advisory for a combination of these compounds is 70 parts per trillion (PPT). Several of the wells have tested above the EPA Health Advisory level.

In order to protect public health, the Town has determined it will be necessary to extend the public water system into the general area of where contamination has been found. Connecting residents to the public water system and disconnecting their private wells from the potable water plumbing system within the structure will ensure that residents are consuming water that is free of contamination.

The Town has worked together with the SCWA to identify those structures that will require connection to the public water system. The SCWA has developed the plans whereby new water mains will be installed along with the house service lines in order to provide for a complete system. There are several locations where water mains had been previously been installed but where all structures along its route had not been connected. This project addresses those structures by including the costs and fees associated with the installation of the service lines needed to connect those structures to the existing main. Figure 1 below is a distribution map in the vicinity of the project area and shows the locations of existing water mains and the location of the proposed water main installations.

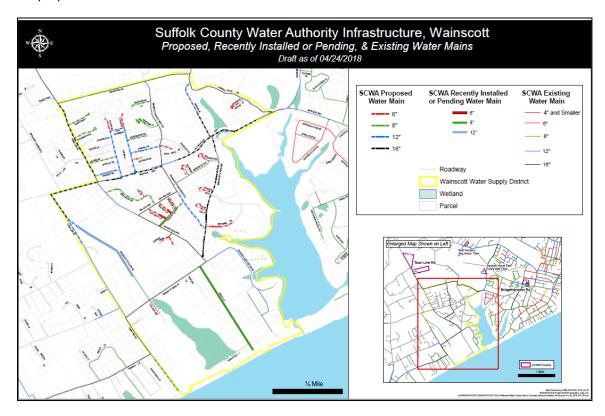


Figure 1 Distribution Map in the Vicinity of Exist Water Main and Proposed Main Improvement Project

B. Site Information

1. Location

The accompanying map entitled "Location of Water Main Installation - Suffolk County Regional Map" Figure 2 presents a generalized regional illustration of the location of the main installation in Wainscott. Figure 3 is a contour map of the Wainscott area made from the Light Detection and Ranging (LiDaR) Suffolk County Digital Elevation Model, and Figure 4 is an aerial of the immediate vicinity of the proposed main installation.

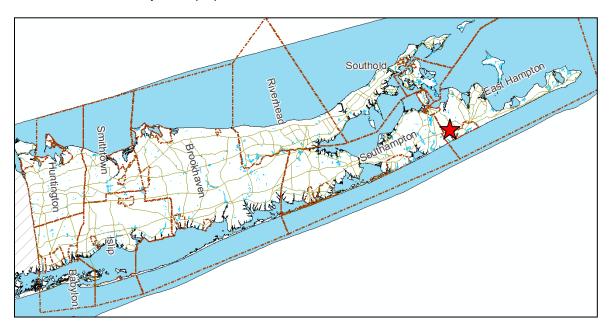


Figure 2 Location of Water Main Installation - Suffolk County Regional Map

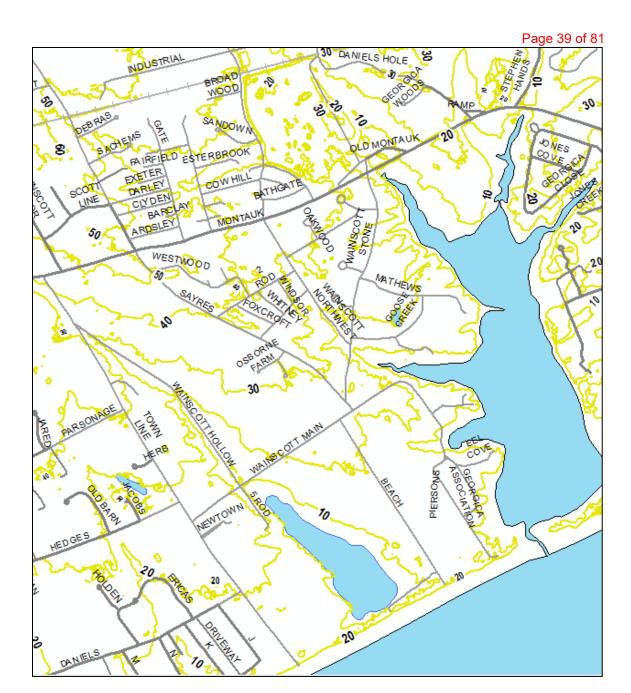


Figure 3 Light Detection and Ranging (LiDaR) Suffolk County Digital Elevation Model



Figure 4 Aerial of the Immediate Vicinity of the Proposed Main Installation

1. Natural Resources On or Near Project Site

The average depth to bedrock near the project area is approximately 1,350 feet below grade and the predominant soil types present are Carver and Plymouth Sands. Drainage status of the project site soils are well drained. The average depth to the water table in the area of the project site is between 11 and 50 feet below grade.

SCWA Service Area

The overall SCWA service area presently consists of over 40 individual pressure zones, most of which are interconnected. The South Fork Low water supply system serves most of the South Fork. Within the South Fork Low water supply system, there are several intermediate pressure zones that serve higher elevations as well and water from the South Fork Low is boosted to the Montauk Low water supply system during peak demand periods. During the calendar year 2017, the SCWA produced 68.7 billion gallons of water for 386,935 customer accounts providing water to approximately 1.5 million people in Suffolk County. Figure 5 shows SCWA existing facilities in the South Fork Low water supply system and Figure 6 shows SCWA existing facilities in the vicinity of the Wainscott Water Supply District.

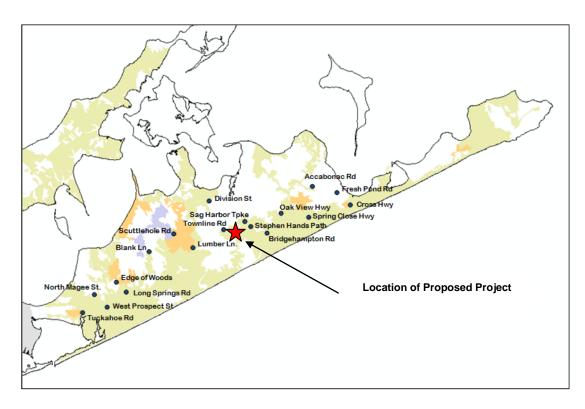


Figure 5 Suffolk County Water Authority
Existing Facilities in the South Fork Low Water Supply System



Figure 6 Suffolk County Water Authority Existing Facilities in the Vicinity of the Wainscott Water Supply District

2. Population Trends and Growth

The SCWA has been studying the population of its water supply systems since 1987, when the Suffolk County Department of Planning (SCDP) compiled its first report. Immediately after that study, the boundaries of some SCWA systems changed, and the population growth in Suffolk County as a whole leveled off. In January of 1996, the original study was updated using more recent data, and predictions were made to the year 2020, accounting for more recent population trends. The SCDP also estimates the seasonal population is 56,225 for this area. According to the Town of East Hampton Hamlet Report January 2018, the population of Wainscott is 719. The SCDP has made the following predictions as to the population within the South Fork Low water supply system service area through 2020:

YEAR	<u>POPULATION</u>
1995	26,470*
2000	30,016*
2010	37,137*
2015	39,181*
2020	40,485

^{*} Figures do not include seasonal population

3. Proposed Town of East Hampton Wainscott Water Supply District

As part of the plan to fund the project the Town of East Hampton will create the Wainscott Water Supply District. Figure 7 shows the boundaries of the district, parcels (872 properties), as well as existing SCWA water main. The Wainscott Water Supply District is the hamlet of Wainscott, in the Town of East Hampton, south of East Hampton Airport. Such area is delineated on the north by Industrial Road, on the west by Town Line Road and the East Hampton Town line and eastern boundary of the Incorporated Village of Sagaponack, south by the Atlantic Ocean and east by Georgica Pond and Daniels Hole Road.



Figure 7 Town of East Hampton Wainscott Water District with existing Suffolk County Water Authority Water Main

4. Growth Inducing Impact and Zoning

The Wainscott Water Supply District is being created to insure a source of clean drinking water throughout an area where perfluorinated chemicals have been detected in numerous private wells (Testing is ongoing, but as of early May, PFCs at varying levels have been detected in 140 out of 268 wells sampled.)

At present, water mains serve only a part of the at-risk area; their extension is not to serve further development and growth outside the hamlet center but specifically to provide safe water to existing residents.

The district includes the Wainscott hamlet center and business district, which contains the largest developable parcel within the water supply district. This parcel is identified in an East Hampton Town planning study, the Wainscott Hamlet Study, as a potential mixed-use development site that could potentially accommodate a transit center, housing, business uses, and open space for recreation.

Outside the hamlet center, the potential for further development and sprawl is constrained by a combination of factors, including the zoning code (most of the large remaining lots are not subdividable, or could be subdivided into only a small number of lots), and various legal restrictions on development of the large parcels, which include farmland protection statutes, town purchases of development rights over agricultural lands and open space, and town land purchases through the Community Protection Fund, which prohibits development.

There is currently a moratorium on development in Wainscott. In addition, a goal of the East Hampton Town Comprehensive Plan is "protection of the existing character" of the town, which includes "prohibiting commercial sprawl between hamlet centers, protecting scenic approaches to hamlet centers, and limiting traffic-producing new development along main arterial roadways." (East Hampton Town Comprehensive Plan, 2005, p. 110). Land acquisition, upzoning, and other tools and legislation, as mentioned above, have been employed to achieve these goals in Wainscott as in the rest of the town.

5. Land Use

Table 1

Wainscott Water District Parcel Breakdown

SCWA Category	
CUSTOMER	172
DEVELOPED, NON-CUSTOMER	520
PROTECTED	28
SERVICE NOT REQUIRED	71
VACANT	57
Total	848

EH_Category	
Improved	762
Protected	29
Vacant	57
Total	858

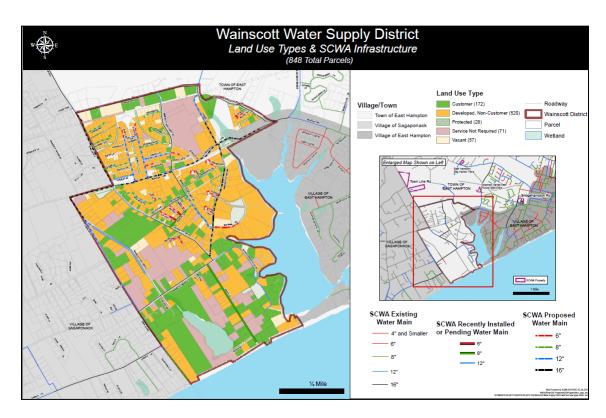


Figure 8 Town of East Hampton Wainscott Water District Land Use Types and Suffolk County Water Authority Infrastructure

6. Non-Community Water Supply Systems

According to available data there are eight non-community water supply systems within the area of the proposed project area. The installation of the proposed new water mains will give establishments served by non-community water supply systems the opportunity to connect to the SCWA's water supply system. In addition to improved water quality connecting to the public water supply system will also enhance fire protection and resiliency.

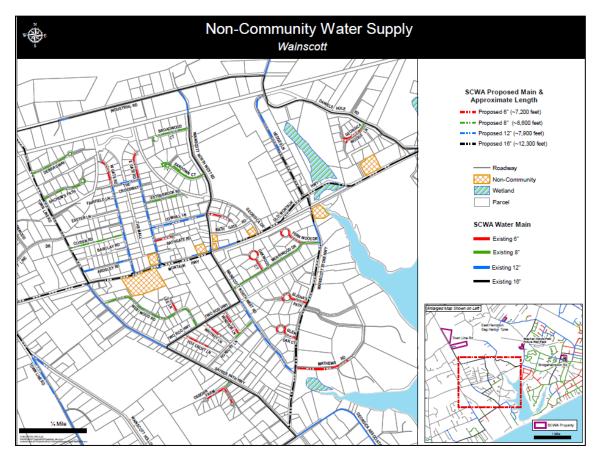


Figure 9 Non-Community Water Supply Systems

D. Existing Facilities and Present Conditions

1. South Fork Low Physical System

Within the South Fork Low water supply system there are seventeen well fields, fifty eight wells and four elevated tanks. In general the number of services in water supply system has remained constant over the past several years. The SCWA expects approximately 520 new customers when service is expanded in the Wainscott area. As shown on the Table 2 there is adequate capacity in the South Fork Low water supply system to serve the addition of 520 potential new customers however it is anticipated that the area will continue to experience growth in the future. In order to meet future peak demand it will be necessary for the SCWA to develop additional sources of supply through the construction of new wells and new well fields. The most recent analysis of customer growth is shown below:

	2013	2014	2015	2016	2017	2018
Number of Services	20,321	20,516	20,629	21,094	21,116	21,169

Table 2
Peak Demand Analysis

2018 SCWA Services 21,169 21,689 Peak Demand Rate per Service Highest GPM peak demand rate 1.93 1.93 between 2012 and 2016 (39,862 GPM/20,629 Services in 2015)	
Peak Demand Rate per Service Highest GPM peak demand rate 1.93 1.93 between 2012 and 2016	
Peak Demand Rate per Service Highest GPM peak demand rate 1.93 1.93 between 2012 and 2016	
Peak Demand Rate per Service Highest GPM peak demand rate 1.93 1.93 between 2012 and 2016	
Highest GPM peak demand rate 1.93 1.93 between 2012 and 2016	
Highest GPM peak demand rate 1.93 1.93 between 2012 and 2016	
Highest GPM peak demand rate 1.93 1.93 between 2012 and 2016	
between 2012 and 2016	

(39,862 GPM/20,629 Services in 2015)	
Projected Contain Real Power d Rets (ORM) 40.050	
Projected System Peak Demand Rate (GPM) 40,856 41,860	
Total system capacity (GPM) 42,770 44,070**	
from Table 3	
Includes capacity from the future Stephen Hands Path well field **	
Less 5% capacity from wells that	
are Out of Service due to	
Maintenance (2139) (2204)	
Difference (GPM) (225) 6	

Table 3
Suffolk County Water Authority Wells
South Fork Low Water Supply System

			Decision				Date			Authorized
	S#	WSA#	Date	Dia.	Depth	Aq.	In Service	Structure	Pump	Cap. (GPM)
Accabonac Rd 1	123717	10700	12/1/2004	20 x 14	163	G	3/22/06	Bldg.	DWT	1,000
Accabonac Rd 2	123718	10700	12/01/2004	20 x 14	153	G	3/22/06	Bldg	DWT	1,000
Blank Ln 1	128774	10935	8/15/2006	12 x 10	118	G	10/13/11	Bldg	SUB	350
Blank Ln 2	130299	10935	8/15/2006	12 x 10	118	G	8/10/11	Bldg	SUB	350
Blank Ln 3	134150	10935	8/15/2006	12 x 10	118	G	6/28/16	Bldg	SUB	350
Bridgehampton Rd 2A	83707	7557	1/23/1986	12	123	G	5/10/82	Vault	DWT	500
Bridgehampton Rd 3A	120485	10403	10/18/2002	20 x 14	120	G	10/3/03	Bldg.	DWT	1,020
Bridgehampton Rd 4	49422	6259	5/1/1973	16 x 12	148	G	7/2/74	Vault	DWT	700
Bridgehampton Rd 5A	131191	11553	1/10/2012	16 x 14	134	G	10/15/12	Bldg.	DWT	1,000
Cross Highway 1	30227	6532	5/1/1975	12	151	G	5/28/05	Bldg.	DWT	750
Cross Highway 2	30228	6748	5/5/1977	12	151	G	4/24/78	None	Sub	350
Division St. #1A	128139	11172	7/28/2008	20 x 14	163	G	5/27/09	Bldg.	DWT	500
Division St. #2A	132776	5722	2/24/2014	20 x 10	170	G	3/3/15	Bldg.	DWT	1,000
Division St. #3	62855	6733	4/18/1977	20 x 10	167	G	3/13/80	Vault	DWT	700
Division St. #4	96352	8253	8/1/1989	16 x 10	272	М	5/28/92	Vault	DWT	700
Edge of Woods Rd. #1	69511	7017	12/28/1979	20 x 10	268	М	5/10/82	Vault	DWT	1,000
Edge of Woods Rd. #2	71892	7156	8/17/1981	16 x 10	366	М	8/17/81	Vault	DWT	1,000
Edge of Woods Rd. #3	120091	10342	5/11/2004	20 x 14	258	М	8/12/02	Bldg.	DWT	1,000
Fresh Ponds #1	132094	11592	8/10/2012	20 x 10	123	G	6/16/14	Bldg.	SUB	300
Fresh Ponds #2	132095	11592	8/10/2012	20 x 10	283	М	6/16/14	Bldg.	SUB	300
Long Springs Rd. #1A	117831	10322	10/31/2002	20 x 14	100	G	3/18/02	Bldg.	DWT	800
Long Springs Rd. #3B	122603	10606	4/1/2004	20 x 14	99	G	2/18/05	Bldg	DWT	500
Long Springs Rd. #4B	122602	10605	4/1/2004	20 x 14	108	G	2/18/05	Bldg	DWT	500
Long Springs Rd. #5B	122601	10595	4/1/2004	20 x 14	99	G	2/18/05	Bldg	DWT	700
Long Springs Rd. #6	67819	6928	4/13/1979	16 x 10	284	М	6/26/80	Vault	DWT	700
Long Springs Rd. #7	112293	9584	11/20/1997	16	265	М	5/19/99	Bldg.	DWT	700
Lumber Lane #4A	131131	11549	10/14/2011	16 x 14	168	G	8/27/12	Bldg.	DWT	500
Lumber Lane #5	78612	8767	1985	12 x 8	250	М	5/15/92	Bldg.	DWT	1,000
Lumber Lane #6	123937	10712	3/17/2005	16	263	М	1/4/06	Bldg.	DWT	700
Lumber Lane #7	130044	11397	10/27/2010	16 x 14	263	М	7/13/11	Bldg.	DWT	1,000
N. Magee St. #1	74865	7318	8/22/1983	20 x 10	193	G	7/15/84	Vault	DWT	700
N. Magee St. #2	79293	7355	8/23/1983	16 x 12	158	G	7/18/86	Vault	DWT	1,000
N. Magee St. #3	115706	9967	4/5/2000	20 x 14	158	G	2000	Bldg.	DWT	1,000
N. Magee St #4	133926	11782	6/17/15	20 x14	209	G	6/16/16	Bldg	DWT	1,000
Oak View Highway 1A	99275	8621	4/16/1991	16 x 12	222	М	5/27/94	Bldg.	DWT	500
Oak View Highway 2A	119865	10327	5/01/2002	20 x 10	458	М	7/23/03	Bldg.	DWT	700
Oak View Highway 3	78310	7488	12/21/1984	16 x 12	303	М	8/27/86	Vault	DWT	500
Oak View Highway 4	133799	11779	6/2/2015	20 x 10	226	G	7/5/2016	Bldg.	DWT	500
Sag Harbor Turnpike 1	102721	8789	1/19/1993	20 x 10	383	М	11/20/96	Bldg.	DWT	1,300
Sag Harbor Turnpike 2	115545	9895	4/1/2000	20 x 10	293	М	1/26/01	Bldg.	DWT	1,300

								Pag	e 50 of 8	31
Scuttlehole Rd. # 1A	128458	11219	1/30/2009	20 x 10	458	М	12/1/09	Bldg.	DWT	1,000
Scuttlehole Rd. #2	106977	9134	9/26/1994	20 x 10	480	М	5/1/97	Bldg.	DWT	1,300
Scuttlehole Rd. #3	115975	9961	5/12/2000	20 x 10	453	М	7/6/02	Bldg.	DWT	1,300
Spring Close Hwy 1A	118818	10213	8/1/2001	20 x 14	125	G	7/6/02	Bldg.	DWT	1,000
Spring Close Hwy 2	66733	6844	8/29/1978	16 x 12	245	М	8/5/81	Vault	DWT	1,000
Spring Close Hwy 3	121048	10439	1/13/2002	20 x 14	128	G	12/3/03	Bldg.	DWT	1,300
Spring Close Hwy 4	134571	12207	3/28/17	20 x 10	130	G	Future	Bldg	DWT	500
Town Line Rd 1	118737	10398	1/9/2002	20 x 14	435	M	2003	Bldg.	DWT	1,000
Town Line Rd 2	120019	10398	1/9/2002	20 x 14	<mark>175</mark>	G	2003	Bldg.	DWT	1,000
Town Line Rd 3	130940	11506	6/23/2011	20 x 14	173	G	6/15/12	Bldg.	DWT	1,000
Tuckahoe Rd 1	25449	10218	1/15/2002	10	125	G	11/8/00	Bldg.	DWT	500

125

160

252

158

154

153

G

G

M

G

G

G

7/10/01

4/30/76

5/25/94

8/1/07

8/1/07

8/12/09

Pitless

Pitless

Bldg.

Pitless

Pitless

Pitless

SUB

SUB

DWT

SUB

SUB

SUB

500

350

350

300

300

300

42,770

W. Prospect St. #6	131738	11596	7/20/2012	12 x 10	163	G	5/24/13	Pitless	SUB	300

10

10

12

12 x 10

Future Well Supply

Town Line Rd 1 Town Line Rd 2 Town Line Rd 3 Tuckahoe Rd 1 Tuckahoe Rd 2

W. Prospect St. #1

W. Prospect St. #2A

W. Prospect St. #3

W. Prospect St. #4

W. Prospect St. #5

Stephen Hands Path wells nos. 1 and 2 each at 650 GPM

31471

55028

99014

125974

125975

128475

10218

6470

8622

10921

10921

1/15/2002

10/3/1974

3/8/1991

7/18/206

11212 12/04/2008 12 x 10

7/18/2006 12 x 10

CURRENT SYSTEM CAPACITY

1,300

FUTURE SYSTEM CAPACITY

44070

STORAGE FACILITIES	Туре	Size (gal.)	Date In Service
Division St.	Standpipe	1,500,000	8/28/1972
Edge of Woods Rd.	Reservoir	2,000,000	4/15/1986
Spring Close Highway	Hydropillar	500,000	4/15/1986
W. Prospect St.	Elevated	1,000,000	7/19/1990

TOTAL STORAGE CAPACITY

5,000,000

E. Definition of the Problem

1. Water Quality in the Wainscott Water Supply System

The Suffolk County Department of Health Services confirmed the presence of PFOS and PFOA in private wells located south of the East Hampton Airport. Some of the collected samples levels exceed the United States Environmental Protection Agency Health Advisory Levels of 70 parts per trillion.

The Suffolk County Groundwater Model (Suffolk County Water Authority, Suffolk County Department of Health Service, and Camp, Dresser, McKee) was used to illustrate the general direction of groundwater flow in the area surrounding the proposed project location (Figure 10).

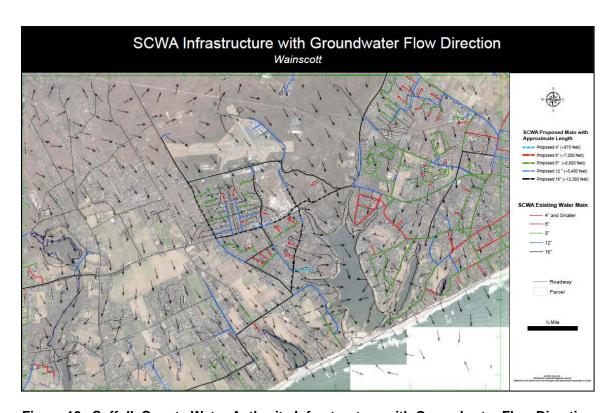


Figure 10 Suffolk County Water Authority Infrastructure with Groundwater Flow Direction

F. Secondary Project Benefits

1. Fire Flows

Prudent engineering practice would be to provide a minimum of 1,500 GPM available to fight fire at all times for residential customers and business requirements are typically higher. The project area does not have fire flow protection. The proposed water main installations would tie into the existing SCWA distribution system and bring new fire flow protection to the area.

2. Resilience and Redundancy

Expanding water main in Wainscott will greatly improve service redundancy by improving the distribution system in the immediate area especially along Town Line Road, Wainscott Stone Highway, and Montauk Highway. The improvement will allow the SCWA to more easily move water to areas in need especially during extended periods of power outages where only pump stations with auxiliary power provide the system with water and pressure.

Consideration of future physical climate risk due to sea-level rise, storm surge, and/or flooding was taken into consideration. A small portion of the proposed main installation at the southern end of Town Line Road is within a designated flood zone, however this is not a concern because the mains are pressurized and buried approximately 4 to 5 feet below grade and thus are unaffected by any overland flooding. If portions of the distribution system were damaged by flooding the SCWA has the capability to isolate broken water main and repair or retire accordingly.

Table 4
Stand-by Power in the South Fork Low Water Supply System

STATION	AVAILABLE PUMPS	# OF WELLS GENERATOR WILL OPERATE	# OF WELLS AVAILABLE ON GENERATOR
BRIDGEHAMPTON RD	ALL	4	4
DIVISION ST	ANY TWO	2	3
EDGE OF WOODS RD	ALL 3 BOOSTERS	BSTR	2
LONG SPRINGS RD	ANY 4	4	6
LUMBER LANE STATION	ALL	4 + 1 BSTR	4 + 1 BSTR
OAKVIEW HY	ANY TWO	2	3
SCUTTLEHOLE RD	ALL	3	3
SPRING CLOSE HY	ALL	3	3

G. Financial Status

1. Town of East Hampton Finance Plan

The project will be funded through the creation of a water supply district by the Town of East Hampton. At a meeting of the Town Board of the Town of East Hampton on May 8, 2018, the Town of East Hampton adopted a resolution that provides in relevant part the following description of its financial plan:

WHEREAS, the maximum amount proposed to be expended for the construction of the Water Improvement is estimated to be \$24,344,878, which is proposed to be financed by the issuance of bonds of the Town; and

WHEREAS, the costs of the Water Improvement, including payment of principal of and interest on said bonds as the same may become payable, shall be borne partly by the area of the Town outside of any village and partly by the lands benefited thereby; and

WHEREAS, such costs to be borne partly by the area of the Town outside of any village shall be paid by the assessment, levy and collection of assessments from the several lots and parcels of land in said area in annual installments in the same manner as other Town charges, and such costs to be borne partly by the lands benefited thereby shall be paid by assessment, levy and collection of assessments from the several lots and parcels of land within the Wainscott Water Supply Area which the Town Board shall determine to be especially benefited by the Water Improvement, so much upon and from each as shall be in just proportion to the amount of benefit which the Water Improvement shall confer upon the same, to pay the principal of and interest on said bonds as the same shall become due and payable; and

WHEREAS, any funds received from the United States of America and/or the State of New York shall be applied towards such cost of construction or payment of the principal and/or the interest on the Town's obligations issued therefor, or will be budgeted as an offset to the taxes for the payment of the principal and interest on said obligations; and

WHEREAS, the annual cost of operation and maintenance of said Water Improvement shall be paid by a charge upon the entire area of the Town outside of any villages and shall be levied and collected in the same manner and at the same time as other Town charges;

2. Suffolk County Water Authority Estimate for Water Service

Table 5

Suffolk County Water Authority	5/8/2018
Wainscott - East Hampton Proposed Wainscott Water Supply District: Est Service	timate for Water
Number of Properties:	520
Existing Water Mains Water Tap/Service Line Costs	
Surcharges for existing mains	\$ 1,032,050
Tap fees	\$ 413,050
Subtotal Taps & Surcharges	\$ 1,445,100
Property Service line costs**	\$ 4,165,718
Existing Water Main: Total Taps & Service Lines total	\$ 5,610,818
New Water mains (no surcharge)	
Tap fees	\$ 904,450
Property Service line costs**	\$ 8,386,370
New water mains Taps and Service Lines total	\$ 9,290,820
Subtotal for all Taps and Service Lines on New and Existing Mains	\$ 14,901,638
Recent Main extensions Installation cost - Ardsley & Foxcroft/Roxbury	\$ 252,433
Total Water Mains to be constructed: Proposed Wainscott Water Supply District	\$ 9,190,807
Grand Total:	\$ 24,344,878
**Estimate using contract bid prices not yet awarded,	

III. Alternatives Analysis

1. Point of Use and Point of Entry Water Treatment

Point of Use and Point of Entry water treatment devices are designed to treat domestic water use. The amount of water that can be treated varies however in general, a Point of Use device is installed on a single sink and a Point of Entry device is installed on the water line entering the house. The use of either device would require the homeowner to test regularly to ensure that standards for levels of contaminants are maintained. In addition, monitoring the efficiency of the device and replacement of the filtration medium would be an on-going task and expense at each of the approximate 520 new services.

Treating water at the well field to serve the community is considered a more viable option. The SCWA utilizes Granular Activate Carbon adsorption systems which are capable of treating hundreds of gallons of water per minute. Figure 11 shows four locations where Granular Activated Carbon adsorption systems are in service in the South Fork Low water supply system. In addition, the SCWA has adopted a policy to impose limits which are more restrictive than New York State standards for many contaminants.

Furthermore, Point of Use and Point of Entry water treatment devices do not improve fire protection to properties and do not contribute to system wide resiliency or redundancy.

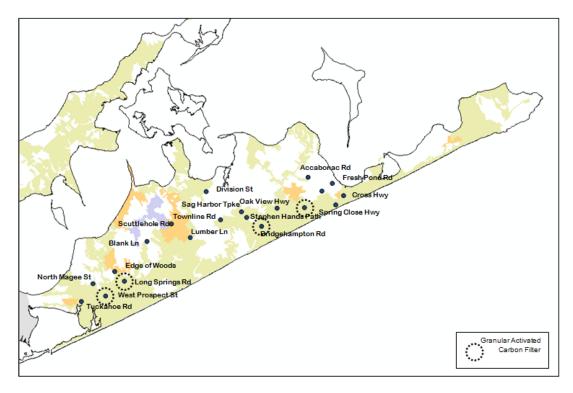


Figure 11 Map of Suffolk County Water Authority Well Fields with Usage of Remediation/Filtration Equipment in the South Fork Low Water Supply System

Page 56 of 81

With no action taken the water supply to homes and businesses on private wells that are threatened by contamination from perfluorinated chemicals in the project area would remain the responsibility of the property owners. The installation of new water mains and water services will provide the option for these homes and businesses to connect to the public water supply system.



Appendix D

Related Topics: Envirofacts

FRS

FRS Facility Detail Report

SHAW AERO DEVICES INC

EPA Registry Id: 110017238130 INDUSTRIAL ROAD WAINSCOTT, NY 11975-0000



Facilty Registry Service Links:

- Facility Registry Service (FRS) Overview
- FRS Facility Query
- · FRS Organization Query
- EZ Query
- FRS Physical Data Model
- FRS Geospatial Model



Environmental Interests Information System RESOURCE CONSERVATION AND RECOVERY ACT INFORMATION SYSTEM SHAW AERO DEVICES INC NYD013518477 Information System Id/Report Link Environmental Interest Type UNSPECIFIED UNIVERSE (N) RCRAINFO 04/14/2015 UNSPECIFIED UNIVERSE (N) RCRAINFO 04/14/2015 Additional EPA Reports: MyEnvironment Enforcement and Compliance Site Demographics Facility Coordinates Viewer Environmental Justice Map Viewer Watershed Report Standard Industrial Classification Codes (SIC) National Industry Classification System Codes (NAICS) No SIC Codes returned. NAICS Code Data Primary Source Facility Codes and Flags MILITARY ARMORED VEHICLE, TANK, AND TANK COMPONENT MANUFACTURING. OTHER AIRCRAFT PARTS AND AUXILIARY EQUIPMENT MANUFACTURING. RCRAINFO336992 EPA Region: Duns Number: Congressional District Number: Legislative District Number: HUC Code/Watershed: 02 RCRAINFO336413 01 Facility Mailing Addresses 02030202 / SOUTHERN LONG ISLAND US Mexico Border Indicator: Federal Facility: Tribal Land: State Postal Code Affiliation Type Delivery Point City Name FACILITY MAILING ADDRESS 12291 TOWNE LAKE DR NY 339130000 RCRAINFO Alternative Names Contacts No Alternative Names returned. Office Phone Affiliation Type Full Name Information System | Mailing Address Organizations REGULATORY CONTACT ROBERT CAHILL 8137685644 9999 RCRAINFO

Query executed on: JUL-10-2018

Last updated on September 24, 2015

No Organizations returned.

Appendix E

Stephen Hands Path Wells Nos. 1 & 2

Stephen Hands Path East Hampton, NY 11937

Inquiry Number: 5152136.2s

January 05, 2018

The EDR Radius Map™ Report with GeoCheck®



6 Armstrong Road, 4th floor Shelton, CT 06484 Toll Free: 800.352.0050 www.edrnet.com

TABLE OF CONTENTS

SECTION	PAGE
Executive Summary	ES1
Overview Map.	2
Detail Map.	 3
Map Findings Summary.	4
Map Findings	
Orphan Summary.	56
Government Records Searched/Data Currency Tracking	GR-1
GEOCHECK ADDENDUM	
Physical Setting Source Addendum	A-1
Physical Setting Source Summary	A-2
Physical Setting SSURGO Soil Map.	A-5
Physical Setting Source Map.	A-9
Physical Setting Source Map Findings.	A-11
Physical Setting Source Records Searched	PSGR-1

Thank you for your business.
Please contact EDR at 1-800-352-0050
with any questions or comments.

Disclaimer - Copyright and Trademark Notice

This Report contains certain information obtained from a variety of public and other sources reasonably available to Environmental Data Resources, Inc. It cannot be concluded from this Report that coverage information for the target and surrounding properties does not exist from other sources. NO WARRANTY EXPRESSED OR IMPLIED, IS MADE WHATSOEVER IN CONNECTION WITH THIS REPORT. ENVIRONMENTAL DATA RESOURCES, INC. SPECIFICALLY DISCLAIMS THE MAKING OF ANY SUCH WARRANTIES, INCLUDING WITHOUT LIMITATION, MERCHANTABILITY OR FITNESS FOR A PARTICULAR USE OR PURPOSE. ALL RISK IS ASSUMED BY THE USER. IN NO EVENT SHALL ENVIRONMENTAL DATA RESOURCES, INC. BE LIABLE TO ANYONE, WHETHER ARISING OUT OF ERRORS OR OMISSIONS, NEGLIGENCE, ACCIDENT OR ANY OTHER CAUSE, FOR ANY LOSS OF DAMAGE, INCLUDING, WITHOUT LIMITATION, SPECIAL, INCIDENTAL, CONSEQUENTIAL, OR EXEMPLARY DAMAGES. ANY LIABILITY ON THE PART OF ENVIRONMENTAL DATA RESOURCES, INC. IS STRICTLY LIMITED TO A REFUND OF THE AMOUNT PAID FOR THIS REPORT. Purchaser accepts this Report "AS IS". Any analyses, estimates, ratings, environmental risk levels or risk codes provided in this Report are provided for illustrative purposes only, and are not intended to provide, nor should they be interpreted as providing any facts regarding, or prediction or forecast of, any environmental risk for any property. Only a Phase I Environmental Site Assessment performed by an environmental professional can provide information regarding the environmental risk for any property. Additionally, the information provided in this Report is not to be construed as legal advice.

Copyright 2018 by Environmental Data Resources, Inc. All rights reserved. Reproduction in any media or format, in whole or in part, of any report or map of Environmental Data Resources, Inc., or its affiliates, is prohibited without prior written permission.

EDR and its logos (including Sanborn and Sanborn Map) are trademarks of Environmental Data Resources, Inc. or its affiliates. All other trademarks used herein are the property of their respective owners.

A search of available environmental records was conducted by Environmental Data Resources, Inc (EDR). The report was designed to assist parties seeking to meet the search requirements of EPA's Standards and Practices for All Appropriate Inquiries (40 CFR Part 312), the ASTM Standard Practice for Environmental Site Assessments (E 1527-13), the ASTM Standard Practice for Environmental Site Assessments for Forestland or Rural Property (E 2247-16), the ASTM Standard Practice for Limited Environmental Due Diligence: Transaction Screen Process (E 1528-14) or custom requirements developed for the evaluation of environmental risk associated with a parcel of real estate.

TARGET PROPERTY INFORMATION

ADDRESS

STEPHEN HANDS PATH EAST HAMPTON, NY 11937

COORDINATES

Latitude (North): 40.9643310 - 40° 57' 51.59" Longitude (West): 72.2335500 - 72° 14' 0.78"

Universal Tranverse Mercator: Zone 18 UTM X (Meters): 732807.2 UTM Y (Meters): 4538272.0

Elevation: 39 ft. above sea level

USGS TOPOGRAPHIC MAP ASSOCIATED WITH TARGET PROPERTY

Target Property Map: 5939183 EAST HAMPTON, NY

Version Date: 2013

Southwest Map: 5939187 SAG HARBOR, NY

Version Date: 2013

AERIAL PHOTOGRAPHY IN THIS REPORT

Portions of Photo from: 20150507 Source: USDA

MAPPED SITES SUMMARY

Target Property Address: STEPHEN HANDS PATH EAST HAMPTON, NY 11937

Click on Map ID to see full detail.

MAP ID	SITE NAME	ADDRESS		LATIVE EVATION	DIST (ft. & mi.) DIRECTION
1	KEENER'S EAST END LI	24 GOODFRIEND DR	RCRA-CESQG, FINDS, ECHO, NJ MANIFEST, NY MANIFEST		2707, 0.513, WNW
2	HAMPTON COUNTRY DAY	191 BUCKSKILL RD	FINDS	Lower	2732, 0.517, ESE
3	ROSS SCHOOL ATTN FAC	18 GOODFRIEND DR	NY UST	Higher	2758, 0.522, NW
A4	VETERINARY CLINIC OF	3 GOOD FRIEND DR	RCRA-CESQG, FINDS, ECHO, NJ MANIFEST, NY MANIFEST	Higher	2945, 0.558, NW
A5	VET CLINIC	3 GOODFRIEND DR	FINDS	Higher	2945, 0.558, NW
A6	THE ROSS SCHOOL	18 GOODFRIEND DRIVE	NY LTANKS	Higher	2966, 0.562, NW
A7	ROSS SCHOOL PROPERTY	18 GOODFRIEND DR	FINDS	Higher	2966, 0.562, NW
8	VETERINARY CLINIC OF	FOUR GOODFRIEND DR S	FINDS, ECHO	Higher	3011, 0.570, NW
9	4 GOODFRIEND PARK IN	4 GOODFRIEND DR	NY UST	Higher	3060, 0.580, NW
10	ANIMAL RESCUE FUND O	90 DANIELS HOLE RD S	FINDS	Lower	3455, 0.654, SSW
11	EAST HAMPTON INDOOR	175 DANIELS HOLE RD	FINDS	Lower	3526, 0.668, SW
12	ANIMAL RESCUE FUND O	90 DANIELS HOLE RD	NY UST	Lower	3829, 0.725, SW
13	WAINSCOTT FARMS	3 INDUSTRIAL ROAD	FINDS, ECHO	Lower	4063, 0.770, SW
14	POND ACQUISITION COR	253 MONTAUK HWY	FINDS	Lower	4169, 0.790, South
15	ST RTE 27 & RTE 113	SUNRISE HWY AND STEP	FINDS	Lower	4214, 0.798, SSE
16	POND ACQUISITION COR	249 MONTAUK HWY	FINDS	Lower	4222, 0.800, SSE
17	SOUTHAMPTON BRICK &	RTE 27A & DANIEL HOL	NY LTANKS	Lower	4289, 0.812, South
B18	SHAW AERO DEVICES IN	INDUSTRIAL ROAD	FINDS, ECHO	Lower	4419, 0.837, SW
19	POND ACQUISITION COR	291 MONTAUK HWY	FINDS	Lower	4471, 0.847, South
B20	EAST HAMPTON AIR	INDUSTRIAL RD	FINDS, ECHO	Lower	4512, 0.855, SW
21	TURNPIKE COMMERCIAL	ROUTE 114 & PLANK RO	FINDS	Higher	4563, 0.864, NW
22	39 INDUSTRIAL ROAD L	39 INDUSTRIAL RD	FINDS	Lower	4911, 0.930, SW
C23	EAST HAMPTON AIRPORT	INDUSTRIAL ROAD	NY LTANKS, NY Spills	Lower	5125, 0.971, WSW
24	HALPERN PROPERTY	48 GEORGICA CLOSE RD	FINDS	Lower	5126, 0.971, SSE
C25	EASTHAMPTON AIRPORT	DANIEL SHORE ROAD	NY LTANKS	Lower	5146, 0.975, WSW
26	SOUTH FORK ANIMAL HO	MONTAUK HWY	RCRA-CESQG, NY MANIFEST	Lower	5181, 0.981, SSE

TARGET PROPERTY SEARCH RESULTS

The target property was not listed in any of the databases searched by EDR.

DATABASES WITH NO MAPPED SITES

No mapped sites were found in EDR's search of available ("reasonably ascertainable ") government records either on the target property or within the search radius around the target property for the following databases:

STANDARD ENVIRONMENTAL RECORDS

Federal NPL site list						
NPL Proposed NPL NPL LIENS	Proposed National Priority List Sites					
Federal Delisted NPL site lis	t					
Delisted NPL	National Priority List Deletions					

Federal	CERCL	IS list
---------	--------------	---------

FEDERAL FACILITY	Federal Facility Site Information listing
SEMS	Superfund Enterprise Management System

Federal CERCLIS NFRAP site list

SEMS-ARCHIVE..... Superfund Enterprise Management System Archive

Federal RCRA CORRACTS facilities list

CORRACTS..... Corrective Action Report

Federal RCRA non-CORRACTS TSD facilities list

RCRA-TSDF..... RCRA - Treatment, Storage and Disposal

Federal RCRA generators list

RCRA-LQG	RCRA - Large	Quantity	Generators
RCRA-SQG	RCRA - Small	Quantity	Generators

Federal institutional controls / engineering controls registries

LUCIS	Land Use Control Information System
US ENG CONTROLS	Engineering Controls Sites List
	Sites with Institutional Controls

Fed	ler	al	FF	N	2	liet

ERNS..... Emergency Response Notification System

State- and tribal - equivalent CERCLIS

NY SHWS...... Inactive Hazardous Waste Disposal Sites in New York State

State and tribal landfill and/or solid waste disposal site lists

NY SWF/LF..... Facility Register

State and tribal leaking storage tank lists

INDIAN LUST..... Leaking Underground Storage Tanks on Indian Land

NY HIST LTANKS..... Listing of Leaking Storage Tanks

State and tribal registered storage tank lists

FEMA UST..... Underground Storage Tank Listing NY CBS UST..... Chemical Bulk Storage Database NY MOSF UST..... Major Oil Storage Facilities Database NY CBS...... Chemical Bulk Storage Site Listing NY MOSF..... Major Oil Storage Facility Site Listing

NY AST______ Petroleum Bulk Storage
NY CBS AST_____ Chemical Bulk Storage Database NY MOSF AST..... Major Oil Storage Facilities Database INDIAN UST...... Underground Storage Tanks on Indian Land

NY TANKS..... Storage Tank Faciliy Listing

State and tribal institutional control / engineering control registries

NY RES DECL..... Restrictive Declarations Listing NY ENG CONTROLS...... Registry of Engineering Controls NY INST CONTROL...... Registry of Institutional Controls

State and tribal voluntary cleanup sites

NY VCP..... Voluntary Cleanup Agreements INDIAN VCP..... Voluntary Cleanup Priority Listing

State and tribal Brownfields sites

NY BROWNFIELDS..... Brownfields Site List

NY ERP..... Environmental Restoration Program Listing

ADDITIONAL ENVIRONMENTAL RECORDS

Local Brownfield lists

US BROWNFIELDS..... A Listing of Brownfields Sites

Local Lists of Landfill / Solid Waste Disposal Sites

NY SWTIRE...... Registered Waste Tire Storage & Facility List

NY SWRCY...... Registered Recycling Facility List

INDIAN ODI...... Report on the Status of Open Dumps on Indian Lands DEBRIS REGION 9..... Torres Martinez Reservation Illegal Dump Site Locations

ODI...... Open Dump Inventory IHS OPEN DUMPS..... Open Dumps on Indian Land

Local Lists of Hazardous waste / Contaminated Sites

US HIST CDL Delisted National Clandestine Laboratory Register

NY DEL SHWS..... Delisted Registry Sites

US CDL...... National Clandestine Laboratory Register

Local Lists of Registered Storage Tanks

NY HIST UST..... Historical Petroleum Bulk Storage Database NY HIST AST..... Historical Petroleum Bulk Storage Database

Local Land Records

NY LIENS..... Spill Liens Information LIENS 2..... CERCLA Lien Information

Records of Emergency Release Reports

----- Hazardous Materials Information Reporting System

NY Hist Spills..... SPILLS Database

Other Ascertainable Records

RCRA NonGen / NLR______ RCRA - Non Generators / No Longer Regulated

FUDS..... Formerly Used Defense Sites DOD..... Department of Defense Sites

SCRD DRYCLEANERS...... State Coalition for Remediation of Drycleaners Listing

US FIN ASSUR..... Financial Assurance Information

EPA WATCH LIST..... EPA WATCH LIST

TSCA...... Toxic Substances Control Act
TRIS....... Toxic Chemical Release Inventory System

SSTS..... Section 7 Tracking Systems ROD...... Records Of Decision RMP..... Risk Management Plans

RAATS...... RCRA Administrative Action Tracking System

PRP..... Potentially Responsible Parties PADS...... PCB Activity Database System

ICIS...... Integrated Compliance Information System

FTTS......FIFRA/ TSCA Tracking System - FIFRA (Federal Insecticide, Fungicide, & Rodenticide

Act)/TSCA (Toxic Substances Control Act)

...... Material Licensing Tracking System COAL ASH DOE..... Steam-Electric Plant Operation Data

COAL ASH EPA..... Coal Combustion Residues Surface Impoundments List

PCB TRANSFORMER_____ PCB Transformer Registration Database

RADINFO...... Radiation Information Database

HIST FTTS..... FIFRA/TSCA Tracking System Administrative Case Listing

DOT OPS...... Incident and Accident Data

CONSENT...... Superfund (CERCLA) Consent Decrees

INDIAN RESERV..... Indian Reservations

FUSRAP..... Formerly Utilized Sites Remedial Action Program

UMTRA..... Uranium Mill Tailings Sites

LEAD SMELTERS..... Lead Smelter Sites

US AIRS..... Aerometric Information Retrieval System Facility Subsystem

US MINES..... Mines Master Index File ABANDONED MINES..... Abandoned Mines

FUELS PROGRAM..... EPA Fuels Program Registered Listing

NY AIRS..... Air Emissions Data

NY COAL ASH..... Coal Ash Disposal Site Listing NY DRYCLEANERS..... Registered Drycleaners NY E DESIGNATION..... E DESIGNATION SITE LISTING NY Financial Assurance_____ Financial Assurance Information Listing

NY HSWDS..... Hazardous Substance Waste Disposal Site Inventory

NY SPDES..... State Pollutant Discharge Elimination System

NY VAPOR REOPENED...... Vapor Intrusion Legacy Site List NY UIC...... Underground Injection Control Wells

EDR HIGH RISK HISTORICAL RECORDS

EDR Exclusive Records

EDR MGP..... EDR Proprietary Manufactured Gas Plants EDR Hist Auto_____ EDR Exclusive Historical Auto Stations EDR Hist Cleaner..... EDR Exclusive Historical Cleaners

EDR RECOVERED GOVERNMENT ARCHIVES

Exclusive Recovered Govt. Archives

NY RGA HWS...... Recovered Government Archive State Hazardous Waste Facilities List

SURROUNDING SITES: SEARCH RESULTS

Surrounding sites were identified in the following databases.

Elevations have been determined from the USGS Digital Elevation Model and should be evaluated on a relative (not an absolute) basis. Relative elevation information between sites of close proximity should be field verified. Sites with an elevation equal to or higher than the target property have been differentiated below from sites with an elevation lower than the target property.

Page numbers and map identification numbers refer to the EDR Radius Map report where detailed data on individual sites can be reviewed.

Sites listed in **bold italics** are in multiple databases.

Unmappable (orphan) sites are not considered in the foregoing analysis.

STANDARD ENVIRONMENTAL RECORDS

Federal RCRA generators list

RCRA-CESQG: RCRAInfo is EPA's comprehensive information system, providing access to data supporting the Resource Conservation and Recovery Act (RCRA) of 1976 and the Hazardous and Solid Waste Amendments (HSWA) of 1984. The database includes selective information on sites which generate, transport, store, treat and/or dispose of hazardous waste as defined by the Resource Conservation and Recovery Act (RCRA). Conditionally exempt small quantity generators (CESQGs) generate less than 100 kg of hazardous waste, or less than 1 kg of acutely hazardous waste per month.

A review of the RCRA-CESQG list, as provided by EDR, and dated 09/13/2017 has revealed that there are 3 RCRA-CESQG sites within approximately 1 mile of the target property.

Equal/Higher Elevation	Address	Direction / Distance	Map ID	Page
KEENER'S EAST END LI	24 GOODFRIEND DR	WNW 1/2 - 1 (0.513 mi.)	1	8
VETERINARY CLINIC OF	3 GOOD FRIEND DR	NW 1/2 - 1 (0.558 mi.)	A4	19
Lower Elevation	Address	Direction / Distance	Map ID	Page
SOUTH FORK ANIMAL HO	MONTAUK HWY	SSE 1/2 - 1 (0.981 mi.)	26	52

State and tribal leaking storage tank lists

SOUTHAMPTON BRICK &

NY LTANKS: Leaking Storage Tank Incident Reports. These records contain an inventory of reported leaking storage tank incidents reported from 4/1/86 through the most recent update. They can be either leaking underground storage tanks or leaking aboveground storage tanks. The causes of the incidents are tank test failures, tank failures or tank overfills

A review of the NY LTANKS list, as provided by EDR, and dated 10/31/2017 has revealed that there are 4 NY LTANKS sites within approximately 1 mile of the target property.

Equal/Higher Elevation	Address	Direction / Distance	Map ID	Page
THE ROSS SCHOOL	18 GOODFRIEND DRIVE	NW 1/2 - 1 (0.562 mi.)	A6	28
Date Closed: 2005-06-06				
Site ID: 136827				
Site ID: 136828				
Site ID: 136829				
Site ID: 136830				
Site ID: 136831				
*Additional key fields are available	in the Map Findings section			
Program Number: 0403767				
Program Number: 0405015				
Program Number: 0425201				
Program Number: 0425202				
Program Number: 0425203				
*Additional key fields are available	in the Map Findings section			
Lower Elevation	Address	Direction / Distance	Map ID	Page

RTE 27A & DANIEL HOL

17

45

S 1/2 - 1 (0.812 mi.)

Date Closed: 1987-02-05

Site ID: 130773

Program Number: 8605122

EAST HAMPTON AIRPORT INDUSTRIAL ROAD WSW 1/2 - 1 (0.971 mi.) C23 48

Date Closed: 1997-08-14

Site ID: 302402

Program Number: 9500061

EASTHAMPTON AIRPORT DANIEL SHORE ROAD WSW 1/2 - 1 (0.975 mi.) C25 51

Date Closed: 1988-06-07 Site ID: 118587

Program Number: 8800547

State and tribal registered storage tank lists

NY UST: The Underground Storage Tank database contains registered USTs. USTs are regulated under Subtitle I of the Resource Conservation and Recovery Act (RCRA). The data come from the Department of Environmental Conservation's Petroleum Bulk Storage (PBS) Database

A review of the NY UST list, as provided by EDR, has revealed that there are 3 NY UST sites within approximately 1 mile of the target property.

Equal/Higher Elevation	Address	Direction / Distance	Map ID	Page
ROSS SCHOOL ATTN FAC Database: SUFFOLK CO. UST, Site Ref#: 06618 Facility ID: 06618	18 GOODFRIEND DR Date of Government Version: 03/03/2015	NW 1/2 - 1 (0.522 mi.)	3	13
4 GOODFRIEND PARK IN Database: SUFFOLK CO. UST, Site Ref#: 06619 Facility ID: 06619	4 GOODFRIEND DR Date of Government Version: 03/03/2015	NW 1/2 - 1 (0.580 mi.)	9	37

Lower Elevation	Address	Direction / Distance	Map ID	Page
ANIMAL RESCUE FUND O	90 DANIELS HOLE RD	SW 1/2 - 1 (0.725 mi.)	12	42

Database: SUFFOLK CO. UST, Date of Government Version: 03/03/2015

Site Ref#: 15662 Facility ID: 15662

ADDITIONAL ENVIRONMENTAL RECORDS

Other Ascertainable Records

FINDS: The Facility Index System contains both facility information and "pointers" to other sources of information that contain more detail. These include: RCRIS; Permit Compliance System (PCS); Aerometric Information Retrieval System (AIRS); FATES (FIFRA [Federal Insecticide Fungicide Rodenticide Act] and TSCA Enforcement System, FTTS [FIFRA/TSCA Tracking System]; CERCLIS; DOCKET (Enforcement Docket used to

manage and track information on civil judicial enforcement cases for all environmental statutes); Federal Underground Injection Control (FURS); Federal Reporting Data System (FRDS); Surface Impoundments (SIA); TSCA Chemicals in Commerce Information System (CICS); PADS; RCRA-J (medical waste transporters/disposers); TRIS; and TSCA. The source of this database is the U.S. EPA/NTIS.

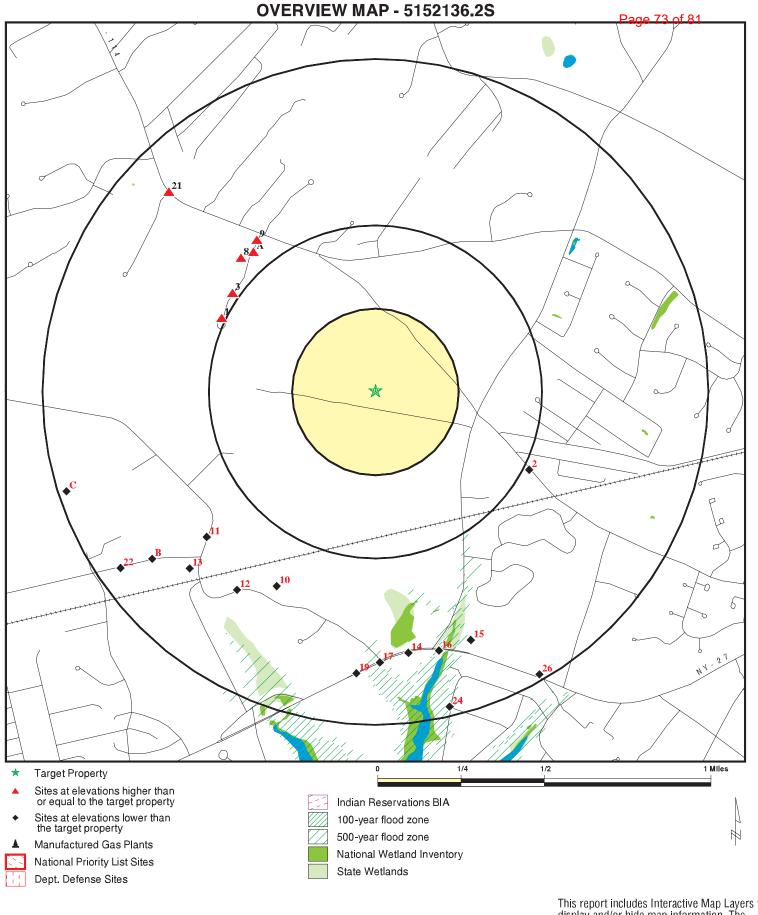
A review of the FINDS list, as provided by EDR, and dated 07/23/2017 has revealed that there are 18 FINDS sites within approximately 1 mile of the target property.

Equal/Higher Elevation	Address	Direction / Distance	Map ID	Page
KEENER'S EAST END LI	24 GOODFRIEND DR	WNW 1/2 - 1 (0.513 mi.)	1	8
VETERINARY CLINIC OF	3 GOOD FRIEND DR	NW 1/2 - 1 (0.558 mi.)	A4	19
VET CLINIC	3 GOODFRIEND DR	NW 1/2 - 1 (0.558 mi.)	A5	28
ROSS SCHOOL PROPERTY	18 GOODFRIEND DR	NW 1/2 - 1 (0.562 mi.)	A7	36
VETERINARY CLINIC OF	FOUR GOODFRIEND DR S	NW 1/2 - 1 (0.570 mi.)	8	37
TURNPIKE COMMERCIAL	ROUTE 114 & PLANK RO	NW 1/2 - 1 (0.864 mi.)	21	48
Lower Elevation	Address	Direction / Distance	Map ID	Page
HAMPTON COUNTRY DAY	191 BUCKSKILL RD	ESE 1/2 - 1 (0.517 mi.)	2	12
ANIMAL RESCUE FUND O	90 DANIELS HOLE RD S	SSW 1/2 - 1 (0.654 mi.)	10	41
EAST HAMPTON INDOOR	175 DANIELS HOLE RD	SW 1/2 - 1 (0.668 mi.)	11	41
WAINSCOTT FARMS	3 INDUSTRIAL ROAD	SW 1/2 - 1 (0.770 mi.)	13	44
POND ACQUISITION COR	253 MONTAUK HWY	S 1/2 - 1 (0.790 mi.)	14	44
ST RTE 27 & RTE 113	SUNRISE HWY AND STEP	SSE 1/2 - 1 (0.798 mi.)	15	45
POND ACQUISITION COR	249 MONTAUK HWY	SSE 1/2 - 1 (0.800 mi.)	16	45
SHAW AERO DEVICES IN	INDUSTRIAL ROAD	SW 1/2 - 1 (0.837 mi.)	B18	46
POND ACQUISITION COR	291 MONTAUK HWY	S 1/2 - 1 (0.847 mi.)	19	47
EAST HAMPTON AIR	INDUSTRIAL RD	SW 1/2 - 1 (0.855 mi.)	B20	47
39 INDUSTRIAL ROAD L	39 INDUSTRIAL RD	SW 1/2 - 1 (0.930 mi.)	22	48
HALPERN PROPERTY	48 GEORGICA CLOSE RD	SSE 1/2 - 1 (0.971 mi.)	24	50

Due to poor or inadequate address information, the following sites were not mapped. Count: 1 records	Due to p	oor or inaded	uate address inf	ormation, the	following sites	were not mapped	I. Count: 1 record
--	----------	---------------	------------------	---------------	-----------------	-----------------	--------------------

 Site Name
 Database(s)

 BULL PATH LANDFILL
 SEMS-ARCHIVE



This report includes Interactive Map Layers to display and/or hide map information. The legend includes only those icons for the default map view.

SITE NAME: Stephen Hands Path Wells Nos. 1 & 2

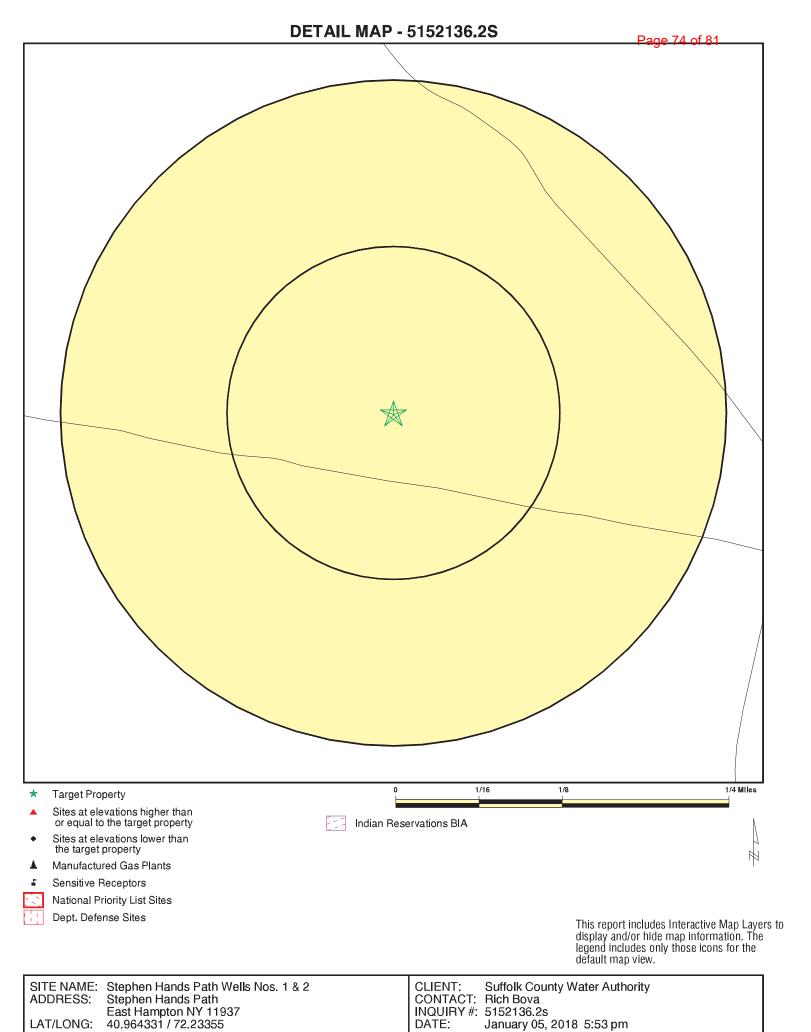
ADDRESS:

Stephen Hands Path East Hampton NY 11937 LAT/LONG: 40.964331 / 72.23355

CLIENT: Suffolk Cou CONTACT: Rich Bova Suffolk County Water Authority

INQUIRY#: 5152136.2s

January 05, 2018 5:52 pm DATE:



Copyright © 2018 EDR, Inc. © 2015 TomTom Rel. 2015.

NEW YORK

ppendix F

REPORTED RCRA LARGE QUANTITY GENERATORS GROUPED BY TONS OF RCRA GENERATION

- THOSE GENERATING 13.2 OR MORE TONS
 THOSE GENERATING 1.1 OR MORE TONS BUT LESS THAN 13.2 TONS
- THOSE GENERATING LESS THAN 1.1 TON

GENERATORS REPORTING 1.1 OR MORE TONS BUT LESS THAN 13.2 TONS RCRA HAZARDOUS WASTE GENERATION IN 1993,

CONTINUED				
EPA ID	GENERATOR NAME RENOLD INC RIP VAN WINKLE BRIDGE RITE-OFF INC RIVERSIDE PRINTERS ROBISON & SMITH INC ROCHESTER ELECRIIC & GAS CORP - JEFFERSO ROCHESTER FIECTRIC & GAS CORP - REFREE S	LOCATION CITY	RC GE	RA TONS NERATED
NYD002100873	RENOLD INC	WESTFIELD		12.541
NYD986933232	RIP VAN WINKLE BRIDGE	CATSKILL		1.629
NYD000726786	RITE-OFF INC	BAY SHORE		12.749
NYD981180888	RIVERSIDE PRINTERS	BUCHANAN		4.100
NYD012686457	ROBISON & SMITH INC	GLOVERSVILLE		10:800
NYD980537187	ROCHESTER ELECRTIC & GAS CORP - JEFFERSO	HENRIFTTA		6 970
NYD043069996	ROCHESTER ELECTRIC & GAS CORP - REFREE S	ROCHESTER		2 588
NYD002215184	ROCHESTER FORM MACHINE INC	ROCHESTER		6 723
NYD000692376	ROCHESTER GAS & ELECTRIC CORP - GINNA ST	ONTARIO		2 736
NYD043071141	ROCHESTER GAS & ELECTRIC CORP - RUSSELL	ROCHESTER	* .	3 202
NYD043078385	ROCHESTER GENERAL HOSPITAL	ROCHESTER	1.4	3 482
NYD002223642	ROCHESTER INSTITUTE OF TECHNOLOGY	ROCHESTER		9 161
NYD002220556	ROCHESTER INSTRUMENT SYSTEMS INC	ROCHESTER	•	11.709
NYD002220523	ROCHESTER METAL ETCHING	ROCHESTER		2 332
NYD986971604	ROCHESTER POLICE AND FIRE ACADEMY	ROCHESTER	٠,	3 040
NYD986983757	ROCHESTER RIVERSIDE CONVENTION CENTER	ROCHESTER		8 310
NYD986931152	ROME CITY OF DPU	ROME	•	10.667
NYD002220598	RON INK INC	RUCHESTER		9 261
NYD987034725	ROSCO INC	JAMATCA		1 276
NYD083534115	ROSWELL DARK CANCED INSTITUTE NYSDH	BILEFALO		10 005
NYD982535783	ROUSSEL LICIAE CORPORATION	MIDDLEPORT		3 500
NYD001520279	PSA CORPORATION	APDSLEV		0.388
NYD013081062	RUGES OLDSMORTLE INC	BHINEBECK		4.726
NYD000824581	SAFFTY KI FFN	SYPACISE	* **	6 050
NYD081876023	SAFETY KI FEN	CADVLICE		2 382
NYD986872869	SAFETY KI EEN	CURUES		2.302
NYD153876404	SAFEY KLEEN OU SERVICES	BILLERALO	•	7.220
NYD980534358	SAINT BONAVENTURE UNIVERSITY	ST RONAVENTURE		1.435
NYD990764474	RIVERSIDE PRINTERS ROBISON & SMITH INC ROCHESTER ELECTRIC & GAS CORP - JEFFERSO ROCHESTER ELECTRIC & GAS CORP - BEEBEE S ROCHESTER FORM MACHINE INC ROCHESTER GAS & ELECTRIC CORP - GINNA ST ROCHESTER GAS & ELECTRIC CORP - RUSSELL ROCHESTER GENERAL HOSPITAL ROCHESTER INSTITUTE OF TECHNOLOGY ROCHESTER INSTITUTE OF TECHNOLOGY ROCHESTER INSTRUMENT SYSTEMS INC ROCHESTER POLICE AND FIRE ACADEMY ROCHESTER RIVERSIDE CONVENTION CENTER ROME, CITY OF DPW RON INK INC ROSCO INC ROSWELL PARK CANCER INSTITUTE NYSDH ROUSSEL UCLAF CORPORATION RSA CORPORATION RUGES OLDSMOBILE INC SAFETY KLEEN SAFETY ROUP SEROTTA SPORTS SERVICE STATION SERVICE STATION SERVICE STATION RENTALS INC SHAW AERO DEVICES INC SHELL OIL COMPANY	ROCHESTER		8 556
NYD987037496	SCHNEIDER OIL CO INC	NAPI ES		1 376
NYD982271793	SCI SYSTEMS, INC	OUFGO		9.797
NYD075782987	SEARLES GRAPHICS INC	EAST PATCHOGUE	*	4 812
NYD002206480	SENTRY GROUP	ROCHESTER	and the second second	6.587
NYD982794489	SEROTTA SPORTS	MIDDLE GROVE	•	2.063
NYD986992170	SERVICE STATION	SAG HARBOR		2.294
NYD987039963	SERVICE STATION RENTALS INC	HAMBURG		1.147
NYD013518477	SHAW AERO DEVICES INC	WAINSCOTT		12.527
NYD980784003	SHELL OIL COMPANY	KINGS PARK		4.108
NYD981133358	SHELL OIL COMPANY	PLAINVIEW		3.423
NYD981184450	SHELL OIL COMPANY	ISLIP TERRACE	1	2.178
NYD982269979	SHELL OIL COMPANY	HUNTINGTON	• • • • • • • • • • • • • • • • • • • •	3.195
NYD982270019	SHELL OIL COMPANY	ROSLYN HEIGHTS		2.282
NYD982271223	SHELL OIL COMPANY	LAKE GROVE		6.750
NYD982720294	SHELL OIL COMPANY	FLORAL PARK		4.108
NYD986899805	SHELL OIL COMPANY	HEWLETT	•	6.750
NYD986932622	SHELL OIL COMPANY	PT. JEFFERSON		3.500
NYD986932648	SHELL OIL COMPANY	MELVILLE		7.150
NYD986932671	SHELL OIL COMPANY	DEER PARK		5.500
NYD986944684	SHELL OIL COMPANY	BOHEMIA		5.000
NYD986946176	SHELL OIL COMPANY	MASSAPEQUA		1.200
NYD987008067	SHELL OIL COMPANY	ELMONT		8.750
NYD987008083	SHELL OIL COMPANY	ASTORIA	•	8.500
NYD987028446	SHELL OIL COMPANY	MASSAPEQUA	f.	1.250
NYD987035391	SHELL OIL COMPANY	EAST MEADOW		3.900
NYD055852362	SHERIDAN CATHETER CORP.	ARGYLE		2.621
NYD077508380	SHERWIN WILLIAMS	GARDEN CITY		8.636
NYD030228415	SHERWIN WILLIAMS CO	CHEEKTOWAGA		11.489
NYD000706077	SHOREHAM NUCLEAR POWER STATION	WADING RIVER		4.505

Please refer to the introduction for an explanation of this list.

RCRA TONS

GENERATED

25.500

48.731

18.069

78.648

63.634

142.754

22.211

21.117

21.876

22.560

15.138

87.067

38.245

142.411

214.763 65.100

139.000

117.129

18.284

68.034

GENERATOR NAME

EPA ID

NYD002206571

NYD002104461

NYD000706077

NYD010026391

NYD008923526

NYD002239598

NYD002246023

NYD981877020

NYD099340408

NYD002209013

NYD025597048

NYD986904464

NYD982720914

NYD002104404

NYD002241669

NYD002215838

NYD044466910

NYD000631960

NYD001315266

NYD091970202

SHEPARD NILE

SHOREHAM NPS

SIMMONDS PRE SMITH CORONA CORP

SOUTHCO INC

SPECIAL META

SPRAYLAT COR

SPALDING

SHOREWOOD

SID HARVEY

SHERWOOD DIV OF HARSCO

SOMMERVILLE PACKAGING

SONOCO FIBRE DRUM, INC.

SOUTHERN CONTAINER CORP

SOUTHERN GRAVURE SERVICE

SPECIALIZED PRINTED FORMS

SPECTRUM FINISHING CORP

STANDARD MOTOR PRODUCTS

SPAULDING COMPOSITES COMPANY

STANDARD PRINTED CIRCUITS, INC.

NEW YORK

REPORTED RCRA LARGE QUANTITY GENERATORS GROUPED BY TONS OF RCRA GENERATION*:

GENERATORS REPORTING 13.2 OR MORE TONS RCRA HAZARDOUS WASTE GENERATION IN 1991, CONTINUED

- THOSE GENERATING 13.2 OR MORE TONS
- THOSE GENERATING 1.1 OR MORE TONS BUT LESS THAN 13.2 TONS

LOCATION CITY

MONTOUR FALLS

WADING RIVER

FARMINGDALE VALLEY STREAM

LOCKPORT

NORWICH

CORTLAND

ROCHESTER

TONAWANDA

DEER PARK

TONAWANDA

CALEDONIA

MT VERNON

SHERBURNE

PHOENIX

HONOEYE FALLS

GLOVERSVILLE

NEW HARTFORD

WEST BABYLON

LONG ISLAND CITY

- THOSE GENERATING LESS THAN 1.1 TON

		,				
NYD082758004	QUALICOAT, INC. QUANTARESOUR R&A SPECIALTY CHEMICAL CO INC RADAX IND RAWLINGS ADIRONDACK RECRA ENVIROMENTAL INC RED STAR EXPRESS REFINED SUGARS INC REICHHOLD REMINGTON ARMS COMPANY INC REMSSLAER POLYTECH INST REVERE COPPER PRODUCTS INC REYNOLDS METALS ROCH FORM MA ROCH G & E COR ROCHESTER STEEL TREATING ROEHLEN ENGR ROEHR CHEMICALS INC ROLLWAY BEARING ROTH BROS. SMELTING CORP RUCO POLYMER S&S INDUSTRIES SALT CITY COGENERATION PROJECT SAUGERTIES PKG. SCHENECTADY CHEMICALS INC. SCHENECTADY CHEMICALS, INC.	ROCHESTER			22.242	!
NYD980592448	QUANTARESOUR	SYRACUSE			126.602	!
HYD001311471	R&A SPECIALTY CHEMICAL CO INC	BROOKLYN	2		30.000	ļ -
NYD041296286	RADAX IND	WEBSTER	1.1		19.378	١,,
NYD982744914	RAWLINGS ADIRONDACK	DOLGEVILLE			533.400	1 -
NYD083527713	RECRA ENVIROMENTAL INC	TONAWANDĄ			41.170)
NYD986950020	RED STAR EXPRESS	BINGHAMTON			105.000	į .
NYD070572912	REFINED SUGARS INC	YONKERS		1	17.720	j.
NYD055054985	REICHHOLD	CHEEKTOWAGA			88.643	,
NYD002240638	REMINGTON ARMS COMPANY INC	ILION			409.594	, ,
NYD002430742	RENSSLAER POLYTECH INST	TROY		•	17.083	í
NYD071586127	REVERE COPPER PRODUCTS INC	ROME		98	8,271.450	j . ˈ
NYD056308315	REVERE COPPER PRODUCTS INC REYNOLDS METALS ROCH FORM MA ROCH G & E COR	MIDDLETOWN			24.641	
NYD002215184	ROCH FORM MA	ROCHESTER			27.400)
NYD043069996	ROCH G & E COR	ROCHESTER	•		21.630) .
NYD002220457	ROCHESTER STEEL TREATING	ROCHESTER			21.400)
NYD002210565	ROEHLEN ENGR	ROCHESTER			38.000	J
NYD000764936	ROEHR CHEMICALS INC	LONG ISLAND CITY			44.469	١.
HYD002228419	ROCH G & E COR ROCHESTER STEEL TREATING ROEHLEN ENGR ROEHR CHEMICALS INC ROLLWAY BEARING ROTH BROS. SMELTING CORP RUCO POLYMER S&S INDUSTRIES	LIVERPOOL			20.870)
NYD006977086	ROTH BROS. SMELTING CORP	EAST SYRACUSE		•	1,195.675	j
NYD002920312	RUCO POLYMER	HICKSVILLE			22.835	í
NYD052801990	RUCO POLYMER S&S INDUSTRIES SALT CITY COGENERATION PROJECT SAUGERTIES PKG. SCHENECTADY CHEMICALS INC SCHENECTADY CHEMICALS, INC. SCHENECTADY CHEMICALS, INC. SCHENECTADY CHEMICALS, INC. SCHEGEL CORPORATION SCHWEIZER A1 SCI SYSTEMS INC. SCOTT AVIATION DIV. OF FIGGIE INTERNATIO	BRONX			26.700	J
NYD986908994	SALT CITY COGENERATION PROJECT	SYRACUSE			326.159	•
NYD096935077	SAUGERTIES PKG.	SAUGERTIES			16.267	•
NYD000818807	SCHENECTADY CHEMICALS INC .	SCHENECTADY			34.298	į.
NYD002070100	SCHENECTADY CHEMICALS, INC.	SCHENECTADY			1,176.075	j
NYD002070118	SCHENECTADY CHEMICALS, INC.	SCHENECTADY		17	7,182.263	í
NYD990764474	SCHLEGEL CORPORATION	ROCHESTER			13.821	ļ
NYD002204436	SCHWEIZER A1	BIG FLATS			30.002	
NYD982271793	SCI SYSTEMS INC.	OWEGO	*		15.440	
NYD042569772	SCOTT AVIATION DIV. OF FIGGIE INTERNATIO	LANCASTER		•	293.206	,
NYD002066132	SCOTT PAPER	FORT EDWARD	,		49.224	ŀ
NYD213820830	SENECA ARMY	ROMULUS			140.299	,
NY0213820830	SENECA ARMY	ROMULUS	•		149.058	
NYD013518477		WAINSCOTT			29.501)
HYD000632141		BROOKLYN	*		24.557	•
HYD986941227		HAUPPAUGE			61.650	
NYD030271217		INWOOD		•	57.345	j

^{*} Please refer to the introduction for an explanation of this list. Also, please note that this State used a large quantity generator definition that is different from the federal definition.

296

1/11/2020 About Us Page 77 of 81

Appendix G

ABOUT US

About Shaw Development, LLC

Shaw Development, LLC (http://www.shawdev.com/) is a global fluids management specialist providing innovative component and system level solutions to OEM's within the commercial and military heavy duty ground vehicle markets. See corporate website: http://www.shawdev.com/About_Us (http://www.shawdev.com/about.html).

Shaw's aim is continuous and intelligent investment in research and core competence to develop processes, equipment and systems expertise establishing Shaw as a seamless extension of its customer's development team.

Shaw specializes in custom engineering, prototyping, short-run production verification and manufacturing of its customer's fuel system, hydraulic fluid line component, plastics injection molding and Diesel Emissions Fluid (DEF) challenges. Shaw's proven staff, dedicated to operational excellence, is poised to become your technology partner.

SHAW COMPANY HISTORY

Shaw Development is proud of its heritage. Currently owned by the third generation of Shaws, the company traces its roots through successful companies, challenging industries and great forbearers.

Frank Shaw started the first Shaw company in 1944. Shaw Metal Products was a New York based machine shop supporting the military through the end of World War II and the burgeoning regional aerospace market.

Shaw Aero Devices, Inc. was founded in 1954 to place higher emphasis on the development of intellectual property and to start building strength in engineering as the company's core capability. Frank's son, Jim Shaw, was the catalyst to grow Shaw Aero Devices into a global leader of engineered specialty aerospace components and systems. Combined with globally recognized test facilities, Shaw Aero Devices became the industry standard for a variety of fuel, oil and water and waste components and systems.

Shaw Development, LLC was formed in 1959 to transfer Shaw Aero Devices technology to ground vehicle markets. Shaw Aero Devices had developed lift and turn technology for fuel caps, which Shaw Development leveraged for on-road trucks, military, construction and mining vehicles. These caps have become standards for OEMs that either have robust operating environments, require additional features like 4-micron filtration, or simply need a cap that works effectively for long periods of time.

Shaw Development also successfully utilized aerospace refueling technology to make dramatic improvements in ground vehicle fast fueling systems. Historically, ground vehicle refueling systems utilized a simple float system that would cause pressure to build in the fuel tank. This lead to countless burst fuel tanks and/or over-filling the tanks wasting the fuel that spilled on the ground. Shaw Development's innovative solution introduced a pressure less refueling system that enabled the market to also innovate and move to composite rotationally molded fuel tanks. With broad appeal, Shaw has subsequently converted the majority of the OEM market to pressure-less refueling systems.

The third generation of the Shaw family assumed ownership in 2006. This transition began the modern transformation of Shaw Development. Shortly after, Shaw Development embarked on a series of strategies to provide broader support to a globally expanding market.

At a critical time of need for the country, Shaw Development developed a ballistic proof fuel system for an MRAP (mine resistance armor protected) program. Stemming the loss of life of US soldiers fighting was a paramount priority. These vehicles were effective at eliminating the deaths caused by roadside IEDs in that environment. Shaw Development's fuel system was critical in supporting that mission.

The company also started developing diesel exhaust fluid (DEF) reservoirs to support the imminent Selective Reduction Catalyst (SCR) requirements. Shaw Development expanded its test capabilities substantially and developed unique capabilities. Specializing in custom-engineered turnkey solutions, Shaw Development developed the broadest range of reservoir applications of any supplier in the market. Shaw Development engineered and validated solutions covering the fill cap and adapter, remote fill access, the multi-function head unit complete with sensors and the entire reservoir assembly. Shaw Development maintains high levels of intellectual property in this market segment.

Shaw Development moved into its current 50,000sf facility in 2008. This enabled the company to expand manufacturing operations with additional machining, welding, paint, assembly and test capabilities to support increasing production programs.

In 2009, the company vertically integrated plastic injection molding by acquiring Gulf Coast Mold. Shaw Development has invested considerably in this process since the acquisition by focusing on process control, uniform tool standards and enhanced use of hands-free tools and the use of robotic pickers to perform more of the work.

Between 2010 and 2013, major investments were made in people, process and products. Shaw Development became certified to ISO 14001. Shaw Development was recognized as the Manufacturer of the Year for the State of Florida. Shaw Development continued its focus on developing new products and providing custom-engineered solutions.

In 2014, Shaw Development began a 17,000sf expansion to its facility. This added capacity is necessary to support growth in new product production, demands for additional test facilities and to ensure the company continues to support new customer requirements.

1/11/2020 About Us Page 78 of 81

SHAW DEVELOPMENT COMPANY VISION

To be the leading provider of integrated solutions in select markets.

SHAW DEVELOPMENT COMPANY MISSION

To provide superior value through custom engineering and manufactured fluid management products in global markets.

SHAW DEVELOPMENT CORE VALUES

Respect: We respect each other and the work that we perform as a critical component of our business system. Each task is equally important.

Honesty: We are open and honest with each other in our work and interactions.

Trust: We recognize that trust must be earned. We strive to gain the trust of our fellow employees.

Motivation: We pride ourselves on self-motivation. We seek out worthwhile work and efficiency.

Responsibility: We take ownership of our actions and decisions. We perform to the best of our abilities and follow established methods.

Innovative: We believe that we must always look for new ideas and methods to improve our products, costs, and consistency.

Urgency: We believe that time is of the essence and that actions and requirements are addressed with great haste to assure the highest levels of satisfaction for the end customer.

SHAW DEVELOPMENT CERTIFICATIONS

ISO 14000

The ISO 14000 environmental management standards exist to help organizations (a) minimize how their operations (processes etc.) negatively affect the environment (i.e. cause adverse changes to air, water, or land); (b) comply with applicable laws, regulations, and other environmentally oriented requirements, and (c) continually improve in the above.

ISO 9001

The ISO 9000 family of standards relate to quality management systems and are designed to help organizations ensure they meet the needs of customers and other stakeholders.

The standards are published by ISO, the International Organization for Standardization and deals with the fundamentals of quality management systems, including the eight management principles on which the family of standards is based.

Shaw Development Environmental Policy

ENVIRONMENTAL POLICY STATEMENT

Shaw Development is committed to protecting the environment as a part of its business practice.

Compliance

We will comply with all applicable laws, regulations and permits and will implement procedures to assure compliance.

Prevention

We will employ procedures and systems designed to prevent activities or conditions that pose threats to the environment. We will minimize risk and protect our employees and the community in which we operate.

Communication

We will communicate our commitment to environmental protection to our employees, all persons working on behalf of the company and the public. We will ask for our employees help in meeting our goals.

Continuous Improvement

We will continuously seek opportunities to improve our understanding and adherence to these principles

SHAW DEVELOPMENT QUALITY POLICY

Shaw Development is committed to:

- · customer satisfaction
- continual improvement of our business processes
- compliance with all customer and regulatory requirements

CERTIFICATIONS (/CERTIFICATIONS_A/259.HTM)

TERMS (/TERMS.ASP)

1/11/2020 About Us Page 79 of 81

SHAW DEVELOPMENT (HTTP://WWW.SHAWDEV.COM/)

DIXON PUMPS (HTTP://DIXONPUMPS.COM/)

AEROX (HTTP://AEROX.COM/)

CONTACT US (/CONTACT-US_A/254.HTM)

PROPOSITION 65 (/ARTICLES.ASP?ID=264)

Shaw Development

25190 Bernwood Drive Bonita Springs, Florida 34135

MAP IT »

(https://www.google.com/maps/place/25190 + Bernwood + Dr, + Bonita + Springs, + FL + 34135/@26.3687729, -81.8023769, 17z/data = !3m1!4b1!4m5!3m4!1s0x882)

ShawParts.com (http://www.shawparts.com)
ISO 9001:2015
ISO14001:2004
ISO/TS 16949 (compliant)

FOR DOMESTIC/GLOBAL SALES & CUSTOMER SERVICE: TEAMSUPPORT@SHAWDEV.COM (mailto:teamsupport@shawdev.com)

[®] 2017 Shaw Development, All Rights Reserved

1/11/2020 Entity Information Page 80 of 81

Appendix H

NYS Department of State

Division of Corporations

Entity Information

The information contained in this database is current through January 10, 2020.

Selected Entity Name: SHAW AERO DEVELOPMENT, INC.

Selected Entity Status Information

Current Entity Name: SHAW AERO DEVELOPMENT, INC.

DOS ID #: 117896

Initial DOS Filing Date: MARCH 10, 1959

County: SUFFOLK **Jurisdiction:** NEW YORK

Entity Type: DOMESTIC BUSINESS CORPORATION **Current Entity Status:** INACTIVE - Merged Out (Dec 31, 2002)

Selected Entity Address Information

DOS Process (Address to which DOS will mail process if accepted on behalf of the entity)

JAMES R. SHAW PO BOX 80 WAINSCOTT, NEW YORK, 11975

Chief Executive Officer

JAMES R. SHAW PO BOX 80 WAINSCOTT, NEW YORK, 11975

Principal Executive Office

JAMES R. SHAW INDUSTRIAL ROAD EAST HAMPTON, NEW YORK, 11937 1/11/2020 Entity Information Page 81 of 81

Registered Agent

NONE

This office does not record information regarding the names and addresses of officers, shareholders or directors of nonprofessional corporations except the chief executive officer, if provided, which would be listed above. Professional corporations must include the name(s) and address(es) of the initial officers, directors, and shareholders in the initial certificate of incorporation, however this information is not recorded and only available by viewing the certificate.

*Stock Information

of Shares Type of Stock \$ Value per Share 1000 No Par Value

*Stock information is applicable to domestic business corporations.

Name History

Filing Date Name Type Entity Name

MAR 10, 1959 Actual SHAW AERO DEVELOPMENT, INC.

A **Fictitious** name must be used when the **Actual** name of a foreign entity is unavailable for use in New York State. The entity must use the fictitious name when conducting its activities or business in New York State

NOTE: New York State does not issue organizational identification numbers.

Search Results New Search

<u>Services/Programs</u> | <u>Privacy Policy</u> | <u>Accessibility Policy</u> | <u>Disclaimer</u> | <u>Return to DOS</u> <u>Homepage</u> | <u>Contact Us</u>