



Flood Risk Notification Program

Raul Barba, PE, CFM
CA Department of Water Resources
October 25, 2017





Flood Risk Notification Program

Program Description & Purpose:

Raise flood risk awareness and encourage preparation and action

For properties protected by the 1,600 miles of State-Federal Levees (Project Levees) in the Central Valley



- Annually notify property owners of flood hazards by sending notification letters
- In 2017: Mailed over 280,000 notices to owners of over 375,000 properties






Flood Risk Notification Program

Annual letter sent to each property owner stating:

- Their property is protected by a Project Levee
- Potential flood hazards associated with each individual parcel
- Encourage property owner to consider adopting a set of mitigation strategies



Please share this important notice with your tenants. Have it translated if necessary

ESTA NOTIFICACION CONTIENE INFORMACIÓN IMPORTANTE.

Far forer completals can see insplittes. Technola el as menerle.

Far preparates lines at 1.677.747.7475 a viales

water.ca.gov/myfloodrisk.





History

- Assembly Bill, Laird
- California Water Code § 9121
- California Water Code § 9130





California Water Code §9121

WAT § 9121

a. On or before September 1, 2010, and on or before September 1 of each year thereafter, the department shall provide written notice to each landowner whose property is determined to be entirely or partially within a levee flood protection zone.





- b) The Notice shall include statements regarding all the following:
 - 1) The property is located behind the levee.
 - 2) Levees reduce, but do not eliminate, the risk of flooding and are subject to catastrophic failure.
 - 3) If available, the level of flood risk as described in the flood control system report described in Section 9120 and a levee flood protection zone map prepared in accordance with Section 9130.





- 4) The State recommends that property owners in a levee flood protection zone obtain flood insurance, such as insurance provided by the Federal Emergency Management Agency through the National Flood Insurance Program.
- 5) Information about purchasing federal flood insurance.
- 6) The internet address of the Web site that contain the information required by the flood management report described in section 9141.
- Any other information determined by the department to be relevant.





- Phase 1 Prepare LFPZ maps by 12/31/08
- Phase 2 Sent first written notice (280,000) on 9/17/2010
- Phase 3 Send flood risk notice annually thereafter





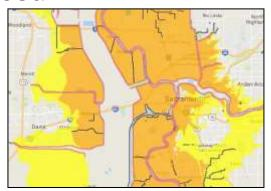
Levee Flood Protection Zone Maps

What They are:

- Identifies property owners receiving protection from 1,600 miles of State-Federal project levees
- A tool to identify landowners that will receive a Flood Risk Notice
- Based on best available information

What They Are Not:

- Not regulatory for FEMA's NFIP or CVFPB designated floodways
- Not frequency or event based





Yearly Actions


- Parcel Data
- Python Script
- Printing Services
- Design of the Flyer
- Postage (USPS)
- Public Response
 - 200+ Phone calls; 30+emails





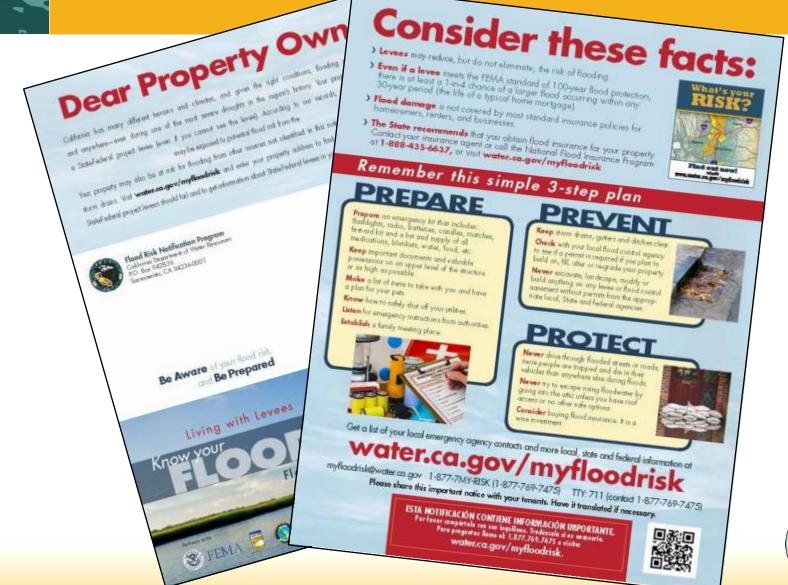
Flood Risk Notice 2017

- Meets water code and legislative requirements
- Provides Multiple benefits to property owners



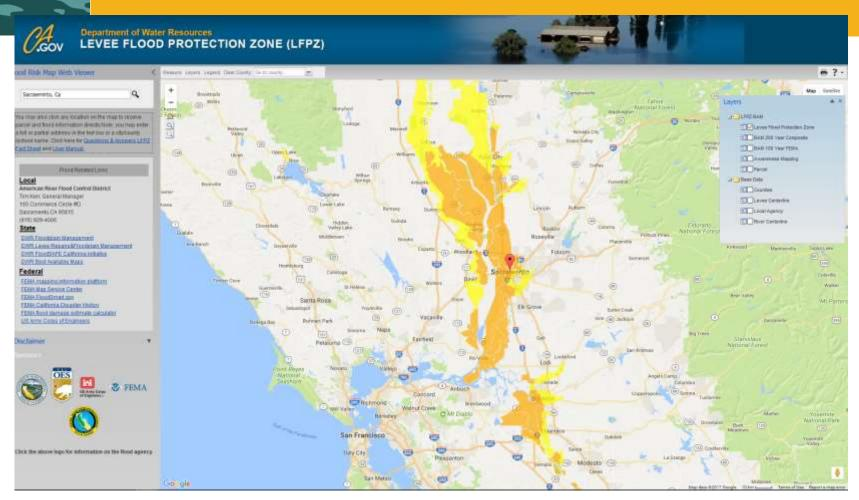
Flood

Flood Risk Notice 2017





Flood Risk Notice Website



http://gis.lfpz.water.ca.gov/lfpz/







Questions?