

Agenda Item B.1 **PUBLIC WORKSHOP**

Meeting Date: March 21, 2019

TO: Planning Commission Chair and Members

FROM: Peter T. Imhof, Planning and Environmental Review Director

CONTACT: Anne Wells, Advance Planning Manager

Andy Newkirk, Senior Planner J. Ritterbeck, Senior Planner

Revised Draft New Zoning Ordinance – Open Space, Height, Floor Area, SUBJECT:

Fences and Hedges, Outdoor Storage, and ESHA

RECOMMENDATION:

Receive a presentation, allow public comments, and provide feedback on the Revised Draft New Zoning Ordinance (NZO) with focus on the questions and issues that are highlighted on pages 43-55 of the Key Issues Guide (Open Space, Height, Floor Area, Fences and Hedges, Outdoor Storage, and ESHA).

Please bring the color copy of the Key Issues Guide that was included as Attachment 1 to the Planning Commission staff report for the February 25, 2019 workshop. Alternatively, the Key Issues Guide is attached here or is available in hard copy at City Hall and City Library, or can be downloaded at http://www.GoletaZoning.com.

Approved By:

Peter T. Imhof

Planning Commission Secretary

Prepared By:

Advance Planning Manager


ATTACHMENTS:

1. Revised Draft New Zoning Ordinance Key Issues Guide

Attachment 1

Revised Draft New Zoning Ordinance Key Issues Guide

Key Issues Guide





This Key Issues Guide provides a summary of the Revised Draft New Zoning Ordinance's consistency with the General Plan, consistency with State and Federal Law, and important changes to key topics identified by the public and the Planning Commission both during and after the public review of the previous 2015 Draft New Zoning Ordinance.




Table of Contents

Goleta NZO Key Issues Guide – Workshop 1	1
Guiding Policies	1
Applicable Laws and Regulations	23
Goleta NZO Key Issues Guide – Workshop 2 and 3	31
Review Authorities and Permit Procedures	31
Permit Types	39
Goleta NZO Key Issues Guide – Workshop 4	43
Open Space, Height, Floor Area, Fences and Hedges, Outdoor Storage, and ESHA	43
Goleta NZO Key Issues Guide – Workshop 5	57
Parking and Loading, Signs, and Lighting	57
Goleta NZO Key Issues Guide – Workshop 6	67
Energy, Housing, Community Assembly, Mobile Vendors, and Accessory Uses	67
Attachment A - Land Use Comparison Table: General Plan to Revised Draft Z	

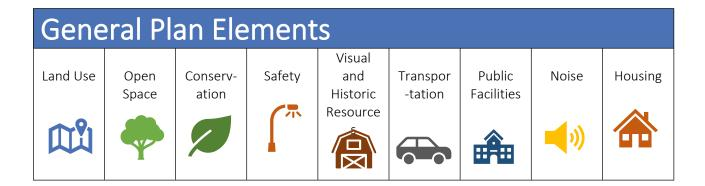
February 2019

This page intentionally left blank

Goleta NZO Key Issues Guide – Workshop 1

Guiding Policies

The City's Zoning Ordinance is intended to support goals identified in the City's General Plan. The General Plan is separated into several categories or "elements", as detailed below. The Revised Draft New Zoning Ordinance (NZO) has been rewritten and restructured to specifically implement all applicable land use-related policies within all Elements of the City's General Plan. The NZO will help to support, fulfill, or implement each of these policies, the combination of which describes the desired "end state" for the community in the future.



Applicable General Plan Policies by Element



This Key Issues Guide is intended to specifically show and discuss how the Revised Draft NZO will meet each Element's applicable policies.

February 2019



Land Use Element

General Plan Policy LU 1.5: Compatibility of Existing and New Industrial Areas with Adjacent Residential Development

Description:

The Zoning Code shall include performance standards that will mitigate the effects of industrial uses and development on nearby residential areas. These standards shall include: air pollution, dust, noise, drainage/stormwater runoff, water pollution, light pollution, visual impacts, and truck traffic.

Does the NZO fulfill this policy?

✓

Industrial development standards have been integrated throughout the NZO in order to protect Residential land uses, specifically in Chapter 17.10 [Industrial Districts].

General Plan Policy LU 1.7: New Development and Protection of Environmental Resources

Description:

Approvals of all new development shall require adherence to high environmental standards and the preservation and protection of environmental resources, such as environmentally sensitive habitats, consistent with the standards set forth in the Conservation Element and the City's Zoning Code.

Does the NZO fulfill this policy?

✓

Environmentally sensitive habitat area (ESHA) preservation and protections have been added to the NZO in Chapter 17.30.

General Plan Policy LU 1.8: New Development and Neighborhood Compatibility

Description:

Approvals of all new development shall require compatibility with the character of existing development in the immediate area, including size, bulk, scale, and height. New development shall not substantially impair or block important viewsheds and scenic vistas, as set forth in the Visual and Historical Resources Element.

Does the NZO fulfill this policy?

✓

Neighborhood compatibility required as part of Design Review (Chapter 17.58). Protections for public views are added throughout the entire NZO, while private views may be considered during review.

General Plan Policy LU 1.13: Adequate Infrastructure and Services

Description:

For health, safety, and general welfare reasons, approvals of new development shall be subject to a finding that adequate infrastructure and services will be available to serve the proposed development in accordance with the Public Facilities and Transportation Elements.

Does the NZO fulfill this policy?

✓

A finding of adequate infrastructure and services is a requirement for approval of a project. (Finding A. within Common Procedures (Chapter 17.52)).



Land Use Element

General Plan Policy LU 2.2: Residential Densities Description: Does the NZO All proposed residential projects shall be consistent with the fulfill this policy? recommended standards for density and building intensity set forth in this plan. The recommended densities are maximum The requirements of this policy are permitted but are not guaranteed. Density of development included in §17.03.070 in addition to the general development standards allowed on any site shall reflect site constraints, including ESHA, flooding, geological and natural hazards, stormwater, throughout the NZO that require adequate hazardous materials, significant public and private views, services, neighborhood compatibility, and excessive noise, archaeological or cultural resources, lack of avoidance and protection of ESHA and other sensitive and protected resources. adequate services, and adjacent residential densities. General Plan Policy LU 2.3: Residential Development Standards Description: Does the NZO The following standards or criteria shall be applicable to fulfill this policy? residential development proposals: a) The privacy of existing residential uses in the immediate area shall be protected in the design of new or expanded structures; Residential development standards have b) Solar access of residential uses shall be protected in the been incorporated into NZO through design of new or expanded structures; and Design Review (Chapter 17.58), which c) Proposals for construction of new or expanded homes shall reviews protection of privacy, views, solar be required to have a size, bulk, scale, and height that are access, and neighborhood compatibility. compatible with the character of the immediate existing neighborhood. General Plan Policy LU 2.7: High-Density Residential

Description:

Housing for special needs populations may be approved at higher densities if the City finds that the impacts to traffic, public facilities and services, biological resources, air and water quality, visual resources, or other environmental resources would not be higher than the base density.

Does the NZO fulfill this policy?



The requirement of this policy is included in §17.07.030(A).

February 2019 3



The Land Use Element

General Plan Policies LU 3.3: Mixed Uses, 3.4: Old Town Commercial, 3.7: General Commercial, and 7.4: Agricultural

Description:

Conditional Use Permit approval is required for:

LU 3.3 – Mixed Uses:

Development densities up to 12 units per acre in appropriate locations that are compatible with adjacent uses.

LU 3.4 – Old Town Commercial:

Visitor-serving commercial uses, including transient lodging; significant expansion of existing heavy commercial uses; and any Residential or Office use on second floor or behind the portion of a building adjacent to the street.

LU 3.7 – General Commercial:

Heavy commercial uses that may cause noise, air emissions, hazardous materials, or excessive light and glare.

LU 7.4 – Agricultural:

In Agriculture zones, retail sale of certain produce and products grown either on-site or off-site.

Does the NZO fulfill this policy?

Within the NZO, approval of a Conditional Use Permit is required for each of these uses.

General Plan Land Use Tables

Description:

All allowable uses and standards are listed within the following tables in the General Plan:

Table 2-1 (Residential),

Table 2-2 (Commercial),

Table 2-3 (Office & Industrial), and

Table 2-4 (Other).

Does the NZO fulfill this policy?

These use regulations have been incorporated into the NZO throughout Part II [Base Zone Districts] as well as through use-specific development standards for various types of listed permitted uses. See Attachment A [Land Use Comparison Table: General Plan to Revised Draft Zoning Ordinance for more details on consistency with these tables.



Land Use Element

General Plan Implementation Action LU-IA-1: Preparation and Adoption of New Zoning Code and Map

Description:

A new zoning code to replace the County zoning code adopted by the City upon incorporation must be prepared and adopted by the City Council. The new Zoning Code and Zoning Map are required to implement the policies set forth in the Land Use and other Elements of this plan. A single, unified zoning code that includes zoning regulations applicable to inland areas and the Coastal Zone is anticipated. The portion of the zoning code applicable to the Coastal Zone will be subject to certification by the California Coastal Commission.

Does the NZO fulfill this policy?



Adoption of the NZO and Zoning Map will fulfill the first portion of this Implementation Action. After adoption, the portion of the NZO applicable to the Coastal Zone will be submitted to the California Coastal Commission for review and certification.

General Plan Implementation Action LU-IA-4: Neighborhood Compatibility Ordinance/Program

Description:

This program may consist of two parts: design criteria and a neighborhood compatibility ordinance (NCO). The NCO may be included within the new zoning code and could include standards for residential districts pertaining to Floor Area Ratios, height, bulk and scale, coverage by impervious surfaces, off-street parking, and other standards that are appropriate to provide for compatibility of new development and remodels with existing development in the immediate neighborhood, ensure access to sunlight and air, protect scenic views, and maintain privacy.

Does the NZO fulfill this policy?



Rather than creating a separate NCO, the NZO incorporates site development standards as well as Design Review (Chapter 17.58) standards that cover maximum allowable floor areas for various lot sizes, lot coverage, overall height, size/bulk/scale, and parking requirements, as well as other standards such as lighting, noise, landscaping and drainage.

General Plan Policy LU-IA-5: Transfer of Development Rights Ordinance/Program

Description:

This measure is intended to create an ordinance prescribing procedures for transfer of development rights from parcels within Goleta that may not be buildable due to policy limitations associated with habitat resources to receiving sites designated by the Land Use Plan map for residential use. In addition to the ordinance, the program would need to identify both sending and receiving sites and describe the procedures applicable to approval of individual density transfers. In order to facilitate regional planning goals, the program may include the consideration of areas outside the City's jurisdiction as sender and/or receiver sites.

Does the NZO fulfill this policy?



Chapter 17.65 discusses Development Agreements, which a TDR could currently be processed under. If desired by the Council, Planning staff may be able to add a TDR Ordinance/Program to develop specific procedures, goals, and standards its Annual Work Program sometime in the future.



Open Space Element

General Plan Policy OS 1.3: Preservation of Existing Coastal Access and Recreation

Description:

Goleta's limited Pacific shoreline of approximately two miles provides a treasured and scarce recreational resource for residents of the city, region, and state. Existing public beaches, shoreline, parklands, trails, and coastal access facilities shall be protected and preserved and shall be expanded or enhanced where feasible.

Does the NZO fulfill this policy?

✓

Chapter 17.25 [Coastal Access] adds requirements for the dedication of new access and improvement of existing public access to and along the coast.

General Plan Policy OS 1.4: Mitigation of Impacts to Lateral Coastal Access

Description:

New development, including expansions and/or alterations of existing development, shall be sited and designed to avoid impacts to public access and recreation along the beach and shoreline. If there is no feasible alternative that can eliminate all access impacts, then the alternative that would result in the least significant adverse impact shall be required. Impacts shall be mitigated through the dedication of an access and/or trail easement where the project site encompasses an existing or planned coastal accessway, as shown on Figure 3-1.

Does the NZO fulfill this policy?

✓

Chapter 17.25 [Coastal Access] includes design standards for the protection of existing coastal access and mitigation for any impacts to existing access. The mitigation discussion from Policy OS 2.7 has been added to discuss situations where/when lateral coastal access is impacted.

General Plan Policy OS 1.9: Siting and Design of Lateral Accessways

Description:

Public accessways and trails shall be an allowed use in environmentally sensitive habitat areas (ESHAs).

Does the NZO fulfill this policy?

✓

§17.25.040 [Access Design Standards] includes standards for lateral shoreline accessways and trails and access trails are an allowable use within all ESHA. Mitigations for impacts to ESHA by accessways is discussed in §17.30.040 [Mitigation of Impacts].

General Plan Policy OS 2.3: Preservation of Existing Vertical Accessways

Description:

Existing public vertical coastal access facilities shall be protected and preserved and shall be expanded or enhanced where feasible.

Does the NZO fulfill this policy?



§17.25.020 [Applicability] includes design standards for the protection of existing coastal access as well as requiring mitigation for any impacts to existing vertical access.



Open Space Element

General Plan Policy OS 2.4: Mitigation of Impacts to Vertical Coastal Access

Description:

New development, including expansions and/or alterations of existing development, shall be sited and designed to avoid impacts to public vertical accessways to the shoreline unless a comparable, feasible alternative is provided. If there is no feasible alternative that can eliminate all access impacts, then the alternative that would result in the least significant adverse impact shall be required. Impacts shall be mitigated through the dedication of an access and/or trail easement in the general location where the project site encompasses an existing or planned coastal accessway, as shown on 3-1.

Does the NZO fulfill this policy?

✓

§17.25.040 [Access Design Standards] includes objectives and standards for shoreline accessways and trails and §17.25.040(C) specifically addresses vertical access.

General Plan Policy OS 2.6: Prescriptive Vertical Access Rights

Description:

Public prescriptive vertical access rights to the shoreline may exist in certain areas within Goleta. Development or uses shall not interfere with the public's right of access to the sea where such right has been acquired through historic use or legislative authorization. Where there is substantial evidence that such rights exist, these rights shall be protected through public acquisition measures or through conditions imposed on approvals of permits for new development.

Does the NZO fulfill this policy?



NZO §17.25.050 [Prescriptive Rights] includes a requirement that development not interfere with or diminish established rights for public access to the ocean and allowing flexibility in accommodating both new development and continued historic public parking and access.

General Plan Policy OS 2.7 – Siting and Design of Vertical Accessways

Description:

Public vertical accessways and trails shall be an allowed use in ESHAs.

Does the NZO fulfill this policy?



§17.25.040 [Access Design Standards] includes standards for vertical shoreline accessways and trails and access trails are an allowable use within all ESHA. Mitigations for impacts to ESHA by accessways is discussed in §17.30.040 [Mitigation of Impacts].

General Plan Policy OS 3.2: Coastal Access Parking

Description:

Adequate public parking shall be provided and maintained to serve coastal access and recreation uses to the extent feasible.

Does the NZO fulfill this policy?



§17.25.040(B) includes discussion on required public parking within Coastal areas, including ADA parking.



Open Space Element

General Plan Policy OS 3.3: Signage for Coastal Access

Description:

Coastal access signage should be provided as follows: a) Distinctive logo signs or markers consistent with visual resources may be provided for the California Coastal Trail, the Coastal Bluff-Top Trail, and the Anza Trail; b) Coastal access signs shall be provided at appropriate locations within street and highway rights-of-way to direct visitors to coastal access sites, including signs at appropriate locations along the California Department of Transportation right-of-way for US-101; and c) Coastal access signs shall be provided at entrances to public coastal access parking lots.

Does the NZO fulfill this policy?



§17.25.040(B)(6) includes discussion on required signage for public parking areas within Coastal areas, which includes the three additional criteria from this Policy.

General Plan Policy OS 8: Protection of Native American and Paleontological Resources

Objective:

To identify and protect prehistoric and historic cultural sites and resources from destruction or harmful alteration.

Does the NZO fulfill this policy?



Chapter 17.43 [Cultural Resources] requires studies to analyze potential impacts to protected cultural resources and provides specific development standards and mitigation for development near resources. Cultural Resources added as a defined term.

General Plan Policy OS-IA-1: Preparation and Adoption of New Zoning Code

Description:

A new zoning code to replace the County Zoning Code adopted by the City upon incorporation must be prepared and adopted by the City Council. The new zoning code shall include an open space overlay district and establish requirements for dedications or reservations of lands for parks, coastal access, trails, and open space.

Does the NZO fulfill this policy?



Chapter 17.25 [Coastal Access] requires dedication of public access to the coast and §17.28.040(B) requires new parks or open space as part of an Inclusionary Housing project seeking a reduction of required affordable units.



Conservation Element

General Plan Policy CE 1: Environmentally Sensitive Habitat Area Designations and Policies

Objective:

To identify, preserve, and protect the City's natural heritage by preventing disturbance of ESHAs.

Does the NZO fulfill this policy?

✓

Chapter 17.30 [Environmentally Sensitive Habitat Areas] contains numerous development standards and requirements that address each of the policies of CE 1. Specific protective standards are discussed in detail for all known types of known ESHA throughout the City.

General Plan Policy CE 1.3: Site-Specific Studies and Unmapped ESHAs

Description:

Any area not designated on the ESHA map in Figure 4-1 that meets the ESHA criteria for the resources specified in CE 1.1 shall be granted the same protections as if the area was shown on the map. Proposals for development on sites where ESHAs are shown on the map or where there is probable cause to believe that ESHAs may exist shall be required to provide the City with a site-specific biological study.

Does the NZO fulfill this policy?



Chapter 17.30 [Environmentally Sensitive Habitat Areas] requires site-specific initial site assessments as well as biological studies for development within 300 feet of mapped ESHA and unmapped areas that meet the definition of ESHA.

General Plan Policy CE-IA-1: Preparation of New Zoning Code

Description:

The new zoning code shall include an ESHA overlay zone that establishes regulations to protect habitat resources, including habitats for special-status species. The zoning code shall also include provisions to implement protections of native woodlands, agricultural lands, and provisions for BMPs for stormwater management in new development.

Does the NZO fulfill this policy?



Chapter 17.30 [Environmentally Sensitive Habitat Areas], establishes regulations to protect sensitive habitat and resources. The NZO also includes provisions for woodlands and agricultural lands, as well as provisions for Best Management Practices (BMPs) for stormwater management associated with new development (i.e., grading, earthmoving, and vegetation clearance) within or near ESHA. The regulations for ESHA in the NZO effectively serve as a Citywide protective overlay.

General Plan Policy CE 2.2: Streamside Protection Areas (SPA)

Description:

Prohibition of development within a SPA; however, reductions to the SPA (to less than 100 feet) are allowed under certain circumstances.

Does the NZO fulfill this policy?



A requirement for approval of a Major Conditional Use Permit has been added in §17.30.070(B)(2) for a reduction of the SPA buffer to less than 100 feet.



Safety Element

protection structures while siting development

safely, maintaining shoreline sand supply, and

providing safe lateral and vertical shoreline

access.

General Plan Policy SE 1.3: Site-Specific Hazards Studies Does the NZO Description: ✓ Applications for new development shall consider fulfill this policy? exposure to coastal and other hazards. Where appropriate, an application for new development shall include a geologic/soils/ geotechnical study and any other studies that identify geologic hazards affecting the proposed Chapter 17.32 [Hazards] includes requirements for a project site and any necessary mitigation. The site-specific initial assessment to screen for any study report shall contain a statement certifying potential hazards on sites and a follow-on special that the site is suitable for the proposed report for any hazards determined to exist onsite, development and that it will be safe from including coastal, geological, and fire safety hazards. geologic hazards. The report shall be prepared and signed by a licensed certified engineering geologist or geotechnical engineer, subject to review and acceptance by the City. General Plan Policy SE 2: Bluff Erosion and Retreat Does the NZO fulfill this policy? Objective: Chapter 17.32 [Hazards] contains numerous To ensure safe siting of bluff-top buildings and development standards and general requirements other development and to avoid the need for that address subpolicies of SE 2, including bluff-top shoreline erosion-control structures. setbacks, shoreline armoring, and bluff face development. General Plan Policy SE 3: Beach Erosion and Shoreline Hazards Does the NZO ✓ fulfill this policy? Objective: Chapter 17.32 [Hazards] contains numerous To minimize or eliminate the need for shoreline development standards and requirements that

address subpolicies of SE 3, including prohibiting new

permanent structures in bluff-top setbacks, requiring

engineering reports, requiring Minor Conditional Use

approval for temporary beach structures, and restricting shoreline protection devices.



Safety Element

General Plan Policy SE 3.3 Temporary Structures

Description:

Temporary structures seaward of the top of the coastal bluff shall be allowed subject to approval of a discretionary permit. The findings for approval shall include the requirement that the temporary structure not substantially interfere with lateral or vertical beach access or adversely impact coastal processes. Temporary structures are structures that will be retained no longer than 3 years. Standards for review of temporary structures and the appropriate permit process shall be included in the new zoning code.

Does the NZO fulfill this policy?

✓

§17.56.050 [Additional Finding for Coastal Zone] requires a finding that a temporary use or structure not substantially interfere with lateral or vertical beach access or adversely impact coastal processes. The permit process has been added in Chapter 17.61 [Coastal Development Permit] and a definition for Temporary Structures has been added.

General Plan Policy SE 4: Seismic and Seismically Induced Hazards

Objective:

To minimize the potential for loss of life and property and economic and social disruption resulting from seismic events and seismically induced hazards.

Does the NZO fulfill this policy?



§17.32.050 [Hazards – Geologic Hazards] contains numerous development standards and requirements that address the subpolicies of SE 4, including requiring geotechnical and/or soils studies, setbacks from active faults, and tsunami run-up assessments. §17.53.020(M) exempts seismic retrofits from requiring zoning permits.

General Plan Policy SE 5: Soil and Slope Stability Hazards

Objective:

To promote safely sized, sited, and designed development in erosion-prone hazard areas. To reduce the potential loss of both public and private property in areas subject to steep slopes and erosion hazards.

Does the NZO fulfill this policy?



Chapter 17.32 [Hazards] contains numerous development standards and requirements that address the subpolicies of SE 5, including requiring geotechnical and/or soils studies, landslide assessments, and avoiding slopes greater than 25 percent.



General Plan Policy SE 6: Flood Hazards Does the NZO fulfill this policy?

Objective:

To minimize damage to structures and the danger to life caused by stream flooding, dam failure inundation, and other flooding hazards. Chapter 17.32 [Hazards] contains numerous development standards and requirements that address the subpolicies of SE 6, including requiring an initial site assessment for projects in areas subject to tsunami run-up, high seas, ocean waves, storms, tidal scour, and flooding. §17.31.030(B) requires a 50-foot setback from streambanks and flood control channels.

General Plan Policy SE 7: Urban and Wildland Fire Hazards

Objective:

To reduce the threat to life, structures, and the environment caused by urban and wildland fires.

Does the NZO fulfill this policy?

✓

§17.32.060 [Hazards – Fire Safety] contains several development standards and requirements that address the subpolicies of SE 7, including requiring new development be sited, designed, and constructed in accordance with National Fire Protection Association standards to minimize fire hazards, as well as managing fire fuels or other onsite fire risk hazards, and having adequate water service for sprinklers.

General Plan Policy SE 8: Oil and Gas Industry Hazards

Objective:

To minimize the risk of potential short- and long-term hazards associated with the operation of the Venoco Ellwood facilities and other oil and gas extraction, processing, and transportation facilities.

Does the NZO fulfill this policy?



Chapter 17.37 [Oil and Gas Facilities], prohibits the construction of any new oil and gas facilities except for pipelines with approval of a Major Conditional Use Permit. Additional development standards provide for the siting, storage, aesthetics, setbacks, maintenance, and eventual abandonment and site restoration for these facilities. All other existing facilities in the City are subject to the provisions of Chapter 17.36 [Nonconforming Uses and Structures].

Safety Element General Plan Policy SE 9: Airport-Related Hazards Does the NZO fulfill this policy? Chapter 17.16 [AE – Airport Environs Overlay District] Objective: contains standards and requirements to address the To minimize the risk of potential hazards subpolicies of SE 9, including allowable uses and associated with aircraft operations at the Santa population densities within the Clear and Approach Barbara Airport. Zones and requiring acoustical analyses to ensure public safety. If SBCAG updates the ALUCP, City staff will update the -AE Overlay to reflect any changes that affect the City. General Plan Policy SE 10: Hazardous Materials and Facilities Does the NZO ✓ fulfill this policy? §17.39.070 [Performance Standards – Hazardous Materials] requires the use, handling, storage, and transportation of hazardous materials to comply with provisions of the CA Hazardous Materials Regulations Objective: and the CA Fire and Building Code, as well as the laws To minimize injuries, illnesses, loss of life and and regulations of the CA Department of Toxic property, and economic and social disruption Substances Control, the Santa Barbara County Fire due to potential upsets associated with the Department, and the Santa Barbara County Office of storage, use, handling, and transport of Emergency Management. There are also several hazardous materials, and to ensure proper development standards and requirements that oversight of hazardous waste sites within the address the subpolicies of SE 10, including requiring a City. risk assessment and identifying and properly

Note: Chapter 17.39 [Performance Standards] is a new Chapter in the NZO, with a focus on air quality, liquid and solid waste, noise, and hazardous waste.

mitigating any contaminated soils found on a site.

General Plan Policy SE-IA-1: New Zoning Code

Description:

The City's new zoning code shall include regulations for a hazard overlay zone to address seismic and other geologic hazards, coastal hazards, flooding, and wildland fire hazards. In addition, the new zoning code should include regulations for an airport approach overlay zone.

Does the NZO fulfill this policy?

Chapter 17.16 [AE- Airport Environs Overlay District], 17.31 [Floodplain Management], and 17.32 [Hazards] contain regulations and development standards to address airport safety, flooding, geologic, coastal, and fire hazards. As with ESHA, these regulations effectively serve as a Citywide protective overlay.

February 2019



Visual and Historic Resources Element

General Plan Policy VH 1: Scenic Views				
	Does the NZO fulfill this policy?	✓		
Objective: To identify, protect, and enhance Goleta's scenic resources and protect views or vistas of these resources from public and private areas.	Throughout the NZO are many specific protections to preserve scenic coastal views and natural features, such as of the ocean, the Channel Islands, the bluffs, and sloughs. Protections are also afforded to creek and riparian corridors, agricultural areas, woodlands, and open spaces, as well as of the foothills and mountains. Additionally, private views are given consideration when analyzing new development when determining the neighborhood compatibility of a project.			
General Plan Policy VH 2: Local Scenic	Corridors			
Objective: To protect and enhance the visual character and public views within and from Goleta's scenic corridors and locations from which scenic vistas can be enjoyed.	Does the NZO fulfill this policy? Through the Planning and Design Review process, development, including landscaping, buildings, lighting, signage, etc., is required to be visually compatible with scenic corridors and the existing scenic quality of the surrounding area.			
General Plan Policy VH 3: Community Character				
	Does the NZO fulfill this policy?	✓		
Objective: To protect and enhance Goleta's visual character.	The development standards and the Design Review process ensures that the visual character of the City's agricultural areas, open spaces, prominent natural features, and existing low-density neighborhoods are not negatively impacted visually by new development. Unique qualities of each neighborhood are considered during the design of the site and building layouts to ensure a pedestrian-scale and to maximize the use of public spaces and reduce the size and number of signs throughout a development to only that which is functionally necessary.			



sign regulations. In addition, a

be included.

Historic Resources Overlay Zone shall

Visual and Historic Resources Element

General Plan Policy VH 4: Design Review Does the NZO fulfill this policy? The Design Review Board conducts Design Review for larger development (e.g., single-family dwellings and large additions, Objective: all multi-family, retail commercial, industrial, and office To preserve, protect, and enhance developments) that have the potential to impact the Goleta's character through high surrounding neighborhood. Further, the DRB is tasked to review all new development with Old Town (Chapter 17.19 – [-OTH Old quality design. Town Heritage Overlay District]) as well as all new or redesigned signage throughout the City (§17.40.060) and any changes to a project, including landscaping that was previously subject to DRB review (§17.58.040(B)(1)(a)). General Plan Policy VH 5: Historic Resources Does the NZO In Process fulfill this policy? The City is currently developing a Historic Resource Preservation Objective: To identify, protect, and encourage Ordinance. Once this Ordinance is adopted, it will be codified preservation of significant within the NZO in Chapter 17.33 [Historic Resource architectural, historic, and Preservation]. In the interim, the current NZO includes a prehistoric sites, structures, and development standard that requires any structure that is listed properties that comprise Goleta's on a historic registry or is 50 years or older to obtain City review heritage. and approval prior to any demolition or relocation activities (§17.29.020(B)) in order to protect significant architectural resources. General Plan VH-IA-1: Preparation and Adoption of New Zoning Code Description: Does the NZO ✓ The new Zoning Code may include fulfill this policy? requirements for design review, The NZO has incorporated development standards for each of appropriate development standards, the issue areas of this Implementation Action, which are parking regulations, wireless included as Chapter 17.58 [Design Review], Chapter 17.38 communications regulations, and [Parking and Loading], Chapter 17.42 [Telecommunications

February 2019 15

Facilities], Chapter 17.40 [Signs], and a reserved Chapter for

Historic Resource Preservation (Chapter 17.33).



Transportation Element

General Plan Policy TE 2: Transportation Demand Management Does the NZO fulfill this policy? Throughout the NZO are numerous development Objective: standards aimed to reduce transportation demand, To attempt to influence individual travel including several incentives for developers to increase

behavior, particularly by workers at largerscale employers, to lower future increases in peak-hour commute trips and other trips by persons in single-occupancy vehicles.

density, reduce onsite parking spaces, as well as promote commuting by bicycle by providing bike racks and connecting to bike paths and bike lanes. Other Transportation Demand Management (TDM) strategies include Home Occupations (§17.41.170), Live/Work units (§17.41.180), and reduced parking requirements for Mixed-Use Development (§17.38.040(A)(1)).

General Plan Policy TE 9: Parking

Objectives:

To ensure that an adequate amount of parking is provided to accommodate the needs of existing, new, and expanded development, with convenient accessibility and attention to good design. To assure that on- and off-street parking is responsive to the varying and unique needs of individual commercial areas and residential neighborhoods.

Does the NZO fulfill this policy?

The NZO continues to require adequate, well-designed onsite parking to both meet the needs of each use type as well as protect surrounding residential neighborhood streets, but recognizes that current changes in modes of transportation, and TDM programming can allow a degree of variability and reduction in required spaces (§17.38.050).

General Plan Policy TE 9.7: Shared (Joint Use) Parking

Description:

The City's new Zoning Code shall include provisions to allow consideration and approval of proposals for shared parking for multiple uses on a single site and/or adjacent sites where some proposed uses have peak demand in the daytime while the peak demand for other uses is in the nighttime hours. The intent shall be to promote efficient use of parking areas and to reduce the amount of paved or impervious surfaces.

Does the NZO fulfill this policy?

The NZO includes a provision allowing the Review Authority for a proposed project to consider allowing conjunctive parking agreements as a part of a development where off-site parking could be used to efficiently reduce the amount of paved parking lot area on-site. (§17.38.050(D)(4)).



Transportation Element

General Plan Policy TE 13: Mitigating Traffic Impacts of Development

Does the NZO fulfill this policy?

Objective:

To ensure that new development is supported by adequate capacities in transportation systems, including city streets and roads, without reducing the quality of services to existing residents, commuters, and other users of the city street system.

To ensure that all proposed new larger-scale development does not overburden or lower the level of service (LOS) of the City's streets, traffic analyses and technical reports are standard requirements during the environmental review of a new project. To address potential negative effects, traffic impact fees are typically collected to help maintain or expand the City's transportation infrastructure, or off-site improvements may be determined necessary in order to mitigate significant, project-specific impacts to the street system as part of the project's approval.

General Plan Policy TE-IA-5: Parking In-Lieu Fee Program for Old Town

Description:

The City will consider establishing regulations in the new zoning code that allow all or a portion of the onsite parking requirement for development within the Old Town area to be satisfied by the payment of an in-lieu fee. Fee receipts, supplemented if appropriate with RDA funding, shall be used exclusively to acquire land and/or construct or improve one or more off-street parking facilities.

Does the NZO fulfill this policy?



The NZO creates the framework for this Implementation Action via a parking assessment district (§17.38.060). Within any parking assessment district, which Old Town has not yet been set up as, an in-lieu fee may be paid to the City in the place of providing required onsite parking. Once Goleta's Old Town area is designated as an assessment district, this section of the NZO would apply and this Implementation Action would be fulfilled.

February 2019 17



Public Facilities Element

General Plan Policy PF 3.9: Safety Considerations in New Development

Description:

All proposals for new or substantially remodeled development shall be reviewed for potential demand for and impacts on safety and demand for police services. The design of streets and buildings should reinforce secure, safe, and crime-free environments. Safety and crime reduction or prevention, as well as ease of policing, shall be a consideration in the siting and design of all new development within the city.

Does the NZO	
fulfill this policy?	

✓

A finding of adequate infrastructure and services is a requirement for approval of a project (Finding A. within Chapter 17.52 [Common Procedures]). Further, the overall public health, safety and general welfare is incorporated throughout the NZO as either a purpose or as a required finding for all types of development.

General Plan Policy PF 6: Utilities

Objective:

Ensure that adequate utility services and facility capacities are available to meet the needs of both existing and new development in the city as well as service demands from outside Goleta's boundaries.

Does the NZO fulfill this policy?



A finding of adequate infrastructure and services is a requirement for approval of a project (Finding A. within Chapter 17.52 [Common Procedures]). Additionally, §17.24.200 states that new development must underground all electrical, telephone, cable television, fiber-optic cable, gas, water, sewer, and similar utility lines on the site that provide direct service to the project.

General Plan Policy PF 8: General Standards for Public Facilities

Does the NZO fulfill this policy?



Objective:

To ensure compatible and aesthetically appropriate integration of public buildings and facilities into the city's built and natural environments at appropriate locations.

Pursuant to §17.01.040(A)(3), the City is subject to the same development standards as any other property owner/developer. Additionally, the Public Works Department has an annual work program of Capital Improvement Projects that allows the City to identify the needs of the community and to prepare a long-term funding strategy to meet those needs. Larger projects in the program includes a planning phase where siting, design, and aesthetics are vetted in a public forum. Furthermore, the City has committed to a 100% renewable energy goal for all municipal buildings by the year 2030.



Public Facilities Element

General Plan Policy PF 9: Coordination of Facilities with Future Development			
	Does the NZO fulfill this policy?	✓	
Objective: To ensure that land use decisions are based on the planned capacity of capital facilities and that such facilities are provided when they are needed to support new development.	requirement for approval within Chapter 17.52 [Con Otherwise, the deficiency required to be improved a Public Works Department Improvement Projects that identify the needs of the calong-term funding strates. The program includes any needed repairs or improve existing infrastructure (e.g.	nmon Procedures]. in service would be as part of the project. The has a list of Capital at allows the City to community and to prepare gy to meet those needs. project that involves ements to the City's g,, streets, parks, city juisition or construction of are funded by the City's	

February 2019 19



Noise Element

Objectives:

To protect Goleta's residents, workers, and visitors from excessive noise by applying noise standards in land use decisions. To ensure compatibility of land uses with noise exposure levels, and to neither introduce new development in areas with unacceptable noise levels nor allow new noise sources that would impact existing development.

Does the NZO fulfill this policy?

All Noise Element subpolicies have been incorporated into §17.39.080, including GP Table 9-2 as Table 17.39.080(A). Requirements for an acoustical study and noise attenuation measures for new development.

Note: Chapter 17.39 [Performance Standards] is a new Chapter in the NZO, with a focus on air quality, liquid and solid waste, noise, and hazardous waste.

General Plan Policy NE 5: Industrial and Other Point Sources

Objective:

To minimize noise generated by industrial sources and other point sources and to limit the impacts of such noise sources.

Does the NZO fulfill this policy?



Development standards for industrial uses are established in Table 17.39.080(A) and for construction-related noise in §17.39.080(G). Any other short-term point source industrial noise would be subject to the requirements of §17.39.080(B)(1) and §17.39.080(C) [Performance Standards - Nuisance Noise and Short Duration Noise, respectively].

Objective:

To prevent community and environmental disruptions by limiting single-event and nuisance noise levels, so that relative quiet and peace is achieved and maintained at residential areas and other sensitive receptors.

Does the NZO fulfill this policy?



Development standards for nuisance and short duration noise are in §§17.39.080(B-C) as well as for constructionrelated noise in §17.39.080(G).

Objectives:

To employ noise-reduction measures that reduce levels of noise-generated at the source. To use site design and noise insulation techniques that attenuate noise levels experienced at receiver sites to acceptable levels.

Does the NZO fulfill this policy?



The City's development standards and Design Review process for new development within the NZO ensures that proposed projects incorporate design elements that address noise generating devices and activities. Noise insulation techniques would be reviewed as part of the City's review of construction drawings. Additionally, the Building & Safety Division's review of the project plans would also ensure compliance with all state laws and standard construction practices relating to noise-insulation and attenuation.



Housing Element

General Plan Policy HE 1.5: Limit Conversion of Rental Housing to Condominiums or Nonresidential Use

Does the NZO fulfill this policy?

✓

Description:

The City will consider adopting and implementing regulations to discourage the conversion of conforming residential units to nonresidential uses and regulate, to the extent permitted by law, conversion of rental housing developments to nonresidential uses to protect and conserve the rental housing stock.

Pursuant to §17.28.030(C), if a property owner of a project using a density bonus program wished to convert or replace a conforming affordable residential unit to a market-rate unit, a notice of the conversion must be provided to the City, State Dept. of Housing and Community Development (HCD), the County Housing Authority, and all residents at least one year prior to the conversion. Additionally, a proposed change of use from residential to a nonresidential use would likely require Discretionary Review by the City (i.e., Development Plan, Conditional Use Permit). Any such review would require environmental review under CEQA and required findings would need to be made that support any such proposed conversion, the first of which is General Plan consistency (§17.59.040(A) and §17.57.050(A), respectively). The policy states the City could consider adopting regulations to discourage the conversion of housing to nonresidential uses. The City may wish to consider adding such regulation.

General Plan Policy HE 2: Facilitate New Housing Development to Meet Growth Needs for Persons of All Income Levels

Does the NZO fulfill this policy?



Objectives:

To facilitate a variety of residential development types commensurate with the City's RHNA and needs of the local workforce, designed to be compatible with and enhance Goleta's neighborhoods and the community as a whole.

In addition to multi-family development being permitted in many zone districts throughout the City, either as a principal or conditional use, Chapter 17.41 [Standards for Specific Uses and Activities] includes specific development standards for diverse housing types, including: Accessory Dwelling Units, Large Family Day Care Home, Farmworker Housing, Group Residential, Live/Work housing, Large Residential Care Facilities, and Single Room Occupancy Housing. The NZO also includes an -AHO Affordable Housing Overlay District (Chapter 17.17) and an Inclusionary Housing ordinance (Chapter 17.28) to further help diversify the housing stock within the City and help to meet our Regional Housing Needs Allocation (RHNA) from HCD.



Housing Element

General Plan Policy HE 3: Fair Housing and Special Needs

Objectives:

Promote equal housing opportunities for all persons; encourage the provision of housing for those who require special assistance, such as seniors, people with disabilities, and the homeless; and facilitate linkages between housing and services for those with special needs.

Does the NZO fulfill this policy?

✓

The NZO allows for a diversity of housing types to help serve those in the community with special needs, including: Single Room Occupancy (SRO) Housing, Emergency Shelters, Group Residential, Transitional and Supportive Housing, and Residential Care Facilities. Additionally, there are provisions for increased density for special needs housing in the RH zone district and a Chapter for Reasonable Accommodation for Persons with Disabilities (Chapter 17.63).

General Plan Policy HE 4: Energy Conservation and Sustainable Development

Does the NZO fulfill this policy?



Objectives:

Promote energy conservation by encouraging energy efficiency, renewable energy sources, sustainable building materials, and transit-oriented development.

The NZO provides for a zoning exemption for all solar energy systems (§17.24.180). Additionally, Chapter 17.38 [Parking and Loading] offers flexibility in reducing the number of required onsite parking spaces in area that are within 0.5 mile of a major transit stop, as well as requiring that any parking facility with 20 or more spaces provide at least 5 percent of those spaces as charging stations for electric vehicles. All other energy efficiency, renewable energy, and sustainable building material requirements are handled in the Building Code and are applied during the Building and Safety Division's review of a project prior to issuance of building permits.

Goleta NZO Key Issues Guide – Workshop 1

Applicable Laws and Regulations



This portion of the Key Issues Guide is intended to illustrate how the New Zoning Code (NZO) is consistent with the applicable State and federal laws, City ordinances with Zoning implications, and other sections of the Goleta Municipal Code (GMC). The following topics are addressed in this guide:

State or Federal Laws. A summary of State and federal laws that the City must comply with in drafting and implementing the NZO. These laws are the driving force behind entire Chapters in the NZO as well as more specific sections and individual standards. Ensuring compliance with State and federal law is critical for the NZO when the City begins implementation of this new code.

City Ordinances with Zoning Implications. A summary of existing City Ordinances that related to the NZO. The City has adopted a wide range of regulations since incorporation. The NZO incorporates, where appropriate, these regulations. Existing regulations, both codified and uncodified, will need to be repealed with the adoption of the NZO.

Goleta Municipal Code. A summary of the interrelationship with existing Goleta Municipal Code (GMC) regulations and the NZO. The NZO will be codified as Title 17 of the GMC. Consequently, consistency with the GMC and ensuring there is no redundancy or conflicts between the NZO and the GMA is critical.

State or Federal Laws

California Coastal Act

Coastal development standards are integrated into the NZO, including Coastal Development Permits, Coastal Access, and ESHA protections. Once adopted, the NZO will be ready to send to the Coastal Commission as part of the City's future Local Coastal Program (LCP) submittal for their consideration and certification.

California Environmental Quality Act (CEQA)

The City has drafted a Supplemental Environmental Impact Report to the 2006 Final EIR for the City's General Plan, which will be considered along with the Draft NZO adoption.

Housing

Accessory Dwelling Units (ADU).

[CA Government Code Section 65852.2] The NZO incorporates the mandated portions of the pertaining to ADUs that were workshopped, drafted, and adopted as part of the City's ADU Ordinance.

Density Bonus.

[Government Code Sections 65915 et seq.] The NZO incorporates all the mandated requirements of the California Density Bonus Law within Chapter 17.27 [Density Bonuses and Other Incentives].

Farmworker Housing.

[CA Health & Safety Code Section 17021.5] California law provides that housing for up to 6 employees is considered a single-family residential use and must be permitted as a matter of right within residential zones, subject only to the same standards and procedures as apply to other single-family uses. The NZO incorporates all the mandated requirements of this Law within §17.41.140 [Farmworker Housing].

Reasonable Accommodation.

[Americans with Disabilities Act (42 USC Section 12101 et seq.)] NZO Chapter 17.63 provides standards of review and development requirements for of requests for reasonable accommodation for persons with disabilities.

Supportive and Transitional Housing.

Government Code Section 65582 requires that local governments have within their housing elements and zoning code permitting and development standards that treat transitional and supportive housing as any other residential dwelling in the same zone district.

Mobile Home Park Closures

In recognition of the unique situation and vulnerability of mobilehome owners, the State legislature adopted the Mobilehome Residency Law, which is codified under Chapter 2.5 of the Civil Code in 1978 and updated annually since.

The City adopted Ordinance No. 16-03 on February 2, 2016, implementing applicable State law.

A specific Residential – Mobile Home Park (RMHP) land use designation is discussed in NZO Chapter 17.07 [Residential Districts] and specific development standards are included in §17.07.060.

Subdivisions

State or Federal Laws

The NZO has removed all permit requirements that are governed by the Subdivision Map Act.

Solar Energy Systems

In compliance with the CA Government Code Section 65850.5, the NZO allows the installation of solar energy systems by right and exempt from zoning permits, as discussed in §17.24.180.

Stormwater Management

Compliance with the Federal Clean Water Act and other related laws is overseen by the Regional Water Quality Control Board during the building phase of a project. As such, the NZO does not address these management requirements directly through development standards, other than additional protections for protected ESHA.

Additionally, the Public Works Department currently reviews development projects for stormwater compliance and issues National Pollutant Discharge Elimination System (NPDES) permits. (see also Ordinance No. 10-02)

Water Efficient Landscape Ordinance (WELO)

The NZO includes a Chapter with development standards for landscaping that ensure local implementation of the State's Model Water Efficient Landscape Ordinance.

Additionally, the City adopted Ordinance No. 16-04, which itself governs water-efficient landscaping within City.

Federal Communication Commission (FCC) – Telecommunication

The NZO includes a Chapter on Telecommunication Facilities (Chapter 17.42), which exempts those facilities seeking to locate on City-owned property or facilities; and, therefore, are subject to Federal Communications Commission (FCC) ruling [WT Docket No. 17-79, WC Docket No. 17-84; FCC 18-133].

Those facilities that are not subject to the FCC ruling have specific development standards within the NZO that are compliant with the federal limitations placed on local agencies in their review of these types of facilities.

City Ordinances with Zoning Implications

Accessory Dwelling Units (ADU) (Ordinance No. 18-01)

The NZO incorporated the City's stand-alone ADU Ordinance that was adopted by the City Council in June of 2018.

Additionally, the NZO makes changes to the ADU regulations based upon the feedback staff received as part of the Council's ADU Ordinance Amendment (Resolution No. 18-58) to address new construction in front yard areas for ADUs.

Appeals

(Ordinance No. 03-08)

The NZO creates and details the appeal path for every type of Zoning Permit and Discretionary Action taken by the City relating to Land Use entitlements.

The existing, obsolete Appeal discussion within Ordinance No. 03-08 should be repealed as part of the NZO adoption.

Cannabis

(Ordinance No. 18-03)

The NZO has a placeholder section (§17.41.090 [Cannabis Uses]) that will add the relevant development standards adopted as part of the Cannabis Land Use Ordinance Amendment, which is currently in process and under review by the City.

County Code

(Ordinance No. 02-17)

The NZO carries over many of the standards utilized by the City since incorporation as part of the County's old Inland and Coastal Zoning Ordinances. In addition, the Revised Draft NZO closely follows the permit procedures in these two documents. Most deviations from these documents results from guidance from the City's General Plan and others will be discussed in this document.

The City's existing Inland and Coastal Zoning Ordinances adopted pursuant to Ordinance No. 02-17 will be repealed as part of the NZO adoption.

Development Impact Fees (DIFs) (Ordinance Nos. 14-10 & 19-xx)

The NZO has a placeholder Chapter (Chapter 17.70 [Development Impact Fees]) that will add the relevant fees and standards that are adopted as part of the current fee study and draft DIF Ordinance. A first reading of the DIF Ordinance was read at City Council on February 6, 2019.

As part of the new DIF Ordinance adoption, the existing Goleta Fire Facilities Impact Fee Ordinance will be repealed.

City Ordinances with Zoning Implications

Floodplain Management (Ordinance No. 14-02)

Although the City's Floodplains are administered by the Director of Public Works, the NZO incorporates development standards that either prohibit certain types of projects within the 100-year floodplain or requires a 50-foot setback from the top of streambanks and flood control channels, as discussed in §§17.31.030(A-B).

Green Building Incentives (Ordinance No. 12-13)

Although the Green Building Requirements are administered by the Building Official, the NZO incorporates an incentive for alternative parking area designs for required parking areas associated with new development if the project incorporates Green building objectives in §17.38.100(N).

Housing Element-Related Zoning Regulations (Ordinance No. 15-03)

The NZO includes regulations of farmworker housing, density bonus law, emergency shelters, transitional and supportive housing, and residential care facilities and procedures for requests for reasonable accommodation consistent with regulations adopted in Ordinance No. 15-03.

The NZO adoption process will include a repeal of this Ordinance to ensure regulations are not duplicated.

Parking

(Ordinance No. 03-05)

Ordinance No. 03-05 currently regulates parking in Residential zones (i.e., required number, prohibiting garage conversions) and needs to be repealed upon NZO adoption.

Basic provisions of the Ordinance No. 03-05 are incorporated into the NZO in Chapter 17.38 [Parking and Loading].

Residential Rooftop Solar Systems (Ordinance No. 15-06)

The NZO exempts all solar energy systems from requiring a Zoning Permit (§17.24.180).

The NZO also includes a new development standard allowing for a bonus of three feet above the base zone district or accessory structure height limit, if a roof pitch of 4:12 (rise to run) is used (§17.03.100(A)(1)). This allowance also encourages roof pitches that will be more conducive to the installation of small solar energy systems.

Short-term Vacation Rentals (Ordinance No. 15-02)

The NZO includes a provision that exempts the use of property as a short-term vacation rental, but that a permit is required pursuant to Chapter 5.08 of the GMC.

City Ordinances with Zoning Implications

Special Events (Ordinance No. 13-03)

Parades/Assemblies/Special Event License are regulated pursuant to GMC Section 12.07.030, which are currently reviewed and permitted by the City Manager and are specifically exempted in the NZO from the requirement to obtain a Zoning Permit (§17.41.250(A)(7)).

Termination of Nonconforming Uses (Ordinance No. 15-01)

The NZO has a full Chapter that details the special provisions that are applicable to nonconforming uses and structures located within the City, along with provisions for their eventual discontinuation.

The NZO also details the various distinct types of nonconformities that can exist within the City, as well as the specific provisions of Ordinance No. 15-01 that allow the City to require the termination of a nonconforming use.

The City's Non-Conforming Use Termination Procedures Ordinance will be repealed as a part of the NZO adoption.

Water Wells (Ordinance No. 15-05)

The NZO is written as a permissive document, in that, a use must be either enumerated as an allowable use or be determined to be substantially similar to an allowable use. Drilling a water well is a distinct operation and not similar to any other allowable use. As such, the prohibition on drilling new private water wells is carried forward by not calling them out as an allowed use in any zone district within the Zoning Code.

Zoning Code Standards and Processes (Ordinance No. 07-06)

The NZO includes total floor area for single-family dwellings and regulations for street side setbacks related to through, corner, interior and odd shaped lots consistent with this Ordinance. Additionally, the procedures included in Ordinance No. 07-06 are reflected in the Revised Draft NZO.

The regulations of this Ordinance were codified in the City's existing Inland and Coastal Zoning Ordinances and will be repealed as part of the NZO adoption.

Goleta Municipal Code (GMC)

Repealing Sections Throughout

Misc. Permits, Licenses, Agreements & Permissions

Throughout the current Goleta Municipal Code are numerous types of permits, licenses, agreements, and permissions, which a property or business owner is required to obtain prior to commencing development or conducting business.

Many of these types of permits, licenses, agreements, and permissions are legacies from when the City incorporated and assumed many of the County's regulations without edits or revisions.

In many instances, there are conflicting or non-existent Review Authorities that should be cleaned up as well.

Existing Municipal Code Standards

Short-term Rentals (GMC Chapter 5.08).

Although no Zoning Permit is required, the NZO includes a section (§17.41.230) that references the need for obtaining a permit from the City Finance Director. Additionally, the NZO states that any ADU rented for less than 30 consecutive days is also subject to GMC Chapter 5.08 (including payment of Transient Occupancy Taxes in compliance with GMC Chapter 3.06).

Permits under other Department Review Authority, but Better-suited for NZO

Temporary Use Permit.

Numerous activity-specific permits are currently required within the GMC, which would be better served with a Temporary Use Permit (Chapter 17.56), such as the following:

Outdoor Festivals (GMC Section 9.08.040) – Currently City Manager review <5,000 people, City Council review > 5,000 people.

Live Entertainment (GMC Section 9.07.020) – Currently Finance Department.

The NZO also requires large events or reoccurring smaller events that have a greater potential to negatively impact the surrounding community, to obtain a Minor Conditional Use Permit (§17.41.250(C)).

Permits under Planning Review Authority, but Better-suited in Another Department

Newsrack Permit.

Ordinance No. 02-30 was codified in Chapter 12.14 of the Municipal Code and should be repealed as this type of fixture should simply require an encroachment permit/agreement and not a permit from PER.

Modifying Specific GMC Chapters and Sections

Design Review Board (GMC Chapters 02-08).

Several sections of the Design Review Board chapter of the Municipal Code that are directly applicable to new development projects are better-suited for inclusion within the NZO. This GMC should be modified to only discuss such things as the purpose, membership, and powers, such as those in Section 02.08.010 thru Section 02.08.120, with much of the remainder of the chapter being integrated into the NZO.

Goleta Municipal Code (GMC)

Other Possible Sections.

As the NZO is reviewed by the public and the City, there will be discussion on such topics as the proposed common procedures, specific development standards for different types of projects, the appropriate review authority for various types of development, etc. During which, there may be other chapters or sections of the Municipal Code that will require edits, additions, or deletion. Planning staff will be tracking those instances and wrapping them into the final recommendation to the Planning Commission and City Council during the NZO adoption process and hearings.

Goleta NZO Key Issues Guide – Workshop 2 and 3



Review Authorities and Permit Procedures

What has changed in the application process?

The following is a summary of the Review Authorities and Common Procedures (See Chapter 17.52 for more details on Common Procedures) for processing of development applications in the NZO. Many of these Review Authorities and procedures are the same as under the City's existing Inland and Zoning Ordinances. The City has flexibility in revising both who, or what body, makes decisions on applications and how those decisions and appeals are made (with some limitations). The following topics are discussed:

HOW TO USE THIS GUIDE

Highest Review Authority; Review Authority; Design Review Board;

Public Notice;

Required Findings;

Appeals;

Nonconforming Uses, Structures, and Lots; and

Changes of Use.

After staff's review, analysis and synthesis of comments and feedback received from prior outreach efforts, the NZO was revised to incorporate the results of those recommended edits. Staff requests that during the review and discussion of this portion of the Key Issues Guide [Review Authorities and Permit Procedures], the following questions be considered, and additional feedback given. This feedback will help staff further refine and revise Part V of the Revised NZO to best reflect the desires of the public and decisions makers in preparation of the Hearing Draft NZO as it relates to the following questions:

- Does the City support the specified Review Authorities for each type of Zoning Permit and Discretionary Action, as provided in the Revised Draft NZO?
- Does the City support the revised DRB procedures, including: 1) the three levels of review; 2) the allowance for multiple Conceptual Reviews; 3) the DRB role as a decision-maker and a recommendation body for Zoning Permits and Discretionary Actions, respectively; 4) the required findings for Design Review approval; and, 5) the appeal point for Design Review being at Final Review, rather than at Preliminary.

February 2019 31

- Is the City satisfied with noticing requirements, including support for the increased noticing radius and including required notice for tenants? Does the City want to include any other forms of, or mediums for noticing?
- Does the City want to allow the approvals of smaller projects, including those requiring the ministerial approval of a Temporary Use Permit, Land Use Permit, or Coastal Development Permit to be nonappealable? A potential new administrative appeal path before the Administrative Hearing Officer could be included to verify that the applicable objective development standards of the Zoning Code were met.
- Are there any other issues relating to Review Authority or the Permit Process that require discussion and possible revisions?

Highest Review Authority §17.50.020(A), page V-1)

When two or more discretionary applications are submitted that relate to the same development project and the individual applications are under the separate jurisdiction of more than one Review Authority, all applications for the project shall be under the jurisdiction of the Review Authority with the



highest jurisdiction in compliance with the descending order shown to the right.

Review Authorities (Chapter 17.50, page V-1)

The table below identifies the Review Authority responsible for reviewing and making decisions on each type of application required by the NZO. (*Note:* in some instances, the Review Authority is required by State law (General Plan Amendments, Zoning Code Amendments)). Responsibilities of the Design Review Board is provided following the table. Descriptions of all the duties, organization, and powers of the City bodies and administrators authorized to make decisions under NZO can be found in Chapter 17.50 [Review Authorities]. A similar table to the one shown below can be found in the NZO (Table 17.50.020, page V-2). Note that the table includes an Administrative Hearing Officer as a Review Authority. This position is not provided any authority in the Revised Draft NZO except what is mentioned in this table. The Administrative Hearing Officer is a concept already included in the GMC and could serve as an alternative appeal point for certain Zoning Permits (CDPs, LUPs, and TUPs) where there was no application of discretion and only the objective

development standards of the Zoning Ordinance were applied. Otherwise, these small projects that comply with the applicable standards of the base zone district could be appealed to Planning Commission and potentially appealed again to City Council.

Review Authorities						
	Director	Administrative Hearing Officer ¹	Zoning Administrator	Planning Commission	City Council	
Administrative and Legisl	ative Action					
Zoning Code Amendment				Recommend	Decision	
General Plan Amendment				Recommend	Decision	
Reasonable Accommodation	See C	hapter 17.63, Reason	able Accommoda Disabilities	tions for Persons	with	
Specific Plans and Amendment				Recommend	Decision	
Subdivision		See Tit	tle 16, Subdivisior	ns		
Zoning Code Interpretation	Decision			Appeal	Appeal	
Planning Permit or Action	1					
Coastal Development Permit	Decision	Appeal ¹		Appeal	Appeal	
Coastal Development Permit (within Appeals Jurisdiction)	Decision ²		Decision	Appeal ²	Appeal	
Design Review		See Chapte	er 17.58, Design R	eview		
Development Plan		See Chapter 1	17.59, Developme	ent Plans		
Emergency Permit	Decision					
Land Use Permit	Decision	Appeal ¹		Appeal	Appeal	
Major Conditional Use Permit				Decision	Appeal	
Minor Conditional Use Permit			Decision		Appeal	
Modification			Decision		Appeal	
Minor Change or Amendment	Decision					
Substantial Conformity Determination	Decision					

Review Authorities						
Director Administrative Zoning Planning City Hearing Officer ¹ Administrator Commission Counc						
Temporary Use Permit	Decision	Appeal ¹		Appeal	Appeal	
Variance			Decision		Appeal	
Zoning Clearances	Decision					

- Potential new appeal path to Administrative Hearing Officer with no further appeals to Planning Commission or City Council.
- 2. Coastal Development Permit with waived hearing moves Review Authority to Director and appeal body to the Planning Commission.

Design Review Board (Chapter 17.58, page V-30)

The Design Review Board (DRB) is responsible for conducting discretionary design review for various types of development projects throughout the City in order to ensure the appropriateness of design and compatibility with the surrounding neighborhood. Additionally, the DRB provides the necessary oversight and assurances that all applicable design guidelines and architectural standards of the City are properly applied and adhered to through a project's initial design through to its final approvals before being authorized to begin construction.

Actions vs. Recommendations.

The DRB takes discretionary action or provides a recommendation to the Planning Commission (PC) or City Council (CC) in the following instances:

Action. The DRB conducts Design Review and make decisions to approve, approve with conditions, or deny the following:

- Certain small projects, including:
 - o Decks that are more than 30 inches above grade;
 - o Fences or walls six feet or more in height and gateposts of eight feet or more in height;
 - o Ground floor additions of more than 750 square feet to a Single-Unit Dwelling or Duplex unit;
 - Second story additions of 100 square feet or more to a Single-Unit Dwelling or Duplex unit;
 and
 - o Patios or porches of 100 square feet or more, or that use materials significantly different than the existing dwelling.
- All projects for which a building and/or grading permit is required that involve new construction or development, including signage or changes in landscaping, where such new construction or development is associated with a project previously subject to DRB review;
- Any project where DRB review is specified by action of the CC, PC, or the Director;
- Projects referred by the Director to the DRB for review;

- Exterior changes to the main structure that result from proposed construction or development of an ADU; and
- Development that would otherwise be considered "piecemeal," if processed separately.

Recommendation. The DRB conducts design review and makes a recommendation to approve with conditions, or deny the design of development requiring Discretionary Review by the ZA, PC, or CC.

Levels of Design Review.

Conceptual Review. This level of review provides an applicant with a broad overview of a project with general comments provided to either revise, refine, or redesign a project at the direction of the DRB in order to move to the Preliminary level of review.

Preliminary Review. A formal review of a nearly finished and final design of a project, which has addressed any comments from the DRB and has adequately incorporated the direction given for any required changes. Once Planning staff and the DRB have agreed that the project is ready to move forward to the next level of review, the DRB will provide comments that will guide the drafting of the findings for Design Review Approval, which occurs during Final Review.

Final Review. The last level of review for a project where the DRB evaluates the working drawings and take a formal action to approve or deny a project based upon the required findings and the appropriate environmental document under CEQA.

Findings.

The Review Authority may only grant Final Design Review Approval if all eleven required findings of §17.58.060 can be made, as they relate to the following general topics:

- Neighborhood compatibility (i.e., size, bulk, scale, materials, layout, color, privacy, views, solar access, screened outdoor equipment);
- Minimized grading and adequate landscaping;
- Avoidance of protected resources; and
- Exterior lighting is appropriate and dark-sky compliant.

Public Notification (§17.52.050, page V-9)

The City provides public notice certain types of permits and actions.

旦	CITY WEBSITE AND EMAILED NOTICE	The NZO does not require public notice on the City website or emailed notice. However, posting on the City website and emailed notice is currently City practice for larger projects, including all public hearings.
	MAILED NOTICE	The NZO requires public notice to be mailed to all property owners and current occupants within 300 feet of proposed development projects that require a public hearing. These requirements are greater than previously required. Currently, the City provides mailed notice only to property owners within 300 feet of a proposed project (and residents within 100 feet, but only in the Coastal Zone).
中	ON-SITE POSTING	On-site, public notice must be placed on the subject property at least ten days prior to action on the requested Zoning Permit, except Zoning Clearances.
	NEWSPAPER PUBLICATION	Required for public hearings.

Required Findings (§17.52.070, page V-12)

In taking action, the Review Authority must make affirmative findings of fact in order to approve the project or at least one negative finding of fact to deny a project. The NZO includes common findings that must be made for all projects. In addition, specific types of approvals may require additional findings. The common findings for all projects are:

- There is adequate infrastructure and services available to serve the proposed development.
- The proposed development conforms to the applicable provisions of this Title and any zoning violation enforcement on the subject property has been resolved.
- The proposed development is located on a legally created lot.
- The development is within the project definition of an adopted or certified CEQA document or is statutorily or categorically exempt from CEQA.

Appeals (§ 17.52.120, page V-17)

Appeal Bodies

The NZO includes different appeal bodies for different types of decisions. A summary of these appeal bodies for various actions is included in the Review Authority table and provided below:

Director Decisions

The following decisions of the Director may not be appealed: Zoning Clearances, Emergency Permits, Minor Changes, and Substantial Conformity Determinations.

The following decisions of the Director may be appealed to the Planning Commission: Land Use Permits, Temporary Use Permits, and Coastal Development Permits, and Waivers for De Minimis Development, and Zoning Code Interpretations.

Zoning Administrator Decisions

Decisions of the Zoning Administrator may be appealed to the City Council.

Design Review Board Decisions

Decisions of the Design Review Board may be appealed to the Planning Commission. An appeal of a Design Review Board decision shall be stayed until action on any accompanying Zoning Permit occurs.

Planning Commission Decisions

Decisions of the Planning Commission may be appealed to the City Council.

City Council Decisions

Decisions of the City Council on projects located within the Inland Area of the City are final and are not subject to appeal.

Coastal Zone Approvals

City approval of development within the Coastal Zone is appealable to the California Coastal Commission only in the following instances (1) the approved development is located within the Appeals Jurisdiction, or (2) the approved development is a Conditional Use.

Filing an Appeal

The NZO tightens the submittal requirement for the City to accept an appeal. An appeal application will not be accepted unless it identifies one or more of the following:

Development Standards	Design Standards
For decisions by the Design Review Board, a clear, complete, and concise statement of the reasons why the decision or determination is inconsistent with a specific zoning requirement or development standard set forth within this Title, the General Plan, or other applicable law.	A clear, complete, and concise statement of the reasons why the decision or determination is inconsistent with a specific design requirement set forth within this Title or the General Plan.

Nonconforming Uses, Structures, and Lots (Chapter 17.36, page IV-66)

With the changes in zoning regulations provided for in the NZO, the issue of what happens when a use, structure, or lot that complied with zoning regulations when it came into existence but would be illegal under the Revised Draft NZO is of critical importance. Nonconforming lots, structures, and uses are defined in the Revised Draft NZO (page VI-41) and regulated through Chapter 17.36.

The existing Inland and Zoning Ordinances regulate nonconforming use of land, building, and structures. These regulations also include provisions for termination of nonconforming uses (adopted by the City through City Ordinance No. 15-01) as well as a Limited Exception Determination for certain nonconforming industrial uses, allowing these uses minor enlargements, extensions, expansions, or structural alterations.

The NZO includes the following: procedures by which nonconforming uses may continue to operate and potentially become conforming uses; the termination procedures outlined in Ordinance No. 15-01; regulations for nonconforming structures, including rights to continue and to repair and restoration; and, a protection against nonconforming lots if the lot became nonconforming because of a conveyance of interest to a public entity through eminent domain. The Limited Exception Determination for certain nonconforming industrial uses was not carried forward into the Revised Draft NZO.

Changes of Use (§ 17.55.020(A), page V-24)

Part II of the NZO lists uses that are allowed with a Zoning Permit or are Exempt from permitting (denoted with a "P"). Typically, these uses (as opposed to any new structure that may house them) do not require a Zoning Permit. However, one instance where a Land Use Permit is required is when the new use constitutes a "Change of Use." As provided in the NZO, a Change of Use occurs when either: the new use is within a different occupancy group under the California Building Code, the new use requires additional parking, or the new use requires new structures. Benefits of requiring a Change of Use permit is that any necessary development impact fees for the new use can be collected and any specific standards for the use in the NZO can be reviewed. However, this permit effectively creates an additional hurdle for the opening of a new business. The City could keep the existing proposed Change of Use requirements, remove them altogether, or further refine when a Change of Use permit is required and what type of Zoning Permit must be approved/issued.

Goleta NZO Key Issues Guide – Workshop 2 and 3



What has changed with permits in the NZO?

HOW TO USE THIS GUIDE This portion of the Key Issues Guide is intended to present a discussion of the main differences in permit types between existing Goleta Inland and Coastal Zoning Ordinances and the Revised Draft New Zoning Ordinance (NZO). Staff's approach was to keep the permits and actions similar to the existing permits and actions and only make changes, additions, and deletions where necessary to facilitate appropriate review and

processing, or to clarify the type or nature of development being entitled. The following list includes both staff-level permits as well as types of development applications that require discretionary review and approval. The following pages describe the type of development would require either a staff-level ministerial review and approval of a Zoning Permit, or the Discretionary review and approval at a public hearing.



New Permit Types Included in the NZO (New Permit Types)

Zoning Clearance (ZC)

Temporary Use Permit (TUP)



Existing Permit Types Retained in the NZO (Retained Permit Types)

Overall Sign Plan (OSP) – 17.40.100

Time Extension (TEX) – Chapter 17.52.090

Amendments (AMD) – 17.52.100

Substantial Conformity Determination (SCD) – 17.52.100

Land Use Permit (LUP) - Chapter 17.55

Conditional Use Permits: (CUP) – Chapter 17.57

Development Plan (DP) - Chapter 17.59

Variance (VAR) - Chapter 17.60

Coastal Development Permit (CDP) - Chapter 17.61

Coastal Development Permit with a Public Hearing (CDH) – 17.61.070

Modification (MOD) – Chapter 17.62

Emergency Permit (EMP) - Chapter 17.64

Specific Plans (SP) – Chapter 17.68



Existing Permit Types Removed from the NZO (Removed Permit Types)

Lot Line Adjustments (LLA)

Parcel Maps (TPM)

Sign Certificate of Conformance (SCC)

Oil Drilling & Production Plans

Reclamation and Surface Mining Permits

February 2019

New Permit Types			
Permit Types	Description		
Zoning Clearance (ZC)	A type of Zoning Permit required prior to development subject to Chapter 17.54 [Zoning Clearance], to ensure compliance with the provisions herein and all applicable standards and policies of the General Plan.		
Temporary Use Permit (TUP)	A type of Zoning Permit required prior to the use of real or private property in a manner that is subject to Chapter 17.56 [Temporary Use Permits] and intended to be conducted for a short period of time, or intermittently for short periods of time for a duration of not more than one year, in compliance with the provisions herein and all applicable standards and policies of the General Plan.		

Retained Permit Types				
Permit Types	Discussion			
Overall Sign Plan (OSP)	Discretionary approval for a coordinated plan that includes details of all signs that are proposed to be placed on a site, including master identification, individual business and directory signs (§17.40.100).			
	The OSP is moved into the NZO from its current location in Article I, Chapter 35.			
Time Extension (TEX)	A request to extend the expiration date of an approved project, which must be submitted prior to the current expiration date (Chapter 17.52).			
Amendment (AMD)	The discretionary review of a proposed change to a previously approved project that cannot be found to substantially conform to the prior approval (§17.52.100).			
	Note: The AMD had been eliminated in the prior draft NZO but was reinstated in this current revised draft.			
Substantial Conformity	Discretionary review of a request by an applicant for approval of a slight deviation, or deviations, from a previous approval in order to carry out a project (§17.52.100).			
Determination (SCD)	The SCD has been embedded into NZO text rather than being included as Appendix as it was in the existing zoning code.			
Land Use Permit (LUP)	A type of Zoning Permit required prior to development to ensure compliance with the provisions herein and all applicable standards and policies of the General Plan (Chapter 17.55).			
. ,	Note: The LUP had been eliminated in the prior draft NZO but was reinstated in this current revised draft.			

Retained Permit Types				
Permit Types	Discussion			
Conditional Use Permit (CUP)	Includes both "Major" and "Minor" Conditional Use Permits, which are subject to Discretionary approval due to the potential negative effective of the use on the surrounding area or because it is not an outright permitted use in a particular base zone district. Such uses require public hearing(s), a higher level of scrutiny and environmental review, and strict application of project-specific Conditions of Approvals (Chapter 17.57).			
Development Plan (DP)	Discretionary review of a project that due to its size, location, scale, or type of development being proposed requires comprehensive review (Chapter 17.59).			
. , ,	Note: The DP had been eliminated in the prior draft NZO but was reinstated in this current revised draft.			
Variance (VAR)	Discretionary approval that grants special permission to a subject lot that is a departure from the specific requirements of this Title due to special circumstances regarding the physical characteristics of the property and/or the deprivation of property rights or privileges available to other property in the same zoning classification if the City strictly applied all applicable development standards (Chapter 17.60).			
Coastal Development Permit (CDP)	A type of entitlement permit for development within the Coastal Zone for projects that are within the jurisdictional boundary of the Coastal Commission.			
Coastal Development Permit/Public Hearing (CDH)	A type of entitlement permit for development within the Coastal Zone that requires a Public Hearing due to its location within the Appeals Jurisdiction of the Coastal Commission.			
Modification (MOD)	Discretionary review of a request to reduce or otherwise modify certain development standards, due to practical difficulties or site conditions or constraints, and where the design could be improved, and constraints avoided or protected with minor relaxation of a limited number of applicable standards (Chapter 17.62).			
Emergency Permit (EMP)	A type of Zoning Permit to allow flexibility in dealing with a legitimate Emergency, while also ensuring development is in compliance with the provisions of this Title and all applicable standards and policies of the General Plan (Chapter 17.64).			
Specific Plans (SP)	A plan prepared pursuant to Chapter 17.68 [Specific Plans] in accordance with California Government Code Section 65450 et seq.			

Removed Permit Types				
Permit Types	Discussion			
Lot Line Adjustments (LLA)	A Lot Line Adjustment is a procedure that may be used under certain specified circumstances as a method for making minor revisions to shared property lines between two or more legal lots of record. Lot Line Adjustments are removed from the NZO because they are covered under the CA Subdivision Map Act and the Goleta Municipal Code (see Chapters 16.01 and 16.13).			
Parcel Maps (TPM)	The division or subdivision of a lot, tract, or parcel of land into two or more legal lots, plats, or sites for the purpose of establishing or creating a subdivision through sale, lease, or building development. Parcel Maps are removed from the NZO because they are covered under the CA Subdivision Map Act and the Goleta Municipal Code (see Chapters 16.01 and 16.02).			
Sign Certificate of	An entitlement permit certifying that a proposed sign meets the required specifications and development standards of the zoning ordinance for sign and signage located within the City.			
Conformance (SCC)	The SCC has been eliminated in the NZO and the review would be undertaken by the Design Review Board and followed by the issuance of a Zoning Clearance.			
Oil Drilling & Production Plans	Discretionary review of the facilities for oil and gas drilling and/or production, which may, because of scale or location of development, have a significant potential for impacts on natural resources, in order to ensure that those impacts are minimized to the maximum extent feasible.			
	Oil and gas facilities are now regulated as nonconforming uses and no new production facilities are allowed within the City.			
Reclamation and Surface Mining Permits	A review and permitting of reclamation and mining operation plans in order to prevent or minimize adverse effect on the environment and to protect the public health and safety.			
	This type of permit is an antiquated and obsolete permit since no reclamation or surface mining operations exist, nor would be permitted to exist, within the City.			

Goleta NZO Key Issues Guide – Workshop 4

Open Space, Height, Floor Area, Fences and Hedges, Outdoor Storage, and ESHA

What has changed?

The following portion of the Key Issues Guide will focus on discussing several key topics that were identified by either the public or the Planning Commission as issues that Planning staff should revisit while revising the NZO or are key topics that Planning staff has identified as worthy of further consideration and discussing during the current round of scheduled public Planning Commission workshops. Specifically, the following topics are covered: Development Standards, such as Open Space, Height, and Floor Area; Fences, Walls, and Hedges; Outdoor Storage of materials; and Environmentally Sensitive Habitat Areas.

The key issues Include:



Open Space



Height



Floor Area



Fences, Freestanding Walls,





Outdoor Storage

Environmentally Sensitive Habitat Areas



This Key Issues Guide compares the City's existing development standards to the new standards included in the Revised Draft New Zoning Ordinance (NZO). The tables also offer a discussion of possible steps for moving forward to address the proposed changes and the reasons for staff's recommendation for each change.

Development Standards



Open Space

Open Space Comparison						
Revised NZO Citation	Existing Methodology	New Methodology	Moving Forward			
	Minimum	n Dimension				
Section 17.03.140 (page I-17)	None required.	Private open space must have horizontal dimensions of six feet or more. Common open spaces must have horizontal dimensions of 20 feet or more and less than 10 percent average slope.	Ensures that for common open space, the requirement isn't met by aggregating small areas that are not truly for the use and enjoyment of all residents.			
	Require	ed Amount				
Section 17.07.050(B) (page II-6) and 17.07.060(B) (page II-7)	DR Design Residential District 40% of net area of property as common open space; Private patios equal to 20% of gross floor area of residence (if condo, stock coop, or community apartments). PRD Planned Residential Development District At least 40% in common and/or public open space.	RM Medium-Density Residential District 150 sq. ft. Common and 60 sq. ft. of private open space per unit. RH High-Density Residential District 100 sq. ft. common and 60 sq. ft. of private open space per unit. RMHP Mobile Home Park District 100 sq. ft. total per unit, at	The proposed methodology in the NZO relies on a requirement of open space per dwelling unit (or resident), rather than as a percentage of the lot for residential uses. This better reflects the intent of this requirement as an amenity for the residents on site. The standard could be restermed to			
Table 17.08.030 (page II-15)	VS Visitor-Serving Commercial District 40% public and/or common open space.	least 60 sq. ft. must be private open space. VS Visitor-Serving Commercial District 40% common open space. Mixed-Use Development 60 sq. ft of common/private where	be re-termed to "amenity space" to better reflect the intent of this requirement.			

Open Space Comparison					
Revised NZO Citation	Existing Methodology	New Methodology	Moving Forward		
Section 17.24.120 (page IV-10) Section 17.41.210(B) (page IV-142)		40% or less floor area is residential. If more than 40%, apply RH standard. Large Residential Care Facilities Care 50 sq. ft. common open space per resident.			
	Def	inition			
Section 17.73.020 (page VI-42)	Common open space includes a variety of recreational space, but notably excludes "other developed areas", which has caused confusion in the past. Private open space is defined as patios, decks, and yards for use of individual dwelling units.	Common Open Space is areas for outdoor living and recreation intended for the use of residents and guests of more than one dwelling unit. Typically, these areas consist of landscaped areas, walks, patios, swimming pools, playgrounds, turf, or other improvements to enhance the outdoor environment of the development. Private Open Space is areas for outdoor living and recreation that are adjacent and directly accessible to and for the exclusive use of a single dwelling unit. Typically, these areas consist of courtyards, balconies, decks, patios, fenced yards, and other similar areas.	The updated definition of common open space provides some clarity as to the scope of what areas may count towards an open space requirement. Rather than excluding "other developed areas", the proposed definition is broad enough to include areas that improve the outdoor environment.		

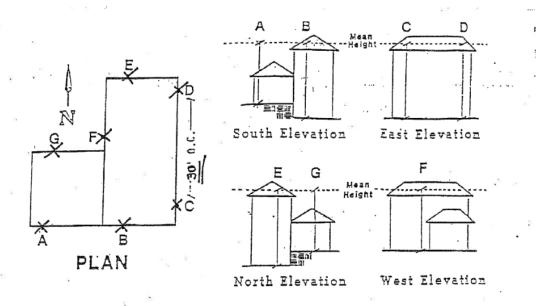


Height Comparison

Measuring Height

Existing Methodology

Currently, the height measurement is taken from average finished grade under the building to the mean height of the highest gable. (See Figure below).



BUILDING HEIGHT CALCULATIONS

Elevations taken from the finish grade to the mean height of the highest gable.

A= 20' E= 26' Total heights = 164
B= 26' F= 20' 164 divided by 7
C= 26' G= 20"
D= 26' Building height = 23.5'

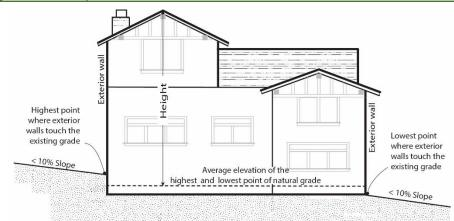
Height Comparison

New Methodology

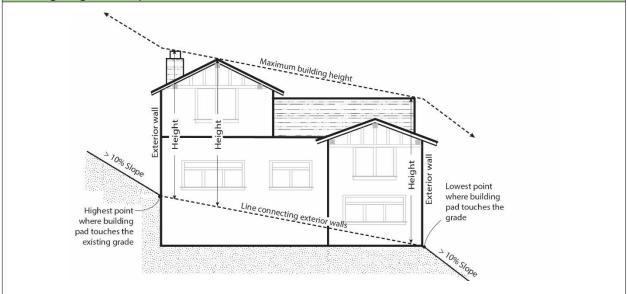
(See NZO §17.03.100)

Height measurement is taken from the average elevation of the highest and lowest point of existing grade under the building to the highest point of the roof, with a slight variation for structures on slopes. This approach provides a more straightforward height calculation, as shown in the figures below. Furthermore, in order to encourage non-flat roofs and roof-top solar, an additional 3 feet is allowed if using a roof pitch of 4:12 (rise to run) or greater to encourage non-flat roofs and roof-top solar.

Building Height on Non-Sloped Lots.



Building Height on Sloped Lots.



Revised NZO Citation	Existing Standard	New Standard	Explanation
Citation		Height Exceptions	
Section 17.24.080 (page IV-6)	Elevators and stair housing, antennae, flagpoles, monuments, oil and gas derricks, church spires, wind turbines, and similar architectural features can be up to 50 feet in all districts.	Projections based on height above structure, not an absolute height as is currently allowed. Chimneys, decorative features, spires, and rooftop open space – 20% above structure height. Elevator(s) and stair towers – 10 feet. Flagpoles regulated in Sign	Proposed standards better limit projections and regulate based on the structure to ensure they are proportional. For instance, in a district with a 35 foot height standard, architectural projections now are permitted to 50 feet. Under the proposed regulations, the projection would be allowed to go to 42 feet.
		Chapter.	
Castian	H t- 100/ i	Height Modifications	
Section 17.62.020(B)(1) (page V-51)	Up to 10% increase in District height standard; approved by Zoning Administrator.	Up to 50% increase in District height standard, approved by Planning Commission.	Exceptions to Height (and Lot Coverage) standards must be approved by Resolution (pursuant to the General Plan). The Zoning Administrator does not adopt resolutions, so these two modifications must go to a higher review authority than in the existing zoning ordinances. Because of the higher Review Authority, the potential modification is higher (50%) than existing.



Floor Area

Floor Area Comparison					
Revised NZO Citation	Existing Standards	New Standards NZO §17.03.080	Moving Forward		
Section 17.03.080 (page I-11) Applied throughout the Revised Draft NZO.	 Floor area distinguishes between gross and net: Gross is measured to the surface of interior walls and includes corridors, stairways, elevator shafts, attached garages, porches, balconies, basements, and offices. Net excludes vents, shafts, stairs, corridors, attics, and unenclosed porches and balconies. Gross is the common form of floor area use. Net are references only in a couple instances. Note: Some building code calculations for area are measured using the exterior extent of the exterior wall and calling that "gross." 	Floor area is calculated as one measurement taken from the interior of the surrounding exterior wall of a structure, with some exclusions (e.g., mechanical rooms, belowgrade crawl spaces) and counting stair and elevator space once regardless of the number of stories.	The Revised NZO approach provides a clear standard for all floor area related standards throughout Title 17. Simplifying the term to use one rule of measurement provides clarity. However, the City could revise the definition, including lining up the Floor Area measurement with the existing definition of Gross Floor Area which is currently used extensively in the existing Zoning Ordinances.		

Fences, Freestanding Walls, and Hedges

Fences, Freestanding Walls, and Hedges Comparison

Companson				
Revised NZO Citation	Existing Standards	New Standards	Explanation	
	Within the	Front Setback		
Section 17.24.090(A)(1) (page IV-7)	Exempt if fence or wall is 6 feet or less and gatepost is less than 8 feet in height. If greater than 6 feet in height, Minor CUP Required.	Same standard as existing, subject to ensuring adequate vision clearance.	The existing standard brought forward with the Revised Draft NZO to ensure consistency. The City could consider further limit the height of fences in the front setback to reflect the less rural nature of the City as compared to the County and to address the walling off of properties from the public right-of-way.	
		aterials		
Section 17.24.090(B) (page IV-8)	No existing standards.	With limited exceptions, limitations on the use of chain link and concrete/masonry block. Requirement for morefinished side to be facing outward.	Design elements added to ensure aesthetic quality of fencing as many fences and walls will not need permits and not get reviewed by DRB.	

Fences, Freestanding Walls, and Hedges Comparison

Companis	Companson				
Revised NZO Citation	Existing Standards	New Standards	Explanation		
	H	ledges			
Section 17.24.090 (B)(4) (page IV-8)	Fence development standards include Walls, but not Hedges.	Hedges now included with fences and walls in terms of heights and permit requirements.	The addition of hedges is intended to clear up a gap in existing regulations within the City. The City could revise this section to provide different height standards and/or permit requirements for hedges.		
	Vision	Clearance			
Section 17.24.090(D) (page IV-8) and Section 17.24.210	Inland – Corner lot vision triangle in all zones: 10 feet Coastal – Corner lot vision triangle: AG & RES Districts: 10 feet. All other zone districts: 7 feet. Height limit in vision triangle: Inland – 3 feet; Coastal – 4 feet.	The NZO defers to the Public Works Department for determining the appropriate vision triangle dimensions for new development.	The deference to Public Works reflects the reality that the vision clearance requirements in the existing Zoning Ordinances are inadequate. Staff could work further with Public Works to provide greater clarity with rerepeat to codifying vision clearance dimensions.		



Outdoor Storage

Outdoo	Outdoor Storage Comparison			
Revised NZO Citation	Existing Standards	New Standards	Explanation	
Section 17.24.130 (page IV-10)	No standards for outdoor storage. GMC Chapter 12.13 regulates	Standards apply to the storage of materials or goods for sale or use as part of a business outside of a building for more than 72 hours.	The intent of the standards to is to limit the potential for negative visual impacts to the surrounding area and	
	the accumulation of materials visible from a	Residential, Commercial, Office, and Open Space Districts: No outdoor storage is permitted.	neighborhoods.	
	public street, alley, or neighboring property as a public nuisance.	Industrial and Public and Quasi-Public Districts: Not permitted in front or street side setbacks.	The City could consider allowing more flexibility in certain zone districts for the outdoors storage of materials	
		Agricultural Districts: Allowable if associated with a permitted agricultural use, located outside of all required setbacks, and screened from adjacent residential properties and public rights-of-way.	and goods or adjust some of the current NZO standards to be more-strict and limiting throughout all zone districts, or only in certain zones.	
		All allowable outdoor storage must be screened from public views.		



Environmentally Sensitive Habitat Areas

Environmentally Sensitive Habitat Areas Comparison

Compa	Companson				
Revised NZO	Existing Standards	New Standards	Explanation		
Citation					
		erall Framework			
Chapter 17.30	ESH-GOL and RC-GOL	ESHA-specific Chapter	The standards and		
(page IV-39)	overlays taken from the	added. Includes	procedures in the draft NZO		
	County's 1993 Goleta	standards for various	are designed to fully		
	Community Plan for	ESHA, requirements for	implement the General Plan		
	development within	Initial Site Assessment	Conservation Element.		
	mapped ESHA.	Screenings and			
		Biological Studies, and			
		specific mitigation,			
		restoration and			
		monitoring			
Section	No specific standard in	requirements. 100-foot default setback	Allowance to reduce SPA		
17.30.070(B)	Inland.	100-100t deladit setback	buffer consistent with		
(page IV-45)	illialiu.	Can be reduced, but not	General Plan policy CE 2.2		
(page 1V-43)	In Coastal, 100 feet for	less than 25 feet, with	with high burden of Major		
	streams in urban areas,	approval of Major CUP.	CUP, for a setback less than		
	which can be adjusted up	approvar or iviajor cor .	100 feet, which will trigger		
	or down based on four		CEQA review.		
	factors (not based on				
	proposed development).		Staff could review the		
	, ,		language allowing for SPA		
			buffer reductions to further		
			clarify in what instances the		
			Planning Commission could		
			approve a reduction.		
	Initia	l Site Assessment			
Section	Development within ESHA	Trigger for Biological	Trigger expanded to include		
17.30.030	Overlays require	Study is development	development beyond the		
(page IV-40)	application information to	within 300 feet of ESHA.	actual ESHA. This reflects the		
(10-11-19)	determine potential		reality that new		
	impacts to ESHA.	In previous draft, the	development outside of, but		
	'	trigger was for a	near ESHA could still have		
		Biological Study where	negative impacts on the		
		development within 100	ESHA.		
		feet of ESHA.			

Environmentally Sensitive Habitat Areas Comparison

Compa	rison		
Revised NZO Citation	Existing Standards	New Standards	Explanation
			The City could alter the distance from ESHA that triggers a Biological Study so as to impact fewer projects that may be less likely to impact ESHA, similar to the previous draft NZO.
			Staff could also develop an additional EHSA overlay. However, such an overlay may not include all actual ESHA and would need to be updated whenever ESHA is either identified, changed, or removed. In addition, the General Plan already includes a figure for mapped ESHA that can guide enforcement of this development standard (see General Plan Figure 4-1).
		Fencing	
Section 17.30.050(J) (page IV-44)	No specific fencing regulations with potential to impact ESHA.	Prohibited in EHSA or ESHA buffer. Where potential to impact ESHA, height limit of 40 inches; 14-inch ground clearance, no solid or chain-link fences allowed.	Intent of regulation is to ensure adequate passage for animals accessing ESHA. Planning Commission comment did note concern regarding rodents from gaining access to private yards. The standard could be removed or further limited so as to not have such an
			removed or further I

Environmentally Sensitive Habitat Areas Comparison

Companson				
Revised NZO Citation	Existing Standards	New Standards	Explanation	
	Grad	ing and Grubbing		
Section 17.24.100 (page IV-9)	Inland No standards unless within the ESH-GOL Overlay. Within ESH-GOL: LUP. Vegetation Removal of up to 1-acre or 50-499 linear feet of creek bank; grading of more than 50 cubic yards, but less than 1,500; or removal of native trees of over 6-inch DBH or in Butterfly habitat. Minor CUP. Vegetation removal of more than 1-acre or more than 500 linear feet of creek bank; or grading of more than 1,500 cubic yards. Coastal Zone Standards for general sensitive habitat protections, prohibited uses within habitat area, and required buffers for new development. No applicability unless associated with a project otherwise needing a CDP.	Exempt. More than 500 feet from ESHA. Zoning Clearance. Between 100 and 500 feet of ESHA. LUP/CDP. Within 100 feet, but not abutting ESHA. Minor CUP. Blanket requirement within or adjacent to ESHA.	The NZO includes new provisions for grading and grubbing within the City, even if not associated with a larger project, which would likely trigger different levels of review depending on its proximity to any protected resource (e.g., ESHA, Cultural, Historic, etc.).	

This page intentionally left blank

Goleta NZO Key Issues Guide – Workshop 5

Parking and Loading, Signs, and Lighting

What has changed?

The following workshop will focus on discussing several key topics that were either identified by the public or the Planning Commission as issues that Planning staff should revisit while revising the NZO and/or are key topics that Planning staff has identified as worthy of further consideration and discussion during the current round of scheduled public Planning Commission workshops. Specifically, the following topics will be covered: Parking and Loading Standards, such as for RVs and Trailers, or Reductions in required on-site Parking; Signs; and Lighting.

The key issues Include:



Parking and Loading
Parking Reductions
Recreational Vehicles (RVs) and Trailers
Bicycle Parking
Parking Lot Landscaping and Cover



Signs
Overall
Exempt Signs
Prohibited Signs
Measuring Sign Area
Overall Sign Allowance
Electronic Changeable Copy
Sign Types by District
Approvals and Procedures



Lighting
Overall
Temporary Exemptions
Light Trespass
Lighting Color



This portion of the Key Issues Guide compares existing development standards to the new standards included in the Draft New Zoning Ordinance (NZO). The tables in this guide also demonstrate the steps moving forward to address those proposed changes and reasons for each change.

Parking and Loading

Parking and Loading Comparison			
Revised NZO Citation	Existing Standards	New Standards	Explanation
	P	Parking Reductions	
		Mixed-Use	
Table 17.38.040(A)(1) (page IV-79)	Parking standards may only be reduced as part of the Discretionary Review.	Mixed-Use Development parking standards slightly reduced.	The intent of this parking reduction is to address the realities of mixed-use development, where customers may not need parking when they live on the same site as the business they are going to.
		Residential	
Table 17.38.040(A)(2) (page IV-79)	Parking standards may only be reduced as part of the Discretionary Review.	Residential parking reductions for senior housing and income-restricted units.	Reduction reflects expectation that these uses will require less parking than other residential uses.
		Old Town	
Section 17.38.040(D) (page IV-84) Section 17.38.050(E) (page IV-85)	Parking standards may only be reduced as part of the Discretionary Review.	Reductions within the C-OT District: A nonconforming parking credit for existing underparking. Credit for on-street parking that is located adjacent to	The City could allow greater reductions in Old Town, including broadening parking reduction options from the C-OT District to the Old Town Overlay District or the City could decrease or eliminate these parking
		frontage.	reductions.

Parking and Loading Comparison			
Revised NZO Citation	Existing Standards	New Standards	Explanation
	(Other Reductions.	
Section 17.38.050 (page IV-84)	Parking standards may only be reduced as part of the Discretionary Review.	Reductions if there is: A Transportation Demand Management program; Availability of public transit; Motorcycle/moped parking; Shared Parking; and/or A project-specific parking modification through a Discretionary Review.	Intent of the parking reductions to address mode shift and less reliance on individual automobiles. The City could revert to required on-site parking and only allow that number to be reduced via a public hearing before the Zoning Administrator or other Review Authority. The City could also create an even more diverse set of options and alternatives to reduce required on-site parking throughout the City.
	Recreation	al Vehicles (RVs) and Trailers	
Section 17.38.070(A)(3) (page IV-86)	RV/Trailers allowed if less than 8 feet in width, 13.5 feet in height, and 40 feet in length. Must be screened for view from public streets. Previous Draft NZO prohibited RVs in front setback, limited size to 15 feet in height and 36 feet in length, and required six-foot fence for screening.	RVs and Trailers allowed in all setbacks with the several limitations: Cannot extend into public right-of-way. Must be operable with current registration. Must not be occupied for living purposes. Must be parked on a paved or gravel surface. Access provided via a City-approved driveway. Only in front setback if no access to another portion of the property. No additional screening requirements for RVs/Trailers.	Revisions were made to previous draft to address public concern and direction from the Planning Commission. As noted to the left, the revised standards are more flexible than existing standards that require screening. The City could revert to the existing standards, revert to previous draft that included a front setback prohibition, or develop different requirements.

Parking and Loading Comparison			
Revised NZO Citation	Existing Standards	New Standards	Explanation
		Bicycle Parking	
Section 17.38.080 (page IV-87)	May be required when project is reviewed by Planning Commission. No explicit requirement included in zoning ordinances.	Short Term – 10 percent of required automobile parking; minimum of two. Long-Term – 1 per unit in multiple-unit residential; 1 per 10 vehicle spaces for large non-residential projects and uses.	These new requirements support General Plan Policy TE 1. These requirements are further supported by the City's recently adopted Bicycle and Pedestrian Master Plan.
	Parking l	ot Landscaping and Cover	
Section 17.38.100(J-K) (page IV-98)	For larger parking lots, trees, shrubbery, and ground cover must be provided at suitable intervals.	50% of parking areas must be shaded or of light-colored materials. 10% of parking area must be landscaped.	New standards provided to address heat island effect, to provide aesthetic benefits, and to support solar installations in parking lots. The City could reduce these requirements or eliminate them altogether.



Signs Comparison			
Revised NZO Citation	Existing Standards	New Standards	Explanation
		Overall	
Chapter 17.40 (page IV-106)	The existing Zoning Ordinance still refers to the old County Sign Regulations of Article I, Chapter 35.	The NZO incorporates the guiding General Plan standards from policy VH 4.13 for new and existing signs/signage into the development standards detailed throughout the approximately 24 pages of zoning standards within Chapter 17.41. This chapter also aims to address changes in sign use and address Constitutional speech issues.	The updated sign regulations are meant to better fit within the NZO and as such, specific sign procedures have been eliminated. The City could revert to the County ordinance, adopt the NZO standards as written, or chose to revisit specific types of signs in order to further refine proposed standards.
	Ex	empt Signs	
Section 17.40.030 (page IV-107)	Five exemptions included: Certain flags, signs of governmental entity, signs of public utility for safety purposes, signs required by law, and signs within buildings. Other signs do not need a Sign Certificate of Conformance (including various temporary signs).	Much more exhaustive list included. New sign types like mobile vendor signs added. Additionally, exemptions included to ensure compliance with recent case law regarding signage and free speech issues.	The inclusion of a more detailed exempt list provides clarity to users and provides clear limits as to when the exemption applies.

Signs Co	Existing Standards	New Standards	Explanation
Citation			
		hibited Signs	
Section 17.40.040 (page IV-110)	List of eight prohibited sign types included.	Much more exhaustive list included. New sign types like human directional signs and wind movement devices included. Prohibitions added for internally lit cabinet and can signs and pole signs.	The new prohibited sign list addresses new issues the previous sign ordinance did not consider. Certain prohibitions added to ensure compliance with General Plan Policy VH 4.13(c), VH 4.13(f), and VH 4.13(g).
	Meas	uring Sign Area	
Section 17.40.060(H) (page IV-115)	The periphery of the sign established by drawing not more than eight straight lines encompassing the extremities of the sign within the smallest possible area. In the case of a double-faced sign, only one face of the sign shall be included in the sign area measurement.	The NZO retains the existing methodology for measuring the overall area of a sign. Note: Figure 17.40.060(H)(1) will be updated pending final resolution of this item. Under the drafted measurement methodology, the donut sign area would be made by a regular octagon surrounding the donut.	The NZO retains the simple and useful methodology for measuring the overall permitted area of a sign. This represents a revision from the previous draft NZO.
		Sign Allowance	
Table 17.40.070(B) (page IV-119)	Not included.	Sign allowance for all signs based on zoning district and street frontage.	This new standard critically limits the overall signage on a site. Currently, overall signage is not regulated.

Signs Comparison			
Revised NZO Citation	Existing Standards	New Standards	Explanation
	Electronic	Changeable Copy	
17.40.060(I)(1) (page IV-117)	Electronic changeable copy not mentioned. Changeable copy allowed in certain enumerated instances (including certain public entertainment uses, services stations, and churches). The previous Draft NZO included an allowance for electronic changeable copy on certain parcels with a display duration of 4 seconds.	Electronic changeable copy still allowed, but locations limited when compared to previous draft with the new requirement for a Major Conditional Use Permit. Display change only allowed twice per day.	Revisions made to tighten the allowance to a narrow set of uses and locations. Additional of a Major Conditional Use requirement ensures compatibility issues will be addressed.
	Sign T	ypes by District	
Table 17.40.070(A) (page IV-119)	Sign types and allowances regulated based on the follow groups: All Districts, Residential Districts, Estate Districts, Agricultural Districts, Commercial and Industrial Districts Outside of Shopping Centers, Shopping Centers, and Permitted in Heavy Commercial and Heavy Industrial Districts Outside of Shopping Centers.	Sign type regulations (size, height, etc.) apply to all signs of that type regardless of district. Sign types allowed or not allowed based on specific district, not general district type.	The proposed regulations ensure sign type consistency between districts. As a streetscape will often have multiple districts, this ensures better consistency. By regulating sign types allowed by each specific district, specific limitations can be applied to certain districts, like is the case with C-OT (freestanding signs not allowed).

Revised NZO	existing Standards	New Standards	Explanation
Citation Approvals and Procedures			
Section 17.40.100 (page IV-124) Section 17.54.020 (page V-22)	Sign Certificate of Conformance (SCC) for individual signs done at staff level. Overall Sign Plan (OSP) for Shopping Centers reviewed by DRB and approved by the Zoning Administrator.	Individual signs that are not part of an OSP require a Zoning Clearance (SCCs eliminated) and DRB review. The NZO retains the OSP but changes the Review Authority to DRB (no ZA role) and extends where they are applied. Individuals sign applications consistent with an OSP do not require DRB review and must obtain a Zoning Clearance.	Removal of SCC and replacement with a ZC is meant to simplify permit procedures while maintaining a similar process. OSP process remains similar to existing with the removal of the ZA approval as signage is more appropriately determined by DRB. The City could reinstitute the ZA approval of OSPs, however, this would add a layer to the process that may not be truly necessary.



Lighting

Lighting	Compari	son	
Revised NZO Citation	Existing Standards	New Standards	Explanation
		Overall	
Chapter 17.35 (page IV-63)	The current Zoning Ordinance does not include any provisions for exterior lighting. The City does have citywide guidelines that are used during the review of lighting by Planning staff and the Design Review Board, these guidelines were not adopted by the City and are uncodified.	The NZO incorporates the guiding General Plan standards from policy VH 4.12 within Chapter 17.35 for all outdoor lighting. The Chapter includes exemptions, prohibition, and general and supplemental requirements. The Chapter does not include a requirement for Lighting Plans, as this is done case-by-case with Design Review Board. As part of the Design Review Board's review of proposed signage, compliance with dark-sky standards is required for approval of a project.	The City could consider additional lighting standards that are not included within the current draft of the NZO to further regulate the location, intensity, and types of exterior lighting, or leave the review of such lighting issues to the Design Review Board on a case-by-case basis, or leave this discussion for the future development of design guidelines.
		Temporary Exemptions	
Section 17.35.020(A)(6) (page IV-63)	Not included.	Temporary exemptions from lighting standards are allowed with approval of the Director. An exemption is valid for up to 30 days and can be renewed at the discretion of the Director.	The exemption is intended to provide an allowance for lighting that may not be envisioned in the NZO but is otherwise non-objectionable on a short-term basis. The City could eliminate this exemption or limit the number of renewals allowed.

Lighting	Compari	son	
Revised NZO Citation	Existing Standards	New Standards	Explanation
		Light Trespass	
Section 17.35.040(C) (page IV-65)	No universal standard currently exists. Lighting Guidelines for parking lot states that the maximum vertical illumination measured at a point five feet within the property line shouldn't be any greater than 0.1 foot-candles.	Light level at property cannot exceed 0.1 foot-candles. The previous Draft NZO only included the existing Lighting Guidelines trespass guidance as a standard (including only applying the standard to parking lot lighting).	General Plan Policy VH 4.12 specifically calls out the prevention of light trespass. This standard for all lighting helps ensure compliance with VH 4.12. The City could revise this standard or make the standard variable based on the purpose of lighting (e.g., security vs. decorative).
		Lighting Color	
Section 17.35.040(D) (page IV-65)	No standard currently exists.	New standard added to revised NZO to limit the color temperature allowed for lighting (3,000 Kelvin). https://www.modern.place/led-color-temperature-chart/	Intent of regulation is to set a standard to apply addressing the temperature of lighting. This standard is new and not required. This standard could be removed or the standard could be raised (DRB could further limit through Design Review).

Goleta NZO Key Issues Guide – Workshop 6

Energy, Housing, Community Assembly, Mobile Vendors, and Accessory Uses

What has changed?

The following workshop will focus on discussing several key topics that were either identified by the public or the Planning Commission as issues that Planning staff should revisit while revising the NZO and/or are key topics that Planning staff has identified as worthy of further consideration and discussion during the current round of scheduled public Planning Commission workshops.

Specifically, the following topics will be covered: Energy, Housing Issues, such as Small-Scale Units, ADUs, and Inclusionary Housing; Community Assembly, including Churches; Mobile Vendors; and Accessory Uses.

The key issues Include:



Energy

Housing



Community Assembly



Mobile Vendors

Accessory Uses



This Key Issues Guide compares existing development standards to the new standards included in the Revised Draft New Zoning Ordinance (NZO). The tables in this guide also provide an explanation as to why any proposed changes were made.



- Energy

[nong)	Campariaan		
Energy	Comparison		
Revised NZO	Existing Standards	New Standards	Explanation
Citation			
		Wind Energy	
Section 17.24.020(D)(3) (page IV-3)	Wind Energy Systems: Major CUP in Residential, Other districts 1 with an LUP, 2+ Minor Conditional Use Permit; AG permitted outright in some instances.	Wind machines classified as an accessory structure and only permissible within the Agricultural Zone District with a 100-foot setback. Wind Energy Conversion Systems (WECS) not allowed.	Change reflects semi- urban nature of the City. Large wind power installations do not fit within the City; more suited for rural areas.
	9	Solar Energy Systems	
Section 17.24.180 (IV- 14)	Solar panels located on rooftops do not need a permit. Ground-mounted systems need an LUP.	Solar energy systems exempt from permitting and height and setback standards, consistent with the Solar Rights Act. Solar Energy Systems definition added. Exception to height limit for pitched roofs.	Changes reflect State law and support installation of solar energy systems.
		Oil and Gas	
Chapter 17.37 (page IV-72)	Oil Drilling and Production has its own regulations; a Major Conditional Use in AG-1, C-2, C-3, M-RP, M-1.	Only new oil and gas facilities that would be permitted are Oil and Gas Pipeline projects with a Major Conditional Use Permit.	Limits on Oil and Gas facilities guided by General Plan Policy LU 10.
	Treatment and Processing Facilities; a Major CUP in Agricultural districts.		

Energy	Comparison		
Revised NZO Citation	Existing Standards	New Standards	Explanation
	Elec	ctrical Vehicle Charging	
Section 17.38.100(G) (page IV-98)	No requirement for EV charging facilities.	Multiple-unit development, office, and lodging uses to provide five percent of parking spaces be electrical vehicle charging stations if the parking facility contains 20 or more parking spaces.	This new requirement is intended to place a clear requirement for charging station parking to further City's carbon emission reduction goals. Currently, this may be required through development review.
		Battery Storage	
N/A	No specific regulations for battery storage facilities. Allowed with a Minor Conditional Use Permit in all zones.	Not included within the definition for the Use Classification definitions.	Pending further discussion, staff will add in battery storage either as a unique land use or within a land use already defined in the NZO. See Energy/Green Issues Standing Committee Meeting agenda for February 7, 2019.

Housing

THE TIES			
Housing	g Compariso	on	
Revised NZO	Existing Standards	New Standards	Explanation
Citation			
		Diverse Housing Types	
Tables 17.07.020, 17.08.020, and 17.09.020 (page II-2)	Regulations and allowances included for Special Care Homes, Dormitories, Transitional and Supportive Housing, and Farmworker	Regulations and allowances included for Emergency Shelters; Farmworker Housing; Group Residential; Live/Work Units; Residential Care Facilities; Residential Facility, Assisted Living; Single-Room Occupancy (SRO) Housing; Supportive Housing; and	Allowances and standards for various housing types included to implement General Plan Policies HE 2.1., HE 2.2, and HE 3.2 as well as implement
Chapter 17.41 (page IV-126)	Housing.	Transitional Housing.	requirements of State law.
Section 17.72.010 (page VI-3)			
		Special Needs Housing	
Section 17.07.030(A) (page II-5)	No similar standard currently exist for housing for people with special needs.	Within RH District, additional density allowed above the district standard of 30 units/acre.	Implements General Plan Policy LU 2.7.
		Special Needs Housing defined to include Emergency Shelters, Transitional and Supportive Housing, Residential Care Facilities, and Farmworker Housing.	
		Small-Scale Units	
Section	No similar standard	Multiple-unit developments in RM	Not required but
17.07.050(C-D) (page II-7)	currently exists for Small-scale units.	and RH zone districts, units of 500 sq. ft. or less have the following development standards:	supports General Plan Housing Element Policy HE 2.1.
		 Required Parking. One space for every two units. Density. Each unit counted as 0.75 of a unit. 	

Housing	g Compariso	on	
Revised NZO Citation	Existing Standards	New Standards	Explanation
		Density Bonus	
Chapter 17.27 (page IV-24)	State law implemented by reference to California Government Code in Ordinance No. 15-03.	NZO still relied primarily on reference to State law. Some procedural information, including the requirement and content of a Density Bonus Agreement.	State housing law requires density bonuses and the law is often changed. NZO references the law rather than needing to edit NZO each time changes are made to the law.
		Inclusionary Housing	
Chapter 17.28 (page IV-27)	No standards codified currently. General Plan Policy HE 2.5 applied to projects through conditions of approval.	Applies to "for-sale" units only. New findings added to support Citypreferred outcomes added for Inclusionary Housing. Fractional unit calculations added to clarify process when partial dwelling units would be required.	Ensures consistency with General Plan Policy HE 2.5. This Chapter could be modified to include rental units; however, it would require that HE 2.5 be amended to include rental units in addition to for-sale units.
		cessory Dwelling Units (ADU)	
Section 17.41.030 (page IV-127)	Ordinance No. 18-01 created updated regulations for ADUs that are now being applied to new applications.	No substantive changes from Ord. No. 18-01.	Implements State law. Supports General Plan Policy HE 2.7.



Community Assembly

Commu	nity Assembly C	omparison	
Revised NZO Citation	Existing Standards	New Standards	Explanation
Tables 17.07.020, 17.08.020, 17.09.020, and 17.11.020 (page II-2)	Churches are permitted use in PI District; Require a Major CUP in all other Zone Districts (except AG and M-GOL, where they are prohibited). Previous Public Draft NZO included specific use standards for Community Assembly, including a limit on hours of operation unless the use received approval of a CUP.	In Revised Draft NZO, Community Assembly requires a Major CUP wherever religious institutions listed as an allowed use in the General Plan except for OI, where no discretionary approval is required. Specific use standards for Community Assembly not included.	The revised approach is designed to ensure consistency with existing practice of the City regarding churches. The City could consider reverting to the approach in the previous Draft NZO or consider a different approach.



Mobile Vendors

Mobile Ve	endors Com	parison	
Revised NZO Citation	Existing Standards	New Standards	Explanation
Tables 17.08.020 and 17.09.020 (page II-10) Section 17.41.180	No adopted regulations for mobile vendors. The City considers	Mobile Vendors are allowed in CR, CC, OT, VS, CI, CG, BP, OI with the requirement of a Temporary Use Permit.	Approach seeks to provide a path forward for mobile vendors while ensuring that these uses do not have significant negative impacts
(page IV-140)	their use as prohibited but has considered mobile vendors a low-priority enforcement issue (See City Council Item B.6 from July 18, 2017).	Specific use standards included to address mobile vendors, including food trucks.	or unintended consequences. The City could pursue either a more-lenient or more-strict approach to regulating mobile vendors, including changing the permit path and locations where they are allowed or may be permitted.



Accessory Uses

Accessory	Uses Compari	son	
Revised NZO Citation	Existing Standards	New Standards	Explanation
Section 17.41.040 (page IV-I32)	In most zoning districts, accessory uses to permitted uses are allowed if the accessory use is incidental to the permitted use. Note: Currently the General Plan is silent on Accessory Uses, but a pending General Plan Amendment will consider clarifying and directing this issue to the zoning regulations.	The NZO allows accessory uses broadly with a specific list of uses that are not allowed as accessory uses. Provides clarity on how to determine if a use is truly accessory to a primary use.	The Revised Draft NZO provides for a broad allowance of accessory uses to allow more flexibility for diverse business types. The City could further regulate certain accessory uses found to have a more-significant negative effect on the surrounding community or area.
		Limits the size allowed for accessory uses, with allowance for greater floor are with the approval of a Major CUP.	Other options include requiring discretionary review whenever an accessory use is proposed that is not permitted as a principal use at that site or prohibit all accessory uses that are not permitted as principal uses.

This page intentionally left blank

Attachment A

Land Use Comparison Table: General Plan to Revised Draft Zoning Ordinance

This page intentionally left blank

Attachment A: Land Use Comparison Table: General Plan to Revised Draft Zoning Ordinance

GP = General Plan; NZO = Draft Zoning Ordinance

"P" – Zoning Permit or Exempt, "MU" – Minor Conditional Use Permit, "CU" – Major Conditional Use Permit, "X" - Allowed Use (permit path is not identified), " – " Use Not Allowed Note: The uses from the GP and NZO are not always identical and as such, compared uses are not always a one-to-one match. This table is provided as a tool to facilitate review of the Draft New Zoning Ordinance.

Note: The uses from the GP and NZO are not alwa										e is provi									
Use	RS	RP	RM	RH	RMHP	CR	CC	ОТ	VS	CI	CG	BP	OI	IS	IG	AG	OSPR	OSAR	PQ
GP: Single Family Detached (one per lot)	X	X	-	-	-	-	-	-	-	-	-	-	-	-	-	X	-	-	-
NZO: Single-Unit Dwelling, Detached	Р	Р	Р	Р	-	-	-	-	1	-	-	-	-	-	-	Р	-	-	-
GP: Single-Family Attached and Detached Dwellings	X	X	X	X	-	-	-	-	-	-	-	-	-	-	-	-	-	-	-
NZO: Single-Unit Dwelling, Attached	Р	Р	Р	Р	-	-	-	-	1	-	-	-	-	-	-	1	-	-	-
NZO: Single-Unit Dwelling, Detached	Р	Р	Р	Р	-	-	-	-	-	-	-	-	-	-	-	Р	-	-	-
GP : Multiunit Apartment Dwellings	-	X	X	X	-	-	-	-	1	-	-	-	-	-	-	1	-	-	-
GP: Residential Units	-	-	-	-	-	-	X	X	-	-	-	-	X	-	-	-	-	-	-
NZO: Single Room Occupancy (SRO) Housing	-	CU	CU	CU	-	-	-	-	-	-	-	-	-	-	-	-	-	-	-
NZO: Group Residential	-	CU	CU	CU	-	-	-	-	-	-	-	-	-	-	-	-	-	-	-
NZO: Live-Work Units	-	-	-	-	-	-	MU	MU	-	-	-	-	MU	-	-	-	-	-	-
NZO: Multiple-Unit Dwelling	-	Р	Р	Р	-	-	CU	CU	-	-	-	-	CU	-	-	-	-	-	-
GP: Mobile Home Parks	-	-	-	-	Х	-	-	-	-	-	-	-	-	-	-	-	-	-	-
NZO: Mobile Home Parks	-	-	-	-	Р	-	-	-	-	-	-	-	-	-	-	-	-	-	-
GP: Secondary (Accessory) Residential Units	X	X	-	-	-	-	-	-	-	-	-	-	-	-	-	Χ	-	-	-
NZO: Accessory Dwelling Unit	Р	Р	Р	Р	-	-	-	-	-	-	-	-	-	-	-	Р	-	-	-
GP: Assisted-Living Residential Units	-	-	X	Х	-	-	-	-	-	-	Χ	-	Χ	-	-	-	-	-	-
NZO: Residential Facility, Assisted Living	-	-	CU	CU	-	-	-	-	-	-	CU	-	CU	-	-	-	-	-	-
GP: Caretaker Unit	-	-	-	-	-	X	X	Χ	Χ	-	Χ	Χ	Χ	Χ	Х	-	-	Χ	X
NZO: Caretaker Unit	-	-	-	-	-	MU	MU	MU	MU	-	MU	Р	Р	MU	MU	-	-	Р	MU
GP: Farmworker Residential Unit	-	-	-	-	-	-	-	-	-	-	-	-	-	-	-	Χ	-	-	-
NZO: Farmworker Housing Complex	-	-	-	-	-	-	-	-	-	-	-	-	-	-	-	Р	-	-	-
GP: Religious Institutions	X	X	X	X	-	-	Х	Χ	-	-	Χ	-	Χ	-	-	-	-	-	X
NZO: Community Assembly	MU	MU	MU	MU	-	-	MU	MU	-	-	MU	-	Р	-	-	-	-	-	MU
GP : Small-Scale Residential Care Facility	X	X	-	-	-	-	-	-	-	-	-	-	-	-	-	Χ	-	-	-
NZO: Residential Care Facilities, Small	Р	Р	Р	Р	Р	-	Р	Р	-	-	-	-	-	-	-	Р	-	-	-
GP: Small-Scale Day Care Center	X	X	X	Х	Х	-	-	-	-	-	-	-	-	-	-	-	-	-	X
NZO: Family Day Care, Small	Р	Р	Р	Р	Р	-	-	-	-	-	-	-	-	-	-	Р	-	-	-
GP: Public and Quasi-public Uses	X	X	X	X	-	X	X	Χ	-	X	Χ	Χ	Χ	X	X	-	-	-	-
GP : Fire Stations	-	-	_	-	-	-	-	-	-	-	-	-	-	-	-	Χ	-	-	X
NZO: Community Garden	MU	MU	MU	MU	-	Р	Р	Р	-	Р	Р	-	-	Р	Р	Р	Р	Р	Р
NZO: Transportation Passenger Terminal	-	-	-	-	-	-	-	-	CU	-	CU	CU	CU	MU	MU	-	-	-	MU
NZO: Social Service Facilities	-	-	-	-	-	MU	MU	MU	-	-	MU	MU	Р	-	-	-	-	-	-
NZO: Public Safety Facility	Р	Р	Р	Р	-	Р	Р	Р	-	Р	Р	-	-	-	-	P*	-	-	Р
NZO: Cultural Institutions and Facilities	-	-	-	-	-	Р	Р	Р	-	Р	-	-	-	-	-	-	-	-	Р
NZO: Day Care Facility	MU	MU	MU	MU	-	MU	MU	MU	-	CU	CU	MU	MU	CU	CU	MU	-	-	Р
NZO: Emergency Shelters	-	-	-	-	-	CU	-	-	-	-	Р	Р	-	-	Р	-	-	-	-
NZO: Government Buildings	-	-	-	-	-	Р	Р	Р	-	CU	Р	Р	Р	-	Р	-	-	-	Р
NZO: Hospitals and Clinics, Hospital	-	-	-	-	-	CU	-	-	-	-	CU	CU	Р	CU	CU	-	-	-	CU
NZO: Hospitals and Clinics, Clinic	-	-	-	-	-	MU	MU	MU	-	-	Р	MU	Р	CU	CU	-	-	-	CU
NZO: Hospitals and Clinics, Skilled Nursing Facility	-	-	-	-	-	MU	MU	MU	-	-	Р	MU	Р	CU	CU	-	-	-	-
NZO: Parking, Public or Private	-	-	-	-	-	MU	MU	MU	MU	MU	MU		-	-	-	-	-	-	-

Attachment A: Land Use Comparison Table: General Plan to Revised Draft Zoning Ordinance (February 2019)

GP = General Plan; NZO = Draft Zoning Ordinance

"P" – Zoning Permit or Exempt, "MU" – Minor Conditional Use Permit, "CU" – Major Conditional Use Permit, "X" - Allowed Use (permit path is not identified), " – " Use Not Allowed Note: The uses from the GP and NZO are not always identical and as such, compared uses are not always a one-to-one match. This table is provided as a tool to facilitate review of the Draft New Zoning Ordinance.

Note: The uses from the GP and NZO are not alwa	1									e is provi									
Use	RS	RP	RM	RH	RMHP	CR	CC	ОТ	VS	CI	CG	BP	OI	IS	IG	AG	OSPR	OSAR	PQ
NZO: Schools, Private	-	-	-	-	-	CU	CU	MU	-	-	CU	-	Р	-	-	-	-	-	Р
NZO: Colleges and Trade Schools	-	-	-	-	-	CU	CU	MU	-	-	Р	-	Р	-	-	-	-	-	Р
NZO: Cemetery	-	-	-	-	-	-	-	-	-	-	-	-	-	-	-	-	-	-	CU
NZO: Funeral Parlors and Internment Services	-	-	-	-	-	-	-	-	-	-	-	_	MU	-	-	-	-	-	-
GP: Home Occupations	X	X	X	X	X	-	-	-	-	-	-	-	-	-	-	-	-	-	-
NZO: Home Occupation	Р	Р	Р	Р	Р	-	P	Р	-	-	-	Р	Р	-	-	Р	-	-	-
GP: Large-Scale Retail Establishments	-	-	-	-	-	X	X	-	-	-	-	-	-	-	-	-	-	-	-
NZO: Large Format Retail (80,000 sf. and larger).	-	-	-	-	-	Р	Р	-	-	-	-	-	-	-	-	-	-	-	-
GP: General Merchandise	-	-	-	-	-	X	X	X	-	-	X	-	-	-	-	-	-	-	-
GP : Apparel and Specialty Stores	-	-	-	-	-	X	X	X	-	-	X	-	-	-	-	-	-	-	-
NZO: General Retail	-	-	-	-	-	Р	Р	Р	-	-	Р	-	-	-	-	-	-	-	-
GP: Food and Drug Stores	-	-	-	-	-	X	X	X	-	X	X	-	-	-	-	-	-	-	-
NZO: General Market	-	-	-	-	-	Р	Р	Р	-	Р	Р	-	-	-	-	-	-	-	-
NZO: Liquor Store	-	-	-	-	-	Р	Р	MU	-	-	Р	-	-	-	-	-	-	-	-
NZO: Specialty Food Sales and Facilities	-	-	-	-	-	Р	Р	Р	-	-	Р	-	-	-	-	-	-	-	-
GP: Building/Landscape Materials and Equipment	-	-	-	-	-	X	X	Х	-	-	Х	-	X	-	X	-	-	-	-
NZO: Building Materials, Sales, and Service	-	-	-	-	-	Р	Р	CU	-	-	Р	-	CU	-	Р	-	-	-	-
NZO: Nurseries and Garden Centers	-	-	-	-	-	Р	Р	CU	-	-	Р	-	MU	-	CU	-	-	-	-
NZO: Large Format Retail (80,000 sf. and larger).	-	-	-	-	-	Р	Р	-	-	-	-	-	-	-	-	-	-	-	
GP : Eating and Drinking Establishments	-	-	-	-	-	X	X	Х	Χ	X	Х	Х	Х	-	-	-	-	-	-
NZO: Bars/Night Clubs/Lounges.	-	-	-	-	-	CU	Р	Р	-	-	Р	-	CU	-	-	-	-	-	-
NZO: Restaurant	-	-	-	-	-	Р	Р	Р	Р	Р	Р	Р	Р	-	-	-	-	-	-
NZO: Mobile Food Facility/Vendor	-	-	-	-	-	Р	Р	Р	Р	Р	Р	Р	Р	-	-	-	-	-	-
GP : Other Retail Trade Establishments	-	-	-	-	-	X	X	X	Χ	-	X	Х	X	-	-	-	-	-	-
NZO: Adult Bookstore, Adult Novelty Store, and Adult	-	-	-	-	-	-	-	-	-	-	Р	-	-	-	-	-	-	-	-
Video Store																			
GP: Coastal Related Commercial	-	-	-	-	-	X	X	X	X	-	-	-	-	-	-	-	-	-	-
GP : Finance, Insurance, and Real Estate	-	-	-	-	-	X	X	X	-	-	X	X	X	-	-	-	-	-	-
NZO: Finance, Insurance, and Real Estate	-	-	-	-	-	Р	Р	Р	-	-	Р	Р	Р	-	-	-	-	-	-
GP: Information Technology Services	-	-	-	-	-	-	-	-	-	-	X	X	X	-	-	-	-	-	-
NZO: Information Technology Services	-	-	-	-	-	-	-	-	-	-	Р	Р	Р	-	-	-	-	-	-
GP: Professional Services	-	-	-	-	-	-	X	X	-	-	X	-	X	-	-	-	-	-	-
NZO: Professional Services	-	-	-	-	-	-	Р	P/CU	-	-	Р	-	Р	-	-	-	-	-	-
GP: Personal Services	-	-	-	-	-	X	X	X	-	-	X	X	X	-	-	-	-	-	-
NZO: General Personal Services	_	-	-	-	-	P	P	Р	-	-	Р	Р	Р	-	-	-	-	-	-
NZO: Restricted Personal Services	-	-	-	-	-	MU	MU	CU	-	-	Р	-	-	-	-	-	-	-	-
NZO: Maintenance and Repair Services	-	-	-	-	-	Р	Р	Р	-	-	Р	-	-	-	-	-	-	-	-
GP: Business Services	-	-	-	-	-	-	X	X	-	-	X	Χ	X	-	-	-	-	-	-
NZO: Business Services	-	-	_	_	-	-	Р	Р	-	_	Р	Р	Р	-	-	_	-	-	_
GP: Medical and Health-Related Services	-	-	-	-	-	X	Χ	X	-	-	-	-	X	-	-	-	-	-	-
NZO: Medical and Dental Services	`	-	-	-	-	Р	Р	P/CU	-	-	-	-	Р		-	-	-	-	-

Attachment A: Land Use Comparison Table: General Plan to Revised Draft Zoning Ordinance

GP = General Plan; NZO = Draft Zoning Ordinance

"P" – Zoning Permit or Exempt, "MU" – Minor Conditional Use Permit, "CU" – Major Conditional Use Permit, "X" - Allowed Use (permit path is not identified), " – " Use Not Allowed Note: The uses from the GP and NZO are not always identical and as such, compared uses are not always a one-to-one match. This table is provided as a tool to facilitate review of the Draft New Zoning Ordinance.

Note: The uses from the GP and NZO are not alway	ys identic	1		1	1					ie is provi			icilitate r	eview oj i	ine Drajt				
Use	RS	RP	RM	RH	RMHP	CR	CC	OT	VS	CI	CG	BP	OI	IS	IG	AG	OSPR	OSAR	PQ
GP: Educational Services	-	-	-	-	-	-	-	X	-	-	X	-	X	-	-	-	-	-	-
NZO: Instructional Services	-	-	-	-	-	-	-	Р	-	-	Р	-	Р	-	-	-	-	-	-
GP : Entertainment and Recreation Services	-	-	-	-	-	X	X	X	Χ	-	-	-	X	-	-	-	-	-	-
NZO: Banquet and Conference Center	-	-	-	-	-	CU	-	CU	Р	-	-	-	-	-	-	-	-	-	-
NZO: Indoor Sports and Recreation	-	-	-	-	-	Р	Р	MU	Р	-	-	-	MU	-	-	-	-	-	_
NZO: Cinemas	-	-	-	-	-	Р	Р	-	Р	-	-	-	-	-	-	-	-	-	-
NZO: Outdoor Entertainment	-	-	-	-	-	-	-	-	-	-	-	-	-	-	-	-	-	-	_
GP: Building and Construction Services	-	-	-	-	-	-	-	-	-	-	X	-	-	Х	X	-	-	-	-
NZO: Construction and Material Yards	-	-	-	-	-	-	-	-	-	-	CU	-	-	Р	Р	-	-	-	_
GP : Other Services	-	-	-	-	-	X	X	X	Χ	X	Х	-	-	Х	Х	-	-	-	-
NZO: Adult Live Entertainment Theater	-	-	-	-	-	-	-	-	-	-	-	-	-	CU	CU	-	-	-	_
NZO: Adult Motion Picture or Video Arcade	-	-	-	-	-	-	-	-	-	-	-	-	-	CU	CU	-	-	-	-
NZO: Adult Motion Picture Theater	-	-	-	-	-	-	-	-	-	-	-	-	-	CU	CU	-	-	-	_
NZO: Catering Service	-	-	-	-	-	Р	Р	Р	Р	-	Р	-	-	Р	Р	-	-	-	-
NZO: Animal Sales and Grooming	-	-	-	-	-	Р	Р	Р	-	-	Р	-	-	-	-	-	-	-	_
NZO: Boarding, Kennel	-	-	-	-	-	CU	MU	MU	-	-	CU	-	-	-	-	-	-	-	-
NZO: Veterinary Services	-	-	-	-	-	-	MU	MU	-	-	Р	-	-	Р	Р	-	-	-	-
NZO: Towing Services	-	-	-	-	-	-	-	-	-	-	-	-	-	Р	Р	-	-	-	-
NZO: Light Fleet-Based Services	-	-	-	-	-	-	-	-	-	-	CU	-	-	Р	Р	-	-	-	-
NZO: Banks and Financial Institutes, Check Cashing								CU			0								
Business	_	-	_	-	-	-	-	CU	-	_	P	-	-	_	-	-	-	-	_
GP: Resorts	-	-	-	-	-	-	-	-	X	-	-	-	-	-	-	-	-	-	-
NZO: Time Share Use	-	-	-	-	-	-	-	-	Р	-	-	-	-	-	-	-	-	-	-
GP : Hotels, Motels, Bed and Breakfast Inns	-	-	-	-	-	X	X	X	X	-	-	-	-	-	-	-	-	-	-
NZO: Hotels and Motels	-	-	-	-	-	Р	Р	CU	Р	-	-	P*	P*	-	-	-	-	-	-
GP: RV Parks	-	-	-	-	-	-	-	X	X	-	X	-	-	-	-	-	-	-	-
NZO: Recreational Vehicle Parks	-	-	-	-	-	-	-	CU	CU	-	CU	-	-	-	-	-	-	-	-
GP : Other Visitor Services and Attractions	-	-	-	-	-	-	-	-	X	-	X	-	-	-	-	-	-	-	_
GP : (Retail –) Automotive Sales and Rentals	-	-	-	-	-	-	-	X	-	-	X	-	-	X	X	-	-	-	-
NZO: Automobile/Vehicle Sales and Leasing	-	-	-	-	-	-	-	CU	-	-	MU	-	-	Р	Р	-	-	-	-
NZO: Auction	-	-	-	-	-	-	-	-	-	-	Р	-	-	Р	-	-	-	-	-
NZO: Automobile Rentals	-	-	-	-	-	-	-	CU	-	-	Р	-	-	Р	Р	-	-	-	-
GP : Auto Repair and Painting	-	-	-	-	-	-	-	-	-	-	X	-	-	X	X	-	-	-	-
NZO: Automobile/Vehicle Service and Repair, Major	-	-	-	-	-	-	-	P*	-	-	CU	-	-	MU	Р	-	-	-	
NZO: Automobile/Vehicle Service and Repair, Minor	-	-	-	-	-	-	-	P*	-	-	Р	-	-	MU	Р	-	-	-	
NZO: Heavy Vehicle & Large Equipment Sales/Rental,	_				_		_		_	_	CU	_		Р	D	_	_		
Service, & Repair														r	ı-			-	
GP: Auto Wrecking Yard/Junk Yard	-	-	-	-	-	-	-	-	-	-	X	-	-	Χ	Χ	-	-	-	-
NZO: Automobile Wrecking/Junk Yard	-	-	_	-	-	-	_	-	_	-	CU	-	-	CU	CU	-	-	-	
GP: Auto Service (Gas) Station	-	-	-	-	-	X	-	X	-	X	X	-	-	-	Χ	-	-	-	-
NZO: Service and Gas Stations	-	-	_	-	-	CU	_	CU	-	P	CU	_	-	-	Р	-	-	-	-

February 2019

Attachment A: Land Use Comparison Table: General Plan to Revised Draft Zoning Ordinance (February 2019)

GP = General Plan; NZO = Draft Zoning Ordinance

"P" – Zoning Permit or Exempt, "MU" – Minor Conditional Use Permit, "CU" – Major Conditional Use Permit, "X" - Allowed Use (permit path is not identified), " – " Use Not Allowed Note: The uses from the GP and NZO are not always identical and as such, compared uses are not always a one-to-one match. This table is provided as a tool to facilitate review of the Draft New Zonina Ordinance.

Note: The uses from the GP and NZO are not alwa	RS	RP	RM	RH	RMHP	CR	CC	OT	VS	e is provi	CG	BP	OI	IS	IG IG	AG	OSPR	OSAR	PQ
GP: Car Wash	-	-	-	-	-	-	X	Х	-	X	Х	-	-	-	-	-	-	-	-
NZO: Automobile/Vehicle Washing	_	-	_	-	-	-	P	CU	-	P	P	-	-	-	-	_	-	-	_
GP: General Wholesale Trade	-	-	-	-	-	-	-	-	-	-	X	_	-	Χ	X	-	-	_	_
NZO: Wholesaling and Distribution	-	-	-	-	-	-	-	-	-	-	Р	-	-	Р	Р	-	-	-	-
GP: Warehousing – General	-	-	-	-	-	-	-	-	-	-	X	X	-	X	X	-	-	-	_
NZO: Indoor Warehousing and Storage	-	-	-	-	-	-	-	-	-	-	Р	Р	-	Р	Р	-	-	-	
NZO: Chemical, Mineral and Explosives Storage	-	-	-	-	-	-	-	-	-	-	-	-	-	CU	CU	-	-	-	_
GP : Warehousing – Self-Storage	-	-	-	-	-	-	-	-	-	-	Х	-	-	Χ	Χ	-	-	-	
NZO: Personal Storage	-	-	-	-	-	-	-	-	-	-	MU	-	-	Р	Р	-	-	-	-
GP : Outdoor Storage	-	-	-	-	-	-	-	-	-	-	X	-	-	Χ	Χ	-	-	-	-
NZO: Outdoor Storage	-	-	-	-	-	-	-	-	-	-	CU	-	-	Р	Р	-	-	-	-
GP : General Manufacturing – No Noxious Impacts	-	-	-	-	-	-	-	-	-	-	-	X	-	X	Χ	-	-	-	-
NZO: Limited Industrial	-	-	-	-	-	-	-	-	-	-	-	Р	-	Р	Р	-	-	1	-
NZO: Custom Manufacturing	-	-	-	-	-	-	-	-	-	-	-	Р	-	Р	Р	-	-	-	-
GP : General Manufacturing – Potential Noxious															X				
Impacts	_	_	_	_		-	_	-	-	_	_	_	_		^	_	_		_
NZO: Heavy Manufacturing	-	-	-	-	-	-	-	-	-	-	-	-	-	MU	Р	-	-	-	-
NZO: Oil and Gas Facilities	-	-	-	-	-	-	-	-	-	-	-	-	-	-	CU	-	-	-	-
GP : Research and Development	-	-	-	-	-	-	-	-	-	-	-	X	X	-	Χ	-	-	-	-
GP : Scientific and Similar Instruments	-	-	-	-	-	-	-	-	-	-	-	X	X	-	X	-	-	-	-
GP: Bio-Medical Technology	-	-	-	-	-	-	-	-	-	-	-	X	X	-	Χ	-	-	-	-
GP: Other Advanced Technology	-	-	-	-	-	-	-	-	-	-	-	X	X	-	X	-	-	-	_
NZO: R&D and Technology	-	-	-	-	-	-	-	-	-	-	-	Р	Р	-	Р	-	-	-	-
GP: Transportation (other than right-of-way)	-	-	-	-	-	-	-	-	-	-	-	-	-	X	Χ	-	-	-	_
NZO: Vehicle Storage	-	-	-	-	-	-	-	-	-	-	-	-	-	Р	Р	-	-	-	-
GP: Wireless Communications/Telecommunications	-	-	-	-	-	X	X	X	X	X	X	X	X	Χ	Χ	X	-	-	X
NZO: Facilities within Buildings	-	-	-	-	-	-	-	-	-	-	Р	Р	Р	Р	Р	-	-	-	-
GP: Utilities	-	-	-	-	-	-	-	-	-	-	-	X	X	-	-	-	-	-	-
NZO: Utilities, Major	-	-	-	-	-	-	-	-	-	-	-	CU	CU	-	-	-	-	-	-
GP: Orchards and Vineyards	-	-	-	-	-	-	-	-	-	-	-	-	-	-	-	X	-	-	_
GP: Row Crop Production	-	-	-	-	-	-	-	-	-	-	-	-	-	-	-	X	-	-	-
GP: Specialty Agriculture and Floriculture	-	-	-	-	-	-	-	-	-	-	-	-	-	-	-	X	-	-	_
NZO: Crop Cultivation	-	-	-	-	-	-	-	-	-	-	-	-	-	-	-	Р	-	-	-
GP: Livestock Grazing	-	-	-	-	-	-	-	-	-	-	-	-	-	-	-	X	-	-	-
GP: Small-Scale Confined Animal Operations	-	-	-	-	-	-	-	-	-	-	-	-	-	-	-	X	-	-	-
NZO: Animal Raising	-	-	-	-	-	-	-	-	-	-	-	-	-	-	-	P	-	-	-
GP: Small-Scale Agricultural Processing	-	-	-	-	-	-	-	-	-	-	-	-	-	-	-	X	-	-	-
NZO: Agricultural Processing	-	-	-	-	-	-	-	-	-	-	-	-	-		-	CU	-	-	-
GP: Small-Scale Greenhouses	-	-	-	-	-	-	-	-	-	-	-	-	-	-	-	X	-	-	-
NZO: Greenhouse	-	-	-	-	-	-	-	-	-	-	-	-	-	-	-	P	-	-	-
GP : Sale of On-Site Agricultural Products	-	-	-	-	-	-	-	-	-	-	-	-	-	-	-	X	-	-	-

Attachment A: Land Use Comparison Table: General Plan to Revised Draft Zoning Ordinance

GP = General Plan; NZO = Draft Zoning Ordinance

"P" – Zoning Permit or Exempt, "MU" – Minor Conditional Use Permit, "CU" – Major Conditional Use Permit, "X" - Allowed Use (permit path is not identified), " – " Use Not Allowed Note: The uses from the GP and NZO are not always identical and as such, compared uses are not always a one-to-one match. This table is provided as a tool to facilitate review of the Draft New Zoning Ordinance.

Use	RS	RP	RM	RH	RMHP	CR	CC	ОТ	VS	CI	CG	BP	OI	IS	IG	AG	OSPR	OSAR	PQ
NZO: Farmers' Stand	-	-	-	-	-	-	-	-	-	-	-	-	-	-	-	CU	-	-	-
GP : Other	-	-	-	-	-	-	-	-	-	-	-	-	-	-	-	X	-	-	-
NZO: Agricultural Support Services	-	-	-	-	-	-	-	-	-	-	-	-	-	-	-	CU	-	-	-
GP: Active Recreation	-	-	-	-	-	-	-	-	-	-	-	-	-	-	-	-	-	Χ	X
NZO: Outdoor Recreation	-	-	-	-	-	-	-	-	-	-	-	-	-	-	-	-	-	CU	-
NZO: Park and Recreation Facilities	-	-	-	-	-	-	-	-	-	-	-	-	-	-	-	-	-	Р	Р
GP : Open Space and Passive Recreation	-	-	-	-	-	-	-	-	-	-	-	-	-	-	-	-	X	X	X
GP: Nature Preserve	ı	-	-	-	-	-	-	-	1	-	-	ı	-	1	-	-	X	X	X
NZO: Passive Open Space	-	-	-	-	-	-	-	-	-	-	-	-	-	-	-	-	Р	Р	Р
GP: Golf Course, including customary ancillary uses & structures	1	-	-	-	-	-	-	-	ı	-	-	1	-	1	-	-	-	X	X
NZO: Outdoor Recreation	-	-	-	-	-	-	-	-	-	-	-	-	-	-	-	-	-	CU	-
GP : General Government Administration	-	-	-	-	-	-	-	-	-	-	-	-	-	-	-	-	-	-	X
NZO: Government Buildings	-	-	-	-	-	Р	Р	Р	-	CU	Р	Р	Р	-	Р	-	-	-	Р
GP : Fire Stations	-	-	-	-	-	-	-	-	-	-	-	-	-	-	-	X	-	-	X
NZO: See "Public Safety Facility"	-	-	-	-	-	-	-	-	-	-	-	-	-	-	-	-	-	-	_
GP : Schools (Public and Private)	-	-	-	-	-	-	-	-	-	-	-	-	-	-	-	-	-	-	X
NZO: Schools, Private	-	-	-	-	-	CU	CU	MU	-	-	CU	-	Р	-	-	-	-	-	Р
GP : Other Governmental Facilities	-	-	-	-	-	-	-	-	-	-	-	-	-	-	-	-	-	-	X
NZO: Government Buildings	-	-	-	-	-	Р	Р	Р	-	CU	Р	Р	Р	-	P	-	-	-	Р
Not Matched																			
NZO: Family Day Care, Large	Р	Р	P	Р	-	-	-	-	-	-	-	-	-	-	-	-	-	-	
NZO: Residential Care Facilities, Large	-	CU	CU	CU	-	-	CU	CU	-	-	-	-	-	-	-	-	-	-	-
NZO: Media Production Facility	-	-	-	-	-	MU	MU	-	-	-	Р	-	-	-	-	-	-	-	
NZO: Farmers' Markets	-	-	-	-	-	MU	MU	MU	-	-	MU	MU	MU	-	MU	-	-	-	-
NZO: Animal Keeping	Р	Р	Р	Р	Р	Р	Р	Р	Р	-	Р	Р	Р	Р	Р	Р	-	Р	Р

February 2019