# ATTACHMENT 1 Bridge Assessment



9/1/2023

Kleinfelder Project No.: 24000041.001A

#### SUBJECT: Wabash Cannonball Trail – Bridge Assessment

Between Montpelier and the Eastern edge of Williams County there are three bridges along the Wabash Cannonball Trail. Below is an assessment of each bridge.

#### **South Liberty Street Bridge**



**Bridge Location: Bridge over South Liberty Street** 

Span: 56' Width: 16' ~ 900 sq ft

The bridge over S Liberty St. is a through girder bridge with wood decking over the ties. The roof framing was added on top of the steel plate girders. This bridge and its structural members are in fair condition with minor repairs recommended.



We recommend replacing the wood decking and joists to support maintenance and emergency vehicle loads in the future. Although the trail is not intended for ATV use, when walking the path there were tire marks along portions of the trail. Replacing the decking to support vehicle loads would also ensure any improper use of the path would still be safe and supported. The decking is otherwise in fair condition.



There are a few areas of exposed rebar in the abutments below this bridge. These areas should be repaired and patched to not compromise the integrity of the bridge. Also seen in this photo (underneath the filled region), is vandalism with expletive words. Since this bridge spans over a county road, we recommend painting over. On one side of this bridge there is damaged siding. This damage is purely cosmetic and is not necessary to remedy for structural reasons.



**Bridge Location: Bridge over Williams County Road 15** 

Span: 47' Width: 16' ~ 760 sq ft

The bridge spanning County Road 15 is similar in construction to the bridge spanning S Liberty St. The framing added for the roof is slightly different but in similar condition. This bridge and its structural members are in fair condition with minor repairs recommended. The recommendations of this bridge are similar in nature to the recommendations for the S Liberty St. bridge and are as follows:

- 1. Repair concrete where rebar is exposed.
- 2. Remove decking and joists to support vehicle loads. Ties are to remain.
- 3. Paint over expletive vandalism.

In addition to the above, we recommend adding a handrail to the approach to deter people from walking off the path.





Bridge Location: Beaver Creek (between CR 17 and CR 17.75)

Span: 57' Width: 9.5' ~ 550 sq ft

The bridge spanning Beaver Creek is an open deck girder bridge. This bridge and its structural members are in fair condition with minor repairs recommended. The wood members on this bridge are more weathered than the previous two bridges.

Beaver Creek has a large drop off along the bank. We recommend adding railing to the approach on both sides to deter people from wandering off the path and prevent bicyclists from exiting the path into a drop off hazard. The existing handrail on the bridge is not secured. We recommend replacing this with a handrail that can withstand an impact, since it is a horse friendly trail.





Similar to the previous two bridges, we recommend the decking be replaced to support maintenance and emergency vehicle loads. Some of the ties below the decking have substantial rot and we recommend they be replaced with either new ties or galvanized steel. It is recommended to strip all wood framing, down to the steel, and replace it in its entirety. The layers of wood on this bridge are in worse condition than the previous two bridges and require more immediate attention.

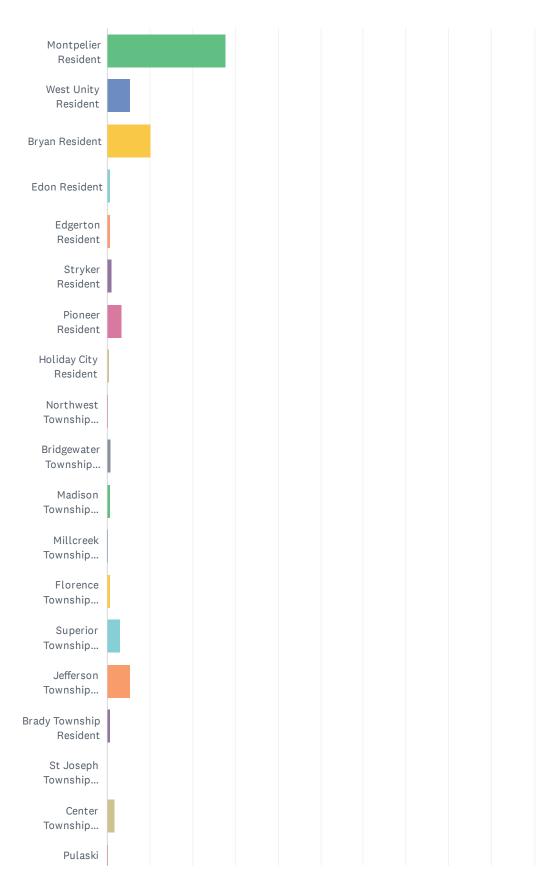
#### **Summary**

For all decking being replaced we recommend using composite or treated boards with integral non-slip or similar coating. For all other wood being replaced (handrail, joists, ties) we recommend using treated boards. The ties that are to be removed can either be replace with new ties or galvanized wide flange beams. For all bridges, the steel substructure is in fair condition and can remain with areas to be spot painted. All concrete abutments should be patched in areas where the concrete has been weathered away and where rebar is exposed.

# ATTACHMENT 2 Public Survey Results

## Q1 Which best describes you?

Answered: 554 Skipped: 0



# Township... Springfield Township... Not a resident of Williams...

40%

50%

60%

70%

80%

90% 100%

0%

10%

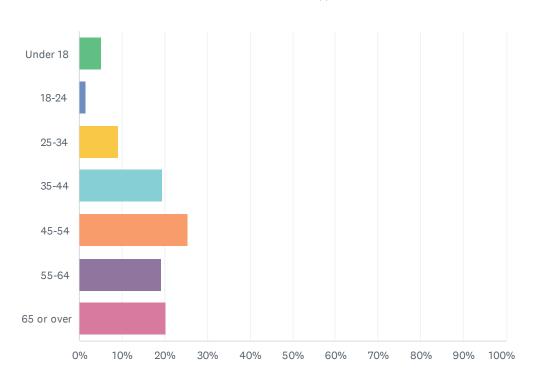
20%

30%

Montpelier Resident       27.80%         West Unity Resident       5.42%         Bryan Resident       10.29%         Edon Resident       0.72%         Edgerton Resident       0.54%         Stryker Resident       1.08%         Pioneer Resident       3.43%         Holiday City Resident       0.36%         Northwest Township Resident       0.18%         Bridgewater Township Resident       0.90%         Madison Township Resident       0.72%	ONSES
Bryan Resident 10.29% Edon Resident 0.72% Edgerton Resident 0.54% Stryker Resident 1.08% Pioneer Resident 3.43% Holiday City Resident 0.36% Northwest Township Resident 0.18% Bridgewater Township Resident 0.90%	54
Edon Resident  Edgerton Resident  Stryker Resident  Dioneer Resident  Holiday City Resident  Sorthwest Township Resident  O.72%  O.54%  O.55%  O.54%  O.55%  O.55%	30
Edgerton Resident  Stryker Resident  1.08% Pioneer Resident  3.43% Holiday City Resident  Northwest Township Resident  3.18% Bridgewater Township Resident  0.90%	57
Stryker Resident 1.08% Pioneer Resident 3.43% Holiday City Resident 0.36% Northwest Township Resident 0.18% Bridgewater Township Resident 0.90%	4
Pioneer Resident  3.43% Holiday City Resident  Northwest Township Resident  0.18%  Bridgewater Township Resident  0.90%	3
Holiday City Resident  Northwest Township Resident  0.36%  Bridgewater Township Resident  0.90%	6
Northwest Township Resident  0.18% Bridgewater Township Resident  0.90%	19
Bridgewater Township Resident 0.90%	2
Shagewater Township Resident	1
Madison Township Resident 0.72%	5
	4
Millcreek Township Resident 0.18%	1
Florence Township Resident 0.72%	4
Superior Township Resident 3.07%	17
lefferson Township Resident 5.23%	29
Brady Township Resident 0.72%	4
St Joseph Township Resident 0.00%	0
Center Township Resident 1.81%	10
Pulaski Township Resident 0.18%	1
Springfield Township Resident 0.54%	3
Not a resident of Williams County 36.10%	6 200
TOTAL	554

## Q2 What is your age range?





ANSWER CHOICES	RESPONSES	
Under 18	5.05%	28
18-24	1.44%	8
25-34	9.21%	51
35-44	19.49%	108
45-54	25.45%	141
55-64	19.13%	106
65 or over	20.22%	112
TOTAL		554

## Q3 What is your zip code?

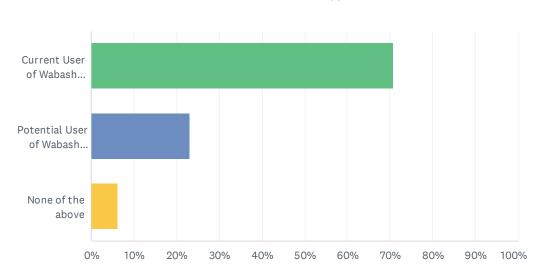
Answered: 542 Skipped: 12

#### Q3 What is your zip code?

 $43515_{\,43549}\,43502_{\,43606}\,43537_{\,43614}\,43551_{\,43402}\,43554\\ 43518\,43506_{\,43566}\,43543_{\,43557}\,43570_{\,43545}\\ 43571_{\,43560}\,43558_{\,43615}\,43567_{\,43517}\,43542_{\,43522}\,43512$ 

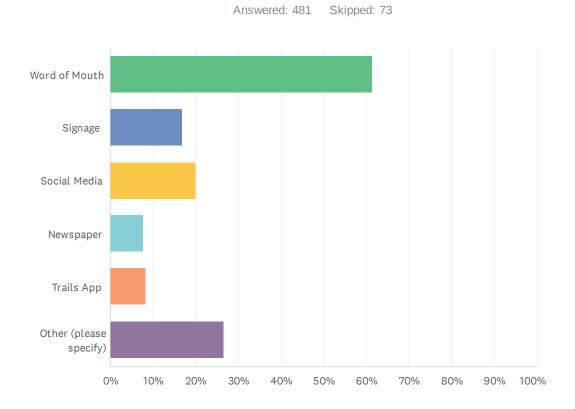
## Q4 Which best describes you?

Answered: 554 Skipped: 0



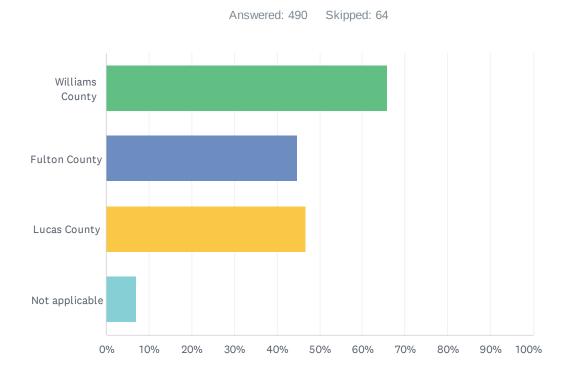
ANSWER CHOICES	RESPONSES	
Current User of Wabash Cannonball Trail	70.76%	392
Potential User of Wabash Cannonball Trail	23.10%	128
None of the above	6.14%	34
TOTAL		554

# Q5 If you are a user of the Wabash Cannonball Trail, how did you hear about it? Please check all that apply.



ANSWER CHOICES	RESPONSES	
Word of Mouth	61.33%	95
Signage	16.84%	81
Social Media	19.96%	96
Newspaper	7.69%	37
Trails App	8.32%	40
Other (please specify)	26.61%	28
Total Respondents: 481		

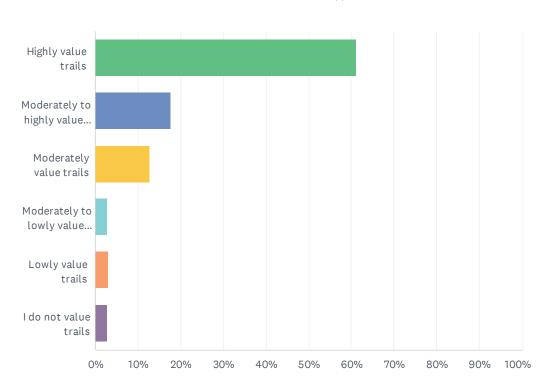
# Q6 If you are a user of the Wabash Cannonball Trail, which county's section have you traveled? Please check all that apply.



ANSWER CHOICES	RESPONSES	
Williams County	65.92%	323
Fulton County	44.69%	219
Lucas County	46.73%	229
Not applicable	6.94%	34
Total Respondents: 490		

## Q7 How much do you value trails?

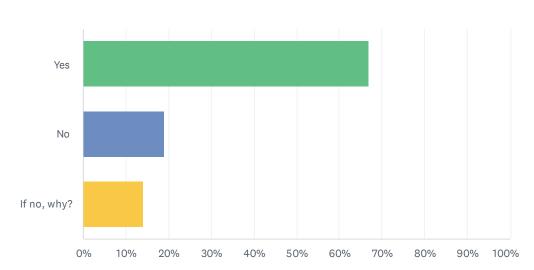




ANSWER CHOICES	RESPONSES
Highly value trails	61.27% 337
Moderately to highly value trails	17.64% 97
Moderately value trails	12.73% 70
Moderately to lowly value trails	2.73% 15
Lowly value trails	2.91% 16
I do not value trails	2.73% 15
TOTAL	550

## Q8 Do you travel other trails in Ohio and nation-wide?





ANSWER CHOICES	RESPONSES	
Yes	67.03%	368
No	18.94%	104
If no, why?	14.03%	77
TOTAL		549

#### Q9 What other trails have you traveled?

Answered: 332 Skipped: 222

#### Q9 What other trails have you traveled?

trail trails State national parks Lots University Parks Several many list OTET canal trail Pumpkin Vine inland coast Little Miami Lucas Cuyahoga University North Country Trail Olentangy Various Erie Towpath Katy area Toledo Metro Parks UT Golls woods Many national parks Buckeye remember names County Angola River NCT Ohio Mountain Hocking Hills Bg parks Elm North Coast Slippery Elm Toledo Metroparks Trail columbus

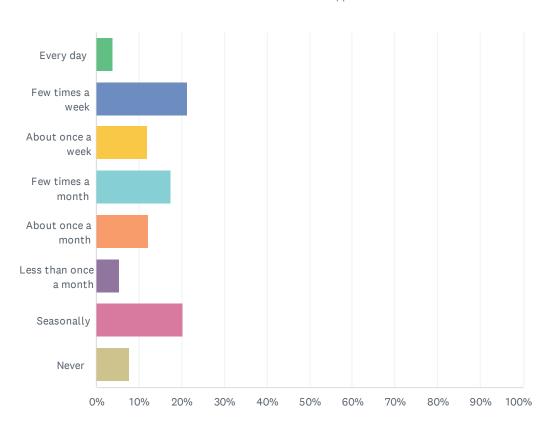
None Florida Michigan Tennessee State parks around Oak Openings Cleveland Appalachian Rails trails

Iron Horse bike trails Metroparks Gap C o Lake Xenia State etc

North Coast Inland hills Toledo woods Coast Inland Trail N Indiana Locally Pumpkinvine North Country Cuyahoga Valley River Greenway Slippery Elm North moose trails others Lake La Su Pokagon Ohio Erie

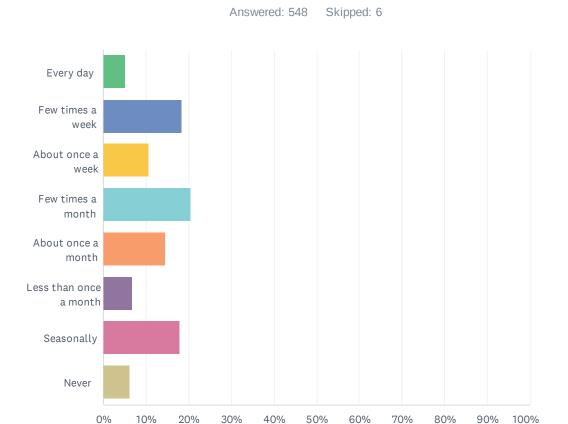
## Q10 How often, on average, do you use trails currently?





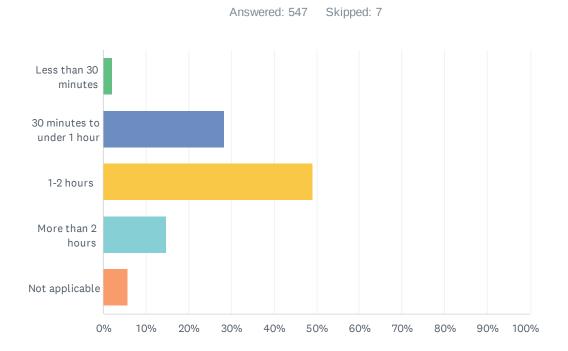
ANSWER CHOICES	RESPONSES	
Every day	3.85%	21
Few times a week	21.25%	116
About once a week	11.90%	65
Few times a month	17.58%	96
About once a month	12.09%	66
Less than once a month	5.31%	29
Seasonally	20.33%	111
Never	7.69%	42
TOTAL		546

## Q11 How often, on average, would you use an improved Wabash Cannonball Trail in Williams County?



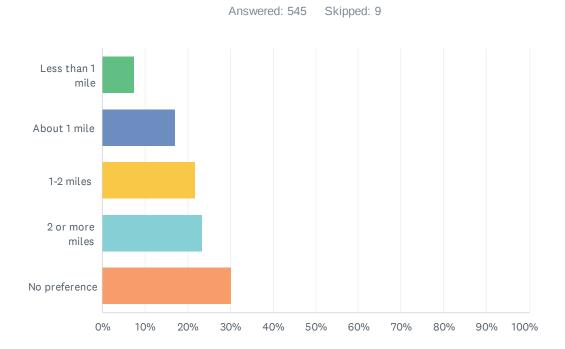
ANSWER CHOICES	RESPONSES	
Every day	5.11%	28
Few times a week	18.25%	100
About once a week	10.77%	59
Few times a month	20.44%	112
About once a month	14.60%	80
Less than once a month	6.75%	37
Seasonally	17.88%	98
Never	6.20%	34
TOTAL		548

# Q12 How much time do you or would you generally spend on the trail each visit?



ANSWER CHOICES	RESPONSES
Less than 30 minutes	2.19% 12
30 minutes to under 1 hour	28.34% 155
1-2 hours	48.99% 268
More than 2 hours	14.63% 80
Not applicable	5.85% 32
TOTAL	547

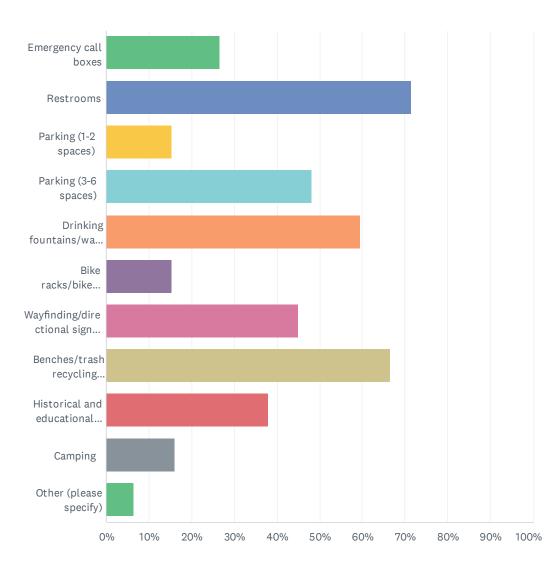
## Q13 How much distance would you prefer to have between trailheads?



ANSWER CHOICES	RESPONSES	
Less than 1 mile	7.52%	41
About 1 mile	17.06%	93
1-2 miles	21.65%	118
2 or more miles	23.49%	128
No preference	30.28%	165
TOTAL		545

# Q14 What amenities would you like to see at trailheads? Please check all that apply.

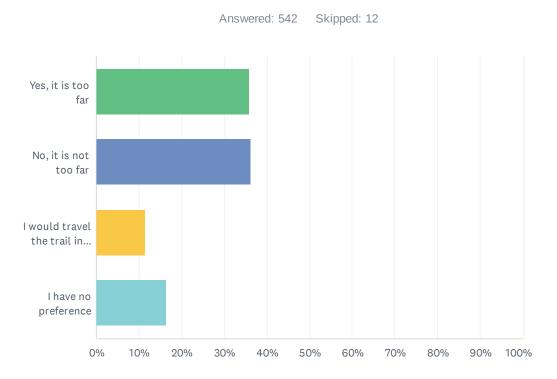




#### Wabash Cannonball Trail

ANSWER CHOICES	RESPONSES	
Emergency call boxes	26.68%	143
Restrooms	71.46%	383
Parking (1-2 spaces)	15.30%	82
Parking (3-6 spaces)	48.13%	258
Drinking fountains/water bottle refill stations	59.51%	319
Bike racks/bike storage	15.30%	82
Wayfinding/directional signage	44.96%	241
Benches/trash recycling receptacles	66.42%	356
Historical and educational plaques	37.87%	203
Camping	16.04%	86
Other (please specify)	6.34%	34
Total Respondents: 536		

Q15 There are approximately 7 miles between the CR13 Montpelier trailhead and the West Unity Wabash Park trailhead. Is this farther than you would prefer between restroom facilities or drinking fountains?



ANSWER CHOICES	RESPONSES	
Yes, it is too far	35.79%	194
No, it is not too far	36.35%	197
I would travel the trail in shorter segments and would not be affected by this	11.44%	62
I have no preference	16.42%	89
TOTAL		542

## Q16 Where would you like to see trailheads?

Answered: 155 Skipped: 399

Q16 Where would you like to see trailheads?

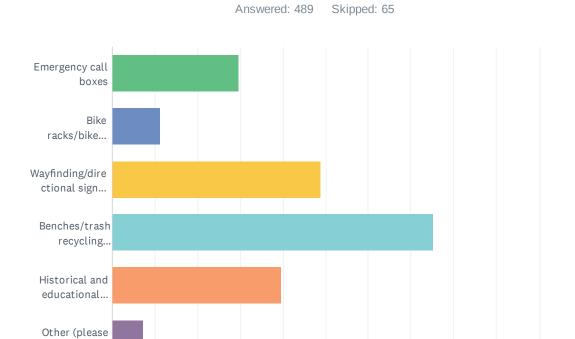
nice county line Montpeller Don't Every N Co Rd towns area Na road matter trail

cr preference wauseon Every miles

Fulton County miles middle parking least sure Unsure trailhead West Unity

Montpeller West Unity Williams County one Cty Rd Maybe

# Q17 What amenities would you like to see along the trail? Please check all that apply.



specify)

10%

20%

30%

40%

50%

60%

70%

80%

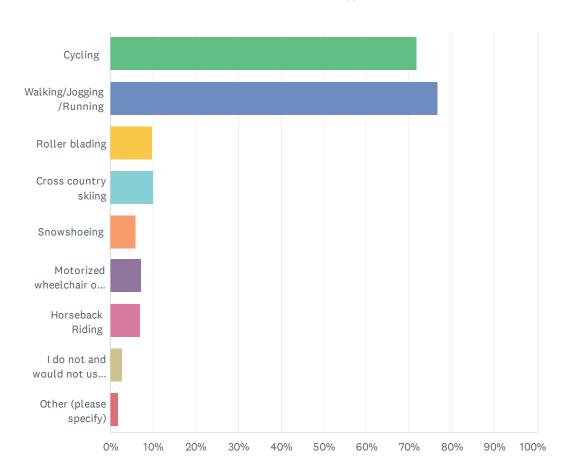
ANSWER CHOICES	RESPONSES	
Emergency call boxes	29.65%	145
Bike racks/bike storage	11.25%	55
Wayfinding/directional signage	48.88%	239
Benches/trash recycling receptacles	75.26%	368
Historical and educational plaques	39.67%	194
Other (please specify)	7.16%	35
Total Respondents: 489		

100%

90%

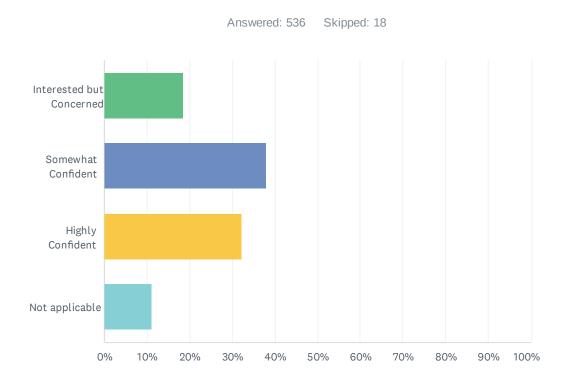
# Q18 What modes of transportation do you prefer for traveling the Wabash Cannonball Trail? Please check all that apply.





ANSWER CHOICES	RESPONSES	
Cycling	71.85%	388
Walking/Jogging/Running	76.67%	414
Roller blading	9.81%	53
Cross country skiing	10.00%	54
Snowshoeing	5.93%	32
Motorized wheelchair or scooter	7.22%	39
Horseback Riding	7.04%	38
I do not and would not use the trail.	2.78%	15
Other (please specify)	1.85%	10
Total Respondents: 540		

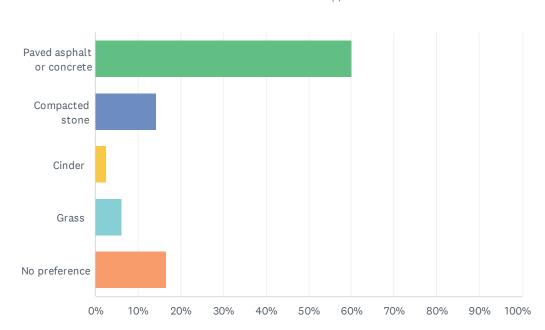
Q19 What category pedestrian/bicyclist would you consider yourself? Interested but Concerned being "not comfortable with bike lanes, may bike on sidewalks even if bike lanes are provided; prefer off-street or separated bicycle facilities or quiet or traffic-calmed residential roads. May not bike at all if bicycle facilities do not meet needs for perceived comfort". Somewhat Confident being "prefer more separated facilities, but are comfortable riding in bicycle lanes or on paved shoulders if need be". Highly Confident being "comfortable riding with traffic; will use roads without bike lanes".



ANSWER CHOICES	RESPONSES	
Interested but Concerned	18.66%	100
Somewhat Confident	37.87%	203
Highly Confident	32.28%	173
Not applicable	11.19%	60
TOTAL		536

# Q20 What type of trail surface would you prefer?





ANSWER CHOICES	RESPONSES	
Paved asphalt or concrete	60.11%	327
Compacted stone	14.34%	78
Cinder	2.57%	14
Grass	6.25%	34
No preference	16.73%	91
TOTAL	5	544

Q21 If you have other feedback or thoughts, please comment below. Please leave your email address so we can contact you during the planning process. Additional questions can be directed to wabashcannonballwmsco@gmail.com.

Answered: 128 Skipped: 426

# ATTACHMENT 3 Cost Estimates



Wabash Cannonball Trail - Montpelier & Williams County Friends of Montpelier Parks, Village of Montpelier, Williams County

Project Number: 24000041

Description: Improvements include improving the existing cinder Wabash Cannonball trail to become a paved and accessible 10-foot-wide asphalt path. Other improvements include crossing treatments at roadways, bridge repairs, and improvements at existing or new trailheads along the route. The Village of Montpelier owns the trail from CR13 to CR17. Williams County owns the trail from CR17 east to the county line. The Hilltop School Connector and West Unity Wabash Park are outside of the corridor and will need approvals by the schools and Village in their respective right of way. Inflation is estimated for summer of 2028 construction utilizing ODOT's inflation calculator.

Village of Montpelier

Village of Mo		
1	CR13 Trailhead Improvements	\$372,000
2	CR13 to SR15 Underpass (0.94 mile)	\$1,275,000
3	SR15 Underpass to CR15 Bridge (1.02 mile)	\$2,120,000
4	CR15 Trailhead & Connector Trail Improvements	\$61,000
5	CR15 Bridge Improvements	\$45,000
6	CR15 Bridge to CR16 (0.96 mile) & CR16 Crossing	\$1,698,000
7	CR16 Trailhead (New)	\$98,000
7	CR16 to CR17 (1.03 mile) & CR17 Crossing	\$1,389,000

Village of Montpelier Total \$7,058,000

*Trail Subtotal* \$6,527,000

9/20/2023

HAC

Date:

Calculated by:

Trailhead Subtotal \$531,000



9/20/2023

HAC

Date:

Calculated by:

Wabash Cannonball Trail - Montpelier & Williams County Friends of Montpelier Parks, Village of Montpelier, Williams County

Project Number: 24000041

Description: Improvements include improving the existing cinder Wabash Cannonball trail to become a paved and accessible 10-foot-wide asphalt path. Other improvements include crossing treatments at roadways, bridge repairs, and improvements at existing or new trailheads along the route. The Village of Montpelier owns the trail from CR13 to CR17. Williams County owns the trail from CR17 east to the county line. The Hilltop School Connector and West Unity Wabash Park are outside of the corridor and will need approvals by the schools and Village in their respective right of way. Inflation is estimated for summer of 2028 construction utilizing ODOT's inflation calculator.

Williams County

Williams County		
9	CR17 Trailhead Improvements	\$92,000
10	CR17 to Beaver Creek Bridge (0.39 mile)	\$843,000
11	Beaver Creek Bridge Improvements	\$72,000
12	Beaver Creek Bridge to CR17-75 (0.33 mile) & CR17-75 Crossing	\$671,000
13	CR17-75 Trailhead (New)	\$62,000
14	CR17-75 to US127 (2.22 mile) & US127 Crossing	\$3,653,000
15	Connector Trail from Hilltop School	\$144,000
16	US127 to (SR191) S Main St (0.29 mile) & SR191 Crossing	\$544,000



Wabash Cannonball Trail - Montpelier & Williams County Friends of Montpelier Parks, Village of Montpelier, Williams County

Project Number: 24000041

Description: Improvements include improving the existing cinder Wabash Cannonball trail to become a paved and accessible 10-footwide asphalt path. Other improvements include crossing treatments at roadways, bridge repairs, and improvements at existing or new trailheads along the route. The Village of Montpelier owns the trail from CR13 to CR17. Williams County owns the trail from CR17 east to the county line. The Hilltop School Connector and West Unity Wabash Park are outside of the corridor and will need approvals by the schools and Village in their respective right of way. Inflation is estimated for summer of 2028 construction utilizing ODOT's inflation calculator.

Williams County (Continued	tinued)
----------------------------	---------

williams County (C				
17	West Unity - Wabash Park Trailhead Improvements			\$129,000
18	Main St (SR191) to S Liberty St (CR20.40) Bridge (0.13 mile	e) _		\$281,000
19	CR20.40 S Liberty St Bridge Improvements			\$45,000
20	S Liberty St (CR20.40) Bridge to CR21 (0.61 mile) & CR21	Crossing		\$983,000
21	CR21 Trailhead (New)			\$61,000
22	CR21 to CR22 (1.0 mile) & CR22 Crossing			\$1,875,000
23	CR22 to CR21N (0.73 mile) & CR21N Crossing			\$1,384,000
24	CR21N Trailhead (New)			\$60,000
25	CR21N to County Line (0.26 mile)			\$360,000
	Wi	Iliams County	Total	\$11,259,000

williams County

Trail Subtotal \$10,711,000

9/20/2023

HAC

Date:

Calculated by:

Trailhead Subtotal \$548,000



Date:

Calculated by:

9/20/2023

HAC

Wabash Cannonball Trail - Montpelier & Williams County
Friends of Montpelier Parks, Village of Montpelier, Williams County

Project Number: 24000041

Description: Improvements include improving the existing cinder Wabash Cannonball trail to become a paved and accessible 10-foot-wide asphalt path. Other improvements include crossing treatments at roadways, bridge repairs, and improvements at existing or new trailheads along the route. The Village of Montpelier owns the trail from CR13 to CR17. Williams County owns the trail from CR17 east to the county line. The Hilltop School Connector and West Unity Wabash Park are outside of the corridor and will need approvals by the schools and Village in their respective right of way. Inflation is estimated for summer of 2028 construction utilizing ODOT's inflation calculator.

Item No.	ltem		Total Quantity	Units	Unit Price	Total Price
Villaαe o	f Montpelier					
1	CR13 Trailhead Improvements		\$372,000			
	Asphalt parking, define parking and trail areas. Connect prop	oosed path to	o existing			
Trail and F	Parking Paving	SubTotal	\$55,220.00			
203	excavation		400	cy	\$25.00	\$10,000.00
203	embankment		200	cy	\$25.00	\$5,000.0
204	subgrade compaction		795	sy	\$2.00	\$1,590.0
204	proof rolling		2	hr	\$175.00	\$350.0
304	aggregate base (8")		250	cy	\$60.00	\$15,000.0
407	non-tracking tack coat		60	gal	\$3.00	\$180.0
441	asphalt concrete surface course (1-1/4")		40	cy	\$265.00	\$10,600.0
441	asphalt concrete intermediate course (1-3/4")		50	cy	\$250.00	\$12,500.0
raffic Co	,	SubTotal	\$15,480.00	-,	,	<i>-</i> ,
620	flexible delineator, post surface mounted		20	each	\$100.00	\$2,000.00
630	sign allowance		lump	sum	\$5,000.00	\$5,000.0
644	center line		0.03	mile	\$5,000.00	\$150.0
644	edge line		0.06	mile	\$4,000.00	\$240.0
644	stop line		10	ft	\$9.00	\$90.0
644	parking stall line		200	ft	\$3.00	\$600.0
644	handicap symbol marking		1	each	\$200.00	\$200.0
special	concrete parking block		8	each	\$250.00	\$2,000.0
special	bollard		4	each	\$275.00	\$1,100.0
special	bollard, hinged		2	each	\$2,050.00	\$4,100.0
,	with Drinking Fountain	SubTotal	\$152,000.00	caon	Ψ2,000.00	ψ1,100.0
1001100111	building and site prep allowance	Oub i Otai	lump	sum	\$18,000.00	\$18,000.0
	pre-cast concrete facility		1	each	\$78,000.00	\$78,000.0
	facility plumbing connection hookups		lump	sum	\$4,000.00	\$4,000.0
611	sanitary manhole		2	each	\$4,500.00	\$9,000.0
611	6" sanitary sewer		200	ft	\$60.00	\$12,000.0
625	site electric and lights allowance		lump	sum	\$8,000.00	\$8,000.0
023	drinking fountain with ADA pedestal fountain and pet station		10111p	each	\$4,100.00	\$4,100.0
638	water service		1	each	\$2,000.00	\$2,000.0
638	8" water main		200	ft	\$2,000.00 \$50.00	\$2,000.0
638			3	each		
oso ncidental:	8" gate valve & box	SubTotal		eacri	\$2,300.00	\$6,900.0
nciaentais 614		Subiotai	\$15,100.00	0.1100	¢2 600 00	¢2 600 0
	maintaining traffic		lump	sum	\$3,600.00	\$3,600.0
623	construction layout stakes & surveying		lump	sum	\$5,500.00	\$5,500.0
624	mobilization		lump	sum	\$6,000.00	\$6,000.0
General		SubTotal	\$12,200.00	!-	C4 400 00	ØF 000 0
	picnic table		4	each	\$1,400.00	\$5,600.0
	bench		6	each	\$600.00	\$3,600.0
	bike repair station and concrete base		1	each	\$3,000.00	\$3,000.0
				construct	ion subtotal	\$250,00
				20% contir	ngencies	\$50,000
				24% inflati	on (2028)	\$72,00
				construct	ion total	\$372,000



Date:

Calculated by:

9/20/2023

HAC

Wabash Cannonball Trail - Montpelier & Williams County
Friends of Montpelier Parks, Village of Montpelier, Williams County

Project Number: 24000041

Description: Improvements include improving the existing cinder Wabash Cannonball trail to become a paved and accessible 10-foot-wide asphalt path. Other improvements include crossing treatments at roadways, bridge repairs, and improvements at existing or new trailheads along the route. The Village of Montpelier owns the trail from CR13 to CR17. Williams County owns the trail from CR17 east to the county line. The Hilltop School Connector and West Unity Wabash Park are outside of the corridor and will need approvals by the schools and Village in their respective right of way. Inflation is estimated for summer of 2028 construction utilizing ODOT's inflation calculator.

Item No.	ltem		Total Quantity	Units	Unit Price	Total Price
Village o	f Montpelier					
2	CR13 to SR15 Underpass (0.94 mile)		\$1,275,000			
Trail Impre	ovements & Paving	SubTotal	\$583,230.00			
201	clearing and grubbing		lump	sum	\$75,000.00	\$75,000.00
202	removals misc.		Iump	sum	\$40,000.00	\$40,000.00
203	excavation		3,550	cy	\$25.00	\$88,750.00
203	embankment		2,650	cy	\$25.00	\$66,250.00
204	subgrade compaction		7,170	sy	\$2.00	\$14,340.00
204	excavation of subgrade		300	cy	\$22.00	\$6,600.00
204	granular embankment		300	cy	\$40.00	\$12,000.00
204	proof rolling		16	hr	\$175.00	\$2,800.00
304	aggregate base (8")		1,350	cy	\$60.00	\$81,000.00
407	non-tracking tack coat		330	gal	\$3.00	\$990.00
441	asphalt concrete surface course (1-1/4")		200	cy	\$265.00	\$53,000.00
441	asphalt concrete intermediate course (1-3/4")		270	cy	\$250.00	\$67,500.00
607	wood fence - decorative/privacy		500	ft	\$150.00	\$75,000.00
Horse Tra	il - Single Tread	SubTotal	\$89,945.00			
201	clearing and grubbing		lump	sum	\$14,000.00	\$14,000.00
203	excavation		810	cy	\$25.00	\$20,250.00
203	embankment		885	cy	\$25.00	\$22,125.00
204	subgrade compaction		2,755	sy	\$2.00	\$5,510.00
204	excavation of subgrade		80	cy	\$22.00	\$1,760.00
204	granular embankment		80	cy	\$40.00	\$3,200.00
204	proof rolling		8	hr	\$175.00	\$1,400.00
411	stabilized crushed aggregate (4")		310	cy	\$70.00	\$21,700.00
Erosion C	ontrol	SubTotal	\$77,625.00			
653	topsoil furnished and placed		650	cy	\$55.00	\$35,750.00
659	seeding and mulching		5,550	sy	\$2.00	\$11,100.00
659	repair seeding and mulching		300	sy	\$1.00	\$300.00
659	commercial fertilizer		0.85	ton	\$900.00	\$765.00
659	water		30	Mgal	\$1.00	\$30.00
670	slope erosion protection		560	sy	\$3.00	\$1,680.00
832	storm water pollution prevention plan		lump	sum	\$8,000.00	\$8,000.00
832	erosion control		lump	sum	\$20,000.00	\$20,000.00



Date:

Calculated by:

9/20/2023

HAC

Wabash Cannonball Trail - Montpelier & Williams County
Friends of Montpelier Parks, Village of Montpelier, Williams County

Project Number: 24000041

Item No.	ltem		Total Quantity	Units	Unit Price	Total Price
2	Continued					
Drainage		SubTotal	\$21,100.00			
602	concrete masonry		2	cy	\$2,000.00	\$4,000.00
611	8" conduit		20	ft	\$80.00	\$1,600.00
611	12", 15", 18" conduit		50	ft	\$110.00	\$5,500.00
611	catch basin		2	each	\$2,500.00	\$5,000.00
611	manhole		1	each	\$5,000.00	\$5,000.00
Traffic Cor	ntrol	SubTotal	\$4,500.00			
644	center line		0.9	mile	\$5,000.00	\$4,500.00
Incidentals	5	SubTotal	\$80,600.00			
614	maintaining traffic		lump	sum	\$20,600.00	\$20,600.00
623	construction layout stakes & surveying		lump	sum	\$15,000.00	\$15,000.00
624	mobilization		lump	sum	\$45,000.00	\$45,000.00
				construction subtotal		\$857,000
				20% contin	ngencies	\$171,000
				24% inflation	on (2028)	\$247,000
				constructi	on total	\$1,275,000



Date:

Calculated by:

9/20/2023

HAC

Wabash Cannonball Trail - Montpelier & Williams County Friends of Montpelier Parks, Village of Montpelier, Williams County

Project Number: 24000041

Item No.	ltem		Total Quantity	Units	Unit Price	Total Price
Village o	f Montpelier					
3	SR15 Underpass to CR15 Bridge (1.02 mile)		\$2,120,000			
Trail Impro	ovements & Paving	SubTotal	\$1,122,675.00			
201	clearing and grubbing		lump	sum	\$85,000.00	\$85,000.00
202	removals misc.		lump	sum	\$45,000.00	\$45,000.00
203	excavation		3,850	cy	\$25.00	\$96,250.00
203	embankment		2,890	cy	\$25.00	\$72,250.00
204	subgrade compaction		7,800	sy	\$2.00	\$15,600.00
204	excavation of subgrade		385	cy	\$22.00	\$8,470.00
204	granular embankment		385	cy	\$40.00	\$15,400.00
204	proof rolling		17	hr	\$175.00	\$2,975.00
304	aggregate base (8")		1,500	cy	\$60.00	\$90,000.00
407	non-tracking tack coat		360	gal	\$3.00	\$1,080.00
441	asphalt concrete surface course (1-1/4")		210	cy	\$265.00	\$55,650.00
441	asphalt concrete intermediate course (1-3/4")		300	cy	\$250.00	\$75,000.00
607	wood fence/railing		200	ft	\$100.00	\$20,000.00
special	boardwalk		600	ft	\$900.00	\$540,000.00
Horse Trai	il - Single Tread	SubTotal	\$98,105.00			
201	clearing and grubbing		lump	sum	\$15,500.00	\$15,500.00
203	excavation		875	cy	\$25.00	\$21,875.00
203	embankment		965	cy	\$25.00	\$24,125.00
204	subgrade compaction		3,000	sy	\$2.00	\$6,000.00
204	excavation of subgrade		90	cy	\$22.00	\$1,980.00
204	granular embankment		90	cy	\$40.00	\$3,600.00
204	proof rolling		9	hr	\$175.00	\$1,575.00
411	stabilized crushed aggregate (4")		335	cy	\$70.00	\$23,450.00
Erosion C	ontrol	SubTotal	\$85,220.00			
653	topsoil furnished and placed		700	cy	\$55.00	\$38,500.00
659	seeding and mulching		6,500	sy	\$2.00	\$13,000.00
659	repair seeding and mulching		300	sy	\$1.00	\$300.00
659	commercial fertilizer		1.0	ton	\$900.00	\$900.00
659	water		30	Mgal	\$1.00	\$30.00
670	slope erosion protection		650	sy	\$3.00	\$1,950.00
832	storm water pollution prevention plan		lump	sum	\$8,540.00	\$8,540.00
832	erosion control		lump	sum	\$22,000.00	\$22,000.00



Date:

Calculated by:

9/20/2023

HAC

Wabash Cannonball Trail - Montpelier & Williams County Friends of Montpelier Parks, Village of Montpelier, Williams County

Project Number: 24000041

Item No.	ltem .		Total Quantity	Units	Unit Price	Total Price
			Quantity	Ullits	FIICE	FIICE
3	Continued					
Drainage		SubTotal	\$20,000.00			
602	concrete masonry		1	cy	\$2,000.00	\$2,000.00
611	8" conduit		25	ft	\$80.00	\$2,000.00
611	12", 15", 18" conduit		100	ft	\$110.00	\$11,000.00
611	catch basin		2	each	\$2,500.00	\$5,000.00
Traffic Cor	ntrol	SubTotal	\$5,000.00			
644	center line		1.0	mile	\$5,000.00	\$5,000.00
Incidentals	<b>3</b>	SubTotal	\$94,000.00			
614	maintaining traffic		lump	sum	\$14,000.00	\$14,000.00
623	construction layout stakes & surveying		lump	sum	\$15,000.00	\$15,000.00
624	mobilization		lump	sum	\$65,000.00	\$65,000.00
				construction subtotal		\$1,425,000
				20% contin	gencies	\$285,000
				24% inflation	on (2028)	\$410,000
				constructi	on total	\$2,120,000



Date:

Calculated by:

9/20/2023

HAC

Wabash Cannonball Trail - Montpelier & Williams County
Friends of Montpelier Parks, Village of Montpelier, Williams County

Project Number: 24000041

Item No.	ltem		Total Quantity	Units	Unit Price	Total Price
Village o	f Montpelier					
4	CR15 Trailhead & Connector Trail Improvements		\$61,000			
	Define parking, keep clear access for emergency, and ac	dd bollards to ac	cess point			
Parking &	Connector Trail - Asphalt Surface	SubTotal	\$11,790.00			
407	tack coat - parking		15	gal	\$3.00	\$45.00
407	tack coat - trail		40	sy	\$3.00	\$120.00
441	asphalt concrete surface course (1-1/2") - parking		7	cy	\$265.00	\$1,855.00
441	asphalt concrete surface course (1-1/2") - trail		18	cy	\$265.00	\$4,770.00
607	wood fence/railing		50	ft	\$100.00	\$5,000.00
Traffic Co.		SubTotal	\$9,410.00			
630	sign allowance		lump	sum	\$6,000.00	\$6,000.00
644	center line		0.07	mile	\$5,000.00	\$350.00
644	stop line		10	ft	\$9.00	\$90.00
644	parking stall line		40	ft	\$3.00	\$120.00
special	concrete parking block		1	each	\$250.00	\$250.00
special	bollard		2	each	\$275.00	\$550.00
special	bollard, hinged		1	each	\$2,050.00	\$2,050.00
Incidental	S	SubTotal	\$15,600.00			
614	maintaining traffic		lump	sum	\$5,600.00	\$5,600.00
623	construction layout stakes & surveying		lump	sum	\$4,500.00	\$4,500.00
624	mobilization		lump	sum	\$5,500.00	\$5,500.00
General		SubTotal	\$4,200.00			
	bench		2	each	\$600.00	\$1,200.00
	bike repair station and concrete base		1	each	\$3,000.00	\$3,000.00
				construction	on subtotal	\$41,000
				20% contin	gencies	\$8,000
				24% inflation	on (2028)	\$12,000
				constructi	on total	\$61,000



Date:

Calculated by:

9/20/2023

HAC

Wabash Cannonball Trail - Montpelier & Williams County
Friends of Montpelier Parks, Village of Montpelier, Williams County

Project Number: 24000041

Item No.		Item	Total Quantity	Units	Unit Price	Total Price
	f Montpelier	Rem	Quartity	Omo	1 1100	7 7700
5	CR15 Bridge Improvements		\$45,000			
Decking &	Structure	SubTotal	\$9,680.00			
_	trex/composite decking		760	sf	\$7.50	\$5,700.00
	2x10, 2x12 treated joists		645	ft	\$4.00	\$2,580.00
	concrete repair		8	sf	\$175.00	\$1,400.00
Steel Gird	er Spot Paint	SubTotal	\$590.00			
	surface prep		2	sf	\$80.00	\$160.00
	prime coat		2	sf	\$65.00	\$130.00
	intermediate coat		2	sf	\$45.00	\$90.00
	finish coat		2	sf	\$105.00	\$210.00
Bridge Ap	proach Fence/Railing	SubTotal	\$10,000.00			
607	wood fence		100	ft	\$100.00	\$10,000.00
Incidentals	s	SubTotal	\$9,730.00			
614	maintaining traffic		lump	sum	\$4,130.00	\$4,130.00
624	mobilization		lump	sum	\$5,600.00	\$5,600.00
				construction	on subtotal	\$30,000
				20% contin	gencies	\$6,000
				24% inflation	on (2028)	\$9,000
				construction	on total	\$45,000



Date:

Calculated by:

9/20/2023

HAC

Wabash Cannonball Trail - Montpelier & Williams County
Friends of Montpelier Parks, Village of Montpelier, Williams County

Project Number: 24000041

Item No.	ltem		Total Quantity	Units	Unit Price	Total Price
Village o	f Montpelier		- contracting		1 1100	
6	CR15 Bridge to CR16 (0.96 mile)		\$1,698,000			
Trail Impre	ovements & Paving	SubTotal	\$883,325.00			
201	clearing and grubbing		lump	sum	\$73,000.00	\$73,000.00
202	removals misc.		lump	sum	\$41,000.00	\$41,000.00
203	excavation		3,630	cy	\$25.00	\$90,750.00
203	embankment		2,725	cy	\$25.00	\$68,125.00
204	subgrade compaction		7,355	sy	\$2.00	\$14,710.00
204	excavation of subgrade		360	cy	\$22.00	\$7,920.00
204	granular embankment		360	cy	\$40.00	\$14,400.00
204	proof rolling		16	hr	\$175.00	\$2,800.00
304	aggregate base (8")		1,385	cy	\$60.00	\$83,100.00
407	non-tracking tack coat		340	gal	\$3.00	\$1,020.00
441	asphalt concrete surface course (1-1/4")		200	cy	\$265.00	\$53,000.00
441	asphalt concrete intermediate course (1-3/4")		280	cy	\$250.00	\$70,000.00
607	wood fence/railing		3,570	ft	\$100.00	\$357,000.00
608	curb ramp		100	sf	\$65.00	\$6,500.00
	il - Single Tread	SubTotal	\$92,355.00			
201	clearing and grubbing		lump	sum	\$14,600.00	\$14,600.00
203	excavation		825	cy	\$25.00	\$20,625.00
203	embankment		910	cy	\$25.00	\$22,750.00
204	subgrade compaction		2,830	sy	\$2.00	\$5,660.00
204	excavation of subgrade		85	cy	\$22.00	\$1,870.00
204	granular embankment		85	cy	\$40.00	\$3,400.00
204	proof rolling		8	hr	\$175.00	\$1,400.00
411	stabilized crushed aggregate (4")		315	cy	\$70.00	\$22,050.00
Erosion C		SubTotal	\$77,775.00			
653	topsoil furnished and placed		630	cy	\$55.00	\$34,650.00
659	seeding and mulching		5,685	sy	\$2.00	\$11,370.00
659	repair seeding and mulching		285	sy	\$1.00	\$285.00
659	commercial fertilizer		0.8	ton	\$900.00	\$720.00
659	water		40	Mgal	\$1.00	\$40.00
670	slope erosion protection		570	sy	\$3.00	\$1,710.00
832	storm water pollution prevention plan		lump	sum	\$8,000.00	\$8,000.00
832	erosion control	0.17	lump	sum	\$21,000.00	\$21,000.00
Traffic Co.		SubTotal	\$5,045.00	£4	00.00	0.45.00
644	stop line		5	ft	\$9.00	\$45.00
644	center line		1.0	mile	\$5,000.00	\$5,000.00



Date:

Calculated by:

9/20/2023

HAC

Wabash Cannonball Trail - Montpelier & Williams County Friends of Montpelier Parks, Village of Montpelier, Williams County

Project Number: 24000041

Item No.	ltem		Total Quantity	Units	Unit Price	Total Price
6	Continued					
Incidental	s	SubTotal	\$77,700.00			
614	maintaining traffic		lump	sum	\$17,400.00	\$17,400.00
623	construction layout stakes & surveying		lump	sum	\$15,300.00	\$15,300.00
624	mobilization		lump	sum	\$45,000.00	\$45,000.00
CR16 Cros	ssing	SubTotal	\$4,800.00			
630	ground mounted support, no. 3 post		85	ft	\$12.00	\$1,020.00
630	sign post reflector		4	each	\$35.00	\$140.00
630	sign, flat sheet		45	sf	\$16.00	\$720.00
644	crosswalk line, 24"		40	ft	\$8.00	\$320.00
special	bollard		2	each	\$275.00	\$550.00
special	bollard, hinged		1	each	\$2,050.00	\$2,050.00
				construction subtotal		\$1,141,000
				20% contir	ngencies	\$228,000
				24% inflati	on (2028)	\$329,000
				constructi	ion total	\$1,698,000



Date:

Calculated by:

9/20/2023

HAC

Wabash Cannonball Trail - Montpelier & Williams County
Friends of Montpelier Parks, Village of Montpelier, Williams County

Project Number: 24000041

Item No.	ltem		Total Quantity	Units	Unit Price	Total Price
Village o	of Montpelier					
7	CR16 Trailhead (New)		\$98,000			
Parking -	Stone	SubTotal	\$36,500.00			
203	excavation		50	cy	\$25.00	\$1,250.00
203	embankment		20	cy	\$25.00	\$500.00
204	subgrade compaction		170	sy	\$2.00	\$340.00
304	aggregate base (8")		51	cy	\$60.00	\$3,060.00
602	concrete masonry		4	cy	\$2,000.00	\$8,000.00
611	36" conduit, type B		80	ft	\$250.00	\$20,000.00
620	flexible delineator, post surface mounted		6	each	\$100.00	\$600.00
630	sign allowance		lump	sum	\$2,000.00	\$2,000.00
special	concrete parking block		3	each	\$250.00	\$750.00
Incidental	s	SubTotal	\$14,500.00			
614	maintaining traffic		lump	sum	\$5,500.00	\$5,500.00
623	construction layout stakes & surveying		lump	sum	\$4,000.00	\$4,000.00
624	mobilization		lump	sum	\$5,000.00	\$5,000.00
General		SubTotal	\$15,000.00			
	trailhead kiosk		1	each	\$8,000.00	\$8,000.00
	picnic table		2	each	\$1,400.00	\$2,800.00
	bench		2	each	\$600.00	\$1,200.00
	bike repair station and concrete base		1	each	\$3,000.00	\$3,000.00
				constructi	on subtotal	\$66,000
				20% contin	gencies	\$13,000
				24% inflation	on (2028)	\$19,000
				constructi	on total	\$98,000



Date:

Calculated by:

9/20/2023

HAC

Wabash Cannonball Trail - Montpelier & Williams County
Friends of Montpelier Parks, Village of Montpelier, Williams County

Project Number: 24000041

Item No.	ltem		Total Quantity	Units	Unit Price	Total Price
	f Montpelier		quartity	- Onne	1 1100	7 7700
8	CR16 to CR17 (1.03 mile)		\$1,389,000			
	ovements & Paving	SubTotal	\$568,520.00			
201	clearing and grubbing		lump	sum	\$78,000.00	\$78,000.00
202	removals misc.		lump	sum	\$44,000.00	\$44,000.00
203	excavation		3,885	cy	\$25.00	\$97,125.00
203	embankment		2,915	cy	\$25.00	\$72,875.00
204	subgrade compaction		7,880	sy	\$2.00	\$15,760.00
204	excavation of subgrade		390	cy	\$22.00	\$8,580.00
204	granular embankment		390	cy	\$40.00	\$15,600.00
204	proof rolling		17	hr	\$175.00	\$2,975.00
304	aggregate base (8")		1,481	cy	\$60.00	\$88,860.00
407	non-tracking tack coat		365	gal	\$3.00	\$1,095.00
441	asphalt concrete surface course (1-1/4")		210	cy	\$265.00	\$55,650.00
441	asphalt concrete intermediate course (1-3/4")		300	cy	\$250.00	\$75,000.00
608	curb ramp		200	sf	\$65.00	\$13,000.00
Horse Trai	il - Single Tread	SubTotal	\$99,340.00			
201	clearing and grubbing		lump	sum	\$15,600.00	\$15,600.00
203	excavation		894	cy	\$25.00	\$22,350.00
203	embankment		975	cy	\$25.00	\$24,375.00
204	subgrade compaction		3,030	sy	\$2.00	\$6,060.00
204	excavation of subgrade		90	cy	\$22.00	\$1,980.00
204	granular embankment		90	cy	\$40.00	\$3,600.00
204	proof rolling		9	hr	\$175.00	\$1,575.00
411	stabilized crushed aggregate (4")		340	cy	\$70.00	\$23,800.00
<b>Erosion Co</b>	ontrol	SubTotal	\$82,170.00			
653	topsoil furnished and placed		675	cy	\$55.00	\$37,125.00
659	seeding and mulching		6,055	sy	\$2.00	\$12,110.00
659	repair seeding and mulching		305	sy	\$1.00	\$305.00
659	commercial fertilizer		0.9	ton	\$900.00	\$765.00
659	water		35	Mgal	\$1.00	\$35.00
670	slope erosion protection		610	sy	\$3.00	\$1,830.00
832	storm water pollution prevention plan		lump	sum	\$8,300.00	\$8,300.00
832	erosion control		lump	sum	\$21,700.00	\$21,700.00
Drainage		SubTotal	\$83,000.00			
602	concrete masonry		1	cy	\$2,000.00	\$2,000.00
611	8" conduit		200	ft	\$80.00	\$16,000.00
611	12", 15", 18" conduit		500	ft	\$110.00	\$55,000.00
611	catch basin		2	each	\$2,500.00	\$5,000.00
611	manhole		1	each	\$5,000.00	\$5,000.00
Traffic Cor	ntrol	SubTotal	\$5,090.00		•	
644	stop line		10	ft	\$9.00	\$90.00
644	center line		1.0	mile	\$5,000.00	\$5,000.00



Date:

Calculated by:

9/20/2023

HAC

Wabash Cannonball Trail - Montpelier & Williams County
Friends of Montpelier Parks, Village of Montpelier, Williams County

Project Number: 24000041

Item No.	ltem		Total Quantity	Units	Unit Price	Total Price
8	Continued					
Incidental	s	SubTotal	\$90,000.00			
614	maintaining traffic		lump	sum	\$22,000.00	\$22,000.00
623	construction layout stakes & surveying		lump	sum	\$18,000.00	\$18,000.00
624	mobilization		lump	sum	\$50,000.00	\$50,000.00
CR17 Cros	ssing	SubTotal	\$4,880.00			
630	ground mounted support, no. 3 post		85	ft	\$12.00	\$1,020.00
630	sign post reflector		4	each	\$35.00	\$140.00
630	sign, flat sheet		45	sf	\$16.00	\$720.00
644	crosswalk line, 24"		50	ft	\$8.00	\$400.00
special	bollard		2	each	\$275.00	\$550.00
special	bollard, hinged		1	each	\$2,050.00	\$2,050.00
				construction subtotal		\$933,000
				20% contir	ngencies	\$187,000
				24% inflati	on (2028)	\$269,000
				constructi	ion total	\$1,389,000



Date:

Calculated by:

9/20/2023

HAC

Wabash Cannonball Trail - Montpelier & Williams County
Friends of Montpelier Parks, Village of Montpelier, Williams County

Project Number: 24000041

Item No.	ltem		Total Quantity	Units	Unit Price	Total Price
Williams	County					
9	CR17 Trailhead Improvements		\$92,000			
	Add paved handicap parking and a paved connector path					
	Add restroom with vault toilet until water & sewer is availa					
	nector Trail and Parking	SubTotal	\$6,460.00			
407	non-tracking tack coat		20	gal	\$3.00	\$60.00
441	asphalt concrete surface course (1-1/4")		10	cy	\$265.00	\$2,650.00
441	asphalt concrete intermediate course (1-3/4")		15	cy	\$250.00	\$3,750.00
Traffic Co.	ntrol	SubTotal	\$16,660.00			
630	sign allowance		lump	sum	\$6,000.00	\$6,000.00
644	center line		0.03	mile	\$5,000.00	\$150.00
644	stop line		10	ft	\$9.00	\$90.00
644	parking stall line		40	ft	\$3.00	\$120.00
644	handicap symbol marking		1	each	\$200.00	\$200.00
special	concrete parking block		1	each	\$250.00	\$250.00
special	bollard		6	each	\$275.00	\$1,650.00
special	bollard, hinged		4	each	\$2,050.00	\$8,200.00
Restroom	(vault)	SubTotal	\$12,000.00			
	site prep		lump	sum	\$3,000.00	\$3,000.00
	prefabricated batrhoom unit with vault toilet		lump	sum	\$12,000.00	\$12,000.00
Incidental	s	SubTotal	\$12,880.00			
614	maintaining traffic		lump	sum	\$3,580.00	\$3,580.00
623	construction layout stakes & surveying		lump	sum	\$4,000.00	\$4,000.00
624	mobilization		lump	sum	\$5,300.00	\$5,300.00
General		SubTotal	\$11,000.00			
	picnic table		4	each	\$1,400.00	\$5,600.00
	bench		4	each	\$600.00	\$2,400.00
	bike repair station and concrete base		1	each	\$3,000.00	\$3,000.00
				construct	ion subtotal	\$62,000
				20% contir	ngencies	\$12,000
				24% inflati	on (2028)	\$18,000
				constructi	ion total	\$92,000



Date:

Calculated by:

9/20/2023

HAC

Wabash Cannonball Trail - Montpelier & Williams County Friends of Montpelier Parks, Village of Montpelier, Williams County

Project Number: 24000041

Item			Total		Unit	Total
No.	<u>Item</u>		Quantity	Units	Price	Price
	S County					
10	CR17 to Beaver Creek Bridge (0.39 mile)		\$843,000			
Troil Impr	ovements & Paving	SubTotal	\$429,045.00			
201	clearing and grubbing	SubTotal		oum	\$40,000.00	\$40,000.00
201	removals misc.		lump lump	sum sum	\$17,000.00	\$17,000.00
202	excavation		1,480		\$17,000.00	\$37,000.00
203	embankment		1,460	cy	\$25.00	\$27,750.00
203	subgrade compaction		3,000	cy	\$2.00	\$6,000.00
204	excavation of subgrade		150	sy	\$22.00	\$3,300.00
204	granular embankment		150 150	cy	\$40.00	\$6,000.00
20 <del>4</del> 204	proof rolling		750	cy hr	\$40.00 \$175.00	\$1,225.00
304	aggregate base (8")		565		\$60.00	\$33,900.00
407	non-tracking tack coat		140	cy gal	\$3.00	\$33,900.00
441	asphalt concrete surface course (1-1/4")		80	cy Cy	\$265.00	\$21,200.00
441	asphalt concrete intermediate course (1-3/4")		115	-	\$250.00	\$28,750.00
607	wood fence/railing		2,000	cy ft	\$100.00	\$200,000.00
608	curb ramp		100	n sf	\$65.00	\$6,500.00
	il - Single Tread	SubTotal	\$38,055.00	31	\$00.00	\$0,500.00
201	clearing and grubbing	SubTotal	lump	sum	\$6,000.00	\$6,000.00
203	excavation		340		\$25.00	\$8,500.00
203	embankment		371	cy cy	\$25.00	\$9,275.00
203	subgrade compaction		1.155	sy	\$2.00	\$2,310.00
204	excavation of subgrade		35	Cy	\$22.00	\$770.00
204	granular embankment		35	cy	\$40.00	\$1,400.00
204	proof rolling		4	hr	\$175.00	\$7,400.00
411	stabilized crushed aggregate (4")		130	CV	\$70.00	\$9,100.00
Erosion C		SubTotal	\$31,525.00	Су	\$70.00	ψ9, 100.00
653	topsoil furnished and placed	SubTotal	260	cy	\$55.00	\$14,300.00
659	seeding and mulching		2,305	sy	\$2.00	\$4,610.00
659	repair seeding and mulching		115	sy sy	\$1.00	\$115.00
659	commercial fertilizer		0.3	ton	\$900.00	\$270.00
659	water		10	Mgal	\$1.00	\$10.00
670	slope erosion protection		240	sy	\$3.00	\$720.00
832	storm water pollution prevention plan		lump	sum	\$3,200.00	\$3,200.00
832	erosion control		lump	sum	\$8,300.00	\$8,300.00
Drainage	Crosion control	SubTotal	\$24,600.00	Gam	φο,οσο.σσ	φο,σσσ.σσ
602	concrete masonry	oub i otai	0.3	CY	\$2,000.00	\$600.00
611	8" conduit		200	ft	\$80.00	\$16,000.00
611	12", 15", 18" conduit		50	ft	\$110.00	\$5,500.00
611	catch basin		1	each	\$2,500.00	\$2,500.00
			•		, -, · · · ·	,



Date:

Calculated by:

9/20/2023

HAC

Wabash Cannonball Trail - Montpelier & Williams County
Friends of Montpelier Parks, Village of Montpelier, Williams County

Project Number: 24000041

Item No.	Item		Total Quantity	Units	Unit Price	Total Price
10	Continued					
Traffic Co	ontrol	SubTotal	\$2,045.00			
644	stop line		5	ft	\$9.00	\$45.00
644	center line		0.4	mile	\$5,000.00	\$2,000.00
Incidenta	nls	SubTotal	\$41,730.00			
614	maintaining traffic		lump	sum	\$7,730.00	\$7,730.00
623	construction layout stakes & surveying		lump	sum	\$8,000.00	\$8,000.00
624	mobilization		lump	sum	\$26,000.00	\$26,000.00
				construct	ion subtotal	\$567,000
				20% contir	ngencies	\$113,000
				24% inflati	on (2028)	\$163,000
				construct	ion total	\$843,000



Date:

Calculated by:

9/20/2023

HAC

Wabash Cannonball Trail - Montpelier & Williams County Friends of Montpelier Parks, Village of Montpelier, Williams County

Project Number: 24000041

Item No.	ltem		Total Quantity	Units	Unit Price	Total Price
	s County		Quartity	Omts	11100	11100
11	Beaver Creek Bridge Improvements		\$72,000			
Decking	& Structure	SubTotal	\$29,250.00			
	trex/composite decking		550	sf	\$7.50	\$4,125.00
	timber railing		154	ft	\$100.00	\$15,400.00
	W8, W10 galvanized beams		425	ft	\$20.00	\$8,500.00
	concrete repair		7	sf	\$175.00	\$1,225.00
Bridge A	pproach Fence/Railing	SubTotal	\$10,000.00			
	wood fence		100	ft	\$100.00	\$10,000.00
Incidenta	ls	SubTotal	\$8,750.00			
614	maintaining traffic		lump	sum	\$3,250.00	\$3,250.00
624	mobilization		lump	sum	\$5,500.00	\$5,500.00
				constructi	on subtotal	\$48,000
				20% contin	gencies	\$10,000
				24% inflation	on (2028)	\$14,000
				constructi	on total	\$72,000



Date:

Calculated by:

9/20/2023

HAC

Wabash Cannonball Trail - Montpelier & Williams County
Friends of Montpelier Parks, Village of Montpelier, Williams County

Project Number: 24000041

Item No.	Item		Total Quantity	Units	Unit Price	Total Price
	S County		Quartity	Omto	11100	11100
12	Beaver Creek Bridge to CR17-75 (0.33 mile)		\$671,000			
			<b>,</b> , , , , , , , , , , , , , , , , , ,			
Trail Impr	ovements & Paving	SubTotal	\$328,545.00			
201	clearing and grubbing		lump	sum	\$35,000.00	\$35,000.00
202	removals misc.		lump	sum	\$15,000.00	\$15,000.00
203	excavation		1260	cy	\$25.00	\$31,500.00
203	embankment		945	cy	\$25.00	\$23,625.00
204	subgrade compaction		2,550	sy	\$2.00	\$5,100.00
204	excavation of subgrade		130	cy	\$22.00	\$2,860.00
204	granular embankment		130	cy	\$40.00	\$5,200.00
204	proof rolling		6	hr	\$175.00	\$1,050.00
304	aggregate base (8")		480	cy	\$60.00	\$28,800.00
407	non-tracking tack coat		120	gal	\$3.00	\$360.00
441	asphalt concrete surface course (1-1/4")		70	cy	\$265.00	\$18,550.00
441	asphalt concrete intermediate course (1-3/4")		100	cy	\$250.00	\$25,000.00
607	wood fence/railing		1300	ft	\$100.00	\$130,000.00
608	curb ramp		100	sf	\$65.00	\$6,500.00
	il - Single Tread	SubTotal	\$32,670.00			
201	clearing and grubbing		lump	sum	\$5,500.00	\$5,500.00
203	excavation		290	cy	\$25.00	\$7,250.00
203	embankment		315	cy	\$25.00	\$7,875.00
204	subgrade compaction		980	sy	\$2.00	\$1,960.00
204	excavation of subgrade		30	cy	\$22.00	\$660.00
204	granular embankment		30	cy	\$40.00	\$1,200.00
204	proof rolling		3	hr	\$175.00	\$525.00
411	stabilized crushed aggregate (4")		110	cy	\$70.00	\$7,700.00
Erosion C		SubTotal	\$26,840.00			
653	topsoil furnished and placed		220	cy	\$55.00	\$12,100.00
659	seeding and mulching		1,980	sy	\$2.00	\$3,960.00
659	repair seeding and mulching		100	sy	\$1.00	\$100.00
659	commercial fertilizer		0.3	ton	\$900.00	\$270.00
659	water		10	Mgal	\$1.00	\$10.00
670	slope erosion protection		200	sy	\$3.00	\$600.00
832	storm water pollution prevention plan		lump	sum	\$2,700.00	\$2,700.00
832	erosion control		lump	sum	\$7,100.00	\$7,100.00
Drainage		SubTotal	\$24,600.00			2222
602	concrete masonry		0.3	cy	\$2,000.00	\$600.00
611	8" conduit		200	ft	\$80.00	\$16,000.00
611	12", 15", 18" conduit		50	ft	\$110.00	\$5,500.00
611	catch basin	0.17.	1	each	\$2,500.00	\$2,500.00
Traffic Co		SubTotal	\$1,545.00	EL.	<b>CO.CO</b>	0.45.00
644	stop line		5	ft .,	\$9.00	\$45.00
644	center line		0.3	mile	\$5,000.00	\$1,500.00



Date:

Calculated by:

9/20/2023

HAC

Wabash Cannonball Trail - Montpelier & Williams County Friends of Montpelier Parks, Village of Montpelier, Williams County

Project Number: 24000041

Item No.	Item		Total Quantity	Units	Unit Price	Total Price
12	Continued					
Incidental	s	SubTotal	\$32,000.00			
614	maintaining traffic		lump	sum	\$6,000.00	\$6,000.00
623	construction layout stakes & surveying		lump	sum	\$8,000.00	\$8,000.00
624	mobilization		lump	sum	\$18,000.00	\$18,000.00
CR17-75 C	Crossing	SubTotal	\$4,800.00			
630	ground mounted support, no. 3 post		85	ft	\$12.00	\$1,020.00
630	sign post reflector		4	each	\$35.00	\$140.00
630	sign, flat sheet		45	sf	\$16.00	\$720.00
644	crosswalk line, 24"		40	ft	\$8.00	\$320.00
special	bollard		2	each	\$275.00	\$550.00
special	bollard, hinged		1	each	\$2,050.00	\$2,050.00
				construction subtotal 20% contingencies		\$451,000
						\$90,000
				24% inflati	on (2028)	\$130,000
				constructi	ion total	\$671,000



Date:

Calculated by:

9/20/2023

HAC

Wabash Cannonball Trail - Montpelier & Williams County
Friends of Montpelier Parks, Village of Montpelier, Williams County

Project Number: 24000041

Item No.	ltem		Total Quantity	Units	Unit Price	Total Price
Williams	County					
13	CR17-75 Trailhead (New)		\$62,000			
			4.1.222.22			
Parking - S		SubTotal	\$11,650.00			
203	excavation		55	cy	\$25.00	\$1,375.00
203	embankment		115	cy	\$25.00	\$2,875.00
204	subgrade compaction		250	sy	\$2.00	\$500.00
304	aggregate base (8")		55	cy	\$60.00	\$3,300.00
620	flexible delineator, post surface mounted		6	each	\$100.00	\$600.00
630	sign allowance		lump	sum	\$2,000.00	\$2,000.00
special	concrete parking block		4	each	\$250.00	\$1,000.00
Incidentals	5	SubTotal	\$15,350.00			
614	maintaining traffic		lump	sum	\$5,550.00	\$5,550.00
623	construction layout stakes & surveying		lump	sum	\$4,500.00	\$4,500.00
624	mobilization		lump	sum	\$5,300.00	\$5,300.00
General		SubTotal	\$15,000.00			
	trailhead kiosk		1	each	\$8,000.00	\$8,000.00
	picnic table		2	each	\$1,400.00	\$2,800.00
	bench		2	each	\$600.00	\$1,200.00
	bike repair station and concrete base		1	each	\$3,000.00	\$3,000.00
				construction	on subtotal	\$42,000
				20% contin	gencies	\$8,000
				24% inflation	•	\$12,000
				construction	on total	\$62,000



Date:

Calculated by:

9/20/2023

HAC

Wabash Cannonball Trail - Montpelier & Williams County
Friends of Montpelier Parks, Village of Montpelier, Williams County

Project Number: 24000041

Item No.	ltem		Total Quantity	Units	Unit Price	Total Price
	County - within West Unity for eastern 0.7 mile		Quantity	Ullits	FIICE	FIICE
14	CR17-75 to US127 (2.22 mile)		\$3,653,000			
14	CK17-73 to US127 (2.22 IIIIIe)		<i>\$3,053,000</i>			
Trail Impro	ovements & Paving	SubTotal	\$1,432,620.00			
201	clearing and grubbing	oub rotur	lump	sum	\$195,000.00	\$195,000.00
202	removals misc.		lump	sum	\$98,000.00	\$98,000.00
203	excavation		8,370	Cy	\$25.00	\$209,250.00
203	embankment		6,280	Cy	\$25.00	\$157,000.00
204	subgrade compaction		16,955	sy	\$2.00	\$33,910.00
204	excavation of subgrade		840	cy	\$22.00	\$18,480.00
204	granular embankment		840	cy	\$40.00	\$33,600.00
204	proof rolling		36	hr	\$175.00	\$6,300.00
304	aggregate base (8")		3,190	CY	\$60.00	\$191,400.00
407	non-tracking tack coat		785	gal	\$3.00	\$2,355.00
441	asphalt concrete surface course (1-1/4")		455	cy	\$265.00	\$120,575.00
441	asphalt concrete intermediate course (1-3/4")		635	сy	\$250.00	\$158,750.00
607	wood fence - decorative/privacy		1300	fť	\$150.00	\$195,000.00
608	curb ramp		200	sf	\$65.00	\$13,000.00
Horse Trai	il - Single Tread	SubTotal	\$212,840.00			
201	clearing and grubbing		lump	sum	\$33,500.00	\$33,500.00
203	excavation		1,900	cy	\$25.00	\$47,500.00
203	embankment		2,100	cy	\$25.00	\$52,500.00
204	subgrade compaction		6,520	sy	\$2.00	\$13,040.00
204	excavation of subgrade		200	cy	\$22.00	\$4,400.00
204	granular embankment		200	cy	\$40.00	\$8,000.00
204	proof rolling		18	hr	\$175.00	\$3,150.00
411	stabilized crushed aggregate (4")		725	cy	\$70.00	\$50,750.00
Erosion C	ontrol	SubTotal	\$173,420.00			
653	topsoil furnished and placed		1450	cy	\$55.00	\$79,750.00
659	seeding and mulching		13,040	sy	\$2.00	\$26,080.00
659	repair seeding and mulching		655	sy	\$1.00	\$655.00
659	commercial fertilizer		1.75	ton	\$900.00	\$1,575.00
659	water		70	Mgal	\$1.00	\$70.00
670	slope erosion protection		130	sy	\$3.00	\$390.00
832	storm water pollution prevention plan		lump	sum	\$17,800.00	\$17,800.00
832	erosion control		lump	sum	\$47,100.00	\$47,100.00
Drainage		SubTotal	\$373,000.00			
602	concrete masonry		2	cy	\$2,000.00	\$4,000.00
611	8" conduit		800	ft	\$80.00	\$64,000.00
611	12", 15", 18" conduit		2500	ft	\$110.00	\$275,000.00
611	catch basin		6	each	\$2,500.00	\$15,000.00
611	manhole		3	each	\$5,000.00	\$15,000.00
Traffic Co.		SubTotal	\$17,090.00			
630	field drive crossing signage		3	each	\$2,000.00	\$6,000.00
644	stop line		10	ft	\$9.00	\$90.00
644	center line		2.2	mile	\$5,000.00	\$11,000.00



Date:

Calculated by:

9/20/2023

HAC

Wabash Cannonball Trail - Montpelier & Williams County Friends of Montpelier Parks, Village of Montpelier, Williams County

Project Number: 24000041

Item No.	ltem		Total Quantity	Units	Unit Price	Total Price
14	Continued					
Incidental	ls .	SubTotal	\$225,000.00			
614	maintaining traffic		lump	sum	\$35,000.00	\$35,000.00
623	construction layout stakes & surveying		lump	sum	\$65,000.00	\$65,000.00
624	mobilization		lump	sum	\$125,000.00	\$125,000.00
US127 Cro	ossing	SubTotal	\$21,030.00			
630	ground mounted support, no. 3 post		60	ft	\$12.00	\$720.00
630	sign post reflector		4	each	\$35.00	\$140.00
630	sign, flat sheet		35	sf	\$16.00	\$560.00
630	rectangular rapid flashing beacon (RRFB)		2	each	\$8,000.00	\$16,000.00
644	crosswalk line, 24"		70	ft	\$8.00	\$560.00
644	yield line		30	ft	\$15.00	\$450.00
special	bollard		2	each	\$275.00	\$550.00
special	bollard, hinged		1	each	\$2,050.00	\$2,050.00
				construct 20% conti 24% inflati construct	ion (2028)	<b>\$2,455,000</b> \$491,000 \$707,000 <b>\$3,653,000</b>



Date:

Calculated by:

9/20/2023

HAC

Wabash Cannonball Trail - Montpelier & Williams County
Friends of Montpelier Parks, Village of Montpelier, Williams County

Project Number: 24000041

Item No.	ltem	Total Quantity	Units	Unit Price	Total Price
Williams	County - within West Unity				
15	Connector Trail from Hilltop School (0.6 mile)	\$144,000			
	Add connector trail from school parking lot with bollards at access poin	ts			
Trail Impro	vements & Paving SubTotal	\$41,910.00			
201	clearing and grubbing	lump	sum	\$10,000.00	\$10,000.00
202	removals misc.	lump	sum	\$5,000.00	\$5,000.00
203	excavation	150	cy	\$25.00	\$3,750.00
203	embankment	100	cy	\$25.00	\$2,500.00
204	subgrade compaction	370	sy	\$2.00	\$740.00
204	excavation of subgrade	100	cy	\$22.00	\$2,200.00
204	granular embankment	100	cy	\$40.00	\$4,000.00
204	proof rolling	2	hr	\$175.00	\$350.00
304	aggregate base (8")	85	cy	\$60.00	\$5,100.00
407	non-tracking tack coat	30	gal	\$3.00	\$90.00
441	asphalt concrete surface course (1-1/4")	12	cy	\$265.00	\$3,180.00
441	asphalt concrete intermediate course (1-3/4")	20	cy	\$250.00	\$5,000.00
Traffic Cor	ntrol SubTotal	\$11,290.00			
630	sign allowance	lump	sum	\$3,000.00	\$3,000.00
644	stop line	10	ft	\$9.00	\$90.00
644	center line	0.6	mile	\$5,000.00	\$3,000.00
special	bollard	4	each	\$275.00	\$1,100.00
special	bollard, hinged	2	each	\$2,050.00	\$4,100.00
Incidentals	SubTotal	\$25,800.00			
614	maintaining traffic	lump	sum	\$5,000.00	\$5,000.00
623	construction layout stakes & surveying	lump	sum	\$8,000.00	\$8,000.00
624	mobilization	lump	sum	\$12,800.00	\$12,800.00
General	SubTotal	\$18,000.00			
	trailhead kiosk	1	each	\$8,000.00	\$8,000.00
	story walk	20	each	\$500.00	\$10,000.00
			construction subtotal		\$97,000
			20% contin	ngencies	\$19,000
			24% inflation	on (2028)	\$28,000
			constructi	on total	\$144,000



Date:

Calculated by:

9/20/2023

HAC

Wabash Cannonball Trail - Montpelier & Williams County
Friends of Montpelier Parks, Village of Montpelier, Williams County

Project Number: 24000041

Item No.	ltem		Total Quantity	Units	Unit Price	Total Price
_	County - within West Unity		Luaning	0,,,,,	7 7.00	7 7.00
16	US127 to SR191 (S Main St) (0.29 mile)		\$544,000			
Trail Impr	ovements & Paving	SubTotal	\$176,585.00			
201	clearing and grubbing		lump	sum	\$30,000.00	\$30,000.00
202	removals misc.		lump	sum	\$10,000.00	\$10,000.00
203	excavation		1100	cy	\$25.00	\$27,500.00
203	embankment		850	cy	\$25.00	\$21,250.00
204	subgrade compaction		2230	sy	\$2.00	\$4,460.00
204	excavation of subgrade		110	cy	\$22.00	\$2,420.00
204	granular embankment		110	cy	\$40.00	\$4,400.00
204	proof rolling		5	hr	\$175.00	\$875.00
304	aggregate base (8")		420	cy	\$60.00	\$25,200.00
407	non-tracking tack coat		110	gal	\$3.00	\$330.00
441	asphalt concrete surface course (1-1/4")		60	cy	\$265.00	\$15,900.00
441	asphalt concrete intermediate course (1-3/4")		85	cy	\$250.00	\$21,250.00
608	curb ramp		200	sf	\$65.00	\$13,000.00
Horse Tra	il - Single Tread	SubTotal	\$27,960.00			
201	clearing and grubbing		lump	sum	\$4,400.00	\$4,400.00
203	excavation		250	cy	\$25.00	\$6,250.00
203	embankment		275	cy	\$25.00	\$6,875.00
204	subgrade compaction		855	sy	\$2.00	\$1,710.00
204	excavation of subgrade		25	cy	\$22.00	\$550.00
204	granular embankment		25	cy	\$40.00	\$1,000.00
204	proof rolling		3	hr	\$175.00	\$525.00
411	stabilized crushed aggregate (4")		95	cy	\$70.00	\$6,650.00
Erosion C	Control	SubTotal	\$26,875.00			
653	topsoil furnished and placed		200	cy	\$55.00	\$11,000.00
659	seeding and mulching		1750	sy	\$2.00	\$3,500.00
659	repair seeding and mulching		100	sy	\$1.00	\$100.00
659	commercial fertilizer		0.25	ton	\$900.00	\$225.00
659	water		10	Mgal	\$1.00	\$10.00
670	slope erosion protection		180	sy	\$3.00	\$540.00
832	storm water pollution prevention plan		lump	sum	\$3,000.00	\$3,000.00
832	erosion control		lump	sum	\$8,500.00	\$8,500.00
Drainage		SubTotal	\$83,000.00			
611	8" conduit		100	ft	\$80.00	\$8,000.00
611	12", 15", 18" conduit		500	ft	\$110.00	\$55,000.00
611	catch basin		4	each	\$2,500.00	\$10,000.00
611	manhole		2	each	\$5,000.00	\$10,000.00
Traffic Co	ntrol	SubTotal	\$1,590.00			
644	stop line		10	ft	\$9.00	\$90.00
644	center line		0.3	mile	\$5,000.00	\$1,500.00



Date:

Calculated by:

9/20/2023

HAC

Wabash Cannonball Trail - Montpelier & Williams County Friends of Montpelier Parks, Village of Montpelier, Williams County

Project Number: 24000041

Item No.	ltem		Total Quantity	Units	Unit Price	Total Price
16	Continued					
Incidental	ls	SubTotal	\$28,900.00			
614	maintaining traffic		lump	sum	\$8,000.00	\$8,000.00
623	construction layout stakes & surveying		lump	sum	\$5,400.00	\$5,400.00
624	mobilization		lump	sum	\$15,500.00	\$15,500.00
SR191 Cr	ossing	SubTotal	\$21,090.00			
630	ground mounted support, no. 3 post		70	ft	\$12.00	\$840.00
630	sign post reflector		4	each	\$35.00	\$140.00
630	sign, flat sheet		40	sf	\$16.00	\$640.00
630	rectangular rapid flashing beacon (RRFB)		2	each	\$8,000.00	\$16,000.00
644	crosswalk line, 24"		60	ft	\$8.00	\$480.00
644	yield line		26	ft	\$15.00	\$390.00
special	bollard		2	each	\$275.00	\$550.00
special	bollard, hinged		1	each	\$2,050.00	\$2,050.00
				constructi 20% contir 24% inflati constructi	on (2028)	<b>\$366,000</b> \$73,000 \$105,000 <b>\$544,000</b>



Date:

Calculated by:

9/20/2023

HAC

Wabash Cannonball Trail - Montpelier & Williams County
Friends of Montpelier Parks, Village of Montpelier, Williams County

Project Number: 24000041

Williams County - within West Unity   Sest Unity   Sest Unity   West	Item No.	Item		Total Quantity	Units	Unit Price	Total Price
Parking Improvements	Williams	County - within West Unity					
Parking Improvements	17	West Unity - Wabash Park Trailhead Improvements		\$129,000			
200		Add designated parking and a connector trail with bollards a	t access poir	nts			
203	Parking Im	provements	SubTotal	\$36,740.00			
204   subgrade compaction   460   \$y	203	excavation		200	cy	\$25.00	\$5,000.00
204   proof trolling     2   hr	203	embankment		120	cy	\$25.00	\$3,000.00
301   asphalt concrete base (3")   304   aggregate base (6")   80   Cy   \$60.00   \$4,800.00   \$40.		subgrade compaction			sy		\$920.00
304   aggregate base (6")	204	proof rolling		2	hr	\$175.00	\$350.00
407	301	asphalt concrete base (3")		40	cy	\$70.00	\$2,800.00
441         asphalt concrete surface course (1-1/4")         20         cy         \$265.00         \$5,300.00           441         asphalt concrete intermediate course (1-3/4")         30         cy         \$250.00         \$5,700.00           644         handicap symbol marking         380         ft         \$3.00         \$1,140.00           Special special concrete parking block         11         each         \$200.00         \$2,750.00           Special bollard, hinged         1         each         \$2,050.00         \$2,750.00           Connector Trail         SubTotal         \$7,760.00         \$2,050.00           203         excavation         20         cy         \$25.00         \$550.00           204         subgrade compaction         30         cy         \$25.00         \$550.00           204         proof rolling         1         hr         \$1750.00         \$550.00           304         aggregate base (8")         1         hr         \$1750.00         \$50.00           407         non-tracking tack coat         1         hr         \$1750.00         \$50.00           441         asphalt concrete surface course (1-1/4")         2         cy         \$250.00         \$50.00           420<	304	aggregate base (6")		80	cy	\$60.00	\$4,800.00
Add	407	non-tracking tack coat		60	gal	\$3.00	\$180.00
644 parking stall line         380 ft         \$3.00         \$1,140.00           644 handicap symbol marking         2 each         \$200.00         \$400.00           special special bollard         11 each         \$250.00         \$2,750.00           special bollard, hinged         1 each         \$275.00         \$550.00           Connector Trait         SubTotal         \$7,760.00         \$2,050.00           203 excavation         20 cy         \$25.00         \$500.00           204 subgrade compaction         60 sy         \$2.00         \$120.00           204 proof folling         1 hr         \$175.00         \$120.00           304 aggregate base (8")         15 cy         \$60.00         \$900.00           407 non-tracking tack coat         5 gal         \$3.00         \$150.00           441 asphalt concrete surface course (1-1/4")         2 cy         \$250.00         \$900.00           441 asphalt concrete intermediate course (1-3/4")         3 cy         \$250.00         \$530.00           441 asphalt concrete intermediate course (1-3/4")         3 cy         \$250.00         \$500.00           620 flexible delineator, post surface mounted         8 each         \$100.00         \$800.00           644 center line         0.01 mile         \$4,000.00	441	asphalt concrete surface course (1-1/4")		20	cy	\$265.00	\$5,300.00
Part	441	asphalt concrete intermediate course (1-3/4")		30	cy	\$250.00	\$7,500.00
Special   Concrete parking block   11   each   \$250.00   \$2,750.00   \$2,950.00   \$2,050.	644	parking stall line		380	ft	\$3.00	\$1,140.00
Special   Dollard   Dollard   Hinged   Special   Dollard   Hinged   Special   Special   Dollard   Hinged   Special	644	handicap symbol marking		2	each	\$200.00	\$400.00
Special   Dollard, hinged   SubTotal   Sub	special	concrete parking block		11	each	\$250.00	\$2,750.00
Connector Trail         SubTotal         \$7,760.00           203         excavation         20         cy         \$25.00         \$500.00           204         subgrade compaction         60         sy         \$2.00         \$120.00           204         proof rolling         1         hr         \$175.00         \$175.00           204         proof rolling         1         hr         \$175.00         \$175.00           304         aggregate base (8")         1         hr         \$175.00         \$175.00           407         non-tracking tack coat         5         gal         \$3.00         \$15.00           441         asphalt concrete surface course (1-1/4")         2         cy         \$250.00         \$530.00           441         asphalt concrete intermediate course (1-3/4")         3         cy         \$250.00         \$530.00           620         flexible delineator, post surface mounted         8         each         \$100.00         \$80.00           630         sign allowance         1         unp         sum         \$3,000.00         \$30.00           644         edge line         0.02         mile         \$5,000.00         \$50.00           644         edge li	special	bollard		2	each	\$275.00	\$550.00
203   excavation   20   cy   \$25.00   \$500.00     203   embankment   30   cy   \$25.00   \$750.00     204   subgrade compaction   60   sy   \$2.00   \$750.00     204   proof rolling   1   hr   \$175.00   \$175.00     304   aggregate base (8")   15   cy   \$60.00   \$900.00     407   non-tracking tack coat   5   gal   \$3.00   \$15.00     441   asphalt concrete surface course (1-1/4")   2   2   cy   \$265.00   \$530.00     441   asphalt concrete intermediate course (1-3/4")   3   cy   \$250.00   \$750.00     441   asphalt concrete intermediate course (1-3/4")   3   cy   \$250.00   \$750.00     420   flexible delineator, post surface mounted   8   each   \$100.00   \$800.00     430   sign allowance   1   lump   sum   \$3.000.00   \$3.000.00     441   edge line   0.001   mile   \$5.000.00   \$3.000.00     442   edge line   0.002   mile   \$4.000.00   \$800.00     443   stop line   0.002   mile   \$4.000.00   \$800.00     544   edge line   0.002   mile   \$4.000.00   \$800.00     5500.000   55.000.000   \$600.00     5700.000   5700.000   \$600.00     5800.000   5800.000   \$600.000   \$600.000     5800.000   5800.000   \$600.000   \$600.000   \$600.000     5800.000   5800.000   \$600.0000   \$600.000   \$600.000   \$600.000   \$600.000   \$600.0000   \$600.0000   \$60	special	bollard, hinged		1	each	\$2,050.00	\$2,050.00
203 embankment   30 cy \$25.00 \$750.00	Connector	Trail	SubTotal	\$7,760.00			
204   subgrade compaction   60   5y   \$2.00   \$120.00     204   proof rolling   1 hr   \$175.00   \$775.00     304   aggregate base (8")   15   cy   \$60.00   \$900.00     407   non-tracking tack coat   5   gal   \$3.00   \$15.00     441   asphalt concrete surface course (1-1/4")   2   cy   \$265.00   \$530.00     441   asphalt concrete intermediate course (1-3/4")   3   cy   \$250.00   \$750.00     620   flexible delineator, post surface mounted   8   each   \$100.00   \$800.00     630   sign allowance   lump   sum   \$3,000.00   \$3,000.00     644   center line   0.01   mile   \$5,000.00   \$50.00     644   edge line   0.02   mile   \$4,000.00   \$80.00     644   stop line   5,000.00   \$50.00     644   stop line   5,000.00   \$80.00     644   stop line   5,000.00   \$80.00     638   water service   1   each   \$4,200.00   \$80.00     638   water service   1   each   \$800.00   \$80.00     638   water service   1   each   \$800.00   \$80.00     640   maintaining traffic   lump   sum   \$5,500.00   \$80.00     621   mobilization   sub total   sum   \$5,500.00   \$4,600.00     622   construction layout stakes & surveying   lump   sum   \$5,500.00   \$4,600.00     623   construction layout stakes & surveying   lump   sum   \$5,500.00   \$4,600.00     624   mobilization   sub total   \$60.00   \$6	203	excavation		20	cy	\$25.00	\$500.00
204	203	embankment		30	cy	\$25.00	\$750.00
304   aggregate base (8")   15   cy   \$60.00   \$900.00     407   non-tracking tack coat   5   gal   \$3.00   \$15.00     411   asphalt concrete surface course (1-1/4")   2   cy   \$265.00   \$530.00     411   asphalt concrete intermediate course (1-3/4")   3   cy   \$250.00   \$750.00     620   flexible delineator, post surface mounted   8   each   \$100.00   \$800.00     630   sign allowance   lump   sum   \$3,000.00   \$3,000.00     644   center line   0.001   mile   \$5,000.00   \$55.00     644   edge line   0.002   mile   \$4,000.00   \$80.00     644   stop line   0.001   mile   \$4,000.00   \$80.00     645   stop line   0.001   mile   \$4,000.00   \$80.00     646   stop line   0.001   mile   \$4,000.00   \$80.00     650   stop line   0.001   mile   \$4,000.00   \$80.00     661   stop line   0.001   mile   \$4,000.00   \$80.00     662   stop line   0.001   mile   \$4,000.00   \$80.00     663   water service   1   each   \$80.00   \$80.00     664   stop line   0.001   mile   \$4,000.00   \$80.00     665   stop line   0.001   mile   \$4,000.00   \$80.00     666   stop line   0.001   mile   \$4,000.00   \$80.00     675   stop line   0.001   mile   \$4,000.00   \$80.00     680   stop line   0.001   mile   \$4,000.00   \$80.00     690   stop line   0.001   mile   \$4,000.00   \$80	204	subgrade compaction		60	sy	\$2.00	\$120.00
407	204	proof rolling		1	hr	\$175.00	\$175.00
441         asphalt concrete surface course (1-1/4")         2         cy         \$265.00         \$530.00           441         asphalt concrete intermediate course (1-3/4")         3         cy         \$250.00         \$750.00           620         flexible delineator, post surface mounted         8         each         \$100.00         \$800.00           630         sign allowance         lump         sum         \$3,000.00         \$30,000.00           644         center line         0.01         mile         \$5,000.00         \$80.00           644         edge line         0.02         mile         \$4,000.00         \$80.00           644         stop line         500.00         t         \$90.00         \$80.00           Drinking Fountain Addition         SubTotal         \$5,000.00         \$4,200.00         \$4,200.00         \$4,200.00         \$4,200.00         \$800.00           8ecial         drinking fountain with ADA pedestal fountain and pet station         1         each         \$800.00         \$800.00         \$800.00         \$800.00         \$800.00         \$800.00         \$800.00         \$800.00         \$800.00         \$800.00         \$800.00         \$800.00         \$800.00         \$800.00         \$800.00         \$800.00	304	aggregate base (8")		15	cy	\$60.00	\$900.00
441         asphalt concrete surface course (1-1/4")         2         cy         \$265.00         \$530.00           441         asphalt concrete intermediate course (1-3/4")         3         cy         \$250.00         \$750.00           620         flexible delineator, post surface mounted         8         each         \$100.00         \$800.00           630         sign allowance         lump         sum         \$3,000.00         \$3,000.00           644         center line         0.01         mile         \$5,000.00         \$80.00           644         edge line         0.02         mile         \$4,000.00         \$80.00           644         stop line         5,000.00         \$5,000.00         \$90.00           Drinking Fountain Addition         SubTotal         \$5,000.00         \$4,200.00         \$4,200.00           special         drinking fountain with ADA pedestal fountain and pet station         1         each         \$4,200.00         \$4,200.00           638         water service         SubTotal         \$15,100.00         \$800.00         \$800.00           Incidentals         SubTotal         \$15,100.00         \$1,400.00         \$5,500.00           622         construction layout stakes & surveying         lump <td>407</td> <td>non-tracking tack coat</td> <td></td> <td>5</td> <td>· .</td> <td>\$3.00</td> <td>\$15.00</td>	407	non-tracking tack coat		5	· .	\$3.00	\$15.00
441         asphalt concrete intermediate course (1-3/4")         3         cy         \$250.00         \$750.00           620         flexible delineator, post surface mounted         8         each         \$100.00         \$800.00           630         sign allowance         lump         sum         \$3,000.00         \$3,000.00           644         center line         0.01         mile         \$5,000.00         \$50.00           644         edge line         0.02         mile         \$4,000.00         \$80.00           644         stop line         \$5,000.00         \$50.00         \$90.00           Drinking Fountain Addition         SubTotal         \$5,000.00         \$4,200.00         \$4,200.00           638         water service         1         each         \$4,200.00         \$800.00           Incidentals         SubTotal         \$15,100.00         \$5,500.00         \$5,500.00           614         maintaining traffic         lump         sum         \$5,500.00         \$5,500.00           623         construction layout stakes & surveying         lump         sum         \$5,000.00         \$5,500.00           624         mobilization         SubTotal         \$22,400.00         \$6,000.00         \$7,	441	•			•		\$530.00
620         flexible delineator, post surface mounted         8         each         \$100.00         \$800.00           630         sign allowance         lump         sum         \$3,000.00         \$3,000.00           644         center line         0.01         mile         \$5,000.00         \$50.00           644         edge line         0.02         mile         \$4,000.00         \$80.00           644         stop line         10         ft         \$9.00         \$90.00           Drinking Fountain Addition         SubTotal         \$5,000.00         \$90.00         \$90.00           Special drinking fountain with ADA pedestal fountain and pet station         1         each         \$4,200.00         \$4,200.00           638         water service         SubTotal         \$15,100.00         \$800.00         \$800.00           Incidentals         SubTotal         \$15,000.00         \$5,500.00         \$5,500.00         \$5,500.00           614         maintaining traffic         lump         sum         \$5,500.00         \$5,500.00           623         construction layout stakes & surveying         lump         sum         \$5,000.00         \$5,000.00           624         mobilization         \$5	441	asphalt concrete intermediate course (1-3/4")		3		\$250.00	\$750.00
Sign allowance   Lump   Sum   \$3,000.00   \$3,000.00   \$3,000.00   \$4,000.00   \$5,000.00	620	,		8	-	\$100.00	\$800.00
644         edge line         0.02         mile         \$4,000.00         \$80.00           644         stop line         3,000         \$90.00         \$90.00           Drinking Fountain Addition         SubTotal         \$5,000.00         \$5,000.00           special         drinking fountain with ADA pedestal fountain and pet station         1         each         \$4,200.00         \$4,200.00           638         water service         SubTotal         \$15,100.00         \$800.00         \$800.00           Incidentals         SubTotal         \$15,100.00         \$5,500.00         \$5,500.00         \$5,500.00           614         maintaining traffic         lump         sum         \$5,500.00         \$5,500.00           623         construction layout stakes & surveying         lump         sum         \$5,000.00         \$5,000.00           624         mobilization         SubTotal         \$22,400.00         \$5,000.00         \$5,000.00         \$5,000.00           General         SubTotal         \$22,400.00         \$600.00         \$7,000.00         \$2,400.00           bench         4         each         \$600.00         \$2,400.00           5 corp, walk         20         each         \$3,000.00         \$3,000.00 <td>630</td> <td>• •</td> <td></td> <td>lump</td> <td>sum</td> <td>\$3,000.00</td> <td>\$3,000.00</td>	630	• •		lump	sum	\$3,000.00	\$3,000.00
644         edge line         0.02         mile         \$4,000.00         \$80.00           644         stop line         3,000         \$90.00         \$90.00           Drinking Fountain Addition         SubTotal         \$5,000.00         \$5,000.00           special         drinking fountain with ADA pedestal fountain and pet station         1         each         \$4,200.00         \$4,200.00           638         water service         SubTotal         \$15,100.00         \$800.00         \$800.00           Incidentals         SubTotal         \$15,100.00         \$5,500.00         \$5,500.00         \$5,500.00           614         maintaining traffic         lump         sum         \$5,500.00         \$5,500.00           623         construction layout stakes & surveying         lump         sum         \$5,000.00         \$5,000.00           624         mobilization         SubTotal         \$22,400.00         \$5,000.00         \$5,000.00         \$5,000.00           General         SubTotal         \$22,400.00         \$600.00         \$7,000.00         \$2,400.00           bench         4         each         \$600.00         \$2,400.00           5 corp, walk         20         each         \$3,000.00         \$3,000.00 <td></td> <td></td> <td></td> <td>,</td> <td></td> <td>. ,</td> <td></td>				,		. ,	
644         stop line         10         ft         \$9.00         \$90.00           Drinking Fountain Addition         SubTotal         \$5,000.00         \$5,000.00         \$4,200.00         \$4,200.00         \$4,200.00         \$638         water service         1         each         \$4,200.00         \$800.0		edae line			mile		
Drinking Fountain Addition         SubTotal         \$5,000.00           special drinking fountain with ADA pedestal fountain and pet station water service         1         each \$4,200.00         \$4,200.00           638 water service         1         each \$800.00         \$800.00           Incidentals         SubTotal         \$15,100.00         \$5,500.00         \$5,500.00           614 maintaining traffic construction layout stakes & surveying         lump sum \$5,500.00         \$4,600.00         \$4,600.00         \$4,600.00         \$4,600.00         \$5,000.00         \$5,000.00         \$5,000.00         \$5,000.00         \$5,000.00         \$5,000.00         \$5,000.00         \$5,000.00         \$6,000.00	644			10	ft		\$90.00
special 638         drinking fountain with ADA pedestal fountain and pet station 638         1         each \$4,200.00         \$4,200.00           638         water service         1         each \$800.00         \$800.00           Incidentals         SubTotal         \$15,100.00         \$5,500.00         \$5,500.00           614         maintaining traffic         lump         sum         \$5,500.00         \$5,500.00           623         construction layout stakes & surveying         lump         sum         \$4,600.00         \$4,600.00           624         mobilization         SubTotal         \$22,400.00         \$5,000.00         \$5,000.00           General         SubTotal         \$22,400.00         \$7,000.00         \$7,000.00           bench         4         each         \$600.00         \$2,400.00           story walk         20         each         \$500.00         \$10,000.00           bike repair station and concrete base         1         each         \$3,000.00         \$3,000.00           construction subtotal         20% contingencies         \$17,000           24% inflation (2028)         \$25,000	Drinkina F	,	SubTotal	\$5,000.00		, , , , ,	,
SubTotal	_				each	\$4,200,00	\$4.200.00
Notidentals   SubTotal   \$15,100.00   \$15,000.00   \$15,	,			1	each	. ,	
614         maintaining traffic         lump         sum         \$5,500.00         \$5,500.00           623         construction layout stakes & surveying         lump         sum         \$4,600.00         \$4,600.00           624         mobilization         lump         sum         \$5,000.00         \$5,000.00           General         SubTotal         \$22,400.00         sum         \$5,000.00         \$7,000.00           bench         4         each         \$600.00         \$2,400.00           story walk         20         each         \$500.00         \$10,000.00           bike repair station and concrete base         1         each         \$3,000.00         \$3,000.00           Construction subtotal         20% contingencies         \$17,000           24% inflation (2028)         \$25,000	Incidentals	}	SubTotal	\$15,100,00		,	,
SubTotal	614	maintaining traffic		. ,	sum	\$5.500.00	\$5.500.00
SubTotal				,		. ,	
General         SubTotal         \$22,400.00           picnic table         5         each         \$1,400.00         \$7,000.00           bench         4         each         \$600.00         \$2,400.00           story walk         20         each         \$500.00         \$10,000.00           bike repair station and concrete base         1         each         \$3,000.00         \$3,000.00           construction subtotal         \$87,000           20% contingencies         \$17,000           24% inflation (2028)         \$25,000							
picnic table       5       each       \$1,400.00       \$7,000.00         bench       4       each       \$600.00       \$2,400.00         story walk       20       each       \$500.00       \$10,000.00         bike repair station and concrete base       1       each       \$3,000.00       \$3,000.00         construction subtotal       \$87,000         20% contingencies       \$17,000         24% inflation (2028)       \$25,000			SubTotal	,		, , , , , , , , , ,	, -,
bench \$ 4 each \$600.00 \$2,400.00 story walk 20 each \$500.00 \$10,000.00 bike repair station and concrete base 1 each \$3,000.00 \$3,000.00 \$3,000.00 \$2,400.00 \$3,000.00		picnic table			each	\$1,400,00	\$7.000.00
story walk         20         each         \$500.00         \$10,000.00           bike repair station and concrete base         1         each         \$3,000.00         \$3,000.00           construction subtotal         \$87,000           20% contingencies         \$17,000           24% inflation (2028)         \$25,000		•					
bike repair station and concrete base 1 each \$3,000.00 \$3,000.00    construction subtotal 20% contingencies \$17,000 24% inflation (2028) \$25,000				-			
construction subtotal       \$87,000         20% contingencies       \$17,000         24% inflation (2028)       \$25,000		•					
20% contingencies \$17,000 24% inflation (2028) \$25,000		•					
24% inflation (2028) \$25,000							
						•	
construction total \$129,000						' '	
\$125,000					construct	tion total	\$129,000



Date:

Calculated by:

9/20/2023

HAC

Wabash Cannonball Trail - Montpelier & Williams County
Friends of Montpelier Parks, Village of Montpelier, Williams County

Project Number: 24000041

Item No.	ltem		Total Quantity	Units	Unit Price	Total Price
	County - within West Unity		Quartity	Omis	7 1100	11100
18	SR191 (S Main St) to CR20-40 (S Liberty St) Bridge (	(0 13 mile)	\$281,000			
,,,	orror (o main out to creat to (o amorty out arrage (	0.70 mms,	Ψ201,000			
Trail Impr	ovements & Paving	SubTotal	\$77,715.00			
201	clearing and grubbing		lump	sum	\$10,000.00	\$10,000.00
202	removals misc.		lump	sum	\$6,000.00	\$6,000.00
203	excavation		476	cy	\$25.00	\$11,900.00
203	embankment		355	cy	\$25.00	\$8,875.00
204	subgrade compaction		965	sy	\$2.00	\$1,930.00
204	excavation of subgrade		50	cy	\$22.00	\$1,100.00
204	granular embankment		50	cy	\$40.00	\$2,000.00
204	proof rolling		3	hr	\$175.00	\$525.00
304	aggregate base (8")		180	cy	\$60.00	\$10,800.00
407	non-tracking tack coat		45	gal	\$3.00	\$135.00
441	asphalt concrete surface course (1-1/4")		30	cy	\$265.00	\$7,950.00
441	asphalt concrete intermediate course (1-3/4")		40	cy	\$250.00	\$10,000.00
608	curb ramp		100	sf	\$65.00	\$6,500.00
Horse Tra	il - Single Tread	SubTotal	\$12,920.00			
201	clearing and grubbing		lump	sum	\$2,000.00	\$2,000.00
203	excavation		110	cy	\$25.00	\$2,750.00
203	embankment		120	cy	\$25.00	\$3,000.00
204	subgrade compaction		370	sy	\$2.00	\$740.00
204	excavation of subgrade		15	cy	\$22.00	\$330.00
204	granular embankment		15	cy	\$40.00	\$600.00
204	proof rolling		2	hr	\$175.00	\$350.00
411	stabilized crushed aggregate (4")		45	cy	\$70.00	\$3,150.00
Erosion C	ontrol	SubTotal	\$11,020.00			
653	topsoil furnished and placed		85	cy	\$55.00	\$4,675.00
659	seeding and mulching		735	sy	\$2.00	\$1,470.00
659	repair seeding and mulching		40	sy	\$1.00	\$40.00
659	commercial fertilizer		0.1	ton	\$900.00	\$90.00
659	water		5	Mgal	\$1.00	\$5.00
670	slope erosion protection		80	sy	\$3.00	\$240.00
832	storm water pollution prevention plan		lump	sum	\$2,000.00	\$2,000.00
832	erosion control		lump	sum	\$2,500.00	\$2,500.00
Drainage		SubTotal	\$75,000.00			
602	concrete masonry		1	cy	\$2,000.00	\$2,000.00
611	8" conduit		100	ft	\$80.00	\$8,000.00
611	12", 15", 18" conduit		500	ft	\$110.00	\$55,000.00
611	catch basin		2	each	\$2,500.00	\$5,000.00
611	manhole		1	each	\$5,000.00	\$5,000.00



Date:

Calculated by:

9/20/2023

HAC

Wabash Cannonball Trail - Montpelier & Williams County
Friends of Montpelier Parks, Village of Montpelier, Williams County

Project Number: 24000041

Item No.	ltem		Total Quantity	Units	Unit Price	Total Price
18	Continued					
Traffic Co	ontrol	SubTotal	\$545.00			
644	stop line		5	ft	\$9.00	\$45.00
644	center line		0.1	mile	\$5,000.00	\$500.00
Incidenta	Is	SubTotal	\$11,800.00			
614	maintaining traffic		lump	sum	\$3,400.00	\$3,400.00
623	construction layout stakes & surveying		lump	sum	\$2,400.00	\$2,400.00
624	mobilization		lump	sum	\$6,000.00	\$6,000.00
				constructi	on subtotal	\$189,000
				20% contin	gencies	\$38,000
				24% inflation	on (2028)	\$54,000
				constructi	on total	\$281,000



Date:

Calculated by:

9/20/2023

HAC

Wabash Cannonball Trail - Montpelier & Williams County
Friends of Montpelier Parks, Village of Montpelier, Williams County

Project Number: 24000041

Item No.	Is	tem	Total Quantity	Units	Unit Price	Total Price
	County - within West Unity	em	Quantity	Ullits	FIICE	Price
19	CR20.40 Bridge Improvements		\$45,000			
19	CN20.40 Bridge Improvements		φ40,000			
Decking &	Structure	SubTotal	\$11,310.00			
	trex/composite decking		900	sf	\$7.50	\$6,750.00
	2x10, 2x12 treated joists		790	ft	\$4.00	\$3,160.00
	concrete repair		8	sf	\$175.00	\$1,400.00
Steel Gird	er Spot Paint	SubTotal	\$590.00			
	surface prep		2	sf	\$80.00	\$160.00
	prime coat		2	sf	\$65.00	\$130.00
	intermediate coat		2	sf	\$45.00	\$90.00
	finish coat		2	sf	\$105.00	\$210.00
Bridge Ap	proach Fence/Railing	SubTotal	\$10,000.00			
	wood fence		100	ft	\$100.00	\$10,000.00
Incidental	s	SubTotal	\$8,100.00			
614	maintaining traffic		lump	sum	\$3,100.00	\$3,100.00
624	mobilization		lump	sum	\$5,000.00	\$5,000.00
				construction subtotal		\$30,000
				20% contin	gencies	\$6,000
				24% inflation	on (2028)	\$9,000
				constructi	on total	\$45,000



Date:

Calculated by:

9/20/2023

HAC

Wabash Cannonball Trail - Montpelier & Williams County
Friends of Montpelier Parks, Village of Montpelier, Williams County

Project Number: 24000041

Item			Total		Unit	Total
No.	Item		Quantity	Units	Price	Price
	County - within West Unity for 0.1 mile					
20	CR20-40 (S Liberty St) Bridge to CR21 (0.61 mile)		\$983,000			
Trail Impr	ovements & Paving	SubTotal	\$334,900.00			
201	clearing and grubbing	SubTotal	#334,900.00 lump	sum	\$46,000.00	\$46,000.00
202	removals misc.		lump	sum	\$26,000.00	\$26,000.00
203	excavation		2300	Cy	\$25.00	\$57,500.00
203	embankment		1730	cy	\$25.00	\$43,250.00
204	subgrade compaction		4660	sy	\$2.00	\$9,320.00
204	excavation of subgrade		230	CV	\$22.00	\$5,060.00
204	granular embankment		230	Cy Cy	\$40.00	\$9,200.00
204	proof rolling		10	hr	\$175.00	\$1,750.00
304	aggregate base (8")		880	cy	\$60.00	\$52,800.00
407	non-tracking tack coat		215	gal	\$3.00	\$645.00
441	asphalt concrete surface course (1-1/4")		125	cy	\$265.00	\$33,125.00
441	asphalt concrete intermediate course (1-3/4")		175	CV	\$250.00	\$43,750.00
608	curb ramp		100	sf	\$65.00	\$6,500.00
	il - Single Tread	SubTotal	\$58,700.00	31	Ψ00.00	ψ0,000.00
201	clearing and grubbing	oub rotur	lump	sum	\$9,200.00	\$9,200.00
203	excavation		525	Cy	\$25.00	\$13,125.00
203	embankment		580	cy	\$25.00	\$14,500.00
204	subgrade compaction		1.795	sy	\$2.00	\$3,590.00
204	excavation of subgrade		55	CV	\$22.00	\$1,210.00
204	granular embankment		55	cy	\$40.00	\$2,200.00
204	proof rolling		5	hr	\$175.00	\$875.00
411	stabilized crushed aggregate (4")		200	СУ	\$70.00	\$14,000.00
Erosion C		SubTotal	\$48,910.00	-,	7	<i>+</i> · · · · · · · · · · · · · · · · · · ·
653	topsoil furnished and placed		400	cy	\$55.00	\$22,000.00
659	seeding and mulching		3590	sy	\$2.00	\$7,180.00
659	repair seeding and mulching		180	sy	\$1.00	\$180.00
659	commercial fertilizer		0.5	ton	\$900.00	\$450.00
659	water		20	Mgal	\$1.00	\$20.00
670	slope erosion protection		360	sy	\$3.00	\$1,080.00
832	storm water pollution prevention plan		lump	sum	\$5,000.00	\$5,000.00
832	erosion control		lump	sum	\$13,000.00	\$13,000.00
Drainage		SubTotal	\$155,500.00			
602	concrete masonry		0.5	cy	\$2,000.00	\$1,000.00
611	8" conduit		400	fť	\$80.00	\$32,000.00
611	12", 15", 18" conduit		1000	ft	\$110.00	\$110,000.00
611	catch basin		3	each	\$2,500.00	\$7,500.00
611	manhole		1	each	\$5,000.00	\$5,000.00



Date:

Calculated by:

9/20/2023

HAC

Wabash Cannonball Trail - Montpelier & Williams County Friends of Montpelier Parks, Village of Montpelier, Williams County

Project Number: 24000041

Item No.	ltem		Total Quantity	Units	Unit Price	Total Price
20	Continued					
Traffic Con	ntrol	SubTotal	\$5,090.00			
630	field drive crossing signage		1	each	\$2,000.00	\$2,000.00
644	stop line		10	ft	\$9.00	\$90.00
644	center line		0.6	mile	\$5,000.00	\$3,000.00
Incidentals	S	SubTotal	\$53,100.00			
614	maintaining traffic		lump	sum	\$11,000.00	\$11,000.00
623	construction layout stakes & surveying		lump	sum	\$12,100.00	\$12,100.00
624	mobilization		lump	sum	\$30,000.00	\$30,000.00
CR21 Cros	ssing	SubTotal	\$4,800.00			
630	ground mounted support, no. 3 post		85	ft	\$12.00	\$1,020.00
630	sign post reflector		4	each	\$35.00	\$140.00
630	sign, flat sheet		45	sf	\$16.00	\$720.00
644	crosswalk line, 24"		40	ft	\$8.00	\$320.00
special	bollard		2	each	\$275.00	\$550.00
special	bollard, hinged		1	each	\$2,050.00	\$2,050.00
				construction subtotal		\$661,000
				20% contin	ngencies	\$132,000
				24% inflation (2028)		\$190,000
				constructi	on total	\$983,000



Date:

Calculated by:

9/20/2023

HAC

Wabash Cannonball Trail - Montpelier & Williams County Friends of Montpelier Parks, Village of Montpelier, Williams County

Project Number: 24000041

Item No.	Item		Total Quantity	Units	Unit Price	Total Price
Williams	County					
21	CR21 Trailhead (New)		\$61,000			
Parking - S		SubTotal	\$11,000.00			
203	excavation		50	cy	\$25.00	\$1,250.00
203	embankment		120	cy	\$25.00	\$3,000.00
204	subgrade compaction		170	sy	\$2.00	\$340.00
304	aggregate base (8")		51	cy	\$60.00	\$3,060.00
620	flexible delineator, post surface mounted		6	each	\$100.00	\$600.00
630	sign allowance		lump	sum	\$2,000.00	\$2,000.00
special	concrete parking block		3	each	\$250.00	\$750.00
Incidentals	5	SubTotal	\$15,000.00			
614	maintaining traffic		lump	sum	\$5,500.00	\$5,500.00
623	construction layout stakes & surveying		lump	sum	\$4,500.00	\$4,500.00
624	mobilization		lump	sum	\$5,000.00	\$5,000.00
General		SubTotal	\$15,000.00			
	trailhead kiosk		1	each	\$8,000.00	\$8,000.00
	picnic table		2	each	\$1,400.00	\$2,800.00
	bench		2	each	\$600.00	\$1,200.00
	bike repair station and concrete base		1	each	\$3,000.00	\$3,000.00
				construction subtotal		\$41,000
				20% contin	gencies	\$8,000
				24% inflation	•	\$12,000
				constructi	' '	\$61,000



Date:

Calculated by:

9/20/2023

HAC

Wabash Cannonball Trail - Montpelier & Williams County Friends of Montpelier Parks, Village of Montpelier, Williams County

Project Number: 24000041

Item No.	ltem		Total Quantity	Units	Unit Price	Total Price
Williams	County					
22	CR21 to CR22 (1.0 mile)		\$1,875,000			
Trail Impro	ovements & Paving	SubTotal	\$750,090.00			
201	clearing and grubbing		lump	sum	\$80,000.00	\$80,000.00
202	removals misc.		lump	sum	\$42,000.00	\$42,000.00
203	excavation		3760	cy	\$25.00	\$94,000.00
203	embankment		2820	cy	\$25.00	\$70,500.00
204	subgrade compaction		7620	sy	\$2.00	\$15,240.00
204	excavation of subgrade		380	cy	\$22.00	\$8,360.00
204	granular embankment		380	cy	\$40.00	\$15,200.00
204	proof rolling		16	hr	\$175.00	\$2,800.00
304	aggregate base (8")		1435	cy	\$60.00	\$86,100.00
407	non-tracking tack coat		355	gal	\$3.00	\$1,065.00
441	asphalt concrete surface course (1-1/4")		205	cy	\$265.00	\$54,325.00
441	asphalt concrete intermediate course (1-3/4")		290	cy	\$250.00	\$72,500.00
607	wood fence - decorative/privacy		1300	fť	\$150.00	\$195,000.00
608	curb ramp		200	sf	\$65.00	\$13,000.00
Horse Trai	il - Single Tread	SubTotal	\$95,815.00			, ,,,,,,,,
201	clearing and grubbing		lump	sum	\$15,000.00	\$15,000.00
203	excavation		855	cy	\$25.00	\$21,375.00
203	embankment		940	cy	\$25.00	\$23,500.00
204	subgrade compaction		2.930	sy	\$2.00	\$5,860.00
204	excavation of subgrade		90	cy	\$22.00	\$1,980.00
204	granular embankment		90	cy	\$40.00	\$3,600.00
204	proof rolling		8	hr	\$175.00	\$1,400.00
411	stabilized crushed aggregate (4")		330	CV	\$70.00	\$23,100.00
Erosion C	, ,	SubTotal	\$79,285.00	-,	7	, , , , , , , , , , , ,
653	topsoil furnished and placed	0	650	CV	\$55.00	\$35,750.00
659	seeding and mulching		5860	sy	\$2.00	\$11,720.00
659	repair seeding and mulching		295	sy	\$1.00	\$295.00
659	commercial fertilizer		0.8	ton	\$900.00	\$720.00
659	water		30	Mgal	\$1.00	\$30.00
670	slope erosion protection		590	sy	\$3.00	\$1,770.00
832	storm water pollution prevention plan		lump	sum	\$8,000.00	\$8,000.00
832	erosion control		lump	sum	\$21,000.00	\$21,000.00
Drainage	or odion control	SubTotal	\$234,000.00	Carri	φ27,000.00	ψ <u>υ</u> 1,000.00
602	concrete masonry	000.000	0.5	CY	\$2,000.00	\$1,000.00
611	8" conduit		600	ft	\$80.00	\$48,000.00
611	12", 15", 18" conduit		1500	ft	\$110.00	\$165,000.00
611	catch basin		4	each	\$2,500.00	\$10,000.00
611	manhole		2	each	\$5,000.00	\$10,000.00
011	Mannote		2	Cacii	φυ, σσσ. σσ	φ10,000.00



Date:

Calculated by:

9/20/2023

HAC

Wabash Cannonball Trail - Montpelier & Williams County Friends of Montpelier Parks, Village of Montpelier, Williams County

Project Number: 24000041

Item No.	ltem		Total Quantity	Units	Unit Price	Total Price
22	Continued		Quartity	Office	77700	7 7700
Traffic Co.		SubTotal	\$9,090.00			
630	field drive crossing signage		2	each	\$2,000.00	\$4,000.00
644	stop line		10	ft	\$9.00	\$90.00
644	center line		1	mile	\$5,000.00	\$5,000.00
Incidental	s	SubTotal	\$87,000.00			
614	maintaining traffic		lump	sum	\$17,000.00	\$17,000.00
623	construction layout stakes & surveying		lump	sum	\$20,000.00	\$20,000.00
624	mobilization		lump	sum	\$50,000.00	\$50,000.00
CR22 Cros	ssing	SubTotal	\$4,720.00			
630	ground mounted support, no. 3 post		85	ft	\$12.00	\$1,020.00
630	sign post reflector		4	each	\$35.00	\$140.00
630	sign, flat sheet		45	sf	\$16.00	\$720.00
644	crosswalk line, 24"		30	ft	\$8.00	\$240.00
special	bollard		2	each	\$275.00	\$550.00
special	bollard, hinged		1	each	\$2,050.00	\$2,050.00
				construction subtotal		\$1,260,000
				20% contin	ngencies	\$252,000
				24% inflation	on (2028)	\$363,000
				constructi	ion total	\$1,875,000



Date:

Calculated by:

9/20/2023

HAC

Wabash Cannonball Trail - Montpelier & Williams County Friends of Montpelier Parks, Village of Montpelier, Williams County

Project Number: 24000041

Item No.	ltem		Total Quantity	Units	Unit Price	Total Price
Williams	County					
21	CR22 Trailhead (New)		\$60,000			
Parking - S		SubTotal	\$10,500.00			
203	excavation		50	cy	\$25.00	\$1,250.00
203	embankment		100	cy	\$25.00	\$2,500.00
204	subgrade compaction		170	sy	\$2.00	\$340.00
304	aggregate base (8")		51	cy	\$60.00	\$3,060.00
620	flexible delineator, post surface mounted		6	each	\$100.00	\$600.00
630	sign allowance		lump	sum	\$2,000.00	\$2,000.00
special	concrete parking block		3	each	\$250.00	\$750.00
Incidentals	5	SubTotal	\$14,500.00			
614	maintaining traffic		lump	sum	\$5,500.00	\$5,500.00
623	construction layout stakes & surveying		lump	sum	\$4,000.00	\$4,000.00
624	mobilization		Iump	sum	\$5,000.00	\$5,000.00
General		SubTotal	\$15,000.00			
	trailhead kiosk		1	each	\$8,000.00	\$8,000.00
	picnic table		2	each	\$1,400.00	\$2,800.00
	bench		2	each	\$600.00	\$1,200.00
	bike repair station and concrete base		1	each	\$3,000.00	\$3,000.00
				constructi	on subtotal	\$40,000
				20% contin	gencies	\$8,000
				24% inflatio	•	\$12,000
				constructi	' '	\$60,000



Date:

Calculated by:

9/20/2023

HAC

Wabash Cannonball Trail - Montpelier & Williams County Friends of Montpelier Parks, Village of Montpelier, Williams County

Project Number: 24000041

Item			Total		Unit	Total
No.	Item		Quantity	Units	Price	Price
	County					
23	CR22 to CR21N (0.73 mile)		\$1,384,000			
Troil Imm	evemente 9 Devine	CubTotal	¢446 260 00			
	ovements & Paving	SubTotal	\$416,260.00		000 000	¢60,000,00
201 202	clearing and grubbing		lump	sum	\$60,000.00	\$60,000.00
	removals misc.		lump	sum	\$35,000.00	\$35,000.00
203 203	excavation embankment		2770 2080	cy	\$25.00 \$25.00	\$69,250.00
				cy		\$52,000.00
204	subgrade compaction		5610	sy	\$2.00	\$11,220.00
204	excavation of subgrade		280	cy	\$22.00	\$6,160.00
204	granular embankment		280	cy	\$40.00	\$11,200.00
204	proof rolling		12	hr	\$175.00	\$2,100.00
304	aggregate base (8")		1055	cy	\$60.00	\$63,300.00
407	non-tracking tack coat		260	gal	\$3.00	\$780.00
441	asphalt concrete surface course (1-1/4")		150	cy	\$265.00	\$39,750.00
441	asphalt concrete intermediate course (1-3/4")		210	cy	\$250.00	\$52,500.00
608	curb ramp	0.17.1	200	sf	\$65.00	\$13,000.00
	il - Single Tread	SubTotal	\$70,640.00		244.000.00	044000
201	clearing and grubbing		lump	sum	\$11,200.00	\$11,200.00
203	excavation		630	cy	\$25.00	\$15,750.00
203	embankment		700	cy	\$25.00	\$17,500.00
204	subgrade compaction		2,155	sy	\$2.00	\$4,310.00
204	excavation of subgrade		65	cy	\$22.00	\$1,430.00
204	granular embankment		65	cy	\$40.00	\$2,600.00
204	proof rolling		6	hr	\$175.00	\$1,050.00
411	stabilized crushed aggregate (4")		240	cy	\$70.00	\$16,800.00
Erosion C		SubTotal	\$58,530.00			
653	topsoil furnished and placed		480	cy	\$55.00	\$26,400.00
659	seeding and mulching		4310	sy	\$2.00	\$8,620.00
659	repair seeding and mulching		220	sy	\$1.00	\$220.00
659	commercial fertilizer		0.6	ton	\$900.00	\$540.00
659	water		30	Mgal	\$1.00	\$30.00
670	slope erosion protection		440	sy	\$3.00	\$1,320.00
832	storm water pollution prevention plan		lump	sum	\$5,900.00	\$5,900.00
832	erosion control		lump	sum	\$15,500.00	\$15,500.00
Drainage		SubTotal	\$316,500.00			
602	concrete masonry		1	cy	\$2,000.00	\$2,000.00
611	8" conduit		500	ft	\$80.00	\$40,000.00
611	12", 15", 18" conduit		2200	ft	\$110.00	\$242,000.00
611	catch basin		7	each	\$2,500.00	\$17,500.00
611	manhole		3	each	\$5,000.00	\$15,000.00



Date:

Calculated by:

9/20/2023

HAC

Wabash Cannonball Trail - Montpelier & Williams County Friends of Montpelier Parks, Village of Montpelier, Williams County

Project Number: 24000041

Item No.	ltem		Total Quantity	Units	Unit Price	Total Price
23	Continued					
Traffic Co	ntrol	SubTotal	\$3,590.00			
644	stop line		10	ft	\$9.00	\$90.00
644	center line		0.7	mile	\$5,000.00	\$3,500.00
Incidental	S	SubTotal	\$59,600.00			
614	maintaining traffic		lump	sum	\$10,000.00	\$10,000.00
623	construction layout stakes & surveying		lump	sum	\$14,600.00	\$14,600.00
624	mobilization		lump	sum	\$35,000.00	\$35,000.00
CR21N Cr	ossing	SubTotal	\$4,880.00			
630	ground mounted support, no. 3 post		85	ft	\$12.00	\$1,020.00
630	sign post reflector		4	each	\$35.00	\$140.00
630	sign, flat sheet		45	sf	\$16.00	\$720.00
644	crosswalk line, 24"		50	ft	\$8.00	\$400.00
special	bollard		2	each	\$275.00	\$550.00
special	bollard, hinged		1	each	\$2,050.00	\$2,050.00
				constructi	on subtotal	\$930,000
				20% contin	ngencies	\$186,000
				24% inflation	•	\$268,000
				constructi	ion total	\$1,384,000



Date:

Calculated by:

9/20/2023

HAC

Wabash Cannonball Trail - Montpelier & Williams County Friends of Montpelier Parks, Village of Montpelier, Williams County

Project Number: 24000041

Item No.	ltem		Total Quantity	Units	Unit Price	Total Price
Williams	County					
24	CR21N Trailhead (New)		\$60,000			
Parking - S		SubTotal	\$10,500.00			
203	excavation		50	cy	\$25.00	\$1,250.00
203	embankment		100	cy	\$25.00	\$2,500.00
204	subgrade compaction		170	sy	\$2.00	\$340.00
304	aggregate base (8")		51	cy	\$60.00	\$3,060.00
620	flexible delineator, post surface mounted		6	each	\$100.00	\$600.00
630	sign allowance		lump	sum	\$2,000.00	\$2,000.00
special	concrete parking block		3	each	\$250.00	\$750.00
Incidentals	5	SubTotal	\$14,500.00			
614	maintaining traffic		lump	sum	\$5,500.00	\$5,500.00
623	construction layout stakes & surveying		lump	sum	\$4,000.00	\$4,000.00
624	mobilization		lump	sum	\$5,000.00	\$5,000.00
General		SubTotal	\$15,000.00			
	trailhead kiosk		1	each	\$8,000.00	\$8,000.00
	picnic table		2	each	\$1,400.00	\$2,800.00
	bench		2	each	\$600.00	\$1,200.00
	bike repair station and concrete base		1	each	\$3,000.00	\$3,000.00
				constructi	on subtotal	\$40,000
				20% contin	gencies	\$8,000
				24% inflation	on (2028)	\$12,000
				constructi	on total	\$60,000



Date:

Calculated by:

9/20/2023

HAC

Wabash Cannonball Trail - Montpelier & Williams County
Friends of Montpelier Parks, Village of Montpelier, Williams County

Project Number: 24000041

Item No.	ltem		Total Quantity	Units	Unit Price	Total Price
Williams	County					
25	CR21N to County Line (0.26 mile)		\$360,000			
Trail Impre	ovements & Paving	SubTotal	\$157,800.00			
201	clearing and grubbing		lump	sum	\$30,000.00	\$30,000.00
202	removals misc.		lump	sum	\$11,000.00	\$11,000.00
203	excavation		985	cy	\$25.00	\$24,625.00
203	embankment		740	cy	\$25.00	\$18,500.00
204	subgrade compaction		1995	sy	\$2.00	\$3,990.00
204	excavation of subgrade		100	cy	\$22.00	\$2,200.00
204	granular embankment		100	cy	\$40.00	\$4,000.00
204	proof rolling		5	hr	\$175.00	\$875.00
304	aggregate base (8")		375	cy	\$60.00	\$22,500.00
407	non-tracking tack coat		95	gal	\$3.00	\$285.00
441	asphalt concrete surface course (1-1/4")		55	cy	\$265.00	\$14,575.00
441	asphalt concrete intermediate course (1-3/4")		75	cy	\$250.00	\$18,750.00
608	curb ramp		100	sf	\$65.00	\$6,500.00
	il - Single Tread	SubTotal	\$25,440.00			
201	clearing and grubbing		lump	sum	\$4,000.00	\$4,000.00
203	excavation		225	cy	\$25.00	\$5,625.00
203	embankment		250	cy	\$25.00	\$6,250.00
204	subgrade compaction		770	sy	\$2.00	\$1,540.00
204	excavation of subgrade		25	cy	\$22.00	\$550.00
204	granular embankment		25	cy	\$40.00	\$1,000.00
204	proof rolling		3	hr	\$175.00	\$525.00
411	stabilized crushed aggregate (4")	0	85	cy	\$70.00	\$5,950.00
Erosion C		SubTotal	\$21,215.00		¢55.00	¢0.050.00
653	topsoil furnished and placed		170	cy	\$55.00	\$9,350.00
659	seeding and mulching		1535	sy	\$2.00	\$3,070.00
659 659	repair seeding and mulching commercial fertilizer		80 0.25	sy	\$1.00 \$900.00	\$80.00 \$225.00
659				ton		
	water		10 160	Mgal	\$1.00 \$3.00	\$10.00 \$480.00
670 832	slope erosion protection			sy		
832	storm water pollution prevention plan erosion control		lump	sum	\$2,500.00	\$2,500.00
Drainage	erosion control	SubTotal	lump <b>\$16,000.00</b>	sum	\$5,500.00	\$5,500.00
611	8" conduit	SubTolai	200	ft	\$80.00	\$16,000.00
Traffic Co		SubTotal	\$1,545.00	11	\$00.00	\$10,000.00
644	stop line	SubTotal	φ1,5 <del>4</del> 5.00	ft	\$9.00	\$45.00
644	center line		0.3	mile	\$5,000.00	\$1,500.00
Incidental		SubTotal	\$20,000.00	TIME	ψ0,000.00	Ψ1,000.00
614	maintaining traffic	SubTotal	lump	sum	\$5,000.00	\$5,000.00
623	construction layout stakes & surveying		lump	sum	\$4,000.00	\$4,000.00
624	mobilization		lump	sum	\$11,000.00	\$11,000.00
024	modifization		ιαπρ		,	
					ion subtotal	\$242,000
				20% contii	•	\$48,000
				24% inflati	'	\$70,000
				construct	ion total	\$360,000

## ATTACHMENT 4 Typical Section

0

MEET EXISTING -

0

## ATTACHMENT 5 Conceptual Plan







































