

# **COUNCIL STAFF REPORT**

CITY COUNCIL of SALT LAKE CITY

**TO:** City Council Members

FROM: Russell Weeks Senior Policy Analyst

DATE: April 8, 2021 at 10:34 PM

#### **RE:** OFF-STREET PARKING REGULATIONS

<u>Item Schedule:</u> Briefing: February 16, 2021, April 13, 2021 Set Date: February 16, 2021 Public Hearing: March 16, 2021 Potential Action: TBD

#### **NEW INFORMATION**

This report is for a follow-up briefing to the City Council's February 9, 2021, work session briefing and March 16, 2021, public hearing on a proposed rewrite of the City's off-street parking regulations. The City Council at its initial work session briefing identified several issues raised by Council Members and the Planning Division. Eight people spoke at the March 16 public hearing. Of that six people spoke in favor of the proposed ordinance, and raised three points:

- They supported increased parking for bicycles, particularly around transit.
- Two speakers advised that the final version of the proposed ordinance should be "ground-truthed" to reflect actual land use and traffic patterns.
- One speaker said District 5 community councils have decried a loss of parking and would like to see a parking study that, the speaker said, is in progress.

In addition, Council Member Darin Mano has proposed two amendments to the proposed ordinance.

This update attempts to divide the issues raised into three categories:

- $\circ$  Informational
- o Issues raised by Council Members.
- o Issues in which the Planning Division is seeking Council direction.



#### **Informational Issues**

The City Council said it would like to compare the proposed ordinance with a study commissioned by the Transportation Division of on-street parking in the Central Ninth area. Currently, the Central Ninth area is designated as a Transit Context area. The context limits off-street parking because of the Central Ninth area's nearness to mass transit lines, including light rail and a bus line on 900 South. However, some people have raised concerns about the availability of vehicle parking in the area.

It should be noted that this item also was raised by the Planning Division as requesting City Council direction on whether to allow more off-street parking in the Central Ninth area, or change the context instead of the Transit Context in the proposed ordinance.<sup>1</sup>

According to the Transportation Division, the Division is still a few months away from completing the final report and recommendations for the 900 South area on-street parking analysis. The Division also notes that the study is limited to the small sample size of on-street parking usage data collected in the Central Ninth, and Ninth and Ninth business districts, and management strategies that are supported by these communities in alleviating current on-street parking concerns. Division Director Jon Larsen said he would be available at the April 13 work session to answer questions the City Council may have.<sup>2</sup>

**Questions**: Based on available information, should the context for the Central Ninth area be changed, or should allowed off-street parking increased?

#### **Issues raised by Council Members**

At the February 9 briefing the City Council discussed a two-part idea included in the original City Council staff report:

- 1.) The potential for including in the ordinance language that would give developers with fairly immediate projects in the works a choice of starting the projects under the existing ordinance or under the proposed ordinance.
- 2.) Or setting a future date for the ordinance to take effect to give developers a choice to decide whether to start projects under the current or a future ordinance.

**Question:** Should one or the other of the ideas be included in the ordinance?

Council Member Darin Mano has proposed the following amendment to the proposed ordinance:

#### 21A.44.020.A

4. Exemptions or Reductions from Parking Requirements

The following shall be exempt from providing the minimum parking required by Table 21A.44.040-A: Minimum and Maximum Off-Street Parking, but shall comply with maximum parking allowed and location and design standards in Section 21A.44.060 if parking is provided:

a. Lots created prior to April 12,1995 that are less than five thousand (5,000) square feet in lot area, except those being used for single-family, two-family, and twin home dwelling uses; b. Expansions or enlargements that increase the square footage of usable floor area of an existing structure or parking requirements for the use by twenty-five percent (25%) or less, provided that existing off street parking and loading areas are not removed.

The following shall be required to provide fifty percent (50%) of the minimum parking required by Table 21A.44.040-A: Minimum and Maximum Off Street Parking, but shall comply with maximum parking allowed and location and design standards in Section 21A.44.060 if parking is provided:

a. Lots created prior to April 12,1995 that are greater than or equal to five thousand (5,000) square feet but less than ten thousand (10,000) square feet in lot area, except those being used for single-family, two-family, and twin home dwelling uses.<sup>3</sup>

According to the Council Member, "The reasoning is that small infill lots will have a difficult time being utilized under the new ordinance. In District 5 this occurs along Main Street, 1100 East, 2100 South, or 900

South streets. These are residential sized lots but in commercial zones. Residential sized lots will have a difficult time providing off-street parking, and those homes will become almost impossible to use. A lot of these are between 5,000 and 10,000 square feet so the 50 percent reduction will help.<sup>4</sup>

Here is the Planning Division's response to the proposal:

**Concern 1:** Small lots (5,000 – 10,000 square feet) along certain corridors (1100 East, Main, 900 South etc.) would have a difficult time providing parking if redeveloped.

**Summary of Proposed Solution from Council Member Mano:** Allow lots between 5,000-10,000 square feet to provide 50 percent of required minimum parking shown in table 21A.44.040.A.

#### **Feedback from Planning**

**Pros:** 

- Could help in redevelopment of underutilized properties without needing parcel combinations.
- Supports smaller scale development.
- Could provide more development opportunities with less land devoted to parking
- Could aid in encouraging more affordable housing.

#### Cons:

- Has not gone through a public input process.
- Combining with draft alternatives could result in reduction up to 90 ninety percent of minimum off-street parking requirements.
- Could add further strain to limited on-street parking.
- Could increase tension between surrounding neighborhoods as on-street parking demand increases.<sup>5</sup>

It should be noted that the Planning Division has expressed particular concern with how the proposed 50 percent reduction of required minimum parking for lots between 5,000 and 10,000 square feet interacts with the other allowed off-street parking reductions in the proposed ordinance, and if the reduction for lots between 5,000 and 10,000 square feet would be combined with other minimum parking reductions.<sup>6</sup>

Council Member Mano also has proposed the following amendment to the ordinance:

Include the <u>South Salt Lake State Street Corridor Overlay</u> in Street Table 21A.44.040-A: Minimum and Maximum Off-Street Parking Neighborhood Center Context so the table reads: RB, SNB, CB, CN, RMU-35, R-MU-45, SR-3, FB-UN1, FB-SE, <u>SSSC OVERLAY.7</u>

According to the Council Member, "The reasoning for adding the SSSC is that Ballpark/State Street is currently in the general context requiring the most parking. Nick Norris mentioned that he agrees and thinks that it will be resolved when the whole neighborhood is rezoned, but we all know that might take years. So adding the overlay into the context will be a good stop-gap."<sup>8</sup>

Here is the Planning Division's response:

**Concern 2**: The Ballpark area would be part of the General Context and limit development potential until it was rezoned at an unknown time.

**Summary of Proposed Solution from Council Member Mano:** Include South State Street Corridor (SSSC) Overlay in the Neighborhood Center Context until the Ballpark area is rezoned.

#### **Pros:**

• Supports transit along State Street.

- Could help resolve current situation of less than ideal zoning in Ballpark area.
- Quick solution to reduce parking requirements in SSSC area- rezoning is slow
- o Parking would be more in line with the desired development for the SSSC Overlay
- Could encourage redevelopment
- Could aid in encouraging more affordable housing

#### Cons:

- Has not gone through a public process.
- Could lead to spill over-parking in adjacent neighborhoods that are not accustomed to it.
- Would not help all Ballpark areas.
- $\circ~$  Uses an overlay to set parking standards where that is not done with other overlays. It is unknown what impacts this may have.<sup>9</sup>

#### General Comments pertaining to both proposed amendments:

- Proposed ordinance already eliminates need for lots under 5,000 square feet to provide parking.
- Proposed ordinance already includes parking alternatives (21A.44.050) which could be used to reduce parking requirements up to 40 percent.
- Neither of these potential changes were included in the draft ordinance, so the public has not had opportunity for comment.
- Direction for any additional analysis or case studies would need to come from the Council as a whole and be subject to available resources to complete.<sup>10</sup>

#### **Questions:**

- Does the City Council support the proposed amendment No. 1?
- Does the City Council support the proposed amendment No. 2?

#### **Issues in which the Planning Division is seeking Council direction**

The ordinance in the transmittal contains two sections that the Administration on reflection would like to amend. The first involves a different formula for bicycle parking for commercial and industrial land uses. The second involves a different calculation of vehicle loading spaces at multi-family housing.

According to the Administration, "The proposed method for calculating bicycle parking is based on use, context, and building size or residential unit count, which is the same method used to calculate vehicle parking. ... However, the required bike parking for commercial uses in the General Context area is low."<sup>11</sup> The Administration proposes changing bicycle parking space requirements in the General Context category from one per 20,000 square feet in commercial uses to one per 10,000 square feet. It also proposes for areas zoned for industrial uses to change from having no bicycle parking requirement to the following requirements:

- General Context 1 space per 15,000 square feet.
- Neighborhood Center Context 1 space per 8,000 square feet.
- Urban Center Context 1 space per 5,000 square feet.
- Transit Context 1 space per 3,000 square feet.<sup>12</sup>

The Administration has proposed the revised amendments "to be more consistent with city-wide goals related to air-quality and bike-friendliness."<sup>13</sup>

After receiving comments about the amount of proposed space for vehicle loading spaces, the Administration is recommending the following changes for loading berths in areas zoned for multi-family residential uses:

Instead of requiring one loading berth in buildings with 40 to 150 units per building; two loading spaces for buildings with 151 to 300 units per building; and one extra loading berth for every 200 units above 300 units,

the Administration recommends requiring one loading berth in buildings with 80 to 200 units, and an extra loading berth per 200 units for buildings with more than 200 units.<sup>14</sup>

#### **Question:** Does the City Council support the two changes recommended by the Planning Division?

During the February 16 work session briefing, Planning Director Nick Norris noted that under the current parking ordinance, property developers can reduce their off-street parking requirements to zero by meeting alternatives that allow reductions in off-street parking requirements.<sup>15</sup>

The proposed ordinance still would allow parking reductions but limit reductions to 40 percent of minimum parking requirements. According to the proposed ordinance, "The adjustments listed in Subsections 21A.44.050.B through 21A.44.050.G may be used in any combination, but shall not be combined to reduce the minimum required parking established in Table 21A.44.040-A, "Minimum and Maximum Off Street Parking", by more than forty percent (40%)."

However, the Planning Division also requested City Council direction on whether it has an opinion on whether alternatives to minimum off-street parking requirements have a priority, and if so, what is the priority? Two particular requirements appear to City Council staff to have drawn the most interest from the City Council involved proximity to fixed-rail transit, and multifamily affordable and senior housing. Here is the language in the proposed ordinance:

**C. Proximity to Fixed-Rail Transit:** Required parking for a development located within one-quarter mile (when measured radially in a straight line from the subject property line) of a fixed-rail transit station platform in the General Context, Neighborhood Center Context, and Urban Center Context areas may be reduced by up to twenty-five percent (25%). This shall not apply to single or two-family uses including: single-family (attached or detached), twin homes, or two-family.

**D. Affordable and Senior Housing (Multi-Family Structures):** The minimum number of required off street parking spaces for multi-family residential developments with at least ten (10) dwelling units may be reduced by twenty-five percent (25%) if the multi-family development has:

1. A minimum of twenty-five percent (25%) of the dwelling units are restricted to residents with no greater than sixty percent (60%) area median income (AMI) 87 for leased units; or

2. A minimum of thirty-five percent (35%) of the dwelling units are restricted to residents with no greater than eighty percent (80%) AMI for sale units; or

3. A minimum of seventy-five percent (75%) of the dwelling units are restricted to persons sixty-five (65) years of age or older. For a development that meets any of the scenarios above, an additional reduction of up to fifteen percent (15%) may be allowed when the development is located within one-quarter mile (when measured radially in a straight line from the subject property line) of a bus stop that is serviced by the same route at least every fifteen (15) minutes during daytime hours, Monday - Saturday.

Developers also can receive reductions in minimum parking requirements for the following:

- Participating in shared parking for two or more uses
- Providing parking for car pool and car share vehicles
- Providing valet parking
- Providing a parking study demonstrating different parking needs. (Please see attached section of proposed ordinance.)

#### **Questions:**

- Is the proposed 40 percent limit on minimum off-street parking reductions sufficient to achieve the City goals for the proposed ordinance, or should the City place a priority on ways minimum off-street parking can be reduced?
- Are the proposed minimum parking reductions for affordable housing sufficient, or should they be increased? (A City Council question.)

The final issue involves the tables below this text. During the February 16 work session there was discussion about the amount of parking in multifamily structures. Some of the discussion involved the amount of parking available in multifamily structures where mass transit was a significant presence in the four proposed

parking contexts. Planning Division Director Norris noted that Salt Lake City's current and proposed ordinances have maximum parking limits lower than many U.S. cities that are more "transit rich." However, he said he also was hesitant to start requiring parking in TSA core areas because they are the zones closest to transit.<sup>16</sup>

The **question** left at the briefing was: *What are appropriate maximum requirements for off-street parking in multi-family units?* The tables below show the maximum parking allowed in in the proposed ordinance.

| TABLE 21A.44.040-A: MINIMUM AND MAXIMUM OFF STREET PARKING: |   |   |   |  |                    |
|---|---|---|---|--|--------------------|
| DU = dwelling unit  | sq. ft. = square fee  | t   |   |  |                    |
|   | N   | linimum Parking R   | Requirement                             |  |                    |
|   | General<br>Context  | Neighborhood<br>Center Context                                  | Urban<br>Center<br>Context              |  | Maximum            |
| Land Use  | All zoning<br>districts not<br>listed in<br>another<br>context area | RB, SNB, CB,<br>CN, R-MU-35,<br>R-MU-45, SR-3,<br>FB-UN1, FB-SE | D-2, MU,<br>TSA-T,<br>CSHBD1.<br>CSHBD2 | D-1, D-3 D-4,<br>G-MU,<br>TSA-C, UI,<br>FB-UN2, FB-<br>UN3, FB-SC.<br>R-MU | Parking<br>Allowed |
|   |   | ·<br>1  |   |  | 1                  |
|   |   |   | Studio: No                              |  |                    |

| Studio and 1<br>bedrooms: 1<br>space per DU,<br>2+ bedrooms<br>1.25 space per<br>DU | Studio and 1+<br>bedrooms: 1<br>space per DU | Studio: No<br>Minimum 1<br>bedroom:<br>0.5 space<br>per DU<br>2+<br>bedrooms:<br>1 space per<br>DU |  | All Contexts:<br>Studio & 1<br>Bedroom: 2<br>spaces per DU<br>2+ bedrooms: 3<br>spaces per DU |
|---|--|--|--|---|
|---|--|--|--|---|

#### Information below this sentence has appeared in a previous Council staff report.

#### **ISSUE AT-A-GLANCE**

### Goal of the briefing: To review proposed amendments to the City's off-street parking regulations.

- $\circ$  The proposed ordinance is a rewrite of current ordinances regulating off-street parking.
- The proposed ordinance divides off-street parking into four "contexts" general, neighborhood center, urban center, and transit. (Please see table in *Additional Background and Information* section of this report, and attached map.) The contexts are intended to regulate off-street parking based on land-uses in those categories.

- $\circ$   $\,$  The proposed ordinance amends minimum and maximum allowable parking spaces in many areas.
- The primary goals of the revisions include "updating parking requirements to better reflect market demand and city objectives; simplifying how the ordinance reads and is administered; updating and simplifying technical requirements; and establishing a framework that allows the ordinance to be responsive to changing City dynamics," according to the Administration.<sup>17</sup>
- The Administration has proposed two amendments to the ordinance in the transmittal one regulating parking spaces for bicycles in areas zoned for commercial or industrial use; the other for loading berths for multi-family residential structures.
- The proposed rewrite includes a new parking standards manual as a guide to technical specifications (such as dimensional requirements) of the off-street parking regulations.

#### **POLICY QUESTIONS**

- 1. The proposed rewrite is significant. Should developers with fairly immediate projects in the works have a choice of starting the projects under the existing ordinance or under the proposed ordinance if the City Council adopts the revisions? Or, should the City Council set a future date for the ordinance to take effect to give developers a choice to decide whether to start projects under the current or a future ordinance, if it's adopted?
- 2. Are the proposed changes to increase required bicycle parking for industrial and commercial land uses and to change the ratio of vehicle loading spaces in multi-family buildings suggest by the Planning Division acceptable to the City Council?
- 3. What might be the effect on the parking revisions of future overlay zones that are under way or under study?
- 4. Is the "General Context" designation too broad to accommodate smaller land uses such as infill development, and too car oriented in areas with commercial and industrial uses?
- 5. The proposed ordinance includes a provision that parking areas with four or fewer vehicle parking spaces are not required to identify an accessible parking space, but if parking is provided, at least one parking space would have to comply with the ADA standard dimensions. Should all the parking spaces in that category comply with ADA standard dimensions, and should those dimensions be for vehicles that can carry a motorized wheelchair?

#### **ADDITIONAL & BACKGROUND INFORMATION**

Mayor Jacqueline Biskupski filed the petition to amend the off-street parking section of the City's zoning ordinance in September 2017. The Mayor filed the petition after the City advertised for and contracted with a company to research and then rewrite the off-street parking ordinance. The Administration's phase of the public process to rewrite the ordinance started in September 2017 and ended on January 8, 2020, with a public hearing held by the Salt Lake City Planning Commission. After the hearing the Commission unanimously adopted a motion to forward a positive recommendation to the City Council.

The stated purpose of the main revisions can be found in 21A.44.010: "This chapter is intended to require that new development and redevelopment projects provide off street parking and loading facilities in proportion to the parking, loading, and transportation demands of the buildings and land uses included in those projects. This chapter is also intended to help protect the public health, safety, and general welfare by:

A.) Avoiding and mitigating traffic congestion and reducing the financial burden on taxpayer funded roadways;B.) Providing necessary access for service and emergency vehicles;

C.) Providing for safe and convenient interaction between vehicles, bicycles, and pedestrians;

**D.)** Providing flexible methods of responding to the transportation and access demands of various land uses in different areas of the city;

**E.)** Reducing storm water runoff, reducing heat island effect from large expanses of pavement, improving water quality, and minimizing dust pollution;

**F.)** Establishing context-sensitive parking standards to reflect the current and future built environment of neighborhoods; and

**G.)** Avoiding and mitigating the adverse visual and environmental impacts of large concentrations of exposed parking,"

As indicated in the previous section, a main feature of the proposed revisions is to tailor off-street regulations to the land-use contexts -- general, neighborhood center, urban center, and transit. Here are brief descriptions of the four contexts:

**General Context** –includes zoning districts that tend to be more auto dependent and/or suburban in scale and parking needs. The context also applies broadly to all zoning districts that are not specifically listed in the other context areas. Areas that fall into the category are the 300 West commercial corridor, the Redwood Road commercial corridor, and other developments in zoning districts not identified in a specific context area in the ordinance's *Minimum and Maximum Off-Street Parking Table*.<sup>18</sup>

**Neighborhood Center**: The context includes areas with small- or moderate-scale shopping, gathering, or activity spaces, often within or adjacent to General Context areas, but that are not necessarily well served by transit. The category includes zoning districts with pedestrian-scale development patterns, building forms, and amenities. Areas that fall into the category are the Ninth and Ninth commercial node, the Fifteenth and Fifteenth commercial node, and other moderate scale commercial and mixed-use developments within the zoning districts identified in the *Minimum and Maximum Off-Street Parking Table*.<sup>19</sup>

**Urban Center:** The context includes zoning districts with dense, pedestrian-oriented development within more intensely developed urban centers. Parking demand in the context is higher than in the Transit Center Context, but lower than areas in the Neighborhood Center Context. Areas that fall into this category are the Sugar House Business District, areas adjacent to Downtown, and other developments that are within the zoning districts identified in the *Minimum and Maximum Off-Street Parking Table*.<sup>20</sup>

**Transit Context:** The context includes zoning districts that immediately surround mass-transit facilities and/or are in the Downtown core. These areas have the lowest parking demand and may be exempt from minimum parking requirements or be required to provide minimal off-street parking. Areas that fall into this category are the Central Business District, Central Ninth, the North Temple/400 South transit corridor, and other developments that are within the zoning districts identified in the *Minimum and Maximum Off-Street Parking Table*.<sup>21</sup>

Here are the specific zoning districts within each context area.

| FIU                               | posed Zoning Contex            |                       |                       |
|-----------------------------------|--------------------------------|-----------------------|-----------------------|
| General Context                   | Neighborhood Center<br>Context | Urban Center Context  | Transit Context       |
| All zoning districts not          | Residential Business           | D-2 Downtown          | D-1 Central Business  |
| listed in another<br>context area | District                       | Support District      | District              |
|                                   | Small Neighborhood             | Mixed Use District    | D-3 Downtown          |
|                                   | Business District              |                       | Warehouse/Residential |
|                                   |                                |                       | District              |
|                                   | Community Business             | TSA-T Urban           | D-4 Downtown          |
|                                   | District                       | Neighborhood Transit  | Secondary Business    |
|                                   |                                | Station Area District | District              |
|                                   | Neighborhood                   | Sugar House Business  | Gateway-Mixed Use     |
|                                   | Commercial District            | District 1            | District              |
|                                   | R-MU-35 Residential            | Sugar House Business  | TSA-C Urban Center    |
|                                   | Mixed Use District             | District 2            | Transit Station Area  |
|                                   |                                |                       | District              |
|                                   | R-MU-45 Residential            |                       | Urban Institutional   |
|                                   | Mixed Use District             |                       | District              |
|                                   | SR-3 Special                   |                       | Form Based Urban      |
|                                   | Development Pattern            |                       | Neighborhood 2        |
|                                   | Residential District           |                       | District              |
|                                   | Form Based Urban               |                       | Form Based Urban      |
|                                   | Neighborhood 1                 |                       | Neighborhood 3        |
|                                   | District                       |                       | District              |
|                                   | FB-SE Form Based               |                       | FB-SC Form Based      |
|                                   | Special Corridor               |                       | Special Corridor      |
|                                   | District                       |                       | District              |
|                                   |                                |                       | Residential Mixed Use |
|                                   |                                |                       | District              |

Besides the 300 West Street and Redwood Road commercial corridors, other zoning districts in the General Context category include areas zoned for single and two-family residential districts, mobile home park districts, manufacturing districts, research park districts, business park districts, airport district, institutional districts agricultural districts, public lands districts, and open space areas.

#### **Two Proposed Revisions**

The ordinance in the transmittal contains two sections that the Administration on reflection would like to amend. The first involves a different formula for bicycle parking for commercial and industrial land uses. The second involves a different calculation of vehicle loading spaces at multi-family housing.

According to the Administration, "The proposed method for calculating bicycle parking is based on use, context, and building size or residential unit count, which is the same method used to calculate vehicle parking. ... However, the required bike parking for commercial uses in the General Context area is low."<sup>22</sup> The Administration proposes changing bicycle parking space requirements in the General Context category from one per 20,000 square feet in commercial uses to one per 10,000 square feet. It also proposes for areas zoned for industrial uses to change from having no bicycle parking requirement to the following requirements:

- General Context 1 space per 15,000 square feet.
- Neighborhood Center Context 1 space per 8,000 square feet.

ΞĮ,

- Urban Center Context 1 space per 5,000 square feet.
- Transit Context 1 space per 3,000 square feet.<sup>23</sup>

The Administration has proposed the revised amendments "to be more consistent with city-wide goals related to air-quality and bike-friendliness."<sup>24</sup>

After receiving comments about the amount of proposed space for vehicle loading spaces, the Administration is recommending the following changes for loading berths in areas zoned for multi-family residential uses:

Instead of requiring one loading berth in buildings with 40 to 150 units per building; two loading spaces for buildings with 151 to 300 units per building; and one extra loading berth for every 200 units above 300 units, the Administration recommends requiring one loading berth in buildings with 80 to 200 units, and an extra loading berth per 200 units for buildings with more than 200 units.<sup>25</sup>

#### **Other Items**

The proposed revisions are extensive. Using the Administration's transmittal letter and Planning Division staff report to the Planning Commission, Council staff has taken some items that should be noted.

**Minimum and Maximum Parking Requirements** – The *Minimum and Maximum Off-Street Parking Table* lists numerous land uses. Specific minimum and maximum parking requirements can be found in section 21A.44.040.A (Page 61 of the proposed ordinance; Page 65 of the transmittal.)

**Exemptions from Parking Requirements** – According to the Administration, the current zoning code exempts nonresidential uses in buildings smaller than 1,000 square feet within commercial districts and the D-2 and D-3 zoning districts from having to provide parking. The exemption is now expanded to apply city-wide to all uses on lots (other than single-family or two-family dwellings) created prior to April 12, 1995, that are smaller than 5,000 square feet. The proposed change would add another level of flexibility for small property and business owners that would otherwise not be able to use or develop the lot due to parking constraints. However, any development that is exempt from providing parking, but that elects to provide parking, will be required to comply with all location and design standards adopted by the City.<sup>26</sup>

**Accessible Parking** – Parking areas with four (4) or fewer vehicle parking spaces are not required to identify an accessible parking space; however, if parking is provided, a minimum of one (1) parking space shall comply with the ADA standard dimensions.<sup>27</sup>

**Changes of Use** – Any change of use outside of the Urban Center Context area or Transit Center Context area (the largest portions affected by the proposed revisions) that would require an increase in the minimum number of off-street parking spaces by 10 or more spaces or by 25 percent or more spaces, would be required to provide additional parking in compliance with the parking regulations. However, older buildings (built prior to 1944) would not require additional parking to be provided for changes in use. The provision is intended to encourage adaptive reuse of older buildings.<sup>28</sup>

**Parking Calculations** – The current zoning ordinance assigns a "catch-all" minimum parking requirement of three (3) spaces per 1,000 square feet for "all other uses." The proposed section retains that minimum and adds a maximum parking allowed requirement of five (5) spaces per 1,000 square feet.

Two additional means have also been introduced by which parking requirements can be assigned to an unlisted use. The Planning Director now has the authority to assign a minimum or maximum number of offstreet parking spaces required for an unlisted use based on a listed use with similar operating characteristics, occupancy classification or other factors. The Director can also determine the parking and loading requirements for any use based on a parking study submitted by the applicant that demonstrates the anticipated demand for the proposed development.<sup>29</sup>

**Parking Garages** – According to the Administration, parking provided in structures such as parking garages is proposed to include maximum parking allowed. ... Well located and planned parking garages can provide shared parking solutions for multiple properties. ... The intent of the proposed provision is to encourage and facilitate parking solutions that serve multiple properties. In addition, "discussions with The Downtown Alliance also

indicated that national employers may insist on certain parking counts being provided for their employees. In this sense, parking garages can be a tool to incentivize employers to relocate downtown."<sup>30</sup>

**Shared Parking** – The current maximum distance allowed for shared parking areas of 500 feet has been proposed to increase between 600-1,200 feet, based on parking context and to reflect national trends and Salt Lake City's large block sizes. The proposed approach would allow mixed-use development the opportunity to reduce the minimum number of required parking spaces to better reflect the parking demands of a mixed-use development.<sup>31</sup>

<sup>3</sup> Email, Darin Mano, March 17, 2021.

- <sup>5</sup> Memorandum, Eric Daems, April 5, 2021.
- <sup>6</sup> Email, Nick Norris, April 8, 2021.
- <sup>7</sup> Email, Darin Mano.
- <sup>8</sup> Email, Darin Mano.
- <sup>9</sup> Email, Eric Daems.
- <sup>10</sup> Email, Eric Daems.
- <sup>11</sup> Administration transmittal letter, Page 2.
- <sup>12</sup> Administration transmittal letter, Page 3.
- <sup>13</sup> Administration transmittal letter, Page 2.
- <sup>14</sup> Administration transmittal letter, Page 3.
- <sup>15</sup> Videotape, Nick Norris, City Council work session, February 16, 2021, 1:45.
- <sup>16</sup> Videotape, Nick Norris, 1:45.
- <sup>17</sup> Administration transmittal letter, Eric Daems, November 2, 2020, Page 2.
- <sup>18</sup> *Planning Division Staff Report*, Eric Daems, January 8, 2020, Page 5.
- <sup>19</sup> *Planning Division Staff Report*, Page 5.
- <sup>20</sup> Planning Division Staff Report, Page 6.
- <sup>21</sup> *Planning Division Staff Report,* Page 6.
- <sup>22</sup> Administration transmittal letter, Page 2.
- <sup>23</sup> Administration transmittal letter, Page 3.
- <sup>24</sup> Administration transmittal letter, Page 2.
- <sup>25</sup> Administration transmittal letter, Page 3.
- <sup>26</sup> Planning Division Staff Report, Page 4.
- <sup>27</sup> Planning Division Staff Report, Page 8.
- <sup>28</sup> *Planning Division Staff Report,* Page 4.
- <sup>29</sup> Planning Division Staff Report, Page 4
- <sup>30</sup> Planning Division Staff Report, Page 7.
- <sup>31</sup> Planning Division Staff Report, Page 8.

<sup>&</sup>lt;sup>1</sup> Videotape, Nick Norris, City Council work session, February 16, 2021, 1:40.

<sup>&</sup>lt;sup>2</sup> Email, Jon Larson, April 5, 2021.

<sup>&</sup>lt;sup>4</sup> Email, Darin Mano.

#### Amended Ordinance

#### 21A.44.030: CALCULATION OF PARKING:

A. Generally:

1. All parking and loading requirements that are based on square footage shall be calculated on the basis of usable floor area of the subject use, unless otherwise specified in Table 21A.44.040-A, "Minimum and Maximum Off Street Parking".

2. Parking spaces shall not be counted more than once for required off-site, shared, and/or alternative parking plans, except where the development 58 complies with off-site, shared, and/or alternative parking standards.

3. Parking spaces designed or designated exclusively for motorcycles, scooters, and other two wheeled vehicles shall not count toward the number of minimum required or maximum allowed off street parking spaces.

4. Parking spaces intended for storage of business vehicles, such as fleet vehicles, delivery vehicles, or vehicles on display associated with sales or rental shall not count toward the number of minimum required or maximum allowed off street parking spaces unless otherwise stated in Table 21A.44.040-A, "Minimum and Maximum Off Street Parking".

5. Parking spaces designed or designated exclusively for recreational vehicles shall not count toward the number of minimum required or maximum allowed off street parking spaces.

6. When calculations of the number of required off street parking spaces for vehicles or bicycles result in a fractional number, any fraction of 0.5 or larger shall be rounded up to the next higher whole number. Calculations for more than one use in a project shall be calculated for each individual use and may be rounded individually and added, or added then rounded as determined by the applicant.

7. Lots containing more than one (1) use may provide parking and loading based on the shared parking calculations in Subsection 21A.44.050.B, "Shared Parking".

B. Unlisted Uses: For uses not listed in Table 21A.44.040-A, "Minimum and Maximum Off Street Parking" the planning director is authorized to do any of the following:

1. Apply the minimum or maximum off street parking space requirement specified in Table 21A.44.040-A, "Minimum and Maximum Off Street Parking", for the listed use that is deemed most similar to the proposed use as determined by the planning director based on operating characteristics, the most similar related occupancy classification, or other factors related to potential parking demand determined by the director.

2. Apply a minimum parking requirement of three (3) spaces per one thousand (1,000) square feet of usable floor area for the use and a maximum parking allowance of five (5) spaces per one thousand (1,000) square feet of useable floor area for the use.

3. Establish the minimum off street parking space and loading requirements based on a parking study prepared by the applicant according to Subsection 21A.44.050.F

21A.44.040: REQUIRED OFF STREET PARKING:

A. Minimum and Maximum Parking Spaces Required:

1. Unless otherwise provided in this code, each development or land use subject to this chapter pursuant to Section 21A.44.020 shall provide at least the minimum number, and shall not provide more than the maximum number, of off street parking spaces required by Table 21A.44.040-A, "Minimum and Maximum Off Street Parking".

2. A parking standard shown in Table 21A.44.040-A, "Minimum and Maximum Off Street Parking", is not an indication of whether the use is allowed or prohibited in the respective zoning district or context area. See Chapter 21A.33, "Land Use Tables" for allowed and prohibited uses.

3. The maximum parking limit does not apply to parking provided in parking garages, stacked or racked parking structures, or to off-site parking that complies with all other requirements of this title.

4. The maximum parking limit does not apply to properties in the M-1, M-2, BP, or Airport zoning districts that are located west of the centerline of Redwood Road.

5. If a conditional use is approved by the planning commission in accordance with Chapter 21A.54, "Conditional Uses", and the conditional use approval states a different parking requirement than that required by this Chapter 21A.44, and is determined necessary to mitigate a detrimental impact, then the parking requirement in the conditional use approval shall apply.

6. All uses with vehicle stacking and/or drive-through facilities shall comply with Section 21A.44.080, "Drive-Through Facilities and Vehicle Stacking Areas", in addition to the requirements of Table 21A.44.040-A, "Minimum and Maximum Off Street Parking".

7. All uses with outdoor sales, display, leasing, and/or auction areas shall also provide one-half (1/2) parking space and no more than two (2) parking spaces per one thousand (1,000) sq. ft. of outdoor sales, display, leasing, and/or auction area. This additional parking shall not count toward the maximum allowed per Table 21A.44.040-A, "Minimum and Maximum Off Street Parking", when a maximum is specified.

#### Context Approach:

Salt Lake City has a wide variety of development contexts that make any single approach to minimum and maximum parking requirements ineffective. The parking demand for a downtown area served by transit will be much lower than a downtown adjacent neighborhood or suburban shopping center. To ensure that minimum and maximum parking requirements reflect the built context (and future built context) of the area, we created four distinct "context areas", and then tailored minimum and maximum parking standards to each.

The Minimum and Maximum Off Street Parking Table below lists the specific zoning districts included in each context area. The following is a brief narrative introducing each context area:

1. General Context: This category includes the city's zoning districts that tend to be more autodependent and/or suburban in scale and parking needs. This context applies broadly to all of the zoning districts that are not specifically listed in the other context areas.

2. Neighborhood Center: This category includes areas with small- or moderate-scale shopping, gathering, or activity spaces, often within or adjacent to General Context areas, but that are not

necessarily well served by transit. This category includes zoning districts with pedestrian-scale development patterns, building forms, and amenities.

3. Urban Center: This category includes zoning districts with dense, pedestrian-oriented development within more intensely developed urban centers. The parking demand in this context is higher than in the Neighborhood Center Context, but lower than areas with good transit service.

4. Transit Context: This category includes those zoning districts that immediately surround mass-transit facilities and/or are in the downtown core. These areas have the lowest parking demand and may be exempt from minimum parking requirements or be required to provide minimal off street parking.

#### D. Bicycle Parking:

1. Applicability: The following regulations apply to all uses except for single family, two-family, and twin home residential uses and nonresidential uses having less than one thousand square feet (1,000 sq. ft.) of usable floor area.

2. Calculation of Minimum Required Bicycle Parking Spaces: The number of required bicycle spaces shall be based on the use within the defined parking contexts as shown in Table 21A.44.040-C, "Minimum Bicycle Parking Requirements", unless another city standard requires a different number of bicycle parking spaces for a specific use, in which case the use-specific bicycle parking standard shall apply.

3. Building Expansions or Changes of Use: Building expansions or changes of use that require additional vehicle parking spaces pursuant to Section

3. Building Expansions or Changes of Use: Building expansions or changes of use that require additional vehicle parking spaces pursuant to Section 84 21A.44.020 and Section 21A.44.040 shall provide additional bicycle parking spaces based on the calculations in Table 21A.44.040-C, "Minimum Bicycle Parking Requirements", for the entire use.

4. Secure/Enclosed Bicycle Parking: Each one (1) bicycle parking space that is within a secure/enclosed bicycle parking facility may be used to satisfy the requirement of two (2) required bicycle parking spaces.

5. Existing Public Bicycle Parking Facilities: Permanent public bicycle racks or bike corrals located within fifty feet (50') of the primary entrance to the principal building may be used to satisfy up to two (2) required bicycle parking spaces.

6. Accessory and Temporary Uses: No bicycle parking spaces are required for accessory or temporary uses.

21A.44.050: ALTERNATIVES TO MINIMUM AND MAXIMUM PARKING CALCULATIONS:

The amount of off street vehicle parking required pursuant to Table 21A.44.040-A, "Minimum and Maximum Off Street Parking", may be adjusted by the factors listed in this section. These adjustments may be applied as part of the calculation of parking requirements and do not require discretionary approval by the City.

A. Limitations on Adjustments to Minimum Required Parking: The adjustments listed in Subsections 21A.44.050.B through 21A.44.050.G may be used in any combination, but shall not be combined to

reduce the minimum required parking established in Table 21A.44.040-A, "Minimum and Maximum Off Street Parking", by more than forty percent (40%).

**B. Shared Parking:** 

1. Shared Parking for Two or More Uses:

a. Where two (2) or more uses listed in Table 21A.44.040-A, "Minimum and Maximum Off Street Parking", share a parking garage or parking lot that is located on one of the properties that is sharing parking, or is located within the maximum permitted distance of all of the properties sharing parking shown in Table 21A.44.060-B, "Maximum Distances for Off-Site Parking", the total minimum off street parking requirement for those uses may be reduced by the factors shown in Table 21A.44.050-A, "Shared Parking Reduction Factors".

b. The minimum number of off street parking spaces shall be the sum of the parking requirements for the uses divided by the factor shown in Table 21A.44.050-A, "Shared Parking Reduction Factors", for that combination of uses

Example: If a 5,000 square foot art gallery shared a parking lot with a 5,000 square foot retail goods establishment, and a 100 unit multi-family residential use in the Urban Center Context, the minimum off street parking required would be calculated as follows:

> Use 1: Art Gallery > 0.5 per 1,000 sq. ft. x (5,000 sq. ft.) = 3 parking spaces

> Use 2: Retail Goods Establishment > 1 per 1,000 sq. ft. x (5,000 sq. ft.) = 5 parking spaces

> Use 3: Multi-Family Residential

> 0 per studio unit x (20 studio units) = 0 parking spaces

> 0.5 per 1 bedroom unit x (36 1 bedroom units) = 18 parking spaces > 1 per 2+ bedroom units x (44 2+ bedroom units) = 44 parking spaces > 0+18+44 = 62 parking spaces

> Sum of two largest minimum parking requirements:

> 5 (retail goods establishment)+ 62 (multi-family) = 67 parking spaces

> Reduction Factor (two largest minimums):

) 67 ÷ 1.2 reduction factor = 55.8 or 56 parking spaces

> Add Remaining Minimum(s):

> 56 (retail & multi-family) + 3 (art gallery) = 59 parking spaces required

2. Documentation Required:

a. The owners of record involved in the joint use of shared parking shall submit written documentation of the continued availability of the shared parking arrangement to the Transportation Director for review.

b. The Director shall approve the shared parking arrangement if the Director determines that the documentation demonstrates the continued availability of the shared parking facility for a reasonable

period of time. No zoning or use approval shall be issued until the Director has approved the shared parking documentation.

c. If the shared parking arrangement is later terminated or modified and the Director determines that the termination or modification has resulted in traffic congestion, overflow parking in residential neighborhoods, or threats to pedestrian, bicycle, or vehicle safety, the property owners involved in the shared parking arrangement may be held in violation of this chapter.

C. Proximity to Fixed-Rail Transit: Required parking for a development located within one-quarter mile (when measured radially in a straight line from the subject property line) of a fixed-rail transit station platform in the General Context, Neighborhood Center Context, and Urban Center Context areas may be reduced by up to twenty-five percent (25%). This shall not apply to single or two-family uses including: single-family (attached or detached), twin homes, or two-family.

D. Affordable and Senior Housing (Multi-Family Structures): The minimum number of required off street parking spaces for multi-family residential developments with at least ten (10) dwelling units may be reduced by twenty-five percent (25%) if the multi-family development has:

1. A minimum of twenty-five percent (25%) of the dwelling units are restricted to residents with no greater than sixty percent (60%) area median income (AMI) 87 for leased units; or

2. A minimum of thirty-five percent (35%) of the dwelling units are restricted to residents with no greater than eighty percent (80%) AMI for sale units; or

3. A minimum of seventy-five percent (75%) of the dwelling units are restricted to persons sixty-five (65) years of age or older. For a development that meets any of the scenarios above, an additional reduction of up to fifteen percent (15%) may be allowed when the development is located within one-quarter mile (when measured radially in a straight line from the subject property line) of a bus stop that is serviced by the same route at least every fifteen (15) minutes during daytime hours, Monday - Saturday.

E. Car Pool and Carshare Parking:

1. For parking lots with one hundred (100) or more parking spaces, each off street parking space designated and signed for the exclusive use of a shared car pool vehicle shall count as three (3) spaces toward the satisfaction of minimum off street vehicle parking requirements.

2. For parking lots with one hundred (100) or more parking spaces, each off street parking space designated and signed for the exclusive use of a shared vanpool vehicle shall count as seven (7) spaces toward the satisfaction of minimum off street vehicle parking requirements.

3. For parking lots of any size, each off street parking space designated and signed for the exclusive use of a carshare vehicle shall count as four (4) spaces toward the satisfaction of minimum off street vehicle parking requirements.

F. Valet Parking Services: Modifications to minimum on-site parking spaces may occur on a one-to-one basis if off site valet parking is provided and:

1. The design of the valet parking does not cause customers who do not use the valet services to park off the premises or cause queuing in the right-of-way;

2. The availability of valet parking service is clearly posted outside the establishment and near the main entrance; and

3. The applicant provides adequate written assurances for the continued operation of the valet parking, and a written agreement to notify future owners and tenants of the property of the duty to continue to provide off-site valet parking.

G. Parking Study Demonstrating Different Parking Needs:

1. The transportation director, in consultation with the planning director, may authorize a change in the amount of off street parking spaces. The authorization shall be based on the applicant submitting a parking study that demonstrates a different off street parking demand for the proposed development, use, or combination of uses than calculated from Table 21A.44.040-A, "Minimum and Maximum Off Street Parking", and subject to the overall limits on parking adjustments in Subsection 21A.44.050.A above.

2. The transportation director and planning director shall determine whether the information and assumptions used in the study are reasonable and whether the study accurately reflects anticipated off street parking demand for the proposed development, use, or combination of uses.

3. Considerations for an alternative parking requirement (parking provided below the minimum required or exceeding the maximum allowed) shall be granted only if the following findings are determined:

a. That the proposed parking plan will satisfy the anticipated parking demand for the use;

b. That the proposed parking plan will be at least as effective in maintaining traffic circulation patterns, reducing the visibility of parking areas and facilities as would strict compliance with the otherwise applicable off street parking standards;

c. That the proposed parking plan does not have a materially adverse impact on adjacent or neighboring properties;

d. That the proposed parking plan includes mitigation strategies for any potential impact on adjacent or neighboring properties; and e. That the proposed alternative parking plan is consistent with applicable city plans and policies.



#### CITY COUNCIL TRANSMITTAL

9, 2020 07:39 MST)

Lisa Shaffer, Chief Administrative Officer

 Date Received:
 11/4/2020

 Date sent to Council:
 11/09/2020

**TO:** Salt Lake City Council Chris Wharton, Chair **DATE:** November 2, 2020

FROM: Blake Thomas, Director, Department of Community & Neighborhoods

**SUBJECT:** Petition PLNPCM2017-00753 – Off-Street Parking, Mobility, and Loading Zoning Text Amendments

STAFF CONTACT: Eric Daems, Senior Planner (801) 535-7236, eric.daems@slcgov.com

**DOCUMENT TYPE:** Ordinance

**RECOMMENDATION:** The City Council adopt the proposed parking modifications including the complete re-write of Chapter 21A.44 and all associated ordinance language as has been recommended by the Planning Commission.

**BUDGET IMPACT:** None

**BACKGROUND/DISCUSSION:** As transportation and land uses change over time, the demand for parking changes. Cities frequently struggle to strike a balance between too much parking and inadequate parking. Parking requirements that are too high can waste land, increase development costs, lead to demolition of structures to meet parking requirements, increase stormwater runoff, compromise water quality, and discourage pedestrian activity. Parking requirements that are too low may lead to increased traffic congestion, difficulty leasing or selling property, and spillover parking onto adjacent residential streets.

Beginning in June 2017, the Planning Division started working with consulting firm Clarion and Associates to perform a comprehensive review and update of Chapter 21A.44 Off Street Parking, Mobility, and Loading and associated sections of the zoning ordinance. The provisions reviewed determine the parking regulations in all areas of the City, but do not include regulations for onstreet parking. The process included internal meetings with City divisions most closely involved with the parking chapter and a thorough public engagement plan that is outlined in Attachment G of the Staff Report (Exhibit 4b). Following the completion of the work of the consultant, Planning Staff worked to address commentary received, finish the public engagement efforts, and to produce a fully revised parking ordinance.

Primary goals of the rewrite include updating parking requirements to better reflect market demand and city objectives, simplifying how the ordinance reads and is administered, updating and simplifying technical requirements, and establishing a framework that allows the ordinance to be responsive to changing City dynamics.

The Planning Commission Staff Report in Exhibit 4b provides a comprehensive overview and detailed analysis of the proposed zoning text amendments.

Additional Considerations: Since the time when the public hearing was held, Planning Staff has identified several items that may warrant additional consideration from the City Council.

**Bicycle Parking:** The current parking ordinance bases bicycle parking standards on vehicle parking stalls provided. The trouble with this approach is that, as reductions to parking are granted through various alternatives, required bicycle parking is also reduced. The approach was creating reduced bicycle parking when it was most needed. The proposed method for calculating bicycle parking is based on use, context, and building size or residential unit count, which is the same method used to calculate vehicle parking. The basic table is shown below:

| Table 21A.44.040-C: Minimum Bicycle Parking Requirements*         (Calculation of Bicyle Parking Spaces to be Provided per Residential Unit or Based on Usable Floor Area) |   |   |                                      |   |  |
|--|---|---|--------------------------------------|---|--|
|  | General<br>Context  | Neighborhood<br>Center Context                                  | Urban Center<br>Context              | Transit<br>Context  |  |
| Use  | All zoning districts<br>not listed in another<br>context area | RB, SNB, CB, CN,<br>R-MU-35,<br>R-MU-45, SR-3,<br>FB-UN1, FB-SE | D-2, MU, TSA-T,<br>CSHBD1,<br>CSHBD2 | D-1, D-3, D-4, G-MU,<br>TSA-C, UI, FB-UN2,<br>FB-UN3, FB-SC, R-<br>MU |  |
| Residential Uses   | 1 per 5 units   | 1 per 4 units   | 1 per 3 units                        | 1 per 2 units   |  |
| Public, Institutional,<br>and Civic Uses   | 1 per 10,000 sq. ft.  | 1 per 5,000 sq. ft.   | 1 per 5,000 sq. ft.                  | 1 per 3,000 sq. ft.   |  |
| Commercial Uses  | 1 per 20,000 sq. ft.  | 1 per 5,000 sq. ft  | 1 per 4,000 sq. ft.                  | 1 per 2,000 sq. ft.   |  |
| Industrial Uses  | No requirement  | No requirement  | No requirement                       | No Requirement  |  |
|  | -   | per of bicycle parking space<br>er, with one-half counted a     |                                      |   |  |

The table reflects progressive and generally increased bicycle parking requirements for most uses in most of the context areas; however, the required bike parking for commercial uses in the General Context area is low (1 per 20,000 sq. ft.) and no minimum bicycle parking is required for industrial uses in all context areas. The original reasoning behind this was that these uses in these areas may not generate as much bicycle traffic, so bicycle parking would be provided by the developer/business owner on an as-needed basis. In order to be more consistent with city-wide goals related to air-quality and bike-friendliness, the City Council may want to consider increasing the minimum required bicycle parking for industrial uses. Planning Staff recommends the table be revised as follows:

#### Table 21A.44.040-A: Minimum Bicycle Parking Requirements\*

(Calculation of Bicycle Parking Spaces to be Provided per Residential Unit or Based on Usable Floor Area)

|   | General<br>Context  | Neighborhood<br>Center Context                                  | Urban Center<br>Context              | Transit<br>Context  |
|---|---|---|--------------------------------------|---|
| Use   | All zoning districts<br>not listed in another<br>context area | RB, SNB, CB, CN,<br>R-MU-35,<br>R-MU-45, SR-3,<br>FB-UN1, FB-SE | D-2, MU, TSA-T,<br>CSHBD1,<br>CSHBD2 | D-1, D-3, D-4, G-MU,<br>TSA-C, UI, FB-UN2,<br>FB-UN3, FB-SC, R-<br>MU |
| Residential Uses  | 1 per 5 units   | 1 per 4 units   | 1 per 3 units                        | 1 per 2 units   |
| Public, Institutional,<br>and Civic Uses  | 1 per 10,000 sq. ft.  | 1 per 5,000 sq. ft.   | 1 per 5,000 sq. ft.                  | 1 per 3,000 sq. ft.   |
| Commercial Uses   | <mark>1 per 10,000 sq. ft.</mark>                             | 1 per 5,000 sq. ft  | 1 per 4,000 sq. ft.                  | 1 per 2,000 sq. ft.   |
| Industrial Uses   | <mark>1 per 15,000 sq. ft.</mark>                             | <mark>1 per 8,000 sq. ft.</mark>                                | <mark>1 per 5,000 sq. ft.</mark>     | <mark>1 per 3,000 sq. ft.</mark>                                      |
| *For all uses: In determining the minimum number of bicycle parking spaces required, fractional spaces are rounded to<br>the nearest whole number, with one-half counted as an additional space |   |   |                                      |   |
|   |   |   |                                      |   |

**Loading Berths:** Two of the attached letters (Exhibit 4e) present a concern with the proposed requirements for off street loading berths for multi-family residential uses. The current ordinance bases the requirement on building size (square feet) rather than unit count. The current requirement is 1 short berth for buildings between 100,,000-200,000 square feet and 1 additional berth for each 200,000 square feet. The 100,000 square foot starting point was placing a burden on the public right-of-way for smaller buildings that still had a high unit count. To that end, the new requirements were developed and are shown below:

|   | # of Dwelling Units<br>(Per Building) | Number and Size of<br>Berths |
|---|---------------------------------------|------------------------------|
| Multi- Family Residential <sup>86</sup> | 40-150                                | 1 short                      |
|   | 151-300                               | 2 short                      |
|   | Greater than 300                      | 1 additional short per       |
|   |                                       | 200 units                    |

These standards are based off similar size cities with newer parking ordinances. However, after re-examining it, Planning Staff agrees that these may be too demanding and may require too much space to be dedicated to loading berths and therefore inhibit City housing and development goals. The City Council may want to consider a higher threshold for requiring the initial or additional loading berths. Planning Staff recommends the table be revised as follows:

|   | # of Dwelling Units<br>(Per Building) | Number and Size of<br>Berths                     |
|---|---------------------------------------|--|
| Multi- Family Residential <sup>86</sup> | <mark>80-200</mark>                   | <mark>1 short</mark>                             |
|   | Greater than 200                      | <mark>1 additional short per</mark><br>200 units |

**PUBLIC PROCESS:** Development of the proposed Parking Ordinance and associated amendments was the result of a robust community engagement process that involved targeted stakeholders as well as the general public through numerous engagement activities. Attachment G in the Planning Commission Staff Report (Exhibit 4b) provides a summary of the public engagement activities that were conducted throughout the ordinance revision process.

The Planning Commission held a public hearing on January 8, 2020. Five people spoke at the public hearing with varying level of support or concern to the proposed ordinance amendments. A summary of those concerns has been included in this memo (Exhibit 4c). The Planning Commission voted unanimously to forward a positive recommendation the City Council to adopt the Chapter 21A.44 Off Street Parking and associated zoning text amendments.

Since the Public Hearing, Planning Staff has received six letters from the public in regard to the proposed amendments. Two of the letters reflect comments made during the Public Hearing for the Planning Commission. All of the letters have been included in this memo (Exhibit 4e).

#### **EXHIBITS:**

- 1. Project Chronology
- 2. Notice of City Council Hearing
- 3. Planning Commission- January 8, 2020
  - a. Agenda Notice
  - b. Staff Report
  - c. Agenda & Minutes
  - d. Staff Presentation Slides
  - e. Additional Public Comments Received
- 4. Original Petition

#### SALT LAKE CITY ORDINANCE No. \_\_\_\_\_ of 202\_

# (An ordinance amending various sections of the Salt Lake City Code pertaining to off street parking regulations)

An ordinance amending various sections of the *Salt Lake City Code* pursuant to Petition No. PLNPCM2017-00753 pertaining to off street parking regulations.

WHEREAS, the Salt Lake City Planning Commission held a public hearing on January 8, 2020 to consider a petition submitted by then-Mayor Jacqueline Biskupski ("Applicant")
(Petition No. PLNPCM2017-00753) to amend portions of Chapters 18.80 (Buildings and Construction: Parking Lot Construction); 20.56 (Subdivisions and Condominiums:
Condominiums); 21A.24 (Zoning: Residential Districts); 21A.26 (Zoning: Commercial Districts); 21A.30 (Zoning: Downtown Districts); 21A.31 (Zoning: Gateway Districts); 21A.32 (Zoning: Special Purpose Districts); 21A.36 (Zoning: General Provisions); 21A.37 (Zoning: Design Standards); 21A.38 (Zoning: Nonconforming Uses and Noncomplying Structures); 21A.40 (Zoning: Accessory Uses, Buildings and Structures); 21A.44 (Zoning: Off Street Parking, Mobility and Loading); 21A.52 (Zoning: Special Exceptions); 21A.60 (Zoning: List of Terms); and 21A.62 (Zoning: Definitions) of the *Salt Lake City Code* to modify regulations pertaining to off street parking; and

WHEREAS, at its January 8, 2020 meeting, the planning commission voted in favor of transmitting a positive recommendation to the Salt Lake City Council on said petition; and

WHEREAS, after a public hearing on this matter the city council has determined that adopting this ordinance is in the city's best interests.

NOW, THEREFORE, be it ordained by the City Council of Salt Lake City, Utah:

1

#### SECTION 1. <u>Amending the text of Salt Lake City Code Section 18.80.020</u>. That Section

18.80.080 of the Salt Lake City Code (Buildings and Construction: Parking Lot Construction:

Permit; Required for Construction; Issuance Conditions) shall be, and hereby is amended to read

as follows:

## **18.80.020: PERMIT; REQUIRED FOR CONSTRUCTION; ISSUANCE CONDITIONS:**

No parking lot or parking area shall be constructed without first obtaining a permit authorizing such construction. No permit shall be issued without first securing the recommendations of the city transportation engineer and no permit shall be issued until the applicant has complied with the provisions of this chapter.

#### SECTION 2. Amending the text of Salt Lake City Code Subsection 20.56.060.B. That

Subsection 20.56.060.B of the Salt Lake City Code (Subdivisions and Condominiums:

Condominiums: Condominium Conversion Process: Planning Official Duties and Responsibility)

shall be, and hereby is amended to read as follows:

- B. Planning Official Duties and Responsibility:
  - 1. Coordination of Review: The planning official shall review the application material submitted for accuracy and completeness and transmit the submittal to pertinent departments for review and comment.
  - 2. Consistent with State Law: The planning official shall review the application and related documents to determine compliance with requirements of the Utah Condominium Ownership Act, Title 57, Chapter 7 of the Utah Code, and applicable provisions of this chapter.
  - 3. Previous Conditions: The planning official shall review applicable conditions on the use or building imposed by ordinances, variances, and conditional uses.
  - 4. Site Improvements: The planning official shall review the proposed building and site plans and shall have the authority to require additional improvements to be made to the existing site including, but not limited to, landscaping, exterior repairs, and improvements to common areas. This review shall include an analysis of the parking, including internal circulation issues, such as surfacing and control curbs. The analysis shall also include the number of existing parking stalls, noting any deviation from current standards. Based upon this information, the planning official may require

construction of additional parking stalls on the site, or may require reasonable alternative parking solutions as outlined in Section 21A.44.050 "Alternatives to Minimum and Maximum Parking Calculations", of this code. Any additional parking developed on site or alternative parking solutions may not increase the parking impacts on neighboring properties, and will not develop existing common areas used as open space or green space. Additionally, any remodeling proposal which increases the number of bedrooms would require compliance with existing parking requirements. The total number of parking stalls available to the owners of the project shall be disclosed on the condominium plat.

SECTION 3. <u>Amending the text of Salt Lake City Code Subsection 21A.24.164.H</u>. That Subsection 21A.24.164.H of the Salt Lake City Code (Zoning: Residential Districts: R-MU-35 Residential/Mixed Use District: Parking Structures) shall be, and hereby is **DELETED**.

SECTION 4. <u>Amending the text of Salt Lake City Code Subsection 21A.24.168.H</u>. That

Subsection 21A.24.168.H of the Salt Lake City Code (Zoning: Residential Districts: R-MU-45

Residential/Mixed Use District: Parking Structures) shall be, and hereby is DELETED.

SECTION 5. <u>Amending the text of Salt Lake City Code</u> Subsection 21A.24.170.E. That Subsection 21A.24.170.E of the Salt Lake City Code (Zoning: Residential Districts: R-MU Residential/Mixed Use District: Parking Structures) shall be, and hereby is amended to read as follows:

- E. Minimum Yard Requirements:
  - 1. Single-Family Detached Dwellings:
    - a. Front Yard: Fifteen feet (15').
    - b. Corner Side Yard: Ten feet (10').
    - c. Interior Side Yard:
      - (1) Corner lots: Four feet (4').

(2) Interior lots: Four feet (4') on one side and ten feet (10') on the other.

- d. Rear Yard: Twenty five percent (25%) of the lot depth, but need not be more than twenty feet (20').
- 2. Single-Family Attached, Two-Family and Twin Home Dwellings:
  - a. Front Yard: Fifteen feet (15').
  - b. Corner Side Yard: Ten feet (10').
  - c. Interior Side Yard:
    - (1) Single-family attached: No yard is required, however if one is provided it shall not be less than four feet (4').
    - (2) Two-family:
      - (A) Interior lot: Four feet (4') on one side and ten feet (10') on the other.
      - (B) Corner lot: Four feet (4').
    - (3) Twin home: No yard is required along one side lot line. A ten foot (10') yard is required on the other.
  - d. Rear Yard: Twenty five percent (25%) of lot depth or twenty five feet (25'), whichever is less.
- 3. Multi-Family Dwellings and Any Other Residential Uses:
  - a. Front Yard: No setback is required.
  - b. Corner Side Yard: No setback is required.
  - c. Interior Side Yard: No setback is required.
  - d. Rear Yard: Twenty five percent (25%) of lot depth, but need not exceed thirty feet (30').
- 4. Nonresidential Development:
  - a. Front Yard: No setback is required.
  - b. Corner Side Yard: No setback is required.
  - c. Interior Side Yard: No setback is required.

- d. Rear Yard: Twenty five percent (25%) of lot depth, but need not exceed thirty feet (30').
- 5. Existing Lots: Lots legally existing on the effective date hereof, April 12, 1995, shall be considered legal conforming lots.
- 6. Minimum Lot Area Exemptions: For multiple-unit residential uses, nonresidential and mixed uses, no minimum lot area is required. In addition, no front, corner side or interior side yards or landscaped setbacks are required; except where interior side yards are provided, they shall not be less than four feet (4').
- 7. Existing Buildings: For buildings legally existing on the effective date hereof, required yards shall be no greater than the established setback line.
- 8. Maximum Setback: For single-family, two-family, and twin home dwellings, at least twenty five percent (25%) of the building facade must be located within twenty five feet (25') of the front lot line. For all other uses, at least twenty five percent (25%) of the building facade must be located within fifteen feet (15') of the front lot line. Exceptions to this requirement may be authorized as design review, subject to the requirements of Chapter 21A.59 of this title, and the review and approval of the planning commission. The planning director, in consultation with the transportation director, may modify this requirement if the adjacent public sidewalk is substandard and the resulting modification to the setback results in a more efficient public sidewalk. The planning director may waive this requirement for any addition, expansion, or intensification, which increases the floor area or parking requirement by less than fifty percent (50%) if the planning director finds the following:
  - a. The architecture of the addition is compatible with the architecture of the original structure or the surrounding architecture.
  - b. The addition is not part of a series of incremental additions intended to subvert the intent of the ordinance.

Appeal of administrative decision is to the planning commission.

SECTION 6. Amending the text of Salt Lake City Code Subsection 21A.26.020.F. That

Subsection 21A.26.020.F of the Salt Lake City Code (Zoning: Commercial Districts: CN

Neighborhood Commercial District: Minimum Yard Requirements) shall be, and hereby is

amended to read as follows:

F. Minimum Yard Requirements:

- 1. Front or Corner Side Yard: A fifteen foot (15') minimum front or corner side yard shall be required. Exceptions to this requirement may be authorized as design review, subject to the requirements of Chapter 21A.59 of this title, and the review and approval of the planning commission.
- 2. Interior Side Yard: None required.
- 3. Rear Yard: Ten feet (10').
- 4. Buffer Yards: Any lot abutting a lot in a Residential District shall conform to the buffer yard requirements of Chapter 21A.48 of this title.
- 5. Accessory Buildings and Structures in Yards: Accessory buildings and structures may be located in a required yard subject to Section 21A.36.020, Table 21A.36.020.B of this title.
- 6. Maximum Setback: A maximum setback is required for at least sixty five percent (65%) of the building facade. The maximum setback is twenty five feet (25'). Exceptions to this requirement may be authorized through the design review process, subject to the requirements of Chapter 21A.59 of this title, and the review and approval of the planning commission. The planning director, in consultation with the transportation director, may modify this requirement if the adjacent public sidewalk is substandard and the resulting modification to the setback results in a more efficient public sidewalk. The planning director may waive this requirement for any addition, expansion, or intensification, which increases the floor area or parking requirement by less than fifty percent (50%) if the planning director finds the following:
  - a. The architecture of the addition is compatible with the architecture of the original structure or the surrounding architecture.
  - b. The addition is not part of a series of incremental additions intended to subvert the intent of the ordinance.

Appeal of administrative decision is to the planning commission.

SECTION 7. Amending the text of Salt Lake City Code Subsection 21A.26.025.F. That

Subsection 21A.26.025.F of the Salt Lake City Code (Zoning: Commercial Districts: SNB Small

Neighborhood Business District: Yard Requirements) shall be, and hereby is amended to read as

follows:

F. Yard Requirements:

- 1. Front and Corner Side Yard: Front and corner side yard setbacks shall be equal to the required yard areas of the abutting zoning district along the block face. When the property abuts more than one zone the more restrictive requirement shall apply.
- 2. Interior Side Yard: Interior side yard equal to the required yard areas of the abutting zoning district along the block face. When the property abuts more than one zone the more restrictive requirement shall apply.
- 3. Rear Yard: Rear yard setbacks shall be equal to the required yard areas of the abutting zoning district along the block face. When the property abuts more than one zoning district the more restrictive requirement shall apply.
- 4. Buffer Yards: Any lot abutting a lot in a Residential District shall conform to the buffer yard requirements of Chapter 21A.48, "Landscaping and Buffers", of this title.
- Accessory Buildings and Structures in Yards: Accessory buildings and structures may be located in a required yard subject to Section 21A.36.020, Table 21A.36.020.B, "Obstructions in Required Yards", of this title.

SECTION 8. Amending the text of Salt Lake City Code Subsection 21A.26.030.F. That

Subsection 21A.26.030.F of the Salt Lake City Code (Zoning: Commercial Districts: CB

Community Business District: Minimum Yard Requirements) shall be, and hereby is amended to

read as follows:

- F. Minimum Yard Requirements:
  - 1. Front or Corner Side Yard: No minimum yard is required. If a front yard is provided, it shall comply with all provisions of this title applicable to front or corner side yards, including landscaping, fencing, and obstructions.
  - 2. Interior Side Yard: None required.
  - 3. Rear Yard: Ten feet (10').
  - 4. Buffer Yards: Any lot abutting a lot in a Residential District shall conform to the buffer yard requirements of Chapter 21A.48 of this title.
  - 5. Accessory Buildings and Structures in Yards: Accessory buildings and structures may be located in a required yard subject to Section 21A.36.020, Table 21A.36.020B of this title.

- 6. Maximum Setback: A maximum setback is required for at least seventy five percent (75%) of the building facade. The maximum setback is fifteen feet (15'). Exceptions to this requirement may be authorized through the design review process, subject to the requirements of Chapter 21A.59 of this title, and the review and approval of the planning commission. The planning director, in consultation with the transportation director, may modify this requirement if the adjacent public sidewalk is substandard and the resulting modification to the setback results in a more efficient public sidewalk. The planning director may waive this requirement for any addition, expansion, or intensification, which increases the floor area or parking requirement by less than fifty percent (50%) if the planning director finds the following:
  - a. The architecture of the addition is compatible with the architecture of the original structure or the surrounding architecture.
  - b. The addition is not part of a series of incremental additions intended to subvert the intent of the ordinance.

Appeal of administrative decision is to the planning commission.

#### SECTION 9. <u>Amending the text of Salt Lake City Code Section 21A.26.078</u>. That

Section 21A.26.078 of the Salt Lake City Code (Zoning: Commercial Districts: TSA Transit

Station Area District) shall be, and hereby is amended to read as follows:

#### 21A.26.078: TSA TRANSIT STATION AREA DISTRICT:

- A. Purpose Statement: The purpose of the TSA Transit Station Area District is to provide an environment for efficient and attractive transit and pedestrian oriented commercial, residential and mixed use development around transit stations. Redevelopment, infill development and increased development on underutilized parcels should include uses that allow them to function as part of a walkable, mixed use district. Existing uses that are complementary to the district, and economically and physically viable, should be integrated into the form and function of a compact, mixed use pedestrian oriented neighborhood. Each transit station is categorized into a station type. These typologies are used to establish appropriate zoning regulations for similar station areas. Each station area will typically have two (2) subsections: the core area and the transition area. Due to the nature of the area around specific stations, the restrictions of overlay zoning districts, and the neighborhood vision, not all station areas are required to have a core area and a transition area.
  - 1. Core Area: The purpose of the core area is to provide areas for comparatively intense land development with a mix of land uses incorporating the principles of sustainable, transit oriented development and to enhance the area closest to a transit station as a

lively, people oriented place. The core area may mix ground floor retail, office, commercial and residential space in order to activate the public realm.

- 2. Transition Area: The purpose of the transition area is to provide areas for a moderate level of land development intensity that incorporates the principles of sustainable transit oriented development. The transition area is intended to provide an important support base to the core area and transit ridership as well as buffer surrounding neighborhoods from the intensity of the core area. These areas reinforce the viability of the core area and provide opportunities for a range of housing types at different densities. Transition areas typically serve the surrounding neighborhood and include a broad range of building forms that house a mix of compatible land uses. Commercial uses may include office, retail, restaurant and other commercial land uses that are necessary to create mixed use neighborhoods.
- B. Station Area Types: A station area typology is the use of characteristics, such as building types, mix of land use, transit service and street network to create generalizations about an area that can be used to define a common vision for development of a transit station area. Each typology recognizes the important difference among places and destinations and takes into account the local context of a station and its surroundings. Refer to the official Salt Lake City zoning map to determine the zoning of the land within each station area.
  - 1. Urban Center Station (TSA-UC): An urban center station contains the highest relative intensity level and mix of uses. The type of station area is meant to support downtown Salt Lake and not compete with it in terms of building scale and use.
  - 2. Urban Neighborhood Station (TSA-UN): An evolving and flexible development pattern defines an urban neighborhood station area. Urban neighborhoods consist of multilevel buildings that are generally lower scale than what is found in the urban center station area. The desired mix of uses would include ground floor commercial or office uses with the intent of creating a lively, active, and safe streetscape.
  - 3. Mixed Use Employment Center Station (TSA-MUEC): A mixed use employment station is an area with a high concentration of jobs that attract people from the entire region. Buildings are often large scale in nature and may have large footprints. Land uses that support the employment centers such as retail sales and service and restaurants are located throughout the station area and should occupy ground floor space in multi-story buildings oriented to the pedestrian and transit user. A mix of housing types and sizes are appropriate to provide employees with the choice to live close to where they work. Building types should trend toward more flexible building types over time. Connectivity for all modes of travel is important due to the limited street network.
  - 4. Special Purpose Station (TSA-SP): The special purpose station is typically centered on a specific land use or large scale regional activity. These areas are generally served by a mix of transit options. Land uses such as restaurants and retail support the

dominant land use and attract people to the area. A mix of housing types and sizes are appropriate in certain situations. Future development should be aimed at increasing the overall intensity and frequency of use in the station area by adding a mix of uses that can be arranged and designed to be compatible with the primary use.

- C. Review Process: The review process for all new development and redevelopment within the Transit Station Area Zoning District is based on the development score which is generated by the "Transit Station Area Development Guidelines" hereby adopted by reference.
  - 1. The following types of development are required to go through this review process:
    - a. Any addition of one thousand (1,000) square feet or more that extend a street facing building facade or are located to the side of a building and are visible from a public space; or
    - b. Additions that increase the height of an existing building or change the existing roofline;
    - c. Additions to the rear of buildings that are not adjacent to a public street, trail or other public space are not required to obtain a development score but must comply with all other applicable regulations. Signs, fences, accessory structures and any other structure or addition not listed in this section are not required to obtain a development score.
    - d. Single-family detached dwellings and two-family dwellings are not required to obtain a development score.
  - 2. Application process steps:
    - a. Presubmittal Conference: All applicants for development within the TSA Transit Station Area Zoning District are required to attend a presubmittal conference with the planning division. The purpose of the presubmittal conference is to notify the applicant of the goals of the station area plans, the standards in this section, and the review and approval process.
    - b. Development Review Application: After a presubmittal conference, the developer can submit a development review application. This application and all submittal requirements will be used to determine the development score. The application shall include a score sheet on which the development guidelines and their assigned values are indicated and two (2) checklists: one for the applicant's use and one for the planning division's use.
    - c. Public Noticing: A notice of application for a development review shall be provided in accordance with Chapter 21A.10 of this title.

- d. Application Review: Table 21A.26.078.C.2.d of this Subsection C summarizes the application review process. All applications shall be processed as follows:
  - (1) Tier 1 Planning Commission Review: If a project is assigned a score less than 125 points, the project can only be approved by the planning commission through the design review process in Chapter 21A.59 of this title. Once the applicant receives written notice of their score, they will be given thirty (30) days to notify the planning division of their intention to proceed with the project through the design review process or make necessary plan adjustments to increase their development score to the minimum level in order to go through an administrative review process.
  - (2) Tier 2 Administrative Review: The planning director has the authority to approve a project scoring 125 points or more without holding a public hearing. The project shall be allowed to go through the standard building permit process. A public hearing is not required because the project incorporates adequate development guidelines or development incentives to be deemed compliant with the vision for the station area.

### TABLE 21A.26.078.C.2.d APPLICATION REVIEW

| Development Score  | Review Process                            |  |
|--------------------|---|--|
| 0 - 124 points     | Planning commission design review process |  |
| 125 or more points | Administrative review                     |  |

- D. Development Score: The purpose of the development score is to allow flexibility for designers while implementing the city's vision of the applicable station area plans and the purpose of this zoning district. The development score measures the level of compatibility between a proposed project and the station area plan. A "station area plan" is a development, land use, urban design and place making policy document for the area around a specific transit station. The development score is based on the development guidelines and development incentives in the "Transit Station Area Development Guidelines" book, hereby adopted by reference. The "Transit Station Area Development Guidelines" shall be amended following the adopted procedures for zoning text amendments in Chapter 21A.50, "Amendments", of this title.
  - 1. Formulating the Score: The development score is formulated by calculating all of the development guideline values for a particular project. Each design guideline and incentive is given a value based on its importance. Some guidelines are considered more important and carry a higher value than others. All other applicable zoning regulations shall be complied with by all projects and are not calculated in the development score.

- Project Review: A development score shall be assigned to all projects within the TSA Transit Station Area District after a complete development review application is submitted. The planning director shall provide, in writing, a copy of the review checklist and explanation of the outcome of the score to the applicant within thirty (30) days of submitting a complete application.
- 3. Appeals: The development score may be appealed. All appeals of the development score are heard by the appeals hearing officer. In hearing the appeal, the appeals hearing officer shall hold a public hearing in accordance with Section 21A.10.030 of this title. In deciding the appeal, the appeals hearing officer shall base its decision on its interpretation of the development guidelines and the development score.
- 4. Expiration: No development score shall be valid for a period longer than one year unless a building permit has been issued or complete building plans have been submitted to the Division of Building Services.
- E. Development Standards:
  - 1. Application: The dimensional requirements of this section apply to all new buildings and developments as well as additions to existing buildings. Additions that bring the property closer to compliance are allowed. The following development standards apply to the core and transition areas of all station types.
  - 2. Building Height: The minimum and maximum building heights are found in Table 21A.26.078.E.2, "Building Height Regulations", of this Subsection E.2. The following exceptions apply:
    - a. The minimum building height applies to all structures that are adjacent to a public or private street. The building shall meet the minimum building height for at least fifty percent (50%) of the width of the street facing building wall.
    - b. Projects that achieve a development score that qualifies for administrative review are eligible for an increase in height. The increase shall be limited to one story of habitable space. The height of the additional story shall be equal to or less than the average height of the other stories in the building. This is in addition to the height authorized elsewhere in this title.

|      |            | Minimum Height <sup>1</sup> | Maximum Height |
|------|------------|-----------------------------|----------------|
| Urba | an center: |                             |                |
|      | Core       | 40'                         | 90'2           |
|      | Transition | 25'                         | 60'            |

#### TABLE 21A.26.078.E.2 BUILDING HEIGHT REGULATIONS

|                              |            | Minimum Height <sup>1</sup> | Maximum Height |
|------------------------------|------------|-----------------------------|----------------|
| Urban neighborhood:          |            |                             |                |
|                              | Core       | 25'                         | 75'            |
|                              | Transition | 0'                          | 50'            |
| Mixed use employment center: |            |                             |                |
|                              | Core       | 25'                         | 75'            |
|                              | Transition | 0'                          | 60'            |
| Special purpose:             |            |                             |                |
|                              | Core       | 25'                         | 75'            |
|                              | Transition | 0'                          | 60'            |

Notes:

1. Minimum building heights apply to those properties with frontage on the street where fixed rail transit is located.

2. Buildings with a roof that has at least 2 sloping planes may be allowed up to 105 feet. The slope of the plane must have a minimum slope of a 2 feet rise over a 12 foot run. The additional height may include habitable space. The sloping planes must be clearly visible and create a sloped roof shape. The sloping planes shall not be hidden by a parapet wall.

#### 3. Setbacks:

- a. General Standards for Front/Corner Side Yards:
  - (1) All portions of the yard not occupied by building, driveways, walkways or other similar features must be landscaped or include an active outdoor use, such as outdoor dining, plazas, courtyards or other similar outdoor use. See Subsection F of this section for specific front yard design requirements.
  - (2) Walls up to three feet (3') in height, patios and other similar elements intended to activate the sidewalk can be located to the property line.
  - (3) Awnings or canopies may be located within any portion of the yard and are not subject to the front or corner side yard restrictions in Subsection 21A.36.020.B, Table 21A.36.020.B of this title.
  - (4) Balconies may project up to two feet (2') into the required yards and are not subject to the front or corner side yard restrictions in Subsection 21A.36.020.B, Table 21A.36.020.B of this title.

- (5) All front and corner side yard standards in Table 21A.26.078.E.3.b of this Subsection E may be modified through the design review process of Chapter 21A.59 of this title, except that the front and corner side yard setback for 400 South shall not be reduced below the minimum.
- b. Table 21A.26.078.E.3.b Setback Standards:

TABLE 21A.26.078.E.3.b SETBACK STANDARDS

| Property<br>Frontage | Front/Corner<br>Side Yard Setback  | Interior<br>Side Yard   | Rear Yard |   |  |
|----------------------|--|---|-----------|---|--|
| 400 South            | Minimum: 10', and at least 50%<br>of the street facing building<br>facade must be built to the<br>minimum.   | setback is required when adjacer<br>to an OS, R-1, R-2, SR, RMF-30<br>RMF-35 or RMF-45 zoning<br>district. The minimum shall<br>increase 1' for every 1' increase<br>in building height above 25' and<br>is applied to the portion of the<br>building over 25' in height.<br>is<br>performed by the set of the |           |   |  |
|                      | Maximum setback: 20', but may<br>be increased if the additional<br>setback is used for plazas,<br>courtyards, or outdoor dining<br>areas.  |   |           | increase 1' for every 1' increas<br>in building height above 25' ar<br>is applied to the portion of the | ery 1' increase<br>t above 25' and<br>portion of the |
|                      | In locations where the sidewalk is<br>not a minimum of 10' wide,<br>additional sidewalk width shall be<br>installed by the developer so<br>there is a minimum width<br>sidewalk of 10'. This applies to<br>new buildings and to additions<br>that increase the gross building<br>square footage by more than<br>50%. This standard does not<br>require removal of existing<br>buildings or portions thereof. |   |           |   |  |
| North Temple         | Minimum: 5', and at least 50% of<br>the street facing building facade<br>must be built to the minimum.   |   |           |   |  |
|                      | Maximum: 15', but may be<br>increased if the additional setback<br>is used for plazas, courtyards, or<br>outdoor dining areas.   |   |           |   |  |
|                      | In locations where the sidewalk is not a minimum of 10' wide,  |   |           |   |  |

| Property<br>Frontage  | Front/Corner<br>Side Yard Setback  | Interior<br>Side Yard | Rear Yard |
|---|--|-----------------------|-----------|
|   | additional sidewalk width shall be<br>installed by the developer so<br>there is a minimum width<br>sidewalk of 10'. This applies to<br>new buildings and to additions<br>that increase the gross building<br>square footage by more than<br>50%. This standard does not<br>require removal of existing<br>buildings or portions thereof. |                       |           |
| 300 South, 500<br>South, 600 East   | Minimum: Equal to the average<br>setback of other principal<br>buildings on the same block<br>face.  |                       |           |
| Streets with right-<br>of-way width of<br>50' or less with R-<br>1, R-2, SR, RMF-<br>30, RMF-35 or<br>RMF-45 zoning<br>district on either<br>side of the street | Minimum: 25% of lot depth, up<br>to 25'.<br>For buildings taller than 25',<br>setback shall increase 2' for every<br>1' of building height above 25'<br>and is applied to the portion of<br>the building over 25' in height.   |                       |           |
| All other streets   | Minimum: None  |                       |           |
|   | At least 50% of the street facing<br>building facade shall be within 5'<br>of the front or corner side<br>property line.   |                       |           |

- c. Special Setback Provisions for Properties Adjacent to Jordan River: For properties that are adjacent to the Jordan River, the building setback from the Jordan River shall be fifty feet (50'), measured from the annual high water level as defined in Section 21A.34.130 of this title. For buildings over fifty feet (50') in height, the setback shall increase one foot (1') for every foot in height over fifty feet (50') up to a maximum of seventy five feet (75'). Portions of buildings over fifty feet (50') in height may be stepped back to comply with this standard.
- 4. Minimum Lot Area and Lot Width Requirements:

## TABLE 21A.26.078.E.4 MINIMUM LOT AREA AND LOT WIDTH STANDARDS

| Standard          | Required Dimension |
|-------------------|--------------------|
| Minimum lot area  | 2,500 square feet  |
| Minimum lot width | 40 feet            |

- a. The minimum lot area applies to all new subdivisions of land and shall not be used to calculate residential density.
- b. Any legally existing lot may be developed without having to comply with the minimum lot size or width requirements.
- c. Lots subdivided for single-family detached, single-family attached, and twofamily residential dwellings are exempt from minimum lot width requirements.
- d. Lots subdivided for single-family attached dwellings are exempt from minimum lot area provided that:
  - (1) Parking for units shall be rear loaded and accessed from a common drive shared by all units in a particular development;
  - (2) Driveway access shall connect to the public street in a maximum of two (2) locations; and
  - (3) No garages shall face the primary street and front yard parking shall be strictly prohibited.
- 5. Open Space Area: Open space areas shall be provided at a rate of one square foot for every ten (10) square feet of land area included in the development, up to five thousand (5,000) square feet for core areas, and up to two thousand five hundred (2,500) square feet for transition areas. Open space areas includes landscaped yards, patios, public plazas, pocket parks, courtyards, rooftop and terrace gardens and other similar types of open space area amenities. All required open space areas shall be accessible to the users of the building(s).
- 6. Circulation and Connectivity: Development within the station area shall be easily accessible from public spaces and provide safe and efficient options for all modes of travel. Circulation networks, whether public or private, require adequate street, pedestrian and bicycle connections to provide access to development. The internal circulation network shall be easily recognizable, formalized and interconnected.
  - a. All parking lots shall comply with the standards in Section 21A.44.020, "General Off Street Parking Regulations", of this title.

- b. Parking is prohibited between the street-facing building line and any front or corner side property line. This shall include any drive aisle that is not perpendicular to the front or corner side property line.
- c. Any new development shall provide a midblock walkway if a midblock walkway on the subject property has been identified in a master plan that has been adopted by the city. The following standards apply to the midblock walkway:
  - (1) The midblock walkway must be a minimum of ten feet (10') wide and include a minimum six foot (6') wide unobstructed path.
  - (2) The midblock walkway may be incorporated into the building provided it is open to the public. A sign shall be posted indicating that the public may use the walkway.
- 7. Accessory Structures: No accessory structure shall be located in a required front yard or between the primary building and a property line adjacent to a public street.
- F. Design Standards:
  - 1. Development shall comply with the design standards in Chapter 21A.37 of this title when applicable as specified in that chapter.
  - 2. All developments required to obtain a review score by Subsection C of this section shall comply with the following additional design standards. These specific standards may be modified through the design review in Chapter 21A.59 of this title if the modifications meet the intent of the specific design standard requested to be modified:
    - a. EIFS and Stucco Limitation: Use of Exterior Insulation and Finishing System (EIFS) or traditional stucco is not allowed as a building material on the ground floor of street facing building facades. Use of EIFS and stucco is allowed for up to ten percent (10%) of the upper level street facing facades.
    - b. Front and Corner Side Yard Design Requirements:
      - In yards greater than ten feet (10') in depth, one shade tree shall be planted for every thirty feet (30') of street frontage. For the purpose of this section, a shade tree is any tree that has a mature minimum tree canopy of thirty feet (30') and a mature height that is forty feet (40') or greater.
      - (2) At least fifty percent (50%) of the front or corner side yards shall be covered in live plant material. This can include raised planter boxes. This percentage can be reduced to thirty percent (30%) if the yard includes outdoor dining, patios, outdoor public space, or private yards for ground floor residential uses

that cover at least fifty percent (50%) of the provided front or corner side yard.

- (3) At least thirty percent (30%) of the front or corner side yard shall by occupied by outdoor dining areas, patios, outdoor public space, or private yards for ground floor residential uses.
- (4) Driveways necessary for vehicle access to the site are allowed regardless of compliance with the minimum percentages required by this subsection.
- c. Entry Feature Requirements: All required building entries shall include at least one of the following features:
  - An awning or canopy over the entrance that extends a minimum of five feet
     (5') from the street facing building facade;
  - (2) A recessed entrance that is recessed at least five feet (5') from the street facing facade;
  - (3) A covered porch that is at least five feet (5') in depth and at least forty (40) square feet in size; or
  - (4) A stoop that is at least two feet (2') above sidewalk level and that includes an awning or canopy that extends at least three feet (3') from the street facing building facade.
- d. Ground Floor Use Requirement For 400 South and North Temple Boulevard: When facing 400 South or North Temple Boulevard, the ground floor use area required by Chapter 21A.37 of this title shall be built to accommodate an allowed commercial, institutional, or public use. Live/work uses qualify as a commercial use for this subsection.
  - (1) Exception: Residential uses may be permitted within the required area in lieu of the required use, if the ground floor is designed so that it can be converted to an allowed commercial use in the future. To accommodate this conversion, the shell space of the ground floor shall be built to an occupancy standard required by the adopted building code that can accommodate conversion of the interior of the space to a future permitted commercial use.
  - (2) The following additional requirements shall apply to the ground floor space if used for residential uses:
    - (A) The shell space shall be at least twelve feet (12') in height;
    - (B) The street facing facade of each ground floor residential unit shall be at least sixty percent (60%) glass;

- (C) Each ground floor unit shall have a direct entrance from the sidewalk to the unit;
- (D) Each ground floor unit shall be ADA accessible; and
- (E) Each ground floor unit shall include a porch, patio, stoop or other entrance feature that is a minimum depth of at least five feet (5').
- G. Multiple Buildings on a Single Parcel: Multiple principal buildings on a single parcel are permitted provided each principal building meets the requirements of this chapter and each principal building obtained a separate development score. New principal buildings can be located toward the rear of a parcel provided there is an existing or additional new principal building that complies with the front yard building setbacks. If one principal building receives a development score lower than other principal buildings on the site, the project shall be processed based on the lowest development score obtained. Multiple single-family detached dwellings and two-family dwellings may be located on one lot and are not required to obtain a development score.
- H. Conflicting Regulations: In cases where the regulations of this section conflict with another section of this zoning ordinance, this section shall take precedence except in situations where the conflict is related to the use of the property, in which case the more restrictive regulation takes precedence. In station areas within an overlay district, the overlay district shall take precedence.
- I. Developments Over Five Acres:
  - 1. Intent: Large scale developments have the potential to function as a self-contained mixed use neighborhood and could have both positive and negative impacts on nearby properties. All developments over five (5) acres in size shall be designed and planned to include a series of blocks and a network of public or private streets that connects to the existing public streets in the area and to adjacent development and neighborhoods. Buildings should be oriented to this street network. Regulating block size is necessary to provide development sites that are oriented to the pedestrian while accommodating other modes of transportation. A street network is required to ensure adequate circulation for pedestrians, bicycles, automobiles and service vehicles through the site, to adjacent sites and the public streets.
  - 2. Application: These standards are in addition to all other applicable standards. In situations where the standards in this section conflict with a standard in another section, the standard in this section shall take precedence. A separate development score is required for each new principal building in a development over five (5) acres.
    - a. Block Layout: The intent of regulating block size and dimension is to create a development pattern where all principal buildings have their primary facades facing a street, whether public or private. All developments over five (5) acres in size shall be designed to include a series of blocks based on the standards below:

- (1) The maximum perimeter dimension of any block shall be one thousand six hundred feet (1,600'). The maximum length of any individual block face shall be four hundred forty feet (440').
- (2) The maximum perimeter dimension of a block may be increased to two thousand four hundred (2,400) linear feet, and the maximum length of any block face increased to six hundred feet (600') provided a mid block pedestrian network is included. The mid block pedestrian network must be a minimum of twenty feet (20') wide and include pedestrian amenities such as lighting, benches, and other similar features. The mid block walkway shall connect to at least two (2) block faces or be extended to the property line to allow for future extension.
- b. Connectivity to Public Streets, Sidewalks, and Bicycle Lanes: In order to ensure that the development will be fully integrated into the transit station area, that safe and efficient travelways are provided, and to limit the impact on the primary transit street and other adjacent streets, the internal circulation system, including private streets, drive aisles, sidewalks and bicycle lanes shall connect to the public street, sidewalks and bicycle lanes. All new streets shall be designed as a "complete street" defined as a street that provides dedicated space for pedestrians, bicyclists and automobiles.
- c. Vehicle Access: Regulating access to private property from public streets is necessary for integrating private development and public spaces. Limiting the number of access points and spacing between access points reduces areas of conflict between vehicles, pedestrians and bicycles. Maximum access widths promote a development pattern that is oriented to pedestrians and bicyclists while accommodating vehicles.
  - (1) Access points located on public streets intended for vehicles shall be spaced a minimum of one hundred feet (100') apart.
  - (2) No property shall have more than one (1) vehicle access point for every two hundred (200) linear feet of frontage on a public street.
  - (3) No access drive shall be greater than twenty four feet (24') wide.
  - (4) The location of all vehicle access points is subject to approval from the transportation division of the city. The standards of this section may be modified by the Transportation Division when, in the opinion of the director of the transportation division, a different design would improve the overall safety for all modes of transportation or improve the efficiency of the transportation network.
- d. Internal Circulation: Internal circulation systems allow for vehicles, pedestrians and bicyclists to move safely and efficiently throughout a development site. A

logical, simple and well designed internal circulation system that connects with adjacent circulation networks provides room for vehicles, safe walking paths for pedestrians through the parking lot and the site to the public way, and well marked routes for bicycles traveling from public spaces to bicycle parking areas within a site. All new developments over five (5) acres are required to submit an internal circulation network plan.

- (1) Travel Lanes That Connect Parking Areas With a Public Street: All internal vehicle travel lanes that connect internal parking areas with a public street shall be designed to meet the minimum requirements in Section 21A.44.060.A.6 of this title.
- (2) Design Speed: The internal circulation system shall be designed to move vehicles at speeds of twenty (20) miles per hour or less.
- (3) Future Access to Adjacent Properties and Rights-Of-Way: All internal drive aisles, sidewalks, and paths shall be extended to property lines to allow for future cross access to adjacent properties when the adjacent property is undeveloped and to rights-of-way.
- (4) Centerlines: The centerline of all internal streets shall be in line with the centerline of a street on the opposite side of an intersecting street unless the intersecting street is divided by a median. Offset streets shall be a minimum of two hundred feet (200') apart, measured from centerline to centerline.
- (5) Publicly Dedicated Streets: Any street that is to be publicly dedicated shall meet the city's minimum construction and design standards (including street lighting, park strip, street trees, etc.).
- (6) Pedestrian Routes: Pedestrian routes that provide safe, comfortable, clear and direct access throughout the development shall be provided. Pedestrian paths shall be bordered by residential fronts, green space, active open space, or commercial storefronts.
- (7) Bicycle Paths: A coordinated system of bicycle paths should be provided.
- (8) Approval; Modification of Standards: The internal circulation network is subject to approval from the transportation division of the city. The standards of this section may be modified by the transportation division when, in the opinion of the director of the transportation division, a different design would improve the overall safety for all modes of transportation or improve the efficiency of the transportation network.
- e. Parking: Parking may be provided along any private street within a development over five (5) acres. The parking shall be counted toward the applicable off street parking standard when provided on private streets. All parking areas and

spaces must comply with the parking lane widths identified in Section 21A.44.060.A.6 of this title.

- f. Open Space Area: In order to provide space for passive and active recreation, public and private gatherings, offset storm drainage due to nonpermeable surfaces and as an amenity to individual developments and their residents, employees and customers, usable open space areas are required for all new developments.
  - (1) Required: In the core and transition areas of all station areas, a minimum of ten percent (10%) of the site, up to fifteen thousand (15,000) square feet, shall be devoted to open space areas. "Usable open space area" is defined as landscaped areas, plazas, outdoor dining areas, terraces, rooftop gardens, stormwater retention areas, and any other similar type of area.
  - (2) Connectivity to Adjacent Open Space Area: When adjacent to public open space areas, parks, trails and pathways, open space areas on developments over five (5) acres in size are encouraged to provide access to the public open space area.
- g. Landscaping: All areas not occupied by buildings, plazas, terraces, patios, parking areas, or other similar feature shall be landscaped. If a project is developed in phases, only those areas in a phase that is under construction shall be landscaped. Landscaping in future phases shall be installed as those phases develop. Areas in future phases may be used as community gardens or other active open space until such time as development of that phase begins.

#### SECTION 10. Amending the text of Salt Lake City Code Subsection 21A.30.020.D. That

Subsection 21A.30.020.D of the Salt Lake City Code (Zoning: Downtown Districts: D-1 Central

Business District: D-1 District General Regulations) shall be, and hereby is amended to read as

follows:

- D. D-1 District General Regulations: The regulations established in this section apply to the D-1 District as a whole.
  - 1. Minimum Lot Size: No minimum lot area or lot width is required, except in block corner areas as specified in Subsection E.5 of this section.
  - 2. Yard Requirements:
    - a. Front and corner side yards: No minimum yards are required, however, no yard shall exceed five feet (5') except as authorized through the design review process. Such design reviews shall be subject to the requirements of Chapter 21A.59 of

this title. Where an entire block frontage is under one ownership, the setback for that block frontage shall not exceed twenty five feet (25'). Exceptions to this requirement may be authorized through the design review process, subject to the requirements of Chapter 21A.59 of this title.

- b. Interior side and rear yards: None required.
- 3. Interior Plazas, Atriums and Galleries: Interior plazas, atriums and galleries shall be permitted throughout the D-1 Central Business District.
- 4. Location of Service Areas: All loading docks, refuse disposal areas and other service activities shall be located on block interiors away from view of any public street. Exceptions to this requirement may be approved through the site plan review process when a permit applicant demonstrates that it is not feasible to accommodate these activities on the block interior. If such activities are permitted adjacent to a public street, a visual screening design approved by the zoning administrator shall be required.
- 5. Landscape Requirements: All buildings constructed after April 12, 1995, shall conform to the special landscape requirements applicable to the D-1 Central Business District as contained in Chapter 21A.48 of this title.
- 6. Mid Block Walkways: As part of the city's plan for the downtown area, it is intended that mid block walkways be provided to facilitate pedestrian movement within the area. To delineate the public need for such walkways, the city has formulated an official plan for their location and implementation, which is on file at the planning division office. All buildings constructed after the effective date hereof within the D-1 Central Business District shall conform to this officially adopted plan for mid block walkways.
- Landscape Requirements for Demolition Sites: Vacant lots, resulting from demolition activities where no replacement use is proposed, shall conform to Chapter 21A.48 of this title, special landscape requirements applicable to the D-1 Central Business District.

#### SECTION 11. Amending the text of Salt Lake City Code Section 21A.30.030. That

Section 21A.30.030 of the Salt Lake City Code (Zoning: Downtown Districts: D-2 Downtown

Support District) shall be, and hereby is amended to read as follows:

## 21A.30.030: D-2 DOWNTOWN SUPPORT DISTRICT:

A. Purpose Statement: The purpose of the D-2 Downtown Support Commercial District is to provide an area that fosters the development of a sustainable urban neighborhood that

accommodates commercial, office, residential and other uses that relate to and support the D-1 Central Business District. Development within the D-2 Downtown Support Commercial District is intended to be less intensive than that of the D-1 Central Business District, with high lot coverage and buildings placed close to the sidewalk. This district is appropriate in areas where supported by applicable master plans. Design standards are intended to promote pedestrian oriented development with a strong emphasis on a safe and attractive streetscape.

- B. Uses: Uses in the D-2 Downtown Support District, as specified in Section 21A.33.050, "Table of Permitted and Conditional Uses for Downtown Districts", of this title, are permitted subject to the general provisions set forth in Section 21A.30.010 of this chapter and this section.
- C. Lot Size Requirements: No minimum lot area or lot width shall be required.
- D. Maximum Building Height: The maximum permitted building height shall not exceed one hundred twenty feet (120') subject to the following review process: Buildings over sixty five feet (65') in height are subject to design review according to the requirements of Chapter 21A.59 of this title.
- E. Minimum Yard Requirements:
  - 1. Front and Corner Side Yard: There is no minimum setback. The maximum setback is ten feet (10').
  - 2. Interior Side Yards: No minimum side yard is required except a minimum of fifteen feet (15') side yard is required when the side yard is adjacent to a single or two family residential zoning district.
  - 3. Rear Yard: No minimum rear yard is required except a minimum of twenty five feet (25') rear yard is required when the rear yard is adjacent to a single or two family residential district.
  - 4. Buffer Yards: Any lot abutting a lot in a residential district shall conform to the buffer yard requirements of Chapter 21A.48 of this title.
- F. Landscape Yard Requirements: If a front or corner side yard is provided, such yard shall be maintained as a landscaped yard. The landscaped yard can take the form of outdoor dining, patio, courtyard or plaza, subject to site plan review approval.
- G. Mid-Block Walkways: Any new development shall provide a midblock walkway if a midblock walkway on the subject property has been identified in a master plan that has been adopted by the city. The following standards apply to the midblock walkway:
  - 1. The midblock walkway must be a minimum of ten feet (10') wide and include a minimum six foot (6') wide unobstructed path.

- 2. The midblock walkway may be incorporated into the building provided it is open to the public. A sign shall be posted indicating that the public may use the walkway.
- H. Ground Floor Uses: To activate the ground floor of structures, retail goods establishments, retail service establishments, public service portions of businesses, restaurants, taverns/brewpubs, bar establishments, art galleries, theaters or performing art facilities are required on the ground floor of structures facing State Street, Main Street, 800 South and 900 South.
- I. Existing Vehicle Sales or Lease Lots:
  - 1. Vehicle Display Area: The parking provided in the vehicle display area will not be counted as off street parking when computing maximum parking requirements and is not considered to be a surface parking lot when determining required setbacks in this section.
  - 2. Design Standards: Structures associated with accessory uses such as but not limited to repair shops or vehicle washing do not need to meet required design standards and may exceed the maximum front and corner side yard setbacks. Primary structures that contain sales floors and auto display areas must meet all design standards and setbacks.
  - 3. Landscaping: A landscaped yard of at least ten feet (10') in depth is required along any portion of the street frontage of the property that is not occupied by a permanent structure. All other landscaping requirements in Chapter 21A.48 remain applicable.
  - 4. Multiple Buildings: Vehicle sales or lease lots may have multiple buildings on a parcel subject to all buildings being associated with the use of the lot as vehicles sales or lease.

SECTION 12. Amending the text of Salt Lake City Code Section 21A.30.040. That

Section 21A.30.040 of the Salt Lake City Code (Zoning: Downtown Districts: D-3 Downtown

Warehouse/Residential District) shall be, and hereby is amended to read as follows:

## 21A.30.040: D-3 DOWNTOWN WAREHOUSE/RESIDENTIAL DISTRICT:

A. Purpose Statement: The purpose of the D-3 Downtown Warehouse/Residential District is to provide for the reuse of existing warehouse buildings for multi-family and mixed use while also allowing for continued retail, office and warehouse use within the district. The reuse of existing buildings and the construction of new buildings are to be done as multi-family residential or mixed use developments containing retail or office uses on the lower floors and residential on the upper floors. This district is appropriate in areas where supported by applicable master plans. The standards are intended to create a unique and

sustainable downtown neighborhood with a strong emphasis on urban design, adaptive reuse of existing buildings, alternative forms of transportation and pedestrian orientation.

- B. Uses: Uses in the D-3 Downtown Warehouse/Residential District as specified in Section 21A.33.050, "Table of Permitted and Conditional Uses for Downtown Districts", of this title, are permitted subject to the provisions of this chapter and other applicable provisions of this title.
- C. Controls Over Mixed Use: The concept of mixed use is central to the nature of the D-3 Downtown Warehouse/Residential District. To ensure that mixed use developments provide for on site compatibility as well as neighborhood compatibility, the change of land use type or an increase in floor area by twenty five percent (25%) of existing principal buildings and the construction of buildings for new uses after April 12, 1995, shall conform to the following provisions. Construction related to the rehabilitation including remodeling or modification of existing uses, or the change of use to a similar use, shall not be subject to these provisions:
  - 1. Buildings containing commercial/office uses located above the second story shall incorporate multi-family dwellings, boarding house, bed and breakfast, or hotel uses in the amount of at least fifty percent (50%) of the total floor area of the building;
  - 2. Commercial/office uses shall be permitted as the sole use in two-story buildings only; and
  - 3. Commercial/office uses in buildings of three (3) stories or more without multi-family dwellings shall be allowed only as a conditional use and then only when the applicant has demonstrated that the proposed location is not suitable for multi-family residential use.
- D. Lot Size Requirements: No minimum lot area or lot width shall be required.
- E. Maximum Building Height: No building shall exceed seventy five feet (75'). Buildings taller than seventy five feet (75') but less than ninety feet (90') may be authorized through the design review process, provided the additional height is supported by the applicable master plan, the overall square footage of the buildings is greater than fifty percent (50%) residential use, and subject to the requirements of Chapter 21A.59 of this title.
- F. Mid Block Walkways: As a part of the city's plan for the downtown area, it is intended that mid block walkways be provided to facilitate pedestrian movement within the area. To delineate the public need for such walkways, the city has formulated an official plan for their location and implementation, which is on file at the planning division office. All buildings constructed within the D-3 Downtown Warehouse/Residential District shall conform to this plan for mid block walkways.

G. Minimum Open Space Area: All lots containing dwelling units shall provide common open space area in the amount of twenty percent (20%) of the lot area. This common open space area may take the form of ground level plazas, interior atriums, landscape areas, roof gardens and decks on top of buildings or other such forms of open space available for the common use by residents of the property.

## SECTION 13. Amending the text of Salt Lake City Code Section 21A.30.045. That

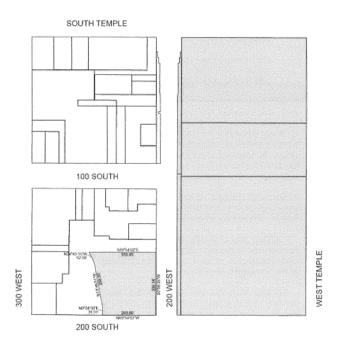
Section 21A.30.045 of the Salt Lake City Code (Zoning: Downtown Districts: D-4 Downtown

Secondary Central Business District) shall be, and hereby is amended to read as follows:

#### 21A.30.045: D-4 DOWNTOWN SECONDARY CENTRAL BUSINESS DISTRICT:

- A. Purpose Statement: The purpose of the D-4 Downtown Secondary Central Business District is to foster an environment consistent with the area's function as a housing, entertainment, cultural, convention, business, and retail section of the city that supports the D-1 Central Business District. Development is intended to support the regional venues in the district, such as the Salt Palace Convention Center, and to be less intense than in the D-1 Central Business District. This district is appropriate in areas where supported by applicable master plans. The standards are intended to achieve established objectives for urban and historic design, pedestrian amenities, and land use control, particularly in relation to retail commercial uses.
- B. Uses: Uses in the D-4 Downtown Secondary Central Business District as specified in Section 21A.33.050, "Table of Permitted and Conditional Uses for Downtown Districts", of this title, are permitted subject to the general provisions set forth in Section 21A.30.010 of this chapter. In addition, all conditional uses in the D-4 Downtown Secondary Central Business District shall be subject to design evaluation and approval by the planning commission.
- C. D-4 Downtown Secondary Central Business District General Regulations:
  - 1. Minimum Lot Size: No minimum lot area or lot width is required.
  - 2. Yard Requirements:
    - a. Front and Corner Side Yards: No minimum yards are required, however, no yard shall exceed five feet (5') except as authorized through the design review process. Such designs shall be subject to the requirements of Chapter 21A.59 of this title. Where an entire block frontage is under one ownership, the setback for that block frontage shall not exceed twenty five feet (25'). Exceptions to this requirement may be authorized through the design review process subject to the requirements of Chapter 21A.59 of this title.

- b. Interior Side And Rear Yards: None required.
- 3. Interior Plazas, Atriums and Galleries: Interior plazas, atriums and galleries shall be permitted throughout the D-4 Downtown Secondary Central Business District.
- 4. Location of Service Areas: All loading docks, refuse disposal areas and other service activities shall be located on block interiors away from view of any public street. Exceptions to this requirement may be approved through the site plan review process when a permit applicant demonstrates that it is not feasible to accommodate these activities on the block interior. If such activities are permitted adjacent to a public street, a visual screening design approved by the zoning administrator shall be required.
- 5. Landscape Requirements: All buildings constructed after April 12, 1995, shall conform to the special landscape requirements applicable to the D-4 Downtown Secondary Central Business District as contained in Chapter 21A.48 of this title.
- 6. Maximum Building Height: No building shall exceed seventy five feet (75'). Buildings taller than seventy five feet (75') but less than one hundred twenty feet (120') may be authorized through the design review process, subject to the requirements of Chapter 21A.59 of this title. Additional height may be allowed as specified below:
  - a. Additional Permitted Height Location: Additional height greater than one hundred twenty feet (120') but not more than three hundred seventy five feet (375') in height is permitted in the area bounded by:
    - (1) The centerlines of South Temple, West Temple, 200 South, and 200 West Streets; and
    - (2) Beginning at the Southeast Corner of Block 67, Plat 'A', Salt Lake City Survey, and running thence along the south line of said Block 67, N89°54'02"W 283.86 feet; thence N00°04'50"E 38.59 feet; thence N10°46'51"W 238.70 feet; thence N24°45'15"W 62.98 feet; thence S89°54'02"E 355.45 feet to the east line of said Block 67; thence along said east line S00°06'35"W 330.14 feet to the point of beginning. Contains 102,339 square feet, or 2.349 acres, more or less.



- b. Additional Permitted Height Conditions: Buildings may exceed the one hundred twenty foot (120') height limit to a maximum height of three hundred seventy five feet (375'), provided they conform to the standards and procedures outlined in the design review process of Chapter 21A.59 of this title and the following requirements:
  - (1) Additional Setback: To minimize excessive building mass at higher elevations and preserve scenic views, some or all of the building mass shall be subject to additional setback, as determined appropriate through the design review process.
  - (2) Exception: The first fifty feet (50') of height shall not be set back from the street front more than five feet (5') except that setbacks greater than five feet (5') may be approved through the design review process.
  - (3) Ground Floor Uses: See Subsection 21A.37.050.A and Section 21A.37.060, Table 21A.37.060, Subsection D of this title for this requirement.
- 7. Mid Block Walkways: As a part of the city's plan for the downtown area, it is intended that mid block walkways be provided to facilitate pedestrian movement within the area. To delineate the public need for such walkways, the city has formulated an official plan for their location and implementation, which is on file at the planning division office. All buildings constructed after the effective date hereof within the D-4 Downtown Secondary Central Business District shall conform to this plan for mid block walkways.

- 8. Mid Block Streets: Developments constructing mid block streets, either privately owned with a public easement or publicly dedicated, that are desired by an applicable master plan:
  - a. May use a portion or all of the overhead and underground right-of-way of the new mid block street as part of their developable area irrespective of lot lines, subject to design review and approval of the planning commission.
  - b. May increase the height of the building on the remaining abutting parcel, subject to the design review process in conformance with the standards and procedures of Chapter 21A.59 of this title.

SECTION 14. Amending the text of Salt Lake City Code Section 21A.31.010. That

Section 21A.31.010 of the Salt Lake City Code (Zoning: Gateway Districts: General Provisions)

shall be, and hereby is amended to read as follows:

#### 21A.31.010: GENERAL PROVISIONS:

- A. Statement of Intent: The Gateway district is intended to provide controlled and compatible settings for residential, commercial, and industrial developments, and implement the objectives of the adopted gateway development master plan through district regulations that reinforce the mixed use character of the area and encourage the development of urban neighborhoods containing supportive retail, service commercial, office, industrial uses and high density residential.
- B. Uses: Uses in the Gateway district as specified in Section 21A.33.060, "Table of Permitted and Conditional Uses in the Gateway District", of this title, are permitted subject to the general provisions set forth in this section.
- C. Permitted Uses: The uses specified as permitted uses, in Section 21A.33.060, "Table of Permitted and Conditional Uses in the Gateway District", of this title are permitted; provided, that they comply with all requirements of this chapter, the general standards set forth in Part IV of this title, and all other applicable requirements of this title.
- D. Conditional Uses: The uses specified as conditional uses in Section 21A.33.060, "Table of Permitted and Conditional Uses in the Gateway District", of this title, shall be permitted in the Gateway district provided they are approved pursuant to the standards and procedures for conditional uses set forth in Chapter 21A.54 of this title, and comply with all other applicable requirements of this title, including the urban design evaluation and/or the design review process established in this chapter and Chapter 21A.59 of this title.
- E. Site Plan Review; Design Review: In certain districts, permitted uses and conditional uses have the potential for adverse impacts if located and oriented on lots without careful

planning. Such impacts may interfere with the use and enjoyment of adjacent property and uses. Site plan review is a process designed to address such adverse impacts and minimize them where possible. The design may also be evaluated to address elements of urban design.

Site plan review, pursuant to Chapter 21A.58 of this title, for all of the Gateway district, is required to protect the local economy, maintain safe traffic conditions, maintain the environment, and assure harmonious land-use relationships between commercial uses and more sensitive land uses in affected areas.

Design evaluation is necessary to implement the policies of the urban design plan as adopted by the city council. Design review shall apply to conditional uses in the Gateway district. In the Gateway district, the design review process is used to evaluate and resolve urban design.

- F. Mid Block Walkways: As a part of the city's plan for the downtown area, it is intended that mid block walkways be provided to facilitate pedestrian movement within the area. To delineate the public need for such walkways, the city has formulated an official plan for their location and implementation, which is on file at the planning division office. All buildings constructed after the effective date hereof within the G-MU Gateway-Mixed Use District shall conform to this plan for mid block walkways.
- G. Location of Service Areas: All loading docks and other service activities shall be located on block interiors away from view of any public street. Exceptions to this requirement may be approved through the site plan review process when a permit applicant demonstrates that it is not feasible to accommodate these activities on the block interior. If such activities are permitted adjacent to a public street, a visual screening design approved by the zoning administrator shall be required.
- H. Impact Controls and General Restrictions:
  - 1. Refuse Control: Refuse containers must be covered and shall be stored within completely enclosed buildings or screened in conformance with the requirements of Chapter 21A.48 of this title. For buildings existing as of April 12, 1995, this screening provision shall be required if the floor area or parking requirements are increased by twenty five percent (25%) or more by an expansion to the building or change in the type of land use.
  - 2. Lighting: On site lighting, including parking lot lighting and illuminated signs, shall be located, directed or designed in a manner to prevent glare on adjacent properties.
- I. Outdoor Sales, Display and Storage: "Sales and display (outdoor)" and "storage and display (outdoor)", as defined in Chapter 21A.62 of this title, are allowed where specifically authorized in Section 21A.33.060, "Table of Permitted and Conditional Uses in the Gateway District", of this title. These uses shall conform to the following:

- 1. Outdoor sales and display and outdoor storage may also be permitted when part of an authorized temporary use as established in Chapter 21A.42 of this title;
- 2. The outdoor permanent sales or display of merchandise shall not encroach into areas of required parking;
- 3. The outdoor permanent sales or display of merchandise shall not be located in any required yard area within the lot;
- 4. The outdoor sales or display of merchandise shall not include the use of banners, pennants or strings of pennants; and
- 5. Outdoor storage shall be allowed only where specifically authorized in the applicable district regulation and shall be required to be fully screened with opaque fencing not to exceed eight feet (8') in height.
- J. Off Street Parking and Loading: All uses in the Gateway district shall comply with the provisions governing off street parking and loading in Chapter 21A.44 of this title.
- K. Environmental Performance Standards: All uses in the Gateway district shall conform to the environmental performance standards in Section 21A.36.180 of this title.
- L. Wall or Fencing: All uses in the Gateway district shall comply with the provisions governing fences, walls and hedges in Section 21A.40.120 of this title.
- M. Affordable Housing:
  - 1. Notwithstanding the minimum height requirements identified above, any buildings that have ten (10) or more residential units with at least twenty percent (20%) of the units as affordable shall be allowed to have a minimum building height of thirty feet (30').
  - 2. Affordable housing units within a market rate development shall be integrated throughout the project in an architectural manner.
- N. Accessory Uses, Buildings and Structures: Accessory uses and structures are permitted in the Gateway district subject to the requirements of this chapter, Chapter 21A.36, Subsection 21A.36.020.B, Section 21A.36.030, and Chapter 21A.40 of this title.
- O. Urban Design: The urban design standards are intended to foster the creation of a rich urban environment that accommodates growth and is compatible with existing buildings and uses in the area. All general development and site plans shall be designed to complement the surrounding existing contiguous (historic) development. The following design standards will provide human scale through change, contrast, intricacy, color and materials where the lower levels of buildings face public streets and sidewalks. They will also spatially define the street space in order to concentrate pedestrian activity, create a

clear urban character and promote visibility of commercial activities at the ground level. The standards will also encourage diversity through the use of building forms and materials, while respecting the patterns, styles and methods of construction traditionally used in the gateway area.

The following urban design standards will be reviewed as part of the site plan review process, with assistance from planning division staff as necessary:

- 1. Architectural Character and Materials:
  - a. A differentiated base (on a building over 45 feet high) will provide human scale through change, contrast, and intricacy in facade form, color and/or material where the lower levels of the building face the sidewalk(s) and street(s). Scaling elements such as insets and projections serve to break up flat or monotonous facades, and respond to older nearby buildings. Therefore, all buildings in the Gateway district are subject to the following standards:
    - (1) All buildings over forty five feet (45') in height shall be designed with a base that is differentiated from the remainder of the building. The base shall be between one and three (3) stories in height, be visible from pedestrian view, and appropriately scaled to the surrounding contiguous historic buildings. The base shall include fenestration that distinguishes the lower from upper floors. Insets and/or projections are encouraged.
    - (2) All new buildings in the Gateway district shall have a minimum of seventy percent (70%) of the exterior material (excluding windows) be brick, masonry, textured or patterned concrete and/or cut stone. With the exception of minor building elements (e.g., soffit, fascia) the following materials are allowed only through the design review process: EIFS, tilt-up concrete panels, corrugated metal, vinyl and aluminum siding, and other materials.
    - (3) All buildings which have been altered over seventy five percent (75%) on the exterior facade shall comply with the exterior material requirement for new construction. Buildings older than fifty (50) years are exempt from this requirement if alterations are consistent with the existing architecture.
    - (4) Two-dimensional curtain wall veneer of glass, spandrel glass or metal as a primary building material is prohibited. The fenestration of all new construction shall be three-dimensional (e.g., recessed windows, protruding cornice, etc.).
  - b. The climate in Salt Lake City is such that in the summer months shade is preferred, and in the winter months protection from snow is preferred. By providing the pedestrian with a sidewalk that is enjoyable to use year round, a pedestrian oriented neighborhood is encouraged. Therefore, new construction in the gateway area is subject to the following standards:

- (1) Arcades are permitted in the Gateway district, but where an arcade extends over the public way, a revocable permit is required. Where an arcade is on private property facing the street, the maximum setback for the building shall be measured to the supporting beams for the arcade or the facade of the upper floors, not the facade of the arcade level.
- (2) Awnings and/or marquees, with or without signage, are required over entry doors which are set back from the property line and may be allowed, under revocable permit, when an entry is at a property line.
- (3) Awnings, with or without signage, are permitted over ground level windows. Where awnings extend out over the public way, a revocable permit is required.
- 2. Windows and Building Fenestration:
  - a. Buildings whose exteriors are smooth, and do not provide any three-dimensional details or fenestration are not appropriate in the Gateway district. Recessed windows will eliminate flat, sterile elevations. Highly reflective materials are distracting, and focus attention away from the positive qualities of the Gateway district. Therefore, all buildings in the Gateway district are subject to the following standards:
    - (1) Buildings with completely smooth exterior surfaces shall not be permitted, all new construction shall have three-dimensional details on the exterior that includes cornices, windowsills, headers and similar features.
    - (2) All windows shall be recessed from the exterior wall a minimum of three inches (3"). Bay windows, projecting windows, and balcony doors are exempt from this requirement.
    - (3) The reflectivity of the glass used in the windows shall be limited to eighteen percent (18%) as defined by the ASTA standard.
- 3. Entrance and Visual Access:
  - a. The intent in the Gateway district is to encourage pedestrian activity between the public street/sidewalk and buildings. Sidewalks shall provide continuous, uninterrupted interest to the pedestrian by providing visual interest and/or amenities. The gateway environment will benefit with increased pedestrian activity; this activity will only occur if opportunities are provided that make walking to a destination a preferred and an enjoyable pursuit. The use of blank building facade walls is discouraged. Therefore, all buildings in the gateway area are subject to the following standards:

- (1) Minimum First Floor Glass: The first floor elevation facing a street of all new buildings or buildings in which the property owner is modifying the size of windows on the front facade within the Gateway district shall not have less than forty percent (40%) glass surfaces. All first floor glass shall be nonreflective. Display windows that are three-dimensional and are at least two feet (2') deep are permitted and may be counted toward the forty percent (40%) glass requirement. Exceptions to this requirement may be authorized through the design review process, subject to the requirements of Chapter 21A.59 of this title, and the review and approval of the planning commission. The planning director may approve a modification to this requirement if the planning director finds:
  - (A) The requirement would negatively impact the historic character of the building, or
  - (B) The requirement would negatively impact the structural stability of the building.
  - (C) The ground level of the building is occupied by residential uses, in which case the forty percent (40%) glass requirement may be reduced to twenty five percent (25%).

Appeal of administrative decision is to the planning commission.

- (2) Facades: Provide at least one operable building entrance per elevation that faces a public street. Buildings that face multiple streets are only required to have one door on either street, if the facades for both streets meet the forty percent (40%) glass requirement.
- (3) Maximum Length: The maximum length of any blank wall uninterrupted by windows, doors, art or architectural detailing at the first floor level shall be fifteen feet (15').
- (4) Screening: All building equipment and service areas, including on-grade and roof mechanical equipment and transformers that are readily visible from the public right-of-way, shall be screened from public view. These elements shall be sited to minimize their visibility and impact, or enclosed as to appear to be an integral part of the architectural design of the building.
- 4. Building Lines and Front Area Requirements:
  - a. A continuity of building frontage adjacent and parallel to the street encourages a more active involvement between building uses and pedestrians. Leftover or ambiguous open space that has no apparent use or sense of place will not contribute positively to an active street life. Therefore, all buildings in the Gateway district are subject to the following standard:

- (1) The majority of the ground level facade of a building shall be placed parallel, and not at an angle, to the street.
- 5. Public Amenities and Public Art:
  - a. Amenities and works of art enhance quality of life as well as visual interest. Public amenities and public art encourage pedestrian activity and contribute to the pedestrian experience. A cohesive, unified lighting and amenity policy will help give the Gateway district its own distinctive identity. Therefore, public amenities and public art are subject to the following standards:
    - (1) Sidewalks and street lamps installed in the public right-of-way shall be of the type specified in the sidewalk/street lighting policy document.
    - (2) Public art (which may include artists' work integrated into the design of the building and landscaping, sculpture, painting, murals, glass, mixed media or work by artisans), that is accessible or directly viewable to the general public shall be included in all projects requiring design review approval for a site or design standard. The plan to incorporate public art shall be reviewed by the Salt Lake Art Design Board.
- 6. Design Review Approval: A modification to the urban design provisions of this section may be granted through the design review process, subject to conformance with the standards and procedures of Chapter 21A.59 of this title.
- P. Definitions: For the purposes of this section, the following terms shall have the following meanings:

AFFORDABLE HOUSING: Housing which persons of income below the County area median are able to afford. See definitions of moderate income, low income and very low income.

BLOCK FACE: Structures that appear on one of four (4) sides of a block, the structures along a street that are between two (2) other streets.

CONTIGUOUS: Next in sequence, touching or connected throughout an unbroken sequence.

FACADE: The front of a building, or any other "face" of a building on a street or courtyard given special architectural treatment.

FENESTRATION: The arrangement, proportioning and design of windows and doors in a building, an opening in a surface.

LOW INCOME: Between fifty percent (50%) and eighty percent (80%) of the County area median income.

MASSING: The principal part or main body of matter, bulk.

MODERATE INCOME: Between eighty percent (80%) and one hundred twenty percent (120%) of the County area median income.

PROPORTION: The relation of one part to another or to the whole with respect to magnitude, quantity or degree.

PROPORTIONAL: Corresponding in size, degree or intensity, having the same or a constant ratio.

REMODEL: To alter the structure of, remake.

SCALE: A proportion between two (2) sets of dimensions.

STREETSCAPE: A general description of all structures along a street frontage that may include: multiple buildings, benches, works of art, and landscaping.

VERY LOW INCOME: At or below fifty percent (50%) of the County area median income.

SECTION 15. Amending the text of Salt Lake City Code Section 21A.31.020. That

Section 21A.31.020 of the Salt Lake City Code (Zoning: Gateway Districts: G-MU Gateway-

Mixed Use District) shall be, and hereby is amended to read as follows:

## 21A.31.020: G-MU GATEWAY-MIXED USE DISTRICT:

- A. Purpose Statement: The G-MU Gateway-Mixed Use District is intended to implement the objectives of the adopted gateway development master plan and encourage the mixture of residential, commercial and assembly uses within an urban neighborhood atmosphere. The 200 South corridor is intended to encourage commercial development on an urban scale and the 500 West corridor is intended to be a primary residential corridor from North Temple to 400 South. Development in this district is intended to create an urban neighborhood that provides employment and economic development opportunities that are oriented toward the pedestrian with a strong emphasis on a safe and attractive streetscape. The standards are intended to achieve established objectives for urban and historic design, pedestrian amenities and land use regulation.
- B. Uses: Uses in the G-MU Gateway-Mixed Use District as specified in Section 21A.33.060, "Table of Permitted and Conditional Uses in the Gateway District", of this title are permitted subject to the general provisions set forth in Section 21A.31.010 of this chapter and this section.

- C. Planned Development Review: All new construction of principal buildings, uses, or additions that increase the floor area and/or parking requirement by twenty five percent (25%) in the G-MU Gateway-Mixed Use District may be approved only as a planned development in conformance with the provisions of Chapter 21A.55 of this title.
- D. Special Provisions:
  - 1. Commercial Uses, 200 South: All buildings fronting 200 South shall have commercial uses that may include retail goods/service establishments, offices, restaurants, art galleries, motion picture theaters or performing arts facilities shall be provided on the first floor adjacent to the front or corner side lot line. The facades of such first floor shall be compatible and consistent with the associated retail or office portion of the building and other retail uses in the area.
  - 2. Residential Units, 500 West: Buildings fronting on 500 West shall be required to have residential units occupying a minimum of fifty percent (50%) of the structure's gross square footage.
  - 3. Mid Block Street Development: Developments constructing mid block streets, either privately owned with a public easement or publicly dedicated, that are desired by an applicable master plan:
    - a. May use a portion or all of the overhead and underground right-of-way of the new mid block street as part of their developable area irrespective of lot lines, subject to design evaluation and approval of the planning commission.
    - b. May increase the height of the building on the remaining abutting parcel, subject to conformance with the standards and procedures of Chapter 21A.59, "Design Review", of this title.
  - 4. Design Reviews: A modification to the special provisions of this section may be granted through the design review process, subject to conformance with the standards and procedures of Chapter 21A.59 of this title.
- E. Building Height: The minimum building height shall be forty five feet (45') and the 200 South Street corridor shall have a minimum height of twenty five feet (25'). The maximum building height shall not exceed seventy five feet (75') except buildings with nonflat roofs (e.g., pitched, shed, mansard, gabled or hipped roofs) may be allowed, up to a maximum of ninety feet (90') (subject to subsection I of this section). The additional building height may incorporate habitable space, but not for parking structures.
  - 1. Design Review: A modification to the minimum building height or to the maximum building height (up to 120 feet) provisions of this section may be granted through the design review process, subject to conformance with the standards and procedures of Chapter 21A.59 of this title, and subject to compliance to the applicable master plan.

- 2. Height Exceptions: Spires, tower, or decorative noninhabitable elements shall have a maximum height of ninety feet (90') and with design review approval may exceed the maximum height, subject to conformance with the standards and procedures of Chapter 21A.59 of this title.
- F. Minimum Lot Area and Lot Width: None required.
- G. Minimum Yard Requirements: No minimum setback requirements. There is not a maximum front yard or corner side yard setback except that a minimum of twenty five percent (25%) of the length of the facade of a principal building shall be set back no farther than five feet (5') from the street right-of-way line.
- H. Signs: Signs shall be allowed in the Gateway district in accordance with provisions of Chapter 21A.46 of this title.
- I. Affordable Housing: Notwithstanding the maximum height requirements identified above, any buildings that have at least ten (10) or more residential units with at least twenty percent (20%) of the units as affordable shall be allowed a maximum building height of ninety feet (90'). The affordable units shall be integrated throughout the project in an architectural manner.

SECTION 16. Amending the text of Salt Lake City Code Subsection 21A.32.130.E. That

Subsection 21A.32.130.E of the Salt Lake City Code (Zoning: Special Purpose Districts: MU

Mixed Use District: Minimum Yard Area Requirements) shall be, and hereby is amended to read

as follows:

- E. Minimum Yard Area Requirements:
  - 1. Single-Family Detached, Single-Family Attached, Two-Family, and Twin Home Dwellings:
    - a. Front Yard: Ten feet (10').
    - b. Corner Side Yard: Ten feet (10').
    - c. Interior Side Yard:
      - (1) Corner lots: Four feet (4').
      - (2) Interior lots:
        - (A) Single-family attached: No yard is required, however if one is provided it

shall not be less than four feet (4').

(B) Single-family detached, two-family and twin home dwellings: Four feet (4') on one side and ten (10) on the other.

- d. Rear Yard: Twenty five percent (25%) of the lot depth, but need not be more than twenty feet (20').
- 2. Multi-Family Dwellings, Including Mixed Use Buildings With Less Than Twenty Five Percent Nonresidential Uses:
  - a. Front Yard: Ten feet (10') minimum.
  - b. Corner Side Yard: Ten feet (10').
  - c. Interior Side Yard: Ten feet (10').
  - d. Rear Yard: Twenty five percent (25%) of the lot depth, but need not exceed thirty feet (30'), however, if one hundred percent (100%) of the off street parking is provided within the principal building and/or underground, the minimum required rear yard shall be fifteen feet (15').
- 3. Nonresidential Development, Including Mixed Uses With Greater Than Twenty Five Percent Nonresidential Uses:
  - a. Front Yard: Ten feet (10') minimum.
  - b. Corner Side Yard: Ten feet (10').
  - c. Interior Side Yard: No setback is required.
  - d. Rear Yard: Twenty five percent (25%) of lot depth, but need not exceed thirty feet (30').
- 4. Legally Existing Lots: Lots legally existing on the effective date hereof, April 7, 1998, shall be considered legal conforming lots.
- 5. Additions: For additions to buildings legally existing on the effective date hereof, required yards shall be no greater than the established setback line.
- 6. Maximum Setback: A maximum setback is required for at least seventy five percent (75%) of the building facade. The maximum setback is twenty feet (20'). Exceptions to this requirement may be authorized through the design review process, subject to the requirements of Chapter 21A.59 of this title, and the review and approval of the planning commission. The planning director, in consultation with the transportation director, may modify this requirement if the adjacent public sidewalk is substandard

and the resulting modification to the setback results in a more efficient public sidewalk. The planning director may waive this requirement for any addition, expansion, or intensification, which increases the floor area or parking requirement by less than fifty percent (50%) if the planning director finds the following:

- a. The architecture of the addition is compatible with the architecture of the original structure or the surrounding architecture.
- b. The addition is not part of a series of incremental additions intended to subvert the intent of the ordinance.

Appeal of administrative decision is to the planning commission.

## SECTION 17. Amending the text of Salt Lake City Code Subsection 21A.36.161.B.13.

That Subsection 21A.36.161.B.13 of the Salt Lake City Code (Zoning: General Provisions:

Mobile Food Courts: Qualifying Provisions) shall be, and hereby is amended to read as follows:

13. Hard surface paving at the vehicular entrance to the mobile food court, and for each individual mobile food business is required. Alternatives to asphalt and cement may be approved as part of the conditional use process if the applicant is able to demonstrate that the alternative will not result in the accumulation of mud or debris on the city right-of-way.

## SECTION 18. Amending the text of Salt Lake City Code Subsection 21A.36.200.I. That

Subsection 21A.36.200.I of the Salt Lake City Code (Zoning: General Provisions: Qualifying

Provisions for an Urban Farm: Parking) shall be, and hereby is amended to read as follows:

I. Parking: Parking for an urban farm shall comply with the provisions governing off street parking and loading in Chapter 21A.44 of this title. All vehicular circulation, staging, and parking shall be on a hard surface.

SECTION 19. Amending the text of Salt Lake City Code Section 21A.37.050. That

Section 21A.37.050 of the Salt Lake City Code (Zoning: Design Standards: Design Standards

Defined) shall be, and hereby is amended to read as follows:

## 21A.37.050: DESIGN STANDARDS DEFINED:

The design standards in this chapter are defined as follows. Each design standard includes a specific definition of the standard and may include a graphic that is intended to help further explain the standard, however the definition supersedes any conflict between it and a graphic.

- A. Ground Floor Use and Visual Interest: This standard's purpose is to increase the amount of active uses and/or visual interest on the ground floor of a building. There are two (2) options for achieving this, one dealing solely with the amount of ground floor use, and the other combining a lesser amount of ground floor use with increased visual interest in the building facade's design.
  - Ground Floor Use Only: This option requires that on the ground floor of a new principal building, a permitted or conditional use other than parking shall occupy a minimum portion of the length of any street facing building facade according to Section 21A.37.060, Table 21A.37.060 of this chapter. All portions of such ground floor spaces shall extend a minimum of twenty five feet (25') into the building. Parking may be located behind these spaces.
    - a. For single-family attached uses, the required use depth may be reduced to ten feet (10').
    - b. For single-family or two-family uses, garages occupying up to fifty percent (50%) of the width of the ground floor building facade are exempt from this requirement.
    - c. For all other uses, vehicle entry and exit ways necessary for access to parking are exempt from this requirement. Such accessways shall not exceed thirty feet (30') in width. Individual dwelling unit garages do not qualify for this exemption.
  - 2. Ground Floor Use and Visual Interest: This option allows for some flexibility in the amount of required ground floor use, but in return requires additional design requirements for the purpose of creating increased visual interest and pedestrian activity where the lower levels of buildings face streets or sidewalks. An applicant utilizing this option must proceed through the design review process for review of the project for determination of the project's compliance with those standards, and in addition, whether it contributes to increased visual interest through a combination of increased building material variety, architectural features, facade changes, art, and colors; and, increased pedestrian activity through permeability between the building and the adjacent public realm using niches, bays, gateways, porches, colonnades, stairs or other similar features to facilitate pedestrian interaction with the building.
- B. Building Materials:
  - 1. Ground Floor Building Materials: Other than windows and doors, a minimum amount of the ground floor facade's wall area of any street facing facade shall be clad in durable materials according to Section 21A.37.060, Table 21A.37.060 of this chapter. Durable materials include stone, brick, masonry, textured or patterned concrete, and

fiber cement board. Other materials may be used for the remainder of the ground floor facade adjacent to a street. Other materials proposed to satisfy the durable requirement may be approved at the discretion of the planning director if it is found that the proposed material is durable and is appropriate for the ground floor of a structure.

2. Upper Floor Building Materials: Floors above the ground floor level shall include durable materials on a minimum amount of any street facing building facade of those additional floors according to Section 21A.37.060, Table 21A.37.060 of this chapter. Windows and doors are not included in that minimum amount. Durable materials include stone, brick, masonry, textured or patterned concrete, and fiber cement board. Other materials may be approved at the discretion of the planning director if it is found that the proposed material is durable and is appropriate for the upper floor of a structure.

#### C. Glass:

- Ground Floor Glass: The ground floor building elevation of all new buildings facing a street, and all new ground floor additions facing a street, shall have a minimum amount of glass, or within a specified percentage range, between three feet (3') and eight feet (8') above grade according to Section 21A.37.060, Table 21A.37.060 of this chapter. All ground floor glass shall allow unhampered and unobstructed visibility into the building for a depth of at least five feet (5'), excluding any glass etching and window signs when installed and permitted in accordance with Chapter 21A.46, "Signs", of this title. The planning director may approve a modification to ground floor glass requirements if the planning director finds:
  - a. The requirement would negatively affect the historic character of an existing building;
  - b. The requirement would negatively affect the structural stability of an existing building; or
  - c. The ground level of the building is occupied by residential uses that face the street, in which case the specified minimum glass requirement may be reduced by fifteen percent (15%).
- 2. Upper Floor Glass: Above the first floor of any multi-story building, the surface area of the facade of each floor facing a street must contain a minimum amount of glass according to Section 21A.37.060, Table 21A.37.060 of this chapter.
- D. Building Entrances: At least one operable building entrance on the ground floor is required for every street facing facade. Additional operable building entrances shall be required, at a minimum, at each specified length of street facing building facade according to Section 21A.37.060, Table 21A.37.060 of this chapter. The center of each additional entrance shall be located within six feet (6') either direction of the specified

location. Each ground floor nonresidential leasable space facing a street shall have an operable entrance facing that street and a walkway to the nearest sidewalk. Corner entrances, when facing a street and located at approximately a forty five degree (45°) angle to the two (2) adjacent building facades (chamfered corner), may count as an entrance for both of the adjacent facades.

- E. Maximum Length of Blank Wall: The maximum length of any blank wall uninterrupted by windows, doors, art or architectural detailing at the ground floor level along any street facing facade shall be as specified according to Section 21A.37.060, Table 21A.37.060 of this chapter. Changes in plane, texture, materials, scale of materials, patterns, art, or other architectural detailing are acceptable methods to create variety and scale. This shall include architectural features such as bay windows, recessed or projected entrances or windows, balconies, cornices, columns, or other similar architectural features. The architectural feature shall be either recessed a minimum of twelve inches (12") or projected a minimum of twelve inches (12").
- F. Maximum Length of Street Facing Facades: No street facing building wall may be longer than specified along a street line according to Section 21A.37.060, Table 21A.37.060 of this chapter. A minimum of twenty feet (20') is required between separate buildings when multiple buildings are placed on a single parcel according to Subsection 21A.36.010.B, "One Principal Building Per Lot", of this title. The space between buildings shall include a pedestrian walkway at least five feet (5') wide.
- G. Upper Floor Step Back:
  - 1. For street facing facades the first full floor, and all additional floors, above thirty feet (30') in height from average finished grade shall be stepped back a minimum horizontal distance from the front line of building, according to Section 21A.37.060, Table 21A.37.060 of this chapter. An alternative to this street facing facade step back requirement may be utilized for buildings limited to forty five feet (45') or less in height by the zoning ordinance: those buildings may provide a four foot (4') minimum depth canopy, roof structure, or balcony that extends from the face of the building toward the street at a height of between twelve feet (12') and fifteen feet (15') above the adjacent sidewalk. Such extension(s) shall extend horizontally parallel to the street for a minimum of fifty percent (50%) of the face of the building and may encroach into a setback as permitted per Section 21A.36.020, Table 21A.36.020.B, "Obstructions in Required Yards", of this title.
  - 2. For facades facing single- or two-family residential districts, a public trail or public open space the first full floor, and all additional floors, above thirty feet (30') in height from average finished grade shall be stepped back a minimum horizontal distance from the corresponding required yard setback (building line) according to Section 21A.37.060, Table 21A.37.060 of this chapter.
- H. Exterior Lighting: All exterior lighting shall be shielded and directed down to prevent light trespass onto adjacent properties. Exterior lighting shall not strobe, flash or flicker.

- I. Parking Lot Lighting: If a parking lot/structure is adjacent to a residential zoning district or land use, any poles for the parking lot/structure security lighting are limited to sixteen feet (16') in height and the globe must be shielded and the lighting directed down to minimize light encroachment onto adjacent residential properties or into upper level residential units in multi-story buildings. Lightproof fencing is required adjacent to residential properties.
- J. Screening of Mechanical Equipment: All mechanical equipment for a building shall be screened from public view and sited to minimize their visibility and impact. Examples of siting include on the roof, enclosed or otherwise integrated into the architectural design of the building, or in a rear or side yard area subject to yard location restrictions found in Section 21A.36.020, Table 21A.36.020.B, "Obstructions in Required Yards", of this title.
- K. Screening of Service Areas: Service areas, loading docks, refuse containers and similar areas shall be fully screened from public view. All screening enclosures viewable from the street shall be either incorporated into the building architecture or shall incorporate building materials and detailing compatible with the building being served. All screening devices shall be a minimum of one foot (1') higher than the object being screened, and in the case of fences and/or masonry walls the height shall not exceed eight feet (8'). Dumpsters must be located a minimum of twenty five feet (25') from any building on an adjacent lot that contains a residential dwelling or be located inside of an enclosed building or structure.
- L. Ground Floor Residential Entrances for Single-Family Dwellings: For the zoning districts listed in Section 21A.37.060, Table 21A.37.060 of this chapter all attached single-family dwellings, townhomes, row houses, and other similar single-family housing types located on the ground floor shall have a primary entrance facing the street for each unit adjacent to a street. Units may have a primary entrance located on a courtyard, mid block walkway, or other similar area if the street facing facades also have a primary entrance.
- M. Residential Character in RB District:
  - 1. All roofs shall be pitched and of a hip or gable design except additions or expansions to existing buildings may be of the same roof design as the original building;
  - 2. The remodeling of residential buildings for retail or office use shall be allowed only if the residential character of the exterior is maintained;
  - 3. The front building elevation shall contain not more than fifty percent (50%) glass;
  - 4. Signs shall conform with special sign regulations of Chapter 21A.46, "Signs", of this title;
  - 5. Building orientation shall be to the front or corner side yard; and

- 6. Building additions shall consist of materials, color and exterior building design consistent with the existing structure, unless the entire structure is resurfaced.
- N. Primary Entrance Design in SNB District: Primary entrance design shall consist of at least two (2) of the following design elements at the primary entrance, so that the primary entrance is architecturally prominent and clearly visible from the abutting street.
  - 1. Architectural details such as arches, friezes, tile work, canopies, or awnings.
  - 2. Integral planters or wing walls that incorporate landscape or seating.
  - 3. Enhanced exterior light fixtures such as wall sconces, light coves with concealed light sources, or decorative pedestal lights.
  - 4. A repeating pattern of pilasters projecting from the facade wall by a minimum of eight inches (8") or architectural or decorative columns.
  - 5. Recessed entrances that include a minimum step back of two feet (2') from the primary facade and that include glass on the sidewalls.

SECTION 20. Amending the text of Salt Lake City Code Section 21A.37.060. That

Section 21A.37.060 of the Salt Lake City Code (Zoning: Design Standards: Design Standards

Required in Each Zoning District) shall be, and hereby is amended to read as follows:

## 21A.37.060: DESIGN STANDARDS REQUIRED IN EACH ZONING DISTRICT:

This section identifies each design standard and to which zoning districts the standard applies. If a box is checked, that standard is required. If a box is not checked, it is not required. If a specific dimension or detail of a design standard differs among zoning districts or differs from the definition, it will be indicated within the box. In cases when a dimension in this table conflicts with a dimension in the definition, the dimensions listed in the table supersede those in the definition.

TABLE 21A.37.060

## A. Residential Districts:

|  | District   |            |            |            |    |                 |                 |          |    |  |  |  |
|--|------------|------------|------------|------------|----|-----------------|-----------------|----------|----|--|--|--|
| Standard<br>(Code Section)               | RMF-<br>30 | RMF-<br>35 | RMF-<br>45 | RMF-<br>75 | RB | R-<br>MU-<br>35 | R-<br>MU-<br>45 | R-<br>MU | RO |  |  |  |
| Ground floor use (%)<br>(21A.37.050.A.1) |            |            |            |            |    | 75              | 75              |          |    |  |  |  |

|   |            |            |            | Dis        | trict |                 |                 |          |    |
|---|------------|------------|------------|------------|-------|-----------------|-----------------|----------|----|
| Standard<br>(Code Section)                                    | RMF-<br>30 | RMF-<br>35 | RMF-<br>45 | RMF-<br>75 | RB    | R-<br>MU-<br>35 | R-<br>MU-<br>45 | R-<br>MU | RO |
| Ground floor use + visual<br>interest (%) (21A.37.050.A.2)    |            |            |            |            |       |                 |                 |          |    |
| Building materials: ground floor<br>(%) (21A.37.050.B.1)      |            |            |            |            |       | 80              | 80              |          |    |
| Building materials: upper floors<br>(%) (21A.37.050.B.2)      |            |            |            |            |       |                 |                 |          |    |
| Glass: ground floor (%)<br>(21A.37.050.C.1)                   |            |            |            |            |       | 60              | 60              | 40       |    |
| Glass: upper floors (%)<br>(21A.37.050.C.2)                   |            |            |            |            |       |                 |                 |          |    |
| Building entrances (feet)<br>(21A.37.050.D)                   |            |            |            |            |       | 75              | 75              | X        |    |
| Blank wall: maximum length<br>(feet) (21A.37.050.E)           |            |            |            |            |       | 15              | 15              | 15       |    |
| Street facing facade: maximum<br>length (feet) (21A.37.050.F) |            |            |            |            |       |                 |                 |          |    |
| Upper floor step back (feet)<br>(21A.37.050.G)                |            |            |            |            |       |                 | 10              |          |    |
| Lighting: exterior<br>(21A.37.050.H)                          |            |            |            |            |       |                 |                 |          |    |
| Lighting: parking lot<br>(21A.37.050.I)                       |            |            |            |            | X     |                 |                 | Х        |    |
| Screening of mechanical<br>equipment (21A.37.050.J)           |            |            |            |            |       | Х               | Х               | Х        |    |
| Screening of service areas<br>(21A.37.050.K)                  |            |            |            |            |       | Х               | Х               | Х        |    |
| Ground floor residential<br>entrances (21A.37.050.L)          |            |            |            |            |       |                 |                 |          |    |
| Parking garages or structures (21A.44.060.A.15.)              |            |            |            |            |       |                 |                 |          |    |

|  | District   |            |            |            |    |                 |                 |          |    |  |
|--|------------|------------|------------|------------|----|-----------------|-----------------|----------|----|--|
| Standard<br>(Code Section)   | RMF-<br>30 | RMF-<br>35 | RMF-<br>45 | RMF-<br>75 | RB | R-<br>MU-<br>35 | R-<br>MU-<br>45 | R-<br>MU | RO |  |
| Residential character in RB<br>Residential/Business District<br>(21A.37.050.N) |            |            |            |            | Х  |                 |                 |          |    |  |

# B. Commercial Districts:

|  |     |    |    | Γ  | District |       |    |       |
|--|-----|----|----|----|----------|-------|----|-------|
| Standard<br>(Code Section)                                       | SNB | CN | СВ | CS | СС       | CSHBD | CG | TSA   |
| Ground floor use (%)<br>(21A.37.050A.1)                          |     |    |    |    |          |       |    | 80    |
| Ground floor use + visual<br>interest (%)<br>(21A.37.050.A.2)    |     |    |    |    |          |       |    | 60/25 |
| Building materials: ground<br>floor (%)<br>(21A.37.050.B.1)      |     |    |    |    |          |       |    | 90    |
| Building materials: upper<br>floors (%)<br>(21A.37.050.B.2)      |     |    |    |    |          |       |    | 60    |
| Glass: ground floor (%)<br>(21A.37.050.C.1)                      | 40  | 40 | 40 |    |          | 40    |    | 60    |
| Glass: upper floors (%)<br>(21A.37.050.C.2)                      |     |    |    |    |          |       |    |       |
| Building entrances (feet)<br>(21A.37.050.D)                      | X   | Х  | X  | X  | X        | X     | Х  | 40    |
| Blank wall: maximum<br>length (feet)<br>(21A.37.050.E)           | 15  | 15 | 15 |    |          | 15    |    | 15    |
| Street facing facade:<br>maximum length (feet)<br>(21A.37.050.F) |     |    |    |    |          |       |    | 200   |

|  |     |    |    | D  | District |       |    |     |
|--|-----|----|----|----|----------|-------|----|-----|
| Standard<br>(Code Section)   | SNB | CN | СВ | CS | СС       | CSHBD | CG | TSA |
| Upper floor step back (feet)<br>(21A.37.050.G)   |     |    |    |    |          | 15    |    |     |
| Lighting: exterior<br>(21A.37.050.H)   | Х   |    |    |    |          | Х     |    | Х   |
| Lighting: parking lot<br>(21A.37.050.I)  | X   | X  | X  | X  | X        | X     | X  | Х   |
| Screening of mechanical equipment (21A.37.050.J)   | X   | X  | X  |    |          | X     |    | Х   |
| Screening of service areas (21A.37.050.K)  | X   | X  | X  |    |          |       |    | Х   |
| Ground floor residential<br>entrances (21A.37.050.L)                                     |     |    |    |    |          |       |    | Х   |
| Parking garages or<br>structures<br>(21A.44.060.A.15)                                    |     |    |    |    |          |       |    |     |
| Primary entrance design<br>SNB Small Neighborhood<br>Business District<br>(21A.37.050.0) | X   |    |    |    |          |       |    |     |

# C. Manufacturing Districts:

| Standard  | Dist | trict |
|---|------|-------|
| (Code Section)  | M-1  | M-2   |
| Ground floor use (%) (21A.37.050.A.1)                   |      |       |
| Ground floor use + visual interest (%) (21A.37.050.A.2) |      |       |
| Building materials: ground floor (%) (21A.37.050.B.1)   |      |       |
| Building materials: upper floors (%) (21A.37.050.B.2)   |      |       |
| Glass: ground floor (%) (21A.37.050.C.1)                |      |       |
| Glass: upper floors (%) (21A.37.050.C.2)                |      |       |

| Standard   | Dist | rict |
|--|------|------|
| (Code Section)   | M-1  | M-2  |
| Building entrances (feet) (21A.37.050.D)                   |      |      |
| Blank wall: maximum length (feet) (21A.37.050.E)           |      |      |
| Street facing facade: maximum length (feet) (21A.37.050.F) |      |      |
| Upper floor step back (feet) (21A.37.050.G)                |      |      |
| Lighting: exterior (21A.37.050.H)                          | Х    | X    |
| Lighting: parking lot (21A.37.050.I)                       | Х    | Х    |
| Screening of mechanical equipment (21A.37.050.J)           |      |      |
| Screening of service areas (21A.37.050.K)                  |      |      |
| Ground floor residential entrances (21A.37.050.L)          |      |      |
| Parking garages or structures (21A.44.060.A.15)            |      |      |

## D. Downtown Districts:

|   |        | Distri | ct              |                 |
|---|--------|--------|-----------------|-----------------|
| Standard<br>(Code Section)                                    | D-1    | D-2    | D-<br>3         | D-<br>4         |
| Ground floor use (%) (21A.37.050.A.1)                         |        | 75     |                 | 75 <sup>3</sup> |
| Ground floor use + visual interest (%) (21A.37.050.A.2)       |        | 60/25  |                 |                 |
| Building materials: ground floor (%) (21A.37.050.B.1)         |        | 80     | 70 <sup>2</sup> |                 |
| Building materials: upper floors (%) (21A.37.050.B.2)         |        | 50     | 70 <sup>2</sup> |                 |
| Glass: ground floor (%) (21A.37.050.C.1)                      | 40/601 | 40     | 40              | 40              |
| Glass: upper floors (%) (21A.37.050.C.2)                      |        | 25     |                 |                 |
| Building entrances (feet) (21A.37.050.D)                      |        | 50     |                 |                 |
| Blank wall: maximum length (feet) (21A.37.050.E)              |        | 15     |                 |                 |
| Street facing facade: maximum length (feet)<br>(21A.37.050.F) |        | 200    |                 |                 |
| Upper floor step back (feet) (21A.37.050.G)                   |        |        |                 |                 |

|   |     | District |         |         |  |  |  |
|---|-----|----------|---------|---------|--|--|--|
| Standard<br>(Code Section)                        | D-1 | D-2      | D-<br>3 | D-<br>4 |  |  |  |
| Lighting: exterior (21A.37.050.H)                 |     | Х        |         |         |  |  |  |
| Lighting: parking lot (21A.37.050.I)              |     | Х        |         |         |  |  |  |
| Screening of mechanical equipment (21A.37.050.J)  |     | Х        |         |         |  |  |  |
| Screening of service areas (21A.37.050K)          |     | Х        |         |         |  |  |  |
| Ground floor residential entrances (21A.37.050.L) |     |          |         |         |  |  |  |
| Parking garages or structures (21A.44.060.A.15)   |     | Х        |         |         |  |  |  |

Notes:

- 1. Minimum requirement is 60 percent when project is within the Main Street retail core.
- 2. In the D-3 Downtown Warehouse/Residential District this percentage applies to all sides of the building, not just the front or street facing facade.
- 3. This percentage applies only as a requirement as noted in Subsection 21A.30.045.C.7.b of this title for projects that are seeking conditional height.

|   |    |    |    |    |          |           | Dist | trict    |   |    |    |     |    |    |    |
|---|----|----|----|----|----------|-----------|------|----------|---|----|----|-----|----|----|----|
| Standard<br>(Code Section)                                    | RP | BP | FP | AG | AG<br>-5 | AG<br>-20 | PL   | PL-<br>2 | Ι | UI | os | NOS | MH | EI | MU |
| Ground floor use (%)<br>(21A.37.050.A.1)                      |    |    |    |    |          |           |      |          |   |    |    |     |    |    |    |
| Ground floor use +<br>visual interest (%)<br>(21A.37.050.A.2) |    |    |    |    |          |           |      |          |   |    |    |     |    |    |    |
| Building materials:<br>ground floor (%)<br>(21A.37.050.B.1)   |    |    |    |    |          |           |      |          |   |    |    |     |    |    |    |
| Building materials:<br>upper floors (%)<br>(21A.37.050.B.2)   |    |    |    |    |          |           |      |          |   |    |    |     |    |    |    |

E. Special Purpose Districts:

|  |    | District |    |    |  |  |           |          |   |    |    |     |    |    |           |
|--|----|----------|----|----|--|--|-----------|----------|---|----|----|-----|----|----|-----------|
| Standard<br>(Code Section)                                       | RP | BP       | FP | AG |  |  | AG<br>-20 | PL-<br>2 | Ι | UI | os | NOS | МН | EI | MU        |
| Glass: ground floor (%)<br>(21A.37.050.C.1)                      |    |          |    |    |  |  |           |          |   |    |    |     |    |    | 40-<br>70 |
| Glass: upper floors (%)<br>(21A.37.050.C.2)                      |    |          |    |    |  |  |           |          |   |    |    |     |    |    |           |
| Building entrances<br>(feet) (21A.37.050.D)                      |    |          |    |    |  |  |           |          |   |    |    |     |    |    | Х         |
| Blank wall: maximum<br>length (feet)<br>(21A.37.050.E)           |    |          |    |    |  |  |           |          |   |    |    |     |    |    | 15        |
| Street facing facade:<br>maximum length (feet)<br>(21A.37.050.F) |    |          |    |    |  |  |           |          |   |    |    |     |    |    |           |
| Upper floor step back<br>(feet) (21A.37.050.G)                   |    |          |    |    |  |  |           |          |   |    |    |     |    |    |           |
| Lighting: exterior<br>(21A.37.050.H)                             |    |          |    |    |  |  |           |          | X | X  |    |     |    |    | Х         |
| Lighting: parking lot<br>(21A.37.050.I)                          |    | X        |    |    |  |  |           |          |   |    |    |     |    |    | Х         |
| Screening of<br>mechanical equipment<br>(21A.37.050.J)           |    |          |    |    |  |  |           |          |   |    |    |     |    |    | X         |
| Screening of service<br>areas (21A.37.050.K)                     |    |          |    |    |  |  |           |          |   |    |    |     |    |    | X         |
| Ground floor<br>residential entrances<br>(21A.37.050.L)          |    |          |    |    |  |  |           |          |   |    |    |     |    |    |           |
| Parking garages or<br>structures<br>(21A.44.060.A.15)            |    |          |    |    |  |  |           |          |   |    |    |     |    |    |           |

### SECTION 21. Amending the text of Salt Lake City Code Section 21A.38.070. That

Section 21A.38.070 of the Salt Lake City Code (Zoning: Nonconforming Uses and

Noncomplying Structures: Legal Conforming Single-Family Detached Dwellings, Two-Family

Dwellings, and Twin Homes) shall be, and hereby is amended to read as follows:

# 21A.38.070: LEGAL CONFORMING SINGLE-FAMILY DETACHED DWELLINGS, TWO-FAMILY DWELLINGS, AND TWIN HOMES:

Any legally existing single-family detached dwelling, two-family dwelling, or twin home located in a zoning district that does not allow these uses shall be considered legal conforming. Legal conforming status shall authorize replacement of the single-family detached dwelling, two-family dwelling, or twin home structure to the extent of the original footprint.

- A. Alterations, Additions or Extensions or Replacement Structures Greater Than the Original Footprint: In zoning districts other than M-1 and M-2, which do not allow detached single-family dwelling units, two-family dwelling units or twin homes, any alterations, extensions/additions or the replacement of the structure may exceed the original footprint by twenty five percent (25%) of the existing structure subject to the following standards:
  - 1. Any alterations, extensions/additions or the replacement structure shall not project into a required yard beyond any encroachment established by the structure being replaced.
  - 2. Any alterations, additions or extensions beyond the original footprint which are noncomplying are subject to special exception standards of Subsection 21A.52.030.A.15 of this title.
  - All replacement structures in nonresidential zones are subject to the provisions of Section 21A.36.190, "Residential Building Standards for Legal Conforming Single-Family Detached Dwellings, Two-Family Dwellings and Twin Homes in Nonresidential Zoning Districts", of this title.

Any alterations, additions or extensions or replacement structures which exceed twenty five percent (25%) of the original footprint, or alterations, additions or extensions or replacement of a single-family detached dwelling, two-family dwelling or twin home in an M-1 or M-2 zoning district may be allowed as a conditional use subject to the provisions of Chapter 21A.54 of this title.

B. Off Street Parking: When replacing a legal conforming single-family detached dwelling, two-family dwelling or twin home, the number of new parking stalls

provided shall be in accordance with the parking spaces required by Section 21A.44.040.

SECTION 22. Amending the text of Salt Lake City Code Section 21A.40.065. That

Section 21A.40.065 of the Salt Lake City Code (Zoning: Accessory Uses, Buildings and

Structures: Outdoor Dining) shall be, and hereby is amended to read as follows:

# 21A.40.065: OUTDOOR DINING:

"Outdoor dining", as defined in Chapter 21A.62 of this title, shall be allowed within the buildable lot area, in all zoning districts where such uses are allowed, as either a permitted or conditional use. Outdoor dining in the public way shall be permitted subject to all city requirements.

Outdoor dining is allowed within the required landscaped yard or buffer area, in commercial and manufacturing zoning districts where such uses are allowed. Outdoor dining is allowed in the RB, CN, MU, R-MU, RMU-35 and the RMU-45 zones and for nonconforming restaurants and similar uses that serve food or drinks through the provisions of the special exception process (see Chapter 21A.52 of this title). All outdoor dining shall be subject to the following conditions:

- A. All requirements of Chapter 21A.48 and Section 21A.36.020 of this title are met.
- B. All required business, health and other regulatory licenses for the outdoor dining have been secured.
- C. A detailed site plan demonstrating the following:
  - 1. All the proposed outdoor dining activities will be conducted on private property owned or otherwise controlled by the applicant and that none of the activities will occur on any publicly owned rights-of-way unless separate approval for the use of any such public rights-of-way has been obtained from the city;
  - 2. The location of any paving, landscaping, planters, fencing, canopies, umbrellas or other table covers or barriers surrounding the area;
  - 3. The proposed outdoor dining will not impede pedestrian or vehicular traffic; and
  - 4. The main entry has a control point as required by state liquor laws.
- D. The proposed outdoor dining complies with all conditions pertaining to any existing variances, conditional uses or other approvals granted for property.

- E. Live music will not be performed nor loudspeakers played in the outdoor dining area unless the decibel level is within conformance with the Salt Lake City noise control ordinance, Title 9, Chapter 9.28 of this Code.
- F. Smoking shall be prohibited within the outdoor dining area and within twenty five feet (25') of the outdoor dining area.
- G. The proposed outdoor dining complies with the environmental performance standards as stated in Section 21A.36.180 of this title.
- H. Outdoor dining shall be located in areas where such use is likely to have the least adverse impacts on adjacent properties.

SECTION 23. Amending the text of Salt Lake City Code Chapter 21A.44. That Chapter

21A.44 of the Salt Lake City Code (Zoning: Off Street Parking, Mobility and Loading) shall be,

and hereby is amended to read as follows:

21A.44.010: Purpose
21A.44.020: Applicability
21A.44.030: Calculation of Parking
21A.44.040: Required Off Street Parking
21A.44.050: Alternatives to Minimum and Maximum Parking Calculations
21A.44.060: Parking Location and Design
21A.44.070: Off Street Loading Areas
21A.44.080: Drive-Through Facilities and Vehicle Stacking Areas
21A.44.090: Modifications to Parking Areas
21A.44.100: Use and Maintenance
21A.44.110: Nonconforming Parking and Loading Facilities

# 21A.44.010: PURPOSE:

This chapter is intended to require that new development and redevelopment projects provide off street parking and loading facilities in proportion to the parking, loading, and transportation demands of the buildings and land uses included in those projects. This chapter is also intended to help protect the public health, safety, and general welfare by:

- A. Avoiding and mitigating traffic congestion and reducing the financial burden on taxpayer funded roadways;
- B. Providing necessary access for service and emergency vehicles;

- C. Providing for safe and convenient interaction between vehicles, bicycles, and pedestrians;
- D. Providing flexible methods of responding to the transportation and access demands of various land uses in different areas of the city;
- E. Reducing storm water runoff, reducing heat island effect from large expanses of pavement, improving water quality, and minimizing dust pollution;
- F. Establishing context-sensitive parking standards to reflect the current and future built environment of neighborhoods; and
- G. Avoiding and mitigating the adverse visual and environmental impacts of large concentrations of exposed parking.

# 21A.44.020: APPLICABILITY:

- A. Amounts of Parking, Loading, and Drive-Through Facilities Required: The standards of this chapter are intended to establish: minimum and maximum amounts of vehicle parking; minimum required bicycle parking, minimum required loading facilities, and minimum capacity of drive-through facilities and shall apply to projects involving the activities listed below. In some instances, other standards of this chapter provide alternatives for required compliance. Certain exemptions are intended to encourage utilization of existing structures and preserve desirable characteristics of locations built prior to parking requirements.
  - 1. New Development: Unless otherwise exempted by Section 21A.44.020.A.4, the standards in this chapter shall apply to all development and land uses upon adoption of this ordinance.
  - 2. Expansion of Use or Structure: The number of off street parking and loading spaces for the expansion of a use or structure shall comply with the requirements of Table 21A.44.040-A, "Minimum and Maximum Off Street Parking" and the standards of this chapter when:
    - a. One or more additional dwelling units is created; or
    - b. The addition to or expansion of one or more structures or uses that, when considered together with any other expansions during the previous two-year period, would increase the total usable floor area of the structure(s) by more than twenty- five percent (25%); or
    - c. The addition to or expansion of one (1) or more structures or uses that requires conditional use permit approval.
  - 3. Change of Use:

- a. Except when located within an Urban Center or Transit Context, or as stated in Subsection b below, off street parking shall be provided pursuant to this chapter for any change of use that increases the minimum number of required vehicle parking spaces by:
  - (1) More than ten (10) parking spaces; or
  - (2) More than twenty-five percent (25%) of the parking spaces that currently exist on-site or on permitted off-site locations.
- b. For changes in use in buildings built prior to 1944, no additional parking shall be required beyond what is existing.
- 4. Exemptions from Parking Requirements: The following shall be exempt from providing the minimum parking required by Table 21A.44.040-A, "Minimum and Maximum Off Street Parking", but shall comply with maximum parking allowed and location and design standards in Section 21A.44.060 if parking is provided:
  - a. Lots created prior to April 12,1995 that are less than five thousand (5,000) square feet in lot area, except those being used for single-family, two-family, and twin home dwelling uses;
  - b. Expansions or enlargements that increase the square footage of usable floor area of an existing structure or parking requirements for the use by twenty-five percent (25%) or less, provided that existing off street parking and loading areas are not removed.
- B. Location and Design: Section 21A.44.060, "Parking Location and Design", shall apply to all vehicle parking, bicycle parking, loading, and drive-through facilities, regardless of whether the project is subject to the requirements for additional parking spaces or other facilities pursuant to Subsection 21A.44.020.A above. Parking garages are subject to design standards found in Subsection 21A.44.060.A.16 and specific requirements of other zoning districts found in Subsection 21A.44.060.B.

# 21A.44.030: CALCULATION OF PARKING:

#### A. Generally:

- 1. All parking and loading requirements that are based on square footage shall be calculated on the basis of usable floor area of the subject use, unless otherwise specified in Table 21A.44.040-A, "Minimum and Maximum Off Street Parking".
- 2. Parking spaces shall not be counted more than once for required off-site, shared, and/or alternative parking plans, except where the development

complies with off-site, shared, and/or alternative parking standards.

- 3. Parking spaces designed or designated exclusively for motorcycles, scooters, and other two wheeled vehicles shall not count toward the number of minimum required or maximum allowed off street parking spaces.
- 4. Parking spaces intended for storage of business vehicles, such as fleet vehicles, delivery vehicles, or vehicles on display associated with sales or rental shall not count toward the number of minimum required or maximum allowed off street parking spaces unless otherwise stated in Table 21A.44.040-A, "Minimum and Maximum Off Street Parking".
- 5. Parking spaces designed or designated exclusively for recreational vehicles shall not count toward the number of minimum required or maximum allowed off street parking spaces.
- 6. When calculations of the number of required off street parking spaces for vehicles or bicycles result in a fractional number, any fraction of 0.5 or larger shall be rounded up to the next higher whole number. Calculations for more than one use in a project shall be calculated for each individual use and may be rounded individually and added, or added then rounded as determined by the applicant.
- 7. Lots containing more than one (1) use may provide parking and loading based on the shared parking calculations in Subsection 21A.44.050.B, "Shared Parking".
- B. Unlisted Uses: For uses not listed in Table 21A.44.040-A, "Minimum and Maximum Off Street Parking" the planning director is authorized to do any of the following:
  - 1. Apply the minimum or maximum off street parking space requirement specified in Table 21A.44.040-A, "Minimum and Maximum Off Street Parking", for the listed use that is deemed most similar to the proposed use as determined by the planning director based on operating characteristics, the most similar related occupancy classification, or other factors related to potential parking demand determined by the director.
  - 2. Apply a minimum parking requirement of three (3) spaces per one thousand (1,000) square feet of usable floor area for the use and a maximum parking allowance of five (5) spaces per one thousand (1,000) square feet of useable floor area for the use.
  - 3. Establish the minimum off street parking space and loading requirements based on a parking study prepared by the applicant according to Subsection 21A.44.050.F.

# 21A.44.040: REQUIRED OFF STREET PARKING:

- A. Minimum and Maximum Parking Spaces Required:
  - 1. Unless otherwise provided in this code, each development or land use subject to this chapter pursuant to Section 21A.44.020 shall provide at least the minimum number, and shall not provide more than the maximum number, of off street parking spaces required by Table 21A.44.040-A, "Minimum and Maximum Off Street Parking".
  - 2. A parking standard shown in Table 21A.44.040-A, "Minimum and Maximum Off Street Parking", is not an indication of whether the use is allowed or prohibited in the respective zoning district or context area. See Chapter 21A.33, "Land Use Tables" for allowed and prohibited uses.
  - 3. The maximum parking limit does not apply to parking provided in parking garages, stacked or racked parking structures, or to off-site parking that complies with all other requirements of this title.
  - 4. The maximum parking limit does not apply to properties in the M-1, M-2, BP, or Airport zoning districts that are located west of the centerline of Redwood Road.
  - 5. If a conditional use is approved by the planning commission in accordance with Chapter 21A.54, "Conditional Uses", and the conditional use approval states a different parking requirement than that required by this Chapter 21A.44, and is determined necessary to mitigate a detrimental impact, then the parking requirement in the conditional use approval shall apply.
  - All uses with vehicle stacking and/or drive-through facilities shall comply with Section 21A.44.080, "Drive-Through Facilities and Vehicle Stacking Areas", in addition to the requirements of Table 21A.44.040-A, "Minimum and Maximum Off Street Parking".
  - 7. All uses with outdoor sales, display, leasing, and/or auction areas shall also provide one-half (1/2) parking space and no more than two (2) parking spaces per one thousand (1,000) sq. ft. of outdoor sales, display, leasing, and/or auction area. This additional parking shall not count toward the maximum allowed per Table 21A.44.040-A, "Minimum and Maximum Off Street Parking", when a maximum is specified.

# **Context Approach:**

Salt Lake City has a wide variety of development contexts that make any single approach to minimum and maximum parking requirements ineffective. The parking demand for a downtown area served by transit will be much lower than a downtown adjacent neighborhood or suburban shopping center. To ensure that minimum and maximum parking requirements reflect the built context (and future built context) of the area, we created four distinct "context areas", and then tailored minimum and maximum parking standards to each. The *Minimum and Maximum Off Street Parking Table* below lists the specific zoning districts included in each context area. The following is a brief narrative introducing each context area:

- 1. **General Context:** This category includes the city's zoning districts that tend to be more auto-dependent and/or suburban in scale and parking needs. This context applies broadly to all of the zoning districts that are not specifically listed in the other context areas.
- 2. Neighborhood Center: This category includes areas with small- or moderate-scale shopping, gathering, or activity spaces, often within or adjacent to General Context areas, but that are not necessarily well served by transit. This category includes zoning districts with pedestrian-scale development patterns, building forms, and amenities.
- 3. Urban Center: This category includes zoning districts with dense, pedestrian-oriented development within more intensely developed urban centers. The parking demand in this context is higher than in the Neighborhood Center Context, but lower than areas with good transit service.
- 4. **Transit Context:** This category includes those zoning districts that immediately surround mass-transit facilities and/or are in the downtown core. These areas have the lowest parking demand and may be exempt from minimum parking requirements or be required to provide minimal off street parking.

# TABLE 21A.44.040-A: MINIMUM AND MAXIMUM OFF STREET PARKING:

# DU = dwelling unit sq. ft. = square feet

| DU = dwelling unit sq. ft. = square feet                                     |   |   |   |  |  |  |  |  |  |
|--|---|---|---|--|--|--|--|--|--|
|  | М   | inimum Parking R  | equirement                              |  |  |  |  |  |  |
| Land Use   | General<br>Context  | Neighborhood Urban<br>Center Context Center<br>Context          |   | Transit<br>Context   | Maximum                                    |  |  |  |  |
|  | All zoning<br>districts not<br>listed in<br>another<br>context area | RB, SNB, CB,<br>CN, R-MU-35,<br>R-MU-45, SR-3,<br>FB-UN1, FB-SE | D-2, MU,<br>TSA-T,<br>CSHBD1.<br>CSHBD2 | D-1, D-3 D-4,<br>G-MU,<br>TSA-C, UI,<br>FB-UN2, FB-<br>UN3, FB-SC.<br>R-MU | Parking<br>Allowed                         |  |  |  |  |
| Vehicle Stacking and Drive-Through Facilities: See Subsection 21A.44.040.A.6 |   |   |   |  |  |  |  |  |  |
| Outdoor Sales/Display/Leasing/Auction Areas: See Subsection 21A.44.040.A.7   |   |   |   |  |  |  |  |  |  |
| RESIDENTIAL USES   |   |   |   |  |  |  |  |  |  |
| Household Living   |   |   |   |  |  |  |  |  |  |
| Artists' loft/studio   | 1.5 spaces<br>per DU  | l space<br>per DU   | 0.5 spaces<br>per DU                    | No Minimum   | No Maximum                                 |  |  |  |  |
| Manufactured home  |   |   |   |  |  |  |  |  |  |
| Mobile home  | 2 spaces per  |   | 1 space per DU                          |  | All Contexts:                              |  |  |  |  |
| Single-family<br>(attached)  | DU  |   |   |  | 4 spaces, not<br>including<br>recreational |  |  |  |  |
| Single-family<br>(detached)  |   | 1 space per   |   |  | vehicle<br>parking spaces                  |  |  |  |  |
| Single-family cottage<br>development building<br>form                        | 1 space per<br>DU   |   |   |  |  |  |  |  |  |
| Twin home  | 2 spaces per  |   |   |  |  |  |  |  |  |
| Two-family   | DU  |   |   |  |  |  |  |  |  |

| Multi-family                       | Studio and 1<br>bedrooms: 1<br>space per DU,<br>2+ bedrooms<br>1.25 space per<br>DU | Studio and 1+<br>bedrooms: 1<br>space per DU   | Studio: No<br>Minimum 1<br>bedroom:<br>0.5 space<br>per DU<br>2+<br>bedrooms:<br>1 space per<br>DU                       | No Minimum | All Contexts:<br>Studio & 1<br>Bedroom: 2<br>spaces per DU<br>2+ bedrooms: 3<br>spaces per DU |
|------------------------------------|---|--|--|------------|---|
| Group Living                       |   |  |  |            |   |
| Assisted living facility           |   |  | 1 space for<br>each 8<br>infirmary or<br>nursing   |            |   |
| Nursing care facility              | nursing h<br>plus 1 space for<br>un<br>plus 1 space                                 | h 6 infirmary or<br>oome beds;<br>r each 4 rooming<br>its;<br>for each 3 DU<br>le Note A | home beds;<br>plus 1 space<br>for each 6<br>rooming<br>units;<br>plus 1<br>space for<br>each 4 DU<br>See Table<br>Note A | No Minimum | No Maximum  |
| Eleemosynary facility              | 1 space per 4   |  | 1 space  |            | All Contexts:   |
| Group home<br>Residential support  | persons<br>design<br>capacity; See<br>Table Note A                                  | 1 space per 6<br>persons design<br>capacity;<br>See Table Note<br>A                      | per 4<br>persons<br>design<br>capacity; M<br>See Table<br>Note A   | No Minimum | 1 space per 3<br>persons<br>design<br>capacity;<br>See Table<br>Note A                        |
| Dormitory, fraternity,<br>sorority | 1 space per 2<br>persons<br>design<br>capacity                                      | 1 space per 3<br>persons design<br>capacity  | 1 space<br>per 4<br>persons<br>design<br>capacity  | No Minimum | All Contexts:<br>1 space per 1<br>persons<br>design<br>capacity                               |
| Rooming (boarding)<br>house        | 1 space per 2<br>guest rooms  | 1 space per 3<br>guest rooms   | l space<br>per 4<br>guest  | No Minimum | No Maximum  |

|   |                          |                           | rooms                                     |            |                             |  |  |  |
|---|--------------------------|---------------------------|---|------------|-----------------------------|--|--|--|
|   |                          |                           |   |            |                             |  |  |  |
| Shared housing                                    | 0.5 spaces per unit      |                           | 0.25<br>spaces<br>per unit                | No Minimum | No Maximum                  |  |  |  |
|   | PUBLIC, INS              | ND CIVIC U                | JSES                                      |            |                             |  |  |  |
| Community and Cultural Facilities                 |                          |                           |   |            |                             |  |  |  |
| Art gallery                                       |                          |                           | 0.5                                       |            | All Contexts: 2             |  |  |  |
| Studio, Art                                       | 1 space per              | 1,000 sq. ft.             | spaces<br>per 1,000<br>sq. ft.            | No Minimum | spaces per<br>1,000 sq. ft. |  |  |  |
| Exhibition hall                                   |                          |                           |   |            | _                           |  |  |  |
| Museum  |                          |                           |   |            |                             |  |  |  |
| Crematorium                                       |                          |                           |   |            |                             |  |  |  |
| Daycare center, adult                             | 2 spaces per             | 1.000 sa. ft              | 1 space<br>per 1,000                      |            |                             |  |  |  |
| Daycare center, child                             |                          | 1,000 sq. n.              |   | No Minimum | No Maximum                  |  |  |  |
| Homeless resource center                          |                          |                           |   |            |                             |  |  |  |
| Library   |                          |                           | sq. ft.                                   |            |                             |  |  |  |
| Community correctional facility,                  | 3 spaces per             | 2.5 spaces per            |   |            |                             |  |  |  |
| Community recreation center                       | 1,000 sq. ft.            | 1,000 sq. ft.             |   |            |                             |  |  |  |
| Jail  | 1                        |                           |   |            |                             |  |  |  |
| Government facility                               |                          |                           | 1 space                                   |            |                             |  |  |  |
| Social service mission<br>and charity dining hall | 3 spaces per 1<br>office | ,000 sq. ft. of<br>e area | per 1,000<br>sq. ft. of<br>office<br>area | No Minimum | No Maximum                  |  |  |  |

| Municipal service use,<br>including city utility use<br>and police and fire<br>station | 2 spaces per 1,000 sq. ft. of office area, plus 1 space per |   | 1 space<br>per 1,000<br>sq. ft. of<br>office<br>area, plus<br>1 space<br>per | No Minimum | No Maximum   |
|--|---|---|--|------------|--|
| Club/lodge   |   |   | service<br>vehicle<br>1 space  |            |  |
| Meeting hall of<br>membership<br>organization  | 1 space per 6<br>seats in main<br>assembly area             | 1 space per 8<br>seats in main<br>assembly area | per 10<br>seats in<br>main<br>assembly<br>area                               | No Minimum | All Contexts: 1<br>space per 4<br>seats in main<br>assembly area   |
| Convent/monastery  | 1 space per 4<br>persons<br>design<br>capacity              | 1 space per 6<br>persons design<br>capacity     | 1 space<br>per 8<br>persons<br>design<br>capacity                            | No Minimum | No Maximum   |
| Funeral home   | 1 space per 4<br>seats in main<br>assembly area             | 1 space per 5<br>seats in main<br>assembly area | 1 space<br>per 6<br>seats in<br>main<br>assembly<br>area                     | No Minimum | Urban Center<br>and Transit<br>Center<br>Context: 2<br>spaces per 4<br>seats in main<br>assembly<br>areas<br>Neighborhood<br>Center and<br>General<br>Context: No<br>maximum |
| Place of worship   |   |   |  |            | All Contexts:  |

|                           | 1 space per 6<br>seats or 1<br>space per 300<br>sq. ft.,<br>whichever is<br>less  | 1 space per 8<br>seats or 1<br>space per 400<br>sq. ft.,<br>whichever is<br>less                                 | 1 space<br>per 10<br>seats or 1<br>space per<br>500 sq.<br>ft.,<br>whichever<br>is less | No Minimum | 1 space per<br>3.5 seats or 1<br>space per 200<br>sq. ft.,<br>whichever is<br>greater |
|---------------------------|---|--|---|------------|---|
| Fairground                |   | See Table N  | lote B  |            | No Maximum  |
| Philanthropic use         |   | All Contexts:<br>2 spaces per<br>1,000 sq. ft. of<br>office, plus 1<br>space per 6<br>seats in<br>assembly areas |   |            |   |
| Zoological park           |   |  |   |            |   |
| Ambulance service         |   | No Maximum   |   |            |   |
| Cemetery                  |   |  |   |            |   |
| Plazas                    |   |  |   |            |   |
| Park                      |   |  |   |            |   |
| Open space                |   |  |   |            |   |
| Educational Facilities    |   |  |   |            |   |
| College and<br>university | 2 spaces per<br>1,000 sq. ft.<br>office,<br>research, and<br>library area,<br>plus 1 space<br>per 6 seats in<br>assembly<br>areas | 1 space per 1,0<br>office, research,<br>area, plus 1 spa<br>seats in assem                                       | and library<br>ace per 10   |            |   |
| K - 12 private            | Elementary or N   | Iiddle: 1 space per  | 20 students   |            |   |

|   |   | design capacity                 |  |            |   |
|---|---|---------------------------------|--|------------|---|
| K - 12 public   | High Schools:                                 | 1 space per 8 stude<br>capacity | ents design                                    | No Minimum | All Contexts: 4<br>spaces per   |
| Dance/music studio  |   |                                 |  |            | 1,000 sq. ft.   |
| Music conservatory  |   |                                 |  |            |   |
| Professional and vocational                                 | 3 spaces per<br>1,000 sq. ft.                 | 2.5 spaces per<br>1,000 sq. ft. | 1 space<br>per 1,000                           |            |   |
| Professional and<br>vocational (with<br>outdoor activities) |   |                                 | sq. ft.  |            |   |
| Seminary and religious institute                            |   |                                 |  |            |   |
| Healthcare Facilities                                       | -   |                                 |  | -          |   |
| Clinic (medical,<br>dental)                                 | 4 spaces per 1,000 sq. ft.                    |                                 | 1 space<br>per 1,000<br>sq. ft.                |            | All Contexts:<br>6 spaces per<br>1,000 sq. ft<br>Transit and                                      |
| Blood donation<br>center                                    | 3 spaces per 1,000 sq. ft.                    |                                 | 1 space<br>per 1,000<br>sq. ft.                | No Minimum | Urban Center<br>Context: 3<br>spaces per<br>1,000 sq. ft<br>Neighborhood<br>Center and<br>General |
|   |   |                                 |  |            | Context: 6<br>spaces per<br>1,000 sq. ft.   |
| Hospital  |   |                                 | 1 space  |            | All Contexts:   |
| Hospital, including<br>accessory lodging<br>facility        | 1 space per 3 patient beds<br>design capacity |                                 | per 2<br>patient<br>beds<br>design<br>capacity |            | 1 space per 2<br>patient beds<br>design<br>capacity   |
|   | (   | COMMERCIAL I                    | USES   |            |   |

| Agricultural and Anima                 | ll Uses                   |                           |                      |            |                                       |
|--|---------------------------|---------------------------|----------------------|------------|---------------------------------------|
| Greenhouse                             |                           |                           | 1 space              |            | Transit and<br>Urban Center           |
| Kennel                                 | 2 spaces per              | 1,000 sq. ft.             | per 1,000<br>sq. ft. |            | Context: 2<br>spaces per              |
| Pound                                  |                           |                           |                      | No Minimum | 1,000 sq. ft                          |
| Veterinary office                      |                           |                           |                      |            | Neighborhood                          |
| Cremation service,<br>animal           | 1 spac                    | ce per 1,000 sq. ft.      |                      |            | Center and                            |
| Kennel on lots of 5<br>acres or larger |                           |                           |                      |            |                                       |
| Poultry farm or processing plant       |                           |                           |                      |            | General<br>Context: No<br>Maximum     |
| Raising of furbearing animals          |                           |                           |                      |            | WittAnnum                             |
| Slaughterhouse                         |                           |                           |                      |            |                                       |
| Agricultural use                       |                           |                           |                      |            |                                       |
| Community garden                       |                           |                           |                      |            |                                       |
| Farmer's market                        |                           | No Minin                  | num                  |            |                                       |
| Grain elevator                         |                           |                           |                      |            |                                       |
| Pet cemetery                           |                           |                           |                      |            |                                       |
| Stable                                 |                           |                           |                      |            |                                       |
| Stockyard                              |                           |                           |                      |            |                                       |
| Urban farm                             |                           |                           |                      |            |                                       |
| Botanical garden                       |                           | See Table N               | lote B               |            |                                       |
| <b>Recreation and Entertai</b>         | inment                    |                           |                      |            |                                       |
| Auditorium                             | 1 space per 4<br>seats in |                           | 1 space              |            | All Contexts:                         |
| Theater, live<br>performance           | assembly<br>areas         | 1 space per 6<br>seats in | per 8<br>seats in    | No Minimum | 1 space per 3<br>seats in<br>assembly |

| Theater, movie                                   |                               | assembly areas                            | assembly<br>areas               |   | areas   |  |
|--|-------------------------------|---|---------------------------------|---|---|--|
| Amphitheater                                     |                               | Se  | e Table Note                    | В |   |  |
| Athletic Field                                   |                               |   |                                 |   |   |  |
| Stadium  |                               |   |                                 |   |   |  |
| Tennis court<br>(principal use)                  | 2 spaces                      | 2 spaces per court No Minimum             |                                 |   |   |  |
|  |                               |   |                                 |   |   |  |
| Bowling  | 2 spaces                      | 2 spaces per lane                         |                                 |   | Neighborhood<br>Center and<br>General<br>Context: No<br>Maximum |  |
| Convention center                                |                               |   | -                               |   | All Contexts: 3   |  |
| Swimming pool,<br>skating rink or<br>natatorium  | 1 spa                         | 1 space per 1,000 sq. ft.                 |                                 |   | spaces per<br>1,000 sq. ft.                                     |  |
| Health and fitness facility                      |                               |   | No Minimur                      |   |   |  |
| Performing arts production facility              | 2 spaces per                  | 1,000 sq. ft.                             | 1 space<br>per 1,000<br>sq. ft. |   | All Contexts: 4<br>spaces per<br>1,000 sq. ft.                  |  |
| Reception center                                 |                               |   | 54.10                           |   | 1,000 04, 11  |  |
| Recreation (indoor)                              | 3 spaces per<br>1,000 sq. ft. | 2 spaces per<br>1,000 sq. ft.             |                                 |   |   |  |
| Recreational vehicle<br>park (minimum 1<br>acre) | 1 spa                         | 1 space per designated camping or RV spot |                                 |   |   |  |
| Amusement park                                   |                               | See Table Note B                          |                                 |   |   |  |
| Recreation (outdoor)                             |                               | See Table Note B                          |                                 |   |   |  |

| Food and Beverage Serv                | vices   |  |   |            |   |
|---------------------------------------|---|--|---|------------|---|
| Brewpub                               | Indoor tasting/s<br>spaces per 1  | -  | Indoor<br>tasting/  | No Minimum | Transit and<br>Urban Center   |
| Restaurant                            | Outdoor tasting/seating area: 2<br>spaces per 1,000 sq. ft.   |  | seating<br>area: 2<br>spaces per<br>1,000 sq.<br>ft.;<br>Outdoor<br>tasting/ se<br>ating area:                          |            | Context: 5<br>spaces per<br>1,000 sq. ft<br>indoor<br>tasting/seating<br>area   |
| Tavern                                |   |  | 1 space<br>per 1,000<br>sq. ft.   |            | Neighborhood<br>Center and<br>General<br>Context: 7<br>spaces per<br>1,000 sq. ft.<br>indoor<br>tasting/seating<br>area           |
|                                       |   |  |   |            | All Contexts:<br>Outdoor<br>tasting/<br>seating area: 4<br>spaces per<br>1,000 sq. ft.  |
| Social club                           | 1 space per 6<br>seats in main<br>assembly<br>area, or 1<br>space per 300<br>sq. ft.,<br>whichever is<br>less | 1 space per 8<br>seats in main<br>assembly area,<br>or 1 space per<br>400 sq. ft.,<br>whichever is<br>less | 1 space<br>per 10<br>seats in<br>main<br>assembly<br>area, or 1<br>space per<br>500 sq.<br>ft.,<br>whichever<br>is less | No Minimum | All Contexts:<br>1 space per 4<br>seats in main<br>assembly area,<br>or 1<br>space per 200<br>sq. ft.,<br>whichever is<br>greater |
| Office, Business, and Pr              | ofessional Service  | s  |   |            |   |
| Check cashing/payday<br>loan business |   |  |   |            | General<br>Context:   |

| Dental laboratory/  |                               |                               |                                 |            | 4 spaces per  |
|---|-------------------------------|-------------------------------|---------------------------------|------------|---|
| research facility   |                               |                               |                                 |            | 1,000   |
| Financial institution   | 2 spaces per 1,000 sq. ft.    |                               |                                 |            | NT 1 1 1 1  |
| Research and  |                               |                               |                                 |            | Neighborhood<br>Center Context:   |
| laboratory facilities   |                               |                               |                                 |            | 3 spaces per  |
|   |                               |                               | 1 space                         |            | 1,000   |
| Office (excluding<br>medical and dental<br>clinic and office) | 3 spaces per<br>1,000 sq. ft. | 2 spaces per<br>1,000 sq. ft. | per 1,000<br>sq. ft.            | No Minimum | Urban Center<br>and Transit<br>Center<br>Contexts:<br>2 spaces per<br>1,000 |
| Retail Sales & Services                                       | 1                             | 1                             | 1                               | 1          |   |
| Photo finishing lab   |                               |                               |                                 |            | Transit and<br>Urban Center   |
| Electronic repair<br>shop                                     | No Mi                         | nimum                         | 1 space<br>per 1,000<br>sq. ft. |            | Contexts: 2<br>spaces per<br>1,000 sq. ft.                                  |
| Furniture repair shop   |                               |                               |                                 |            |   |
| Upholstery shop   |                               |                               |                                 |            | Neighborhood<br>Center and  |
| Radio, television<br>station                                  | 3 spaces per<br>1,000 sq. ft. | 2 spaces per<br>1,000 sq. ft. | 1 space<br>per 1,000<br>sq. ft. | No Minimum | General<br>Context: 3<br>spaces per<br>1,000 sq. ft.                        |

| Store, Convenience                | 3 spaces per<br>1,000 sq. ft. | 2 spaces per<br>1,000 sq. ft.   | 1.5<br>spaces<br>per 1,000<br>sq. ft. | No Minimum | Transit and<br>Urban Center<br>Contexts: 2<br>spaces per<br>1,000 sq. ft.<br>Neighborhood<br>Center: 3<br>spaces per<br>1,000 sq. ft.<br>General<br>Context: 5 |
|-----------------------------------|-------------------------------|---------------------------------|---------------------------------------|------------|--|
|                                   |                               |                                 |                                       |            | spaces per<br>1,000 sq. ft.  |
| Auction, Indoor                   | 2 spaces per                  | 1.5 spaces per<br>1,000 sq. ft. |                                       |            | Transit<br>Context: 2  |
| Store, Department                 | 1,000 sq. ft.                 | 1,000 sq. 11.                   |                                       |            | Context. 2   |
| Fashion oriented development      |                               |                                 |                                       |            | spaces per<br>1,000 sq. ft.  |
| Flea market (indoor)              |                               |                                 |                                       |            | Urban Center   |
| Flea market (outdoor)             |                               |                                 |                                       |            | and<br>Neighborhood  |
| Store, Mass<br>merchandising      |                               |                                 | 1 space                               |            | Center<br>Context: 3<br>spaces per   |
| Store, Pawn shop                  |                               |                                 | per 1,000<br>sq. ft.                  |            | 1,000 sq. ft.  |
| Store, Specialty                  |                               |                                 | 59.10                                 |            | General  |
| Retail goods<br>establishment     |                               |                                 |                                       |            | Context: 4<br>spaces per<br>1,000 sq. ft.  |
| Retail service<br>establishment   |                               |                                 |                                       |            |  |
| Store, Superstore and hypermarket |                               |                                 |                                       |            |  |
| Store, Warehouse<br>club          |                               |                                 |                                       |            |  |

| Retail shopping center<br>over 55,000 sq. ft.<br>usable floor area | per 1,00<br>Above 100         | sq. ft. : 2. spaces<br>)0 sq. ft<br>),000 sq. ft. :<br>s per 1,000 sq. ft. | Up to<br>100,000<br>sq. ft. :<br>1.5<br>spaces<br>per 1,000<br>sq. ft. :<br>1.25<br>spaces<br>per 1,000<br>sq. ft. :<br>1.25<br>spaces<br>per 1,000<br>sq. ft. : | Transit and<br>Urban Center<br>Contexts: up to<br>100,000 sq.<br>ft.: 2 spaces<br>per 1,000 sq.<br>ft., above<br>100,000 sq.<br>ft.: 1.75<br>spaces per<br>1,000 sq. ft.<br>Neighborhood<br>Center and<br>General<br>Context: Up to<br>100,000 sq.<br>ft.: 3 spaces<br>per 1,000 sq.<br>ft.,<br>above 100,000<br>sq.<br>ft.: 2.5 spaces<br>per 1,000 sq.<br>ft. |
|--|-------------------------------|--|--|---|
| Plant and garden shop<br>with outdoor retail sales<br>area         | 2 spaces per<br>1,000 sq. ft. | 1.5 spaces per<br>1,000 sq. ft.  | 1 space<br>per 1,000<br>sq. ft.  | Transit and<br>Urban Center<br>Contexts: 1.5<br>spaces per<br>1,000 sq. ft.<br>Neighborhood<br>Center: 2<br>spaces per<br>1,000 sq. ft.<br>General<br>Context: 3<br>spaces per<br>1,000 sq. ft.   |

| Lodging Facilities   |   |   |            |  |
|--|---|---|------------|--|
| Bed and breakfast  | 1 space per guest bedroom   | 0.5<br>1 space per guest bedroom spaces No Minimum  |            | All Contexts:<br>1.25 spaces<br>per guest<br>bedroom                         |
| Hotel/motel  | i space por guess searcom   | per guest<br>bedroom  |            | All Contexts:<br>1.5 spaces per<br>guest<br>bedroom                          |
| Vehicles and Equipment                                     |   | Γ   | T          | T  |
| Vehicle Auction  | 2 spaces per 1,000 sq. ft. of office<br>area plus 1 space per service bay                         | l space<br>per 1,000<br>sq. ft. of<br>office<br>area plus<br>l space<br>per<br>service<br>bay | No Minimum | No Maximum   |
| Automobile part<br>sales                                   |   |   |            |  |
| Automobile and truck<br>repair sales/rental and<br>service |   |   |            |  |
| Boat/recreational<br>vehicle sales and<br>service (indoor) |   | 1 space<br>per 1,000<br>sq. ft. of<br>indoor  |            | All Contexts:<br>3 spaces per  |
| Equipment rental<br>(indoor and/or<br>outdoor)             | 2 spaces per 1,000 sq. ft. of<br>indoor sales/leasing/office area<br>plus 1 space per service bay | sales/leas<br>ing/<br>office<br>area plus   | No Minimum | 1,000 sq. ft. of<br>indoor<br>sales/leasing/<br>office area,<br>plus 1 space |
| Equipment, heavy<br>(rental, sales,<br>service)            | prus i spuce per service day  | 1 space<br>per<br>service<br>bay  |            | per service<br>bay   |

| Manufactured/mobile<br>home sales and service   |  |                               |               |            |  |
|---|--|-------------------------------|---------------|------------|--|
| Recreational vehicle<br>(RV) sales and service  |  |                               |               |            |  |
| Truck repair sales and rental (large)   |  |                               |               |            |  |
| Car wash  |  |                               |               |            | Transit and<br>Urban Center<br>Contexts: 1<br>space per<br>1,000 sq. ft. |
| Car wash as accessory<br>use to gas station or<br>convenience store that<br>sells gas |  | No Minin                      | num           |            | Neighborhood<br>Center: 2<br>spaces per<br>1,000 sq. ft.                 |
|   |  |                               |               |            | General<br>Context: 5<br>spaces per<br>1,000 sq. ft.                     |
|   |  |                               |               |            | General<br>Context:<br>5 spaces per<br>1,000 sq. ft.                     |
| Gas station   | 2 spaces per<br>1,000 sq. ft.  | 2 spaces per<br>1,000 sq. ft. | No<br>Minimum |            | Neighborhood<br>Center Context:<br>3 spaces per<br>1,000 sq. ft.         |
|   |  |                               |               |            | Urban Center<br>Context:<br>1 space per<br>1,000 sq. ft.                 |
| Bus line yard and repair facility   | 1 space per 1,000 sq. ft. , plus 1 space per No Minimum commercial fleet vehicle |                               |               | No Maximum |  |

| Impound lot   |   |                                 |            |  |
|---|---|---------------------------------|------------|--|
| Limousine service   | -   |                                 |            |  |
| Taxicab facility  | -   |                                 |            |  |
| Tire distribution retail/wholesale                              |   |                                 |            |  |
| Adult Entertainment Es  | stablishments                                     |                                 |            |  |
| Sexually oriented business                                      | 3 spaces per 1,000 sq. ft.                        | 1 space<br>per 1,000<br>sq. ft. | No Minimum | All Contexts:<br>5 spaces per<br>1,000 sq. ft.                         |
|   | TRANSPORTATION                                    | N USES                          |            | 1  |
| Airport   | Determined by Airpo                               | ort Authority                   |            | No Maximum   |
| Heliport  |   |                                 |            |  |
| Bus line<br>station/terminal                                    |   |                                 |            | Urban Center<br>and Transit<br>Contexts:                               |
| Intermodal transit<br>passenger hub                             | No Minimum  |                                 |            | 2 spaces per<br>1,000 sq. ft.  |
| Railroad, passenger station                                     |   |                                 |            | Neighborhood<br>Center and<br>General                                  |
| Transportation<br>terminal, including<br>bus, rail and trucking |   |                                 |            | Context: 1<br>space per 150<br>average daily<br>passenger<br>boardings |
| Railroad, repair shop   | 1 space per 1,000 sq. ft. , plus 1 space per      |                                 |            |  |
| Truck freight<br>terminal                                       | fleet vehicle generally stored on-site No Minimum |                                 | No Maximum |  |
| Railroad, freight<br>terminal facility                          | No Minin  | num                             |            |  |
|   | INDUSTRIAL US                                     | SES                             |            |  |

| Manufacturing and Pro                            | cessing  |  |            |   |
|--|--|--|------------|---|
| Artisan food<br>production                       |  |  |            | Transit and<br>Urban Center<br>Contexts: 1<br>space per 1,000<br>sq. ft. of   |
| Bakery, commercial                               | 1 space per 1,000 sq. ft. of<br>production area, plus 2 spaces<br>per 1,000 sq. ft. of office/retail | 0.5<br>spaces per<br>1,000 sq.<br>ft. of<br>productio<br>n area,<br>plus 1.5<br>spaces per<br>1,000 sq.<br>ft. of<br>office/ret<br>ail | No Minimum | production<br>area, plus 2<br>spaces per<br>1,000 sq. ft. of<br>office/retail<br>Neighborhood<br>Center and<br>General<br>Context: 2<br>spaces per<br>1,000 sq. ft. of<br>production<br>area, plus 3<br>spaces per<br>1,000 sq. ft. of<br>office/retail |
| Automobile salvage<br>and recycling<br>(outdoor) | 1 space per 1,000 sq. ft. of<br>office   | 0.5 space<br>per 1,000<br>sq. ft. of   | No Minimum | All Contexts:<br>7 spaces per<br>1,000 sq. ft.  |
| Processing center<br>(outdoor)                   |  | office   |            | of office/retail  |
| Automobile salvage<br>and recycling<br>(indoor)  |  |  |            |   |
| Blacksmith shop                                  | ]  |  |            |   |
| Bottling plant                                   | ]  |  |            |   |
| Brewery/Small<br>Brewery                         |  |  |            |   |

| Chemical<br>manufacturing and/or<br>storage   |                           |            |            |
|---|---------------------------|------------|------------|
| Commercial food preparation                   | 1 space per 1,000 sq. ft. | No Minimum | No Maximum |
| Distillery                                    |                           |            |            |
| Drop forge industry                           |                           |            |            |
| Explosive<br>manufacturing and<br>storage     |                           |            |            |
| Food processing                               |                           |            |            |
| Heavy<br>manufacturing                        |                           |            |            |
| Incinerator, medical<br>waste/hazardous waste |                           |            |            |
| Industrial assembly                           |                           |            |            |
| Jewelry fabrication                           |                           |            |            |
| Laundry, commercial                           |                           |            |            |
| Light manufacturing                           |                           |            |            |
| Manufacturing and processing, food            |                           |            |            |
| Paint manufacturing                           |                           |            |            |
| Printing plant                                |                           |            |            |
| Processing center<br>(indoor)                 |                           |            |            |
| Recycling                                     |                           |            |            |
| Sign painting/<br>fabrication                 |                           |            |            |
| Studio, motion picture                        |                           |            |            |

| Welding shop  |   | No Minimum |            |
|---|---|------------|------------|
| Winery  |   |            |            |
| Woodworking mill  |   |            |            |
| Collection station  |   |            |            |
| Concrete and/or<br>asphalt<br>manufacturing   |   |            |            |
| Extractive industry   | No Minimum  |            |            |
| Manufacturing,<br>concrete or asphalt   |   |            |            |
| Refinery, petroleum products  |   |            |            |
| Storage and Warehousin  | g   |            |            |
| Air cargo terminals<br>and package delivery<br>facility   | 1 space per 1,000 sq. ft. , plus 1 space per fleet vehicle generally stored on-site |            | No Maximum |
| Building materials distribution   |   |            |            |
| Flammable liquids or<br>gases, heating fuel<br>distribution and<br>storage                                |   |            |            |
| Package delivery facility   |   |            |            |
| Warehouse   |   |            |            |
| Warehouse, accessory<br>to retail and wholesale<br>business (maximum<br>5,000 square foot floor<br>plate) |   |            |            |
| Wholesale<br>distribution   |   |            |            |

| Storage, self   | 2 spaces per 1,000 sq. ft. of<br>office area, plus 1 space per 30<br>storage units | 2 spaces<br>per 1,000<br>sq. ft. of<br>office |            | All Contexts:<br>1 space for<br>every 15<br>storage units<br>All Contexts: |
|---|--|---|------------|--|
| Contractor's<br>yard/office   | 2 spaces per 1,000 sq. ft. of offic  | e area  |            | 3 spaces per<br>1,000 sq. ft.<br>of office area                            |
| Rock, sand and gravel storage and distribution  |  | ·   |            |  |
| Storage (outdoor)   | N. Minin   |   |            | Na Marimum   |
| Storage and display<br>(outdoor)  | No Minimum   |   | No Maximum |  |
| Storage, public<br>(outdoor)  |  |   |            |  |
|   | PUBLIC AND SEMI-PUBLIC   | UTILITY US                                    | ES         |  |
| Utility: Building or structure  |  |   |            |  |
| Antenna,<br>communication<br>tower  |  |   |            |  |
| Antenna,<br>communication tower,<br>exceeding the maximum<br>building<br>height in the zone |  |   |            |  |
| Large wind energy system  |  |   |            |  |
| Solar array   | No Minin   | num   |            | No Maximum   |
| Utility: Electric generation facility   |  |   |            |  |
| Utility: Sewage<br>treatment plant  |  |   |            |  |

| Utility: Solid waste<br>transfer station   |   |                      |                   |   |
|--|---|----------------------|-------------------|---|
| Utility: Transmission<br>wire, line, pipe or pole  |   |                      |                   |   |
| Wireless<br>telecommunications<br>facility   |   |                      |                   |   |
|  | ACCESSORY US  | SES                  |                   |   |
| Accessory Dwelling<br>Unit   | See Section 21A.40                                  | ).200: Accesso       | ory Dwelling Unit | ts  |
| Accessory guest and servant's quarter  | 1 space per DU                                      |                      | No Minimum        |   |
| Living quarter for<br>caretaker or security<br>guard   |   |                      |                   | All Contexts:<br>4 spaces per<br>DU   |
| Retail, sales and service<br>accessory use when<br>located within a<br>principal building  | 2 spaces per 1,000                                  | 1 space<br>per 1,000 |                   | Transit and<br>Urban Center<br>Contexts: 2<br>spaces per<br>1,000 sq. ft.         |
| Retail, sales and service<br>accessory use when<br>located within a<br>principal building and<br>operated primarily for<br>the convenience of<br>employees | No Minin  | num                  |                   | Neighborhood<br>Center: 3<br>spaces per<br>1,000 sq. ft.<br>General<br>Context: 4 |
|  |   |                      | 1                 | spaces per<br>1,000 sq. ft.   |
| Warehouse,<br>accessory  | 0.5 spaces per 1,000 sq. ft.<br>warehouse/wholesale | of                   | No Minimum        |   |

| Accessory use, except<br>those that are otherwise<br>specifically |   |            |
|---|---|------------|
| regulated elsewhere in this title                                 |   | No Maximum |
| Heliport, accessory   | No Minimum  |            |
| Reverse vending machine   |   |            |
| Storage, accessory  |   |            |
| (outdoor)   |   |            |
|   | TEMPORARY USES  |            |
| Mobile food business<br>(operation in public<br>right-of-way)     |   |            |
| Mobile food business<br>(operation on private<br>property)        | No minimum, unless required by temporary use permit or as | No Maximum |
| Mobile food court   | determined by the Zoning Administrator                    | No Maximum |
| Vending cart, private property                                    |   |            |
| Vending cart, public property                                     |   |            |
| Farm stand, seasonal  |   |            |
| Table Notes:  |   |            |

- A. Facilities that are (a) occupied by persons who's right to live together is protected by the federal Fair Housing Act, and that (b) occupy a building originally constructed for another residential use shall have the same parking requirements as the residential use for which the building was constructed.
- B. Parking requirements to be determined by the transportation director based on considerations of factors such as estimated facility use, vehicle traffic to the facility, transit use to the facility, potential traffic congestion, and likelihood of overflow parking in surrounding neighborhoods.
- B. Electric Vehicle Parking: Each multi-family use shall provide a minimum of one (1) parking space dedicated to electric vehicles for every twenty five (25) parking

spaces provided on-site. Electric vehicle parking spaces shall count toward the minimum required number of parking spaces. The electric vehicle parking space shall be:

- 1. Located in the same lot as the principal use;
- 2. Located as close to a primary entrance of the principal building as possible;
- 3. Signed in a clear and conspicuous manner, such as special pavement marking or signage, indicating exclusive availability to electric vehicles; and
- 4. Outfitted with a standard electric vehicle charging station.
- C. Accessible Parking:
  - 1. The number and design of accessible (ADA) parking spaces shall be pursuant to the standards provided in the Salt Lake City Off Street Parking Standards Manual.
  - 2. Parking areas with four (4) or fewer vehicle parking spaces are not required to identify an accessible parking space; however, if parking is provided, a minimum of one (1) parking space shall comply with the ADA standard dimensions.
  - 3. The number of required accessible spaces shall be based on the total number of vehicle spaces provided to serve the principal uses, as shown below in Table 21A.44.040-B, "Accessible Parking Required".

| TABLE 21A.44.040-B: ACCESSIBLE PARKING REQUIRED: |   |  |  |  |
|--|---|--|--|--|
| <b>Off Street Parking Spaces Provided</b>        | Minimum Required Accessible Spaces                |  |  |  |
| 1 to 100   | 1 per 25 parking spaces                           |  |  |  |
| 101 to 500                                       | 1 per 50 parking spaces                           |  |  |  |
| 501 to 1,000                                     | 2 percent of total number of parking spaces       |  |  |  |
| 1,001 and more                                   | 20, plus 1 for each 100 parking spaces over 1,000 |  |  |  |

- D. Bicycle Parking:
  - 1. Applicability: The following regulations apply to all uses except for singlefamily, two-family, and twin home residential uses and nonresidential uses having less than one thousand square feet (1,000 sq. ft.) of usable floor area.
  - 2. Calculation of Minimum Required Bicycle Parking Spaces: The number of required bicycle spaces shall be based on the use within the defined parking contexts as shown in Table 21A.44.040-C, "Minimum Bicycle Parking Requirements", unless another city standard requires a different number of bicycle parking spaces for a specific use, in which case the use-specific bicycle parking standard shall apply.

| Use   | General<br>Context  | Neighborhood<br>Center Context                                  | Urban<br>Center<br>Context              | Transit<br>Context  |
|---|---|---|---|---|
|   | All zoning<br>districts not<br>listed in<br>another<br>context area | RB, SNB, CB,<br>CN, R-MU-35,<br>R-MU-45, SR-3,<br>FB-UN1, FB-SE | D-2, MU,<br>TSA-T,<br>CSHBD1,<br>CSHBD2 | D-1, D-3, D-4,<br>G-MU, TSA-<br>C, UI, FB-UN2<br>FB- UN3, FB-<br>SC, R-MU |
| Residential<br>Uses                         | 1 per 5 units   | 1 per 4 units   | 1 per 3 units                           | 1 per 2 units   |
| Public,<br>Institutional,<br>and Civic Uses | 1 per 10,000<br>sq. ft.   | 1 per 5,000 sq. ft.   | 1 per 5,000<br>sq. ft.                  | 1 per 3,000 sq.<br>ft.  |
| Commercial<br>Uses                          | 1 per 20,000<br>sq. ft.   | 1 per 5,000 sq. ft  | 1 per 4,000<br>sq. ft.                  | 1 per 2,000 sq.<br>ft.  |
| Industrial Uses                             | No<br>requirement   | No requirement  | No<br>requirement                       | No<br>Requirement   |

 TABLE 21A.44.040-C: MINIMUM BICYCLE PARKING REQUIREMENTS\*:

\*For all uses: In determining the minimum number of bicycle parking spaces required, fractional spaces are rounded to the nearest whole number, with one-half counted as an additional space

3. Building Expansions or Changes of Use: Building expansions or changes of use that require additional vehicle parking spaces pursuant to Section

21A.44.020 and Section 21A.44.040 shall provide additional bicycle parking spaces based on the calculations in Table 21A.44.040-C, "Minimum Bicycle Parking Requirements", for the entire use.

- 4. Secure/Enclosed Bicycle Parking: Each one (1) bicycle parking space that is within a secure/enclosed bicycle parking facility may be used to satisfy the requirement of two (2) required bicycle parking spaces.
- 5. Existing Public Bicycle Parking Facilities: Permanent public bicycle racks or bike corrals located within fifty feet (50') of the primary entrance to the principal building may be used to satisfy up to two (2) required bicycle parking spaces.
- 6. Accessory and Temporary Uses: No bicycle parking spaces are required for accessory or temporary uses.

# 21A.44.050: ALTERNATIVES TO MINIMUM AND MAXIMUM PARKING CALCULATIONS:

The amount of off street vehicle parking required pursuant to Table 21A.44.040-A, "Minimum and Maximum Off Street Parking", may be adjusted by the factors listed in this section. These adjustments may be applied as part of the calculation of parking requirements and do not require discretionary approval by the City.

- A. Limitations on Adjustments to Minimum Required Parking: The adjustments listed in Subsections 21A.44.050.B through 21A.44.050.G may be used in any combination, but shall not be combined to reduce the minimum required parking established in Table 21A.44.040-A, "Minimum and Maximum Off Street Parking", by more than forty percent (40%).
- B. Shared Parking:
  - 1. Shared Parking for Two or More Uses:
    - a. Where two (2) or more uses listed in Table 21A.44.040-A, "Minimum and Maximum Off Street Parking", share a parking garage or parking lot that is located on one of the properties that is sharing parking, or is located within the maximum permitted distance of all of the properties sharing parking shown in Table 21A.44.060-B, "Maximum Distances for Off-Site Parking", the total minimum off street parking requirement for those uses may be reduced by the factors shown in Table 21A.44.050-A, "Shared Parking Reduction Factors".
    - b. The minimum number of off street parking spaces shall be the sum of the parking requirements for the uses divided by the factor shown in Table 21A.44.050-A, "Shared Parking Reduction Factors", for that combination of uses.

**Example:** If a 5,000 square foot art gallery shared a parking lot with a 5,000 square foot retail goods establishment, and a 100 unit multi-family residential use in the Urban Center Context, the minimum off street parking required would be calculated as follows:

- > Use 1: Art Gallery
- $\rangle$  0.5 per 1,000 sq. ft. x (5,000 sq. ft.) = 3 parking spaces
- > Use 2: Retail Goods Establishment
- $\rangle$  1 per 1,000 sq. ft. x (5,000 sq. ft.) = 5 parking spaces
- > Use 3: Multi-Family Residential
- $\rangle$  0 per studio unit x (20 studio units) = 0 parking spaces
- $\rangle$  0.5 per 1 bedroom unit x (36 1 bedroom units) = 18 parking spaces
- $\rangle$  1 per 2+ bedroom units x (44 2+ bedroom units) = 44 parking spaces
- $\rangle$  0+18+44 = 62 parking spaces
- > Sum of two largest minimum parking requirements:
- $\rangle$  5 (retail goods establishment)+ 62 (multi-family) = 67 parking spaces
- > Reduction Factor (two largest minimums):
- $\rangle$  67 ÷ 1.2 reduction factor = 55.8 or 56 parking spaces
- > Add Remaining Minimum(s):
- > 56 (retail & multi-family) + 3 (art gallery) = **59 parking spaces required**

| Property Use  | Multi-Family<br>Residential | Public,<br>Institutional,<br>or Civic | Food and<br>Beverage,<br>Recreation and<br>Entertainment,<br>or Lodging | Retail<br>Sales | Other Non-<br>Residential |
|---|-----------------------------|---------------------------------------|---|-----------------|---------------------------|
| Multi-Family Residential<br>[1]                           |                             |                                       |   |                 |                           |
| Public, Institutional and<br>Civic                        | 1.1                         |                                       |   |                 |                           |
| Food and Beverage,<br>Recreation and<br>Entertainment, or | 1.1                         | 1.2                                   |   |                 |                           |

| Lodging  |     |     |     |     |  |  |  |
|--|-----|-----|-----|-----|--|--|--|
|  |     |     |     |     |  |  |  |
| Retail Sales   | 1.2 | 1.3 | 1.3 |     |  |  |  |
| Other Non-Residential  | 1.3 | 1.5 | 1.7 | 1.2 |  |  |  |
| [1] Applies to multi-family residential, assisted living facility (large), group home (large), and |     |     |     |     |  |  |  |

2. Documentation Required:

residential support (large) uses

- a. The owners of record involved in the joint use of shared parking shall submit written documentation of the continued availability of the shared parking arrangement to the Transportation Director for review.
- b. The Director shall approve the shared parking arrangement if the Director determines that the documentation demonstrates the continued availability of the shared parking facility for a reasonable period of time. No zoning or use approval shall be issued until the Director has approved the shared parking documentation.
- c. If the shared parking arrangement is later terminated or modified and the Director determines that the termination or modification has resulted in traffic congestion, overflow parking in residential neighborhoods, or threats to pedestrian, bicycle, or vehicle safety, the property owners involved in the shared parking arrangement may be held in violation of this chapter.
- C. Proximity to Fixed-Rail Transit: Required parking for a development located within one-quarter mile (when measured radially in a straight line from the subject property line) of a fixed-rail transit station platform in the General Context, Neighborhood Center Context, and Urban Center Context areas may be reduced by up to twenty-five percent (25%). This shall not apply to single or two-family uses including: single-family (attached or detached), twin homes, or two-family.
- D. Affordable and Senior Housing (Multi-Family Structures): The minimum number of required off street parking spaces for multi-family residential developments with at least ten (10) dwelling units may be reduced by twenty-five percent (25%) if the multi-family development has:
  - 1. A minimum of twenty-five percent (25%) of the dwelling units are restricted to residents with no greater than sixty percent (60%) area median income (AMI)

for leased units; or

- 2. A minimum of thirty-five percent (35%) of the dwelling units are restricted to residents with no greater than eighty percent (80%) AMI for sale units; or
- 3. A minimum of seventy-five percent (75%) of the dwelling units are restricted to persons sixty-five (65) years of age or older.

For a development that meets any of the scenarios above, an additional reduction of up to fifteen percent (15%) may be allowed when the development is located within one-quarter mile (when measured radially in a straight line from the subject property line) of a bus stop that is serviced by the same route at least every fifteen (15) minutes during daytime hours, Monday - Saturday.

- E. Car Pool and Carshare Parking:
  - 1. For parking lots with one hundred (100) or more parking spaces, each off street parking space designated and signed for the exclusive use of a shared car pool vehicle shall count as three (3) spaces toward the satisfaction of minimum off street vehicle parking requirements.
  - 2. For parking lots with one hundred (100) or more parking spaces, each off street parking space designated and signed for the exclusive use of a shared vanpool vehicle shall count as seven (7) spaces toward the satisfaction of minimum off street vehicle parking requirements.
  - 3. For parking lots of any size, each off street parking space designated and signed for the exclusive use of a carshare vehicle shall count as four (4) spaces toward the satisfaction of minimum off street vehicle parking requirements.
- F. Valet Parking Services: Modifications to minimum on site parking spaces may occur on a one-to-one basis if off site valet parking is provided and:
  - 1. The design of the valet parking does not cause customers who do not use the valet services to park off the premises or cause queuing in the right-of-way;
  - 2. The availability of valet parking service is clearly posted outside the establishment and near the main entrance; and
  - 3. The applicant provides adequate written assurances for the continued operation of the valet parking, and a written agreement to notify future owners and tenants of the property of the duty to continue to provide off-site valet parking.
- G. Parking Study Demonstrating Different Parking Needs:

- 1. The transportation director, in consultation with the planning director, may authorize a change in the amount of off street parking spaces. The authorization shall be based on the applicant submitting a parking study that demonstrates a different off street parking demand for the proposed development, use, or combination of uses than calculated from Table 21A.44.040-A, "Minimum and Maximum Off Street Parking", and subject to the overall limits on parking adjustments in Subsection 21A.44.050.A above.
- 2. The transportation director and planning director shall determine whether the information and assumptions used in the study are reasonable and whether the study accurately reflects anticipated off street parking demand for the proposed development, use, or combination of uses.
- 3. Considerations for an alternative parking requirement (parking provided below the minimum required or exceeding the maximum allowed) shall be granted only if the following findings are determined:
  - a. That the proposed parking plan will satisfy the anticipated parking demand for the use;
  - b. That the proposed parking plan will be at least as effective in maintaining traffic circulation patterns, reducing the visibility of parking areas and facilities as would strict compliance with the otherwise applicable off street parking standards;
  - c. That the proposed parking plan does not have a materially adverse impact on adjacent or neighboring properties;
  - d. That the proposed parking plan includes mitigation strategies for any potential impact on adjacent or neighboring properties; and
  - e. That the proposed alternative parking plan is consistent with applicable city plans and policies.

### 21A.44.060: PARKING LOCATION AND DESIGN:

All required parking areas shall be located and designed in accordance with the standards in this Chapter 21A.44: *Off Street Parking, Mobility, and Loading* and the standards in the Off Street Parking Standards Manual. Modifications to the standards of this Section 21A.44.060 may be granted through the design review process, subject to conformance with the standards and procedures of Chapter 21A.59: Design Review.

### A. Generally:

1. Parking Located on Same Lot as Use or Building Served: All parking spaces required to serve buildings or uses erected or established after the

effective date of this ordinance shall be located on the same lot as the building or use served, unless otherwise allowed pursuant to Subsection 21A.44.060.A.4, "Off-Site Parking Permitted".

- 2. Biodetention and Landscape Islands in General and Neighborhood Center Contexts: For parking lots with one hundred (100) or more parking spaces in the General Context and Neighborhood Center Context areas, parking lot islands or biodetention areas shall be provided on the interior of the parking lot to help direct traffic flow and to provide landscaped areas within such lots.
- 3. Parking Location and Setbacks: All parking shall comply with the parking restrictions within yards pursuant to Table 21A.44.060-A, "Parking Location and Setback Requirements".

| TABLE 21A.44.060-A: PARKING LOCATION AND SETBACK REQUIREMENTS:<br>N = parking prohibited between lot line and front line of the principal building |  |                         |   |                  |
|--|--|-------------------------|---|------------------|
| Zoning District  | Front<br>Lot Line  | Corner Side<br>Lot Line | Interior Side<br>Lot Line   | Rear<br>Lot Line |
|  | GEN  | NERAL CONTEXT           |   |                  |
| Residential (FR  | Districts, RB, RMF,  | RO)                     |   |                  |
| FR   | Ν  | 1                       | 6 ft.   |                  |
| R-1, R-2, SR-1,<br>SR-2  | Parking in driveways that comply with<br>all applicable city standards is exempt<br>from this restriction. |                         | 0 ft.   |                  |
| RMF-30   | Ν  |                         | 0 ft.; or 10 ft.<br>when abutting<br>any 1-2 family<br>residential<br>district  |                  |
| RMF-35, RMF-<br>45, RMF-75,<br>RO  |  |                         | 0 ft.; or 10 ft.<br>when abutting<br>any 1-2 family<br>residential<br>district. Limited<br>to 1 side yard<br>except for single-<br>family attached<br>lots. | 0 ft.            |

| Commercial and               | Manufacturing (CC | C, CS, CG, M-1, N | M-2, SNB)  |                                    |  |
|------------------------------|-------------------|-------------------|--|------------------------------------|--|
| CC                           | 15 ft.            |                   | 0 ft.; or 7 ft. when abutting any residential district               |                                    |  |
| CS                           |                   |                   |  | 0 ft.; or 15 ft. when abutting any |  |
| CG                           | 10                | ft.               | residential district   |                                    |  |
| M-1                          |                   |                   |  |                                    |  |
| M-2                          | 15 ft.            |                   | 0 ft.; or 50 ft. when abutting any residential district              |                                    |  |
| Special Purpose I            | Districts         |                   |  |                                    |  |
| А                            | 0 ±               | ft.               |  |                                    |  |
| AG, AG-2, AG-<br>5,<br>AG-20 | Ν                 |                   | 0 ft.  |                                    |  |
| BP                           |                   |                   | 8 ft.; or 30 ft. when<br>residential c                               |                                    |  |
| EI                           | 10 ft.            | 30 ft.            | 30 ft.   | 20 ft.                             |  |
| FP                           |                   |                   | 6 ft.  | 0 ft.                              |  |
| Ι                            | 20 ft.            |                   | 0 ft.; or 15 ft. when abutting any residential district              |                                    |  |
| МН                           |                   |                   | 0 ft.  |                                    |  |
| OS                           | 30 ft.            |                   | 10 ft.   |                                    |  |
| PL                           |                   |                   | 0 ft.; or 10 ft. when  |                                    |  |
| PL-2                         | 20 ft.            |                   | residential district   |                                    |  |
| RP                           | 30 ft.            |                   | 8 ft.; or 30 ft. when abutting any residential district              |                                    |  |
|                              | NEIGHBORI         | HOOD CENTER       | R CONTEXT  |                                    |  |
| CB , CN, SNB                 | Ν                 |                   | 0 ft.; or 7 ft. when abutting any<br>1-2 family residential district |                                    |  |

| R-MU-35, R-<br>MU-45           | Surface Parking: N<br>Parking Structures: 45' or located<br>behind principal building   | Limited to 1 side<br>yard, 0 ft.; or<br>10 ft. when<br>abutting any 1-2<br>family residential<br>district | 0 ft.; or 10 ft.<br>when<br>abutting any<br>1-2 family<br>residential<br>district |
|--------------------------------|---|---|---|
| RB, SR-3, FB-<br>UN1,<br>FB-SE | Ν   | 0 ft.   |   |
|                                | <b>URBAN CENTER CONT</b>  | EXT   |   |
| CSHBD1                         |   | 0 ft.; or 7 ft. when abutting any residential district  |   |
| CSHBD2                         | N   | 0 ft.; or 7 ft. when abutting any 1-2 family residential district   |   |
| D-2                            | Surface Parking: 20 ft.<br>Parking Structures: N  | 0 ft.   |   |
| MU                             | Surface Parking: 25 ft. or located<br>behind principal structure<br>Parking Structures: 45 ft. or located<br>behind principal structure | 0 ft.; limited to 1<br>side yard  | 0 ft.   |
| TSA-T                          | See Subsection 21A.44.060.B.2   | 2 0 ft.   |   |
|                                | TRANSIT CONTEXT   |   |   |
| D-1                            | See Subsection 21A.44.060.B.1   |   |   |
| D-3                            |   |   |   |
| D-4                            | See Subsection 21A.44.060.B.1   |   |   |
| G-MU                           |   |   |   |
| FB-UN2, FB-<br>UN3, FB-SC      | Ν   | 0 ft.   |   |
| TSA-C                          | See Subsection 21A.44.060.B.2   |   |   |

| R-MU | Surface Parking: 30 ft.<br>Parking Structures: 45 ft. or located<br>behind principal structure | 0 ft.; or 10 ft.<br>when abutting<br>any 1-2 family<br>residential<br>district<br>Surface parking<br>at least 30 ft.<br>from front lot<br>line. | 0 ft.; or 10 ft.<br>when<br>abutting any<br>1-2 family<br>residential<br>district                          |
|------|--|---|--|
| UI   | 0 ft; Hospitals: 30 ft.  | 0 ft.; or 15 ft.<br>when abutting<br>any 1-2 family<br>residential<br>district;<br>Hospitals: 10 ft.  | 0 ft.; or 15 ft.<br>when<br>abutting any<br>1-2 family<br>residential<br>district;<br>Hospitals: 10<br>ft. |

- 4. Off-Site Parking Permitted: When allowed as either a permitted or conditional use per Chapter 21A.33, "Land Use Tables", off-site parking facilities may be used to satisfy the requirements of this chapter and shall comply with the following standards:
  - a. Maximum Distance of Off-Site Parking: Off-site parking shall be located according to the distance established in Table 21A.44.060-B, "Maximum Distances for Off-Site Parking" (measured in a straight line from the property boundary of the principal use for which the parking serves to the closest point of the parking area).

| Table 21A.44.060-B: Maximum Distances for Off-Site Parking: |   |  |  |
|---|---|--|--|
| Context   | Maximum Distance to Off-Site<br>Parking |  |  |
| Neighborhood Center   |   |  |  |
| General   | 600 ft.                                 |  |  |
| Legal Nonconforming Use in Residential District             |   |  |  |
| Urban Center  | 1,200 ft.                               |  |  |

| Transit | 1,000 ft. |
|---------|-----------|
|---------|-----------|

- b. Documentation Required:
  - (1) The owners of record involved in an off-site parking arrangement shall submit written documentation of the continued availability of the off-site parking arrangement to the planning director for review.
  - (2) The planning director shall approve the off-site parking arrangement if the director determines the location meets the standards of this section. No zoning or use approval shall be issued until the director has approved the off-site parking arrangement and the documentation has been recorded in the office of the Salt Lake County Recorder.
  - (3) If the off-site parking arrangement is later terminated or modified and the planning director determines that the termination or modification has resulted in traffic congestion, overflow parking in residential neighborhoods, or threats to pedestrian, bicycle, or vehicle safety, the property owners of the uses for which the off-site parking was provided may be held in violation of this chapter.
- 5. Circulation Plan Required: Any application for a building permit shall include a site plan, drawn to scale, and fully dimensioned, showing any off street parking or loading facilities to be provided in compliance with this title. A tabulation of the number of off street vehicle and bicycle parking, loading, and stacking spaces required by this chapter shall appear in a conspicuous place on the plan.
- 6. Driveways and Access:
  - a. Compliance with Other Adopted Regulations:
    - (1) Parking lots shall be designed in compliance with applicable city codes, ordinances, and standards, including but not limited to Title 12 of this code: *Vehicles and Traffic* and the Off Street Parking Standards Manual to the maximum degree practicable, with respect to:
      - (a) Minimum distances between curb cuts;
      - (b) Proximity of curb cuts to intersections;
      - (c) Provisions for shared driveways;
      - (d) Location, quantity and design of landscaped islands; and
      - (e) Design of parking lot interior circulation system.

- (2) Notwithstanding the provisions of Subsection 21A.44.060.A.6.a(1) above, relocation of a driveway for a single-family, two-family, or twin home residence in any zoning district shall only be required when the residence is replaced, and shall not be required when the residence is expanded or renovated in compliance with the city code.
- b. Access Standards: Access to all parking facilities shall comply with the following standards:
  - (1) To the maximum extent practicable, all off street parking facilities shall be designed with vehicular access to a street or alley that will least interfere with automobile, bicycle, and pedestrian traffic movement.
  - (2) Parking facilities in excess of five (5) spaces that access a public street shall be designed to allow vehicles to enter and exit the lot in a forward direction.
  - (3) Parking facilities on lots with less than one hundred feet (100') of street frontage shall have only one (1) curb cut, and lots with one hundred feet (100') of street frontage or more shall be limited to two (2) curb cuts, unless the transportation director determines that additional curb cuts are necessary to ensure pedestrian, bicycle, and vehicle safety or to comply with the fire code. Public safety uses shall be exempt from limitations on curb cuts.
  - (4) All vehicular access roads/driveways shall be surfaced as required in accordance with Subsection 21A.44.060.A.8, "Surface Materials".
- c. Driveway Standards: All driveways shall comply with the following standards:
  - (1) Driveway Location in Residential Zoning Districts: With the exception of legal shared driveways, driveways shall be at least twenty feet (20') from street corner property lines and five feet (5') from any public utility infrastructure such as power poles, fire hydrants, and water meters. Except for entrance and exit driveways leading to approved parking areas, no curb cuts or driveways are permitted.
  - (2) Driveway Widths: All driveways serving residential uses shall be a minimum eight feet wide and shall comply with the standards for maximum driveway widths listed in Table 21A.44.060-C, "Minimum and Maximum Driveway Width".

| TABLE 21A.44.060-C: MINIMUM AND MAXIMUM DRIVEWAY WIDTH: |   |                            |  |
|---|---|----------------------------|--|
|   | Minimum Driveway Width<br>(in front and corner side | Maximum Driveway<br>Width* |  |
| Zoning District   | yard)   | (in front and corner side  |  |

|  | yard)   |
|--|---|
|  |   |
| 8 ft.  | 22 ft.  |
| 8 ft.  | 16 ft.  |
| 8 ft.  | 30 ft.  |
| 12 ft. single lane and 24 ft.<br>for two-way | 50 ft.  |
| 12 ft. single lane and 24 ft.<br>for two-way | 30 ft.  |
|  | 8 ft.<br>8 ft.<br>12 ft. single lane and 24 ft.<br>for two-way<br>12 ft. single lane and 24 ft. |

\* Maximum width is for all driveways combined when more than one driveway is provided

- (3) Shared Driveways: Shared driveways, where two (2) or more properties share one (1) driveway access, may be permitted if the transportation director determines that the design and location of the shared driveway access will not create adverse impacts on traffic congestion or public safety.
- (4) Driveway Surface: All driveways providing access to parking facilities shall be improved and maintained pursuant to the standards in the Off Street Parking Standards Manual.
- 7. Minimum Dimensional Standards: All parking spaces shall comply with the dimensional standards in the Off Street Parking Standards Manual.
- 8. Surface Materials: All parking spaces shall comply with the standards for surfacing of access, driving, and parking surfacing in the Off Street Parking Standards Manual.
- 9. Grading and Stormwater Management: All surface parking areas shall comply with city grading and stormwater management standards and shall be reviewed for best management practices by Salt Lake City Department of Public Utilities. Refer to the Salt Lake City Stormwater Master Plan, Storm Drainage Manual, and Green Infrastructure Toolbox for additional information.
- 10. Sight Distance Triangles: All driveways and intersections shall comply with the sight distance triangle standards as defined in the Off Street Parking Standards Manual.
- 11. Landscaping and Screening: All parking areas and facilities shall comply with the landscaping and screening standards in Chapter 21A.48, "Landscaping and Buffers".

- 12. Lighting: Where a parking area or parking lot is illuminated, the light source shall be shielded so that the light source is not directly visible from any abutting property or abutting private or public street.
- 13. Signs: All signs in parking areas or related to parking facilities shall comply with Chapter 21A.46, "Signs", and applicable provisions of the Manual on Uniform Traffic Control Devices (MUTCD).
- 14. Pedestrian Walkways:
  - a. Surface parking lots with between twenty-five (25) and one hundred (100) parking spaces shall provide a pedestrian walkway or sidewalk through the parking lot to the primary entrance of the principal building. Pedestrian walkways shall be identified by a change in color, material, surface texture, or grade elevation from surrounding driving surfaces.
  - b. Parking lots with more than one hundred (100) parking spaces shall provide:
    - (1) One (1) or more grade-separated pedestrian walkway(s), at least five feet (5') in width, and located in an area that is not a driving surface, leading from the farthest row of parking spaces to the primary entrance of the principal building.
    - (2) Vehicles shall not overhang the pedestrian walkway(s).
    - (3) Where the walkway(s) crosses a drive aisle, pedestrian walkway(s) shall be identified by a change in color, material, surface texture, or grade elevation from surrounding driving surfaces.
    - (4) One (1) pedestrian walkway meeting these standards shall be provided for each one hundred (100) parking spaces provided on site or part thereof, after the first one hundred (100) parking spaces.
- 15. Parking Garages: The following standards shall apply to all above-ground parking garages except those located in the FB zones subject to Subsection 21A.27.030.C.4, whether freestanding or incorporated into a building:
  - a. Each façade or a parking garage adjacent to a public street or public space shall have an external skin designed to conceal the view of all parked cars. Examples include heavy gauge metal screen, precast concrete panels, live green or landscaped walls, laminated or safety glass, or decorative photovoltaic panels.
  - b. No horizontal length of the parking garage façade shall extend longer than 40 feet without the inclusion of architectural elements such as decorative grillwork, louvers, translucent screens, alternating building materials, and other external features to avoid visual monotony. Facade elements shall align with parking

levels.

- c. Internal circulation shall allow parking surfaces to be level (without any slope) along each parking garage facade adjacent to a public street or public space. All ramps between levels shall be located along building facades that are not adjacent to a public street or public space, or shall be located internally so that they are not visible from adjacent public streets or public spaces.
- d. The location of elevators and stairs shall be highlighted through the use of architectural features or changes in façade colors, textures, or materials so that visitors can easily identify these entry points.
- e. Interior parking garage lighting shall not produce glaring sources toward adjacent properties while providing safe and adequate lighting levels. The use of sensor dimmable LEDs and white stained ceilings are recommended to control light levels on-site while improving energy efficiency.
- f. In the Urban Center Context and Transit Context areas, the street-level facades of all parking garages shall be designed to meet applicable building code standards for habitable space to allow at least one (1) permitted or conditional use, other than parking, to be located where the parking garage is located.
- g. Vent and fan locations shall not be located on parking garage facades facing public streets or public spaces, or adjacent to residential uses, to the greatest extent practicable.
- 16. Tandem Parking: Where more than one (1) parking space is required to be provided for a residential dwelling unit, the parking spaces may be designed as tandem parking spaces, provided that:
  - a. No more than two (2) required spaces may be included in the tandem parking layout; and
  - b. Each set of two (2) tandem parking spaces shall be designated for a specific residential unit.
- 17. Cross-Access between Adjacent Uses: The transportation director may require that access to one or more lots be through shared access points or cross-access through adjacent parcels when the transportation director determines that individual access to abutting parcels or limited distance between access points will create traffic safety hazards due to traffic levels on adjacent streets or nearby intersections. Such a determination shall be consistent with requirements of state law regarding property access from public streets. Required cross- access agreements shall be recorded with the Salt Lake County Recorder's Office.
- B. Zone Specific Location and Design Standards:

- 1. D-1, D-3, D-4, and G-MU Zoning Districts: The following regulations shall apply to surface or above-ground parking facilities. No special design and setback restrictions shall apply to below-ground parking facilities.
  - a. Block Corner Areas:
    - (1) Within the D-1 zoning district, above-ground parking facilities located within the block corner areas and on Main Street, shall be located behind principal buildings and:
      - a. All above-ground parking facilities that front a street shall contain uses other than parking along the entire length of the building façade and along all stories or levels of the building.
      - b. Vehicle access to parking shall be located to the side of the building or as far from the street corner as possible unless further restricted by this title.
    - (2) Within the D-3, D-4, or G-MU zoning districts, above-ground parking facilities shall be located behind principal buildings, or at least seventy-five feet (75') from front and corner side lot lines, and shall be landscaped to minimize visual impacts.
  - b. Mid-Block Areas:
    - (1) Within the D-1 zoning district, above-ground parking facilities shall be located behind the front line of principal buildings or shall be located at least seventy- five feet (75') from front and corner side lot lines. Parking lots proposed as a principal use to facilitate a building demolition are prohibited.
    - (2) Within the D-3, D-4, or G-MU zoning districts, parking facilities shall be located behind principal buildings, or at least thirty feet (30') from front and corner side lot lines.
    - (3) Parking garages shall meet the following:
      - a. Retail goods/service establishments, offices and/or restaurants shall be provided on the first floor adjacent to the front or corner side lot line. The facades of such first floors shall be compatible and consistent with the associated retail or office portion of the building and other retail uses in the area.
      - b. Levels of parking above the first level facing the front or corner side lot line shall have floors and/or facades that are horizontal, not sloped.
      - c. Landscape Requirements: Surface parking lots, where allowed shall have a

minimum landscaped setback of fifteen feet (15') and shall meet interior parking lot landscaping requirements as outlined in Chapter 21A.48, "Landscaping and Buffers".

- 2. TSA Transit Station Area District: New uses and development or redevelopment within the TSA Transit Station Area District shall comply with the following standards.
  - a. Surface Parking on Corner Properties: On corner properties, surface parking lots shall be located behind principal buildings or at least sixty feet (60') from the intersection of the front and corner side lot lines.
  - b. Surface Parking in the Core Area: Surface parking lots in the core area are required to be located behind or to the side of the principal building.
    - (1) When located to the side of a building, the parking lot shall be:
      - (a) Set back a minimum of thirty feet (30') from a property line adjacent to a public street. The area between the parking lot and the property line adjacent to a public street shall be landscaped or activated with outdoor dining, plazas, or similar features;
      - (b) Screened with a landscaped hedge or wall that is at least thirty-six inches (36") above grade and no taller than forty-two inches (42") above grade. Landscaping berms are not permitted; and
      - (c) No wider than what is required for two (2) rows of parking and one (1) drive aisle as provided in the Off Street Parking Standards Manual.
    - (2) Unless a second driveway is necessary to comply with the fire code, a maximum of one (1) driveway and drive aisle shall be permitted per street frontage. The access point shall be located a minimum of one hundred feet (100') from the intersection of the front and corner side lot lines. If the front or corner side lot line is less than one hundred feet (100') in length, then the edge of the drive approach shall be located within twenty feet (20') of the side or rear property line.
  - c. Surface Parking In the Transition Area:
    - (1) Surface parking lots in the transition area are required to be located behind the principal building or to the side of a principal building.
    - (2) When located to the side of a principal building, the parking lot shall be:
      - (a) Set back so that no portion of the parking area (other than the driveway) shall be closer to the street than the front wall setback of the building. In cases where the front wall of the building is located within five feet (5') of

a property line adjacent to a street, the parking lot shall be set back a minimum of eight feet (8'). The space between the parking lot and the property line adjacent to a street shall be landscaped or activated with outdoor dining, plazas, or similar features; and

- (b) Screened with a landscaped hedge or wall that is at least thirty-six inches (36") above grade and no taller than forty-two inches (42") above grade. Landscaped berms are not permitted.
- C. Recreational Vehicle Parking:
  - 1. Generally:
    - a. Recreational vehicle parking spaces shall be in addition to, and not in lieu of, required off street vehicle parking spaces.
    - b. Recreational vehicles shall not be used for storage of goods, materials, or equipment other than those that are customarily associated with the recreational vehicle.
    - c. All recreational vehicles shall be stored in a safe and secure manner. Any tie downs, tarpaulins, or ropes shall be secured from flapping in windy conditions.
    - d. Recreational vehicles shall not be occupied as a dwelling while parked on the property.
    - e. Recreational vehicle parking is permitted in any enclosed structure conforming to building code and zoning requirements for the zoning district in which it is located.
    - f. Recreational vehicle parking outside of an approved enclosed structure shall be permitted for each residence and shall be limited to one motor home or travel trailer and a total of two (2) recreational vehicles of any type.
    - g. Recreational vehicle parking outside of an enclosed structure shall comply with the standards in this section.
  - 2. Front Yard Parking: Recreational vehicle parking is prohibited in any required or provided front yard.
  - 3. Rear Yard Parking: Recreational vehicles may be parked in the rear yard when they are on a hard surfaced pad compliant with surfacing standards in the Off Street Parking Standards Manual and with access provided by either a hard surfaced driveway, hard surfaced drive strips or an access drive constructed of turf block materials with an irrigation system.

- 4. Side Yard Parking: Recreational vehicle parking in side yards shall be allowed only when topographical factors, the existence of mature trees, or the existence of properly permitted and constructed structures prohibit access to the rear yard. The existence of a fence or other structure that is not part of a building shall not constitute a lack of rear yard access. Any recreational vehicle parking area in a side yard shall:
  - a. Be on a hard surface compliant with the Off Street Parking Standards Manual;
  - b. Be accessed via a driveway compliant with driveway standards of this chapter;
  - c. Not obstruct access to other required parking for the use.

#### 21A.44.070: OFF STREET LOADING AREAS:

- A. Number and Size of Loading Areas Required:
  - 1. Unless otherwise specified, a required off street loading berth shall be at least ten feet (10') in width by at least thirty-five feet (35') in length for short berths, and twelve feet (12') in width by at least fifty feet (50') in length for long berths, exclusive of aisle and maneuvering space. Maneuvering aprons of appropriate width and orientation shall be provided and shall be subject to approval by the transportation director.
  - 2. All loading areas shall have a vertical clearance of at least fourteen feet (14').
  - 3. Off street loading facilities for new developments or for expansion of an existing development shall be provided at the rate specified for a particular use, or if multiple uses, at the rate of the uses combined, in Table 21A.44.070-A, "Off Street Loading Requirements". Regardless of the combination of uses, all buildings with a gross floor area over 50,000 square feet shall have a minimum of 1 short berth.

| TABLE 21A.44.070-A: OFF STREET LOADING REQUIREMENTS: |                                   |                              |  |
|--|-----------------------------------|------------------------------|--|
| Use  | Gross Floor Area<br>(Square Feet) | Number and<br>Size of Berths |  |
| Hotels, Institutions, and                            | 50,000 - 100,000                  | 1 short                      |  |
| Institutional Living                                 | Each additional 100,000           | 1 short                      |  |
|  | 50,000 - 100,000                  | 1 short                      |  |

| Office/Commercial         | Each additional 100,000 up to 500,000 | 1 short                             |
|---------------------------|---------------------------------------|-------------------------------------|
| Retail                    | 50,000 - 100,000                      | 1 long                              |
|                           | Each additional 100,000               | 1 long                              |
|                           | 25,001 - 50,000                       | 1 long                              |
| Industrial                | 50,001 - 100,000                      | 2 long                              |
|                           | Each additional 100,000               | 1 long                              |
|                           | # of Dwelling Units<br>(Per Building) | Number and<br>Size of Berths        |
| Multi- Family Residential | 40-150                                | 1 short                             |
|                           | 151-300                               | 2 short                             |
|                           | Greater than 300                      | 1 additional short<br>per 200 units |

- B. Location and Design of Loading Areas:
  - 1. All required loading berths shall be located on the same development site as the use(s) served.
  - 2. No loading berth shall be located within thirty feet (30') of the nearest point of intersection of any two (2) streets.
  - 3. No loading berth shall be located in a required front yard.
  - 4. Each required loading berth shall be located and designed to:
    - a. Allow all required vehicle maneuvering and backing movements on-site;
    - b. Minimize conflicts with pedestrian, bicycle, and traffic movement or encroachments into any pedestrian walkway, bicycle lane, public right-of-way, and fire lane; and
    - c. Avoid the need to back into a public street while leaving the site to the maximum extent practicable, as determined by the planning director and the transportation director.

- 5. Landscaping and screening of all loading berths shall be provided to comply with the requirements of Chapter 21A.48, "Landscaping and Buffers".
- 6. Where a loading berth is illuminated, the light source shall be shielded so that the light source is not directly visible from any abutting property or abutting private or public street.
- 7. All signs in loading areas shall comply with Chapter 21A.46, "Signs", and applicable provisions of the Manual on Uniform Traffic Control Devices.
- 8. All required loading berths shall comply with the surfacing standards of the Off Street Parking Standards Manual.

## 21A.44.080: DRIVE-THROUGH FACILITIES AND VEHICLE STACKING AREAS:

- A. Number of Stacking Spaces Required: The following standards apply for all uses with vehicle stacking and/or drive-through facilities.
  - 1. All uses with drive-through facilities shall provide the minimum number of on-site stacking spaces indicated in Table 21A.44.080-A, "Required Vehicle Stacking Spaces".

| TABLE 21A.44.080-A: REQUIRED VEHICLE STACKING SPACES: |   |  |   |   |  |
|---|---|--|---|---|--|
|   | General<br>Context  | Neighborhood<br>Center<br>Context                                    | Urban<br>Center<br>Context              | Transit<br>Context  |  |
| Use   | All zoning<br>districts not<br>listed in<br>another<br>context area | RB, SNB, CB,<br>CN, R-MU-35,<br>R-MU-45, SR-<br>3, FB-UN1,<br>FB- SE | D-2, MU,<br>TSA-T,<br>CSHBD1,<br>CSHBD2 | D-1, D-3, D-4,<br>G-MU, TSA-<br>C, UI, FB-<br>UN2, FB-<br>UN3, FB-SC,<br>R-MU |  |
| Car Wash, Self-Service                                | 3 spaces per bay or stall   |  | 2 spaces pe                             | er bay or stall   |  |
| Car Wash, Automated                                   | 4 spaces per lane or stall  |  | 3 spaces pe                             | er lane or stall  |  |
| Food and Beverage Service Uses                        | 5 spaces per service lane   |  | 4 spaces pe                             | er service lane   |  |
| Other Uses  | 3 spaces per service lane   |  | 3 spaces pe                             | er service lane   |  |

- B. Location and Design of Drive-Through Facilities:
  - 1. In zoning districts where uses with drive-through facilities are allowed and where no front or corner side yard setback is required, the drive-through lanes shall not be located between the front or corner side lot line and any walls of the principal building.
  - 2. Drive-through lanes shall be arranged to avoid conflicts with site access points, access to parking or loading spaces, and internal circulation routes, to the maximum extent practicable.
  - 3. In the General Context zoning districts, a by-pass lane, driveway, or other circulation area around a drive-through facility stacking lane shall be provided for all uses other than automated car washes. financial institutions and restaurant/retail uses.
  - 4. All required stacking spaces shall measure nine (9) feet by twenty (20) feet and shall be counted from the point of service, or final service window.
  - 5. Air quality: Drive through facilities shall post idle-free signs pursuant to Chapter 12.58 of this code.
  - 6. When a drive through use adjoins any residential use or any residential zoning district, a minimum six foot (6') high masonry wall shall be erected and maintained along such property line.
  - 7. Drive through facility will not result in adverse impacts upon the vicinity after giving consideration to the hours of operation, noise and light generation, traffic circulation, and the site plan.

### 21A.44.090: MODIFICATIONS TO PARKING AREAS:

Applicants requesting development permits or approvals may request adjustments to the standards and requirements in this Chapter 21A.44, "Off Street Parking, Mobility, and Loading", and the city may approve adjustments to those standards, as described below.

A. Administrative Modifications: The planning director or transportation director may approve the following types of modifications without requiring approval of a special exception, provided that the director determines that the adjustment will not create adverse impacts on pedestrian, bicycle, or vehicle safety and that the adjustment is required to accommodate an unusual site feature (such as shape, topography, utilities, or access point constraints) and that the need for the adjustment has not been created by the actions of the applicant.

- 1. Modification to dimensions or geometries of parking, loading, or stacking space, aisles, or maneuvering areas otherwise required by this chapter, other city regulations, or the Off Street Parking Standards Manual; provided that those modifications are consistent with federal and state laws regarding persons with disabilities, including but not limited to the Americans with Disabilities Act.
- 2. Modifications to bicycle parking or loading berth location or design standards.
- B. Special Exceptions: The following types of exceptions may be approved through the Special Exception process in Section 21A.52.040, provided that the application meets the criteria for approval of a Special Exception in Section 21A.52.060 in addition to the standards provided in this section.
  - 1. Exceptions Permitted:
    - a. Front Yard Parking Exception: For any zoning district, if front yard parking is prohibited in Table 21A.44.060-A, "Parking Location and Setback Requirements", it may be allowed if all of the following conditions are met:
      - (1) The rear or side yards cannot be reasonably accessed by vehicles, specifically:
        - (a) Clearance for a driveway could not be provided in the side yard on either side of the building that is free from obstructions that cannot reasonably be avoided, such as utilities, window-wells, a specimen tree, a direct elevation change of three feet (3') or greater, or retaining walls three feet (3') high or greater; and
        - (b) There is not a right-of-way or alley adjacent to the property with established rights for access, where:
          - a. The travel distance to the property line is less than one hundred feet (100') from an improved street and the right-of-way or alley has at least a minimum twelve foot (12') clearance that is, or could be paved; or
          - b. The travel distance to the property line is more than one hundred feet (100') from an improved street and the right-of-way or alley has an existing minimum twelve foot (12') wide paved surface.
      - (2) It is not feasible to build an attached garage that conforms to yard area and setback requirements;
      - (3) Parking is limited to an area that is surfaced in compliance with the Off

Street Parking Standards Manual;

- (4) The parking area is limited to nine feet (9') wide by twenty feet (20') deep;
- (5) Vehicles using the parking area will not project across any sidewalk or into the public right-of-way; and
- (6) Parking is restricted to passenger vehicles only.
- b. Vehicle and Equipment Storage Surfacing Exception: Vehicle and equipment storage without hard surfacing may be permitted in the CG, M-1, M-2 and EI zoning districts provided that:
  - (1) The lot is used for long-term vehicle storage, not for regular parking and/or maneuvering;
  - (2) The vehicles or equipment stored are large and/or are built on tracks that could destroy normal hard surfacing;
  - (3) The parking surface is compacted with six inches (6") of road base and other semi-hard material with long lasting dust control chemical applied annually;
  - (4) A hard-surfaced cleaning station is installed to prevent tracking of mud and sand onto the public right-of-way; and
  - (5) Any vehicles or equipment that contain oil are stored with pans, drains, or other means to ensure that any leaking oil will not enter the soil.

### 21A.44.100: USE AND MAINTENANCE:

- A. Use of Parking Areas: Except as otherwise provided in this section, required off street parking facilities provided for uses listed in Table 21A.44.040-A, "Minimum and Maximum Off Street Parking" shall be solely for the parking of automobiles or authorized temporary uses.
- B. Maintenance:
  - 1. Space allocated to any off street loading berth or related access or maneuvering area shall not be used to satisfy the parking space requirements for any off street parking.
  - 2. Except in the M-1, M-2, CG, and D districts, no cleaning or maintenance of loading areas using motorized equipment may be performed between ten

o'clock (10:00) P.M. and seven o'clock (7:00) A.M. each day, except for snow removal.

### 21A.44.110: NONCONFORMING PARKING AND LOADING FACILITIES:

Nonconforming parking and loading facilities shall be subject to the standards established in Chapter 21A.38, "Nonconforming Uses and Noncomplying Structures", and the criteria established in this section.

- A. Continuation of Nonconforming Parking and Loading Facilities: Any parking spaces, loading facilities, or access to public rights-of-way that were lawfully existing or created prior to the effective date of this ordinance, but that have since become nonconforming with the provisions of this chapter through the actions of the city or any governmental entity, shall be allowed to continue, but any expansion of the use or structure, or change of use, after the adoption date of this ordinance shall comply with the provisions of this Chapter 21A.44, "Off Street Parking, Mobility, and Loading".
- B. Nonconformity Due to Governmental Acquisition: Where a lot, tract, or parcel is occupied by a lawful structure or use, and where the acquisition of right-of-way by eminent domain, dedication, or purchase by a city, county, state, or federal agency creates noncompliance of the parking, loading, or drive-through facilities with any requirement of this chapter, the parking, loading, or drive-through facility shall be deemed lawful and conforming. This designation shall apply only to noncompliance resulting directly from the acquisition of right-of-way.
- C. Damage or Destruction: Reconstruction, reestablishment, or repair of any nonconforming parking, loading, or drive- through area involuntarily damaged or destroyed by fire, collapse, explosion or other natural cause is not required to comply with the standards of this chapter. The parking and loading facilities may be restored or continued as they existed prior to the damage or destruction, or in a manner that reduces any nonconformity that existed prior to the damage or destruction.
- D. Legalization of Garages Converted to Residential Use: Garages attached to single-family and two-family residential structures converted to residential uses before April 12, 1995, and any associated front yard parking, may be legalized by complying with the following requirements:
  - 1. The property owner shall obtain a building permit for all building modifications associated with converting the garage to residential use and the city shall inspect the conversion for substantial compliance with adopted life safety regulations.
  - 2. The driveway leading to the converted garage shall not be removed without

replacing the same number of parking spaces (up to the minimum required by this chapter) in a location authorized by this chapter.

3. Parking on the driveway in the front yard is restricted to passenger vehicles only.

# SECTION 24. Amending the text of Salt Lake City Code Section 21A.52.030. That

Section 21A.52.030 of the Salt Lake City Code (Zoning: Special Exceptions: Special Exceptions

Authorized) shall be, and hereby is amended to read as follows:

# 21A.52.030: SPECIAL EXCEPTIONS AUTHORIZED:

- A. In addition to any other special exceptions authorized elsewhere in this title, the following special exceptions are authorized under the provisions of this title:
  - 1. Accessory building height, including wall height, in excess of the permitted height provided:
    - a. The extra height is for architectural purposes only, such as a steep roof to match existing primary structure or neighborhood character.
    - b. The extra height is to be used for storage of household goods or truss webbing and not to create a second level.
    - c. No windows are located in the roof or on the second level unless it is a design feature only.
    - d. No commercial use is made of the structure or residential use unless it complies with the accessory dwelling unit regulations in this title.
  - 2. Accessory structures in the front yard of double frontage lots, which do not have any rear yard provided:
    - a. The required sight visibility triangle shall be maintained at all times.
    - b. The structure meets all other size and height limits governed by the zoning ordinance.
  - 3. Additional height for fences, walls or similar structures may be granted to exceed the height limits established for fences and walls in Chapter 21A.40 of this title if it is determined that there will be no negative impacts upon the established character of the affected neighborhood and streetscape, maintenance of public and private views, and matters of public safety. Approval of fences, walls and other similar structures

may be granted under the following circumstances subject to compliance with other applicable requirements:

- a. Exceeding the allowable height limits; provided, that the fence, wall or structure is constructed of wrought iron, tubular steel or other similar material, and that the open, spatial and nonstructural area of the fence, wall or other similar structure constitutes at least eighty percent (80%) of its total area;
- b. Exceeding the allowable height limits on any corner lot; unless the city's traffic engineer determines that permitting the additional height would cause an unsafe traffic condition;
- c. Incorporation of ornamental features or architectural embellishments which extend above the allowable height limits;
- d. Exceeding the allowable height limits, when erected around schools and approved recreational uses which require special height considerations;
- e. Exceeding the allowable height limits, in cases where it is determined that a negative impact occurs because of levels of noise, pollution, light or other encroachments on the rights to privacy, safety, security and aesthetics;
- f. Keeping within the character of the neighborhood and urban design of the city;
- g. Avoiding a walled-in effect in the front yard of any property in a residential district where the clear character of the neighborhood in front yard areas is one of open spaces from property to property; or
- h. Posing a safety hazard when there is a driveway on the petitioner's property or neighbor's property adjacent to the proposed fence, wall or similar structure.
- 4. Additional building height in commercial districts are subject to the standards in Chapter 21A.26 of this title.
- 5. Additional foothills building height, including wall height, shall comply with the standards in Chapter 21A.24 of this title.
- 6. Additional residential building height, including wall height, in the R-1 districts, R-2 districts and SR districts shall comply with the standards in Chapter 21A.24 of this title.
- 7. Barbed wire fences may be approved subject to the regulations of Chapter 21A.40 of this title.
- 8. Conditional home occupations subject to the regulations and conditions of Chapter 21A.36 of this title.

- 9. Dividing existing lots containing two (2) or more separate residential structures into separate lots that would not meet lot size, frontage width or setbacks provided:
  - a. The residential structures for the proposed lot split already exist and were constructed legally.
  - b. The planning director agrees and is willing to approve a subdivision application.
  - c. Required parking equal to the parking requirement that existed at the time that each dwelling unit was constructed.
- 10. Use of the front yard for required parking when the rear or side yards cannot be accessed and it is not feasible to build an attached garage that conforms to yard area and setback requirements, subject to the standards found in Chapter 21A.44 of this title.
- 11. Grade changes and retaining walls are subject to the regulations and standards of Chapter 21A.36 of this title.
- 12. Ground mounted central air conditioning compressors or systems, heating, ventilating, pool and filtering equipment located in required side and rear yards within four feet (4') of the property line. The mechanical equipment shall comply with applicable Salt Lake County Health Department noise standards.
- 13. Hobby shop, art studio, exercise room or a dressing room adjacent to a swimming pool, or other similar uses in an accessory structure, subject to the following conditions:
  - a. The height of the accessory structure shall not exceed the height limit established by the underlying zoning district unless a special exception allowing additional height is allowed.
  - b. If an accessory building is located within ten feet (10') of a property line, no windows shall be allowed in the walls adjacent to the property lines.
  - c. If the accessory building is detached, it must be located in the rear yard.
  - d. The total covered area for an accessory building shall not exceed fifty percent (50%) of the building footprint of the principal structure, subject to all accessory building size limitations.
- 14. In line additions to existing residential or commercial buildings, which are noncomplying as to yard area or height regulations provided:
  - a. The addition follows the existing building line and does not create any new noncompliance.

- b. No additional dwelling units are added to the structure.
- c. The addition is a legitimate architectural addition with rooflines and exterior materials designed to be compatible with the original structure.
- 15. Operation of registered home daycare or registered home preschool facility in residential districts subject to the standards of Chapter 21A.36 of this title.
- 16. Outdoor dining in required front, rear and side yards subject to the regulations and standards of Chapter 21A.40 of this title.
- 17. Razor wire fencing may be approved subject to the regulations and standards in Chapter 21A.40 of this title.
- 18. Replacement or reconstruction of any existing noncomplying segment of a residential or commercial structure or full replacement of a noncomplying accessory structure provided:
  - a. The owner documents that the new construction does not encroach farther into any required rear yard than the structure being replaced.
  - b. The addition or replacement is compatible in design, size and architectural style with the remaining or previous structure.
- 19. Underground building encroachments into the front, side, rear and corner side yard setbacks provided the addition is totally underground and there is no visual evidence that such an encroachment exists.
- 20. Window mounted refrigerated air conditioner and evaporative swamp coolers located in required front, corner, side and rear yards within two feet (2') of a property line shall comply with applicable Salt Lake County Health Department noise standards.
- 21. Vehicle and equipment storage without hard surfacing in the CG, M-1, M-2 or EI districts, subject to the standards in Chapter 21A.44 of this title.
- 22. Ground mounted utility boxes may be approved subject to the regulations and standards of Section 21A.40.160 of this title.
- 23. Legalization of excess dwelling units may be granted subject to the following requirements and standards:
  - a. Purpose: The purpose of this subsection is to implement the existing Salt Lake City community housing plan. This plan emphasizes maintaining existing housing stock in a safe manner that contributes to the vitality and sustainability of neighborhoods within the city. This subsection provides a process that gives owners of property with one or more excess dwelling units not recognized by the

city an opportunity to legalize such units based on the standards set forth in this subsection.

- b. Review Standards: A dwelling unit that is proposed to be legalized pursuant to this subsection shall comply with the following standards.
  - (1) The dwelling unit existed prior to April 12, 1995. In order to determine whether a dwelling unit was in existence prior to April 12, 1995, the unit owner shall provide documentation thereof which may include any of the following:
    - (A) Copies of lease or rental agreements, lease or rent payments, or other similar documentation showing a transaction between the unit owner and tenants;
    - (B) Evidence indicating that prior to April 12, 1995, the city issued a building permit, business license, zoning certificate, or other permit relating to the dwelling unit in question;
    - (C) Utility records indicating existence of a dwelling unit;
    - (D) Historic surveys recognized by the planning director as being performed by a trained professional in historic preservation;
    - (E) Notarized affidavits from a previous owner, tenant, or neighbor;
    - (F) Polk, Cole, or phone directories that indicate existence of the dwelling unit (but not necessarily that the unit was occupied); and
    - (G) Any other documentation that the owner is willing to place into a public record which indicates the existence of the excess unit prior to April 12, 1995.
  - (2) The excess unit has been maintained as a separate dwelling unit since April 12, 1995. In order to determine if a unit has been maintained as a separate dwelling unit, the following may be considered:
    - (A) Evidence listed in Subsection A.24.b(1) of this section indicates that the unit has been occupied at least once every five (5) calendar years;
    - (B) Evidence that the unit was marketed for occupancy if the unit was unoccupied for more than five (5) consecutive years;
    - (C) If evidence of maintaining a separate dwelling unit as required by Subsections A.24.b(2)(A) and A.24.b(2)(B) of this section cannot be established, documentation of construction upgrades may be provided in lieu thereof.

- (D) Any documentation that the owner is willing to place into a public record which provides evidence that the unit was referenced as a separate dwelling unit at least once every five (5) years.
- (3) The property where the dwelling unit is located:
  - (A) Can accommodate on site parking as required by this title, or
  - (B) Is located within a one-fourth (1/4) mile radius of a fixed rail transit stop or bus stop in service at the time of legalization.
- (4) Any active zoning violations occurring on the property must be resolved except for those related to excess units.
- c. Conditions of Approval: Any approved unit legalization shall be subject to the following conditions:
  - (1) The unit owner shall apply for a business license, when required, within fourteen (14) days of special exception approval.
  - (2) The unit owner shall allow the city's building official or designee to inspect the dwelling unit to determine whether the unit substantially complies with basic life safety requirements as provided in Title 18, Chapter 18.50, "Existing Residential Housing", of this code. Such inspection shall occur within ninety (90) days of special exception approval or as mutually agreed by the unit owner and the city.
  - (3) All required corrections indicated during the inspection process must be completed within one year unless granted an extension by the zoning administrator.
- d. Application: In addition to the application requirements in this chapter, an applicant shall submit documentation showing compliance with the standards set forth in Subsection A.24.b of this section.
- 24. Designation, modification, relocation, or reinstatement of a vintage sign as per Chapter 21A.46 of this title.
- 25. Additional height for sports related light poles such as light poles for ballparks, stadiums, soccer fields, golf driving ranges and sport fields or where sports lights are located closer than thirty feet (30') from adjacent residential structures.

#### SECTION 25. Amending the Text of Salt Lake City Code Section 21A.60.020. That Section

21A.60.020 of the Salt Lake City Code (Zoning: List of Terms: List of Defined Terms), shall be and

hereby is amended to read as follows:

#### 21A.60.020: LIST OF DEFINED TERMS:

A-frame sign. See Chapter 21A.46 of this title. Abutting. Access taper. Accessory building or structure. Accessory lot. Accessory structure. Accessory use. Accessory use (on accessory lot). Adaptive reuse of a landmark building. Administrative decision. Agricultural use. Air circulation system. See Section 21A.34.040 of this title. Airport. See also Section 21A.34.040 of this title. Airport elevation. See Section 21A.34.040 of this title. Airport hazard. See Section 21A.34.040 of this title. Airport master plan. See Section 21A.34.040 of this title. Airport reference point. See Section 21A.34.040 of this title. Alcohol, bar establishment. Alcohol, bar establishment (indoor). Alcohol, bar establishment (more than 2,500 square feet in floor area). See Alcohol, bar establishment. Alcohol, bar establishment (outdoor). Alcohol, bar establishment (2,500 square feet or less in floor area). See Alcohol, bar establishment. Alcohol, brewpub. Alcohol, brewpub (indoor). Alcohol, brewpub (more than 2,500 square feet in floor area). See Alcohol, brewpub. Alcohol, brewpub (outdoor). Alcohol, brewpub (2,500 square feet or less in floor area). See Alcohol, brewpub. Alcohol, distillery. Alcohol, liquor store. Alcohol related establishment. Alcohol, tavern. Alcohol, tavern (indoor). Alcohol, tavern (more than 2,500 square feet in floor area). See Alcohol, tavern. Alcohol, tavern (outdoor). Alcohol, tavern (2,500 square feet or less in floor area). See Alcohol, tavern. Alcohol, winery.

Alley. Alteration. Alteration, sign. See Chapter 21A.46 of this title. Alternative parking property. Ambulance service. Ambulance service (indoor). Ambulance service (outdoor). Amphitheater, formal. Amphitheater, informal. Amusement park. Ancillary mechanical equipment. Animal, cremation service. Animal, kennel. Animal, kennel on lots of five acres or larger. Animal, pet cemetery. Animal, pound. Animal, raising of furbearing animals. Animal rendering. Animal, stable (private). Animal, stable (public). Animal, stockyard. Animal, veterinary office. Animated sign. See Chapter 21A.46 of this title. Antenna. Antenna, communication tower. Antenna, communication tower, exceeding the maximum building height in the zone. See Antenna, communication tower. Antenna, low power radio service. Antenna, low power radio service - monopole with antennas and antenna support structures greater than two feet in width. Antenna, low power radio service - monopole with antennas and antenna support structures less than two feet in width. Antenna, roof mounted. Antenna, satellite dish. Antenna, stealth. Antenna, TV. Antenna, wall mounted. Antenna, whip. Apartment. Appeals Hearing Officer. Aquatic resource. Arcade. Architecturally incompatible. Art gallery. Artisan food production. Artists' loft/studio.

Auction (indoor). Auction (outdoor). Auditorium. Automatic amusement device. Automobile. Awning. See Chapter 21A.46 of this title. Awning sign. See Chapter 21A.46 of this title. BMP. Backflow preventer. Backlit awning sign. See Chapter 21A.46 of this title. Bakery, commercial. Balloon. See Chapter 21A.46 of this title. Banner, public event. See Chapter 21A.46 of this title. Banner, secured. See Chapter 21A.46 of this title. Banner, unsecured. See Chapter 21A.46 of this title. Base zoning district. Basement. Bed and breakfast. Bed and breakfast inn. Bed and breakfast manor. Bench sign. See Chapter 21A.46 of this title. Best Management Practice (BMP) (applies only to Chapter 21A.48 of this title). Billboard. See Subsection 21A.46.160.B of this title. Billboard bank. See Subsection 21A.46.160.B of this title. Billboard credit. See Subsection 21A.46.160.B of this title. Billboard (outdoor advertising sign). See Chapter 21A.46 of this title. Billboard owner. See Subsection 21A.46.160.B of this title. Biodetention. Blacksmith shop. Block. Block corner. Block face. Blood donation center. Boarding house. Botanical garden. Bottling plant. Brewery. Buffer yard. Buildable area. Building. Building, accessory. Building connection. Building coverage. Building face. See Chapter 21A.46 of this title. Building, front line of.

Building height - in the FR-1, FR-2, FR-3, FP, R-1/5,000, R-1/7,000, R-1/12,000, R-2, SR-1 and SR-3 Districts. Building height - outside FR, FP, R-1, R-2 and SR Districts. Building line. Building materials distribution. Building official. Building or house numbers sign. See Chapter 21A.46 of this title. Building plaque sign. See Chapter 21A.46 of this title. Building, principal. Building, public. Building security sign. See Chapter 21A.46 of this title. Building sign. See Chapter 21A.46 of this title. Bulk. Bulk material storage. Bus line station/terminal. Bus line yard and repair facility. Business. Business, mobile. Business park. Caliper. See Subsection 21A.48.135.D of this title. Canopy. See Chapter 21A.46 of this title. Canopy, drive-through. See Chapter 21A.46 of this title. Canopy, drive-through, sign. See Chapter 21A.46 of this title. Canopy sign. See Chapter 21A.46 of this title. Car pool. Carshare. Car wash. Car wash as accessory use to gas station or convenience store that sells gas. Carpet cleaning. Carport. Cemetery. Certificate of appropriateness. Certificate of occupancy. Certificate, zoning. Change of use. Character Conservation District feasibility study. Character defining features. Charity dining hall. Check cashing/payday loan business. Chemical manufacturing and storage. City Council. City Forester. Clearance (of a sign). See Chapter 21A.46 of this title. Clinic (medical/dental). Cold frame. Commercial Districts.

Commercial food preparation. Commercial service establishment. Commercial vehicle. Commercial video arcade. Common areas, space and facilities. Communication tower. Community correctional facility. Community correctional facility, large. Community correctional facility, small. Community garden. Community recreation center. Compatibility. Compatible design. Compatible land use. Complete demolition. Composting. Concept development plan. Concrete and/or asphalt manufacturing. Conditional use. Condominium - condominium project and condominium unit. Condominium Ownership Act of 1975. See title 20, eChapter 20.56 of this Code. Condominium Ownership Act of 1975 or Act. Condominium unit. Consensus. Construction period. Construction sign. See Chapter 21A.46 of this title. Contractor's yard/office. Convent/monastery. Convention center. Conversion. Corner building. Corner lot. Corner side yard. Crematorium. Critical root zone. dbh. See Subsection 21A.48.135.D of this title. Daycare. Daycare center, adult. Daycare center, child. Daycare, nonregistered home. Daycare, registered home daycare or preschool. Decibel. Dental laboratory/research facility. Design capacity. Design review. Development.

Development entry sign. See Chapter 21A.46 of this title.

Development pattern.

Diameter at breast height. See Subsection 21A.48.135.D of this title.

Directional or informational sign (private). See Chapter 21A.46 of this title.

Directory sign. See Chapter 21A.46 of this title.

Disabled.

District plan and design standards.

Dormer.

Drive-through facility.

Drop forge industry.

Dwell time. See Subsection 21A.46.160.B of this title.

Dwelling.

Dwelling, accessory guest and servants' quarters.

Dwelling, accessory unit.

Dwelling, assisted living facility (large).

Dwelling, assisted living facility (limited capacity).

Dwelling, assisted living facility (small).

Dwelling, fraternity, sorority.

Dwelling, group home (large).

Dwelling, group home (small).

Dwelling, group home (small), when located above or below first story office, retail, or commercial use, or on the first story where the unit is not located adjacent to street frontage. See Dwelling, group home (small).

Dwelling, living quarters for caretaker or security guard.

Dwelling, living quarters for caretaker or security guard, limited to uses on lots one acre in size or larger and accessory to a principal use allowed by the zoning district. See

Dwelling, living quarters for caretaker or security guard.

Dwelling, manufactured home.

Dwelling, mobile home.

Dwelling, modular home.

Dwelling, multi-family.

Dwelling, residential support (large).

Dwelling, residential support (small).

Dwelling, rooming (boarding) house.

Dwelling, single-family.

Dwelling, single-family attached.

Dwelling, single room occupancy.

Dwelling, twin home and two-family.

Dwelling, two-family.

Dwelling unit.

ET or ETo.

ETAF.

Ecological restoration project.

Electronic billboard. See Subsection 21A.46.160.B of this title.

Electronic changeable copy sign. See Chapter 21A.46 of this title.

Electronic sign. See Subsection 21A.46.160.B of this title.

Eleemosynary facility. Elevation area. Elevation area, first floor. Emergency medical service facility. End of life care. Equipment rental (indoor and/or outdoor). Equipment rental, sales, and service, heavy. Evapotranspiration (ET) rate. Evergreen. Excess dwelling units. Exhibition hall. Existing billboard. See Subsection 21A.46.160.B of this title. Existing/established subdivision. Explosive manufacturing and storage. Externally illuminated sign. See Chapter 21A.46 of this title. Extractive industry. FAA. See Section 21A.34.040 of this title. Fairground. Family. Farmers' market. Fee schedule. Fence. Fence, electric security. Fence, opaque or solid. Fence, open. Financial institution. Financial institution, with drive-through facility. Fixed dimensional standards. Flag, corporate. See Chapter 21A.46 of this title. Flag lot. Flag, official. See Chapter 21A.46 of this title. Flag, pennant. See Chapter 21A.46 of this title. Flammable liquids or gases, heating fuel distribution and storage. Flat sign. See Chapter 21A.46 of this title. Flea market (indoor). Flea market (outdoor). Floor. Floor area, gross. Floor area, usable. Food processing. Foot-candle. See Subsection 21A.46.160.B of this title. Freestanding sign. See Chapter 21A.46 of this title. Front yard. See Yard, front. Fuel center. Fugitive dust. Funeral home or mortuary.

Garage. Garage, attached. Garage/yard sale sign. See Chapter 21A.46 of this title. Gas price sign. See Chapter 21A.46 of this title. Gas pump sign. See Chapter 21A.46 of this title. Gas station. Gateway. See Subsection 21A.46.160.B of this title. General Plan. Golf course. Government facility requiring special design features for security purposes. Government office. Government sign. See Chapter 21A.46 of this title. Governmental facility. Grade, established. Grade, finished. Grade, natural. Grain elevator. Greenhouse. Gross floor area. Ground cover. Guest. Hard surfaced. Hazardous waste processing or storage. Health and fitness facility. Health hazard. Heavy manufacturing. Height. See Section 21A.34.040 of this title. Height, exterior wall. Height (of a sign). See Chapter 21A.46 of this title. Height, sign face. See Chapter 21A.46 of this title. Heliport. Heliport, accessory. See Heliport. Historic buildings or sites. Historic Landmark Commission. Historic site. Historical marker. See Chapter 21A.46 of this title. Home occupation. Homeless resource center. Homeless shelter. Hoop house. Hospice. Hospital, including accessory lodging facility. Hotel/motel. House museum in landmark site. Hunting club, duck. Hydrozones.

Illegal sign. See Chapter 21A.46 of this title. Illuminance. See Subsection 21A.46.160.B of this title. Impact mitigation report. Impact statement. Impound lot. Incinerator, medical waste/hazardous waste. Incompatible use. See Section 21A.34.040 of this title. Industrial assembly. Infill. Inland port. Inland port land use application. Inland port use. Institution. Interior side yard. Interior sign. See Chapter 21A.46 of this title. Intermodal transit passenger hub. Internally illuminated sign. See Chapter 21A.46 of this title. Interpretation. Interpretation, use. Irrigation audit. Jail. Jewelry fabrication. Kiosk. See Chapter 21A.46 of this title. Laboratory, medical, dental, optical. Laboratory, testing. Land use. Land Use Appeal Authority. Land use applicant. Land use application. Land Use Authority. Land use type (similar land use type). Landfill. Landfill, commercial. Landfill, construction debris. Landfill, end use plan. Landfill, Municipal. Landmark site. Landscape area. Landscape BMPs manual. Landscape buffer. Landscape plan. Landscape yard. Landscaping. Lattice tower. Laundry, commercial. Legal conforming.

Letter sign. See Chapter 21A.46 of this title. Library. Light manufacturing. Limousine service. Limousine service (large). Limousine service (small). Locally grown. Lodging house. Logo. See Chapter 21A.46 of this title. Lot. Lot area. Lot area, net. Lot assemblage. Lot, corner. Lot depth. Lot, flag. Lot, interior. Lot line, corner side. Lot line, front. Lot line, interior side. Lot line. rear. Lot width. Low volume irrigation. Major streets. Manufactured home. Manufactured/mobile home sales and service. Manufacturing, heavy. Manufacturing, light. Marquee. See Chapter 21A.46 of this title. Marquee sign. See Chapter 21A.46 of this title. Master plan. Maximum extent practicable. See Subsection 21A.48.135.D of this title. Meeting hall of membership organization. Memorial sign. See Chapter 21A.46 of this title. Mid block area. Mixed use development. Mobile food business. Mobile food court. Mobile food trailer. Mobile food truck. Monument sign. See Chapter 21A.46 of this title. Motel/hotel. Motion. See Subsection 21A.46.160.B of this title. Mulch. Municipal service uses, including City utility uses and police and fire stations. Museum.

123

Nameplate sign. See Chapter 21A.46 of this title. Natural open space. Natural resource. Neighborhood identification sign. See Chapter 21A.46 of this title. Neon public parking sign. See Chapter 21A.46 of this title. New billboard. See Subsection 21A.46.160.B of this title. New construction. New development sign. See Chapter 21A.46 of this title. Noncomplying lot. Noncomplying structure. Nonconforming billboard. See Subsection 21A.46.160.B of this title. Nonconforming sign. See Chapter 21A.46 of this title. Nonconforming use. See also Section 21A.34.040 of this title. Nonconformity. Nonprecision instrument runway. See Section 21A.34.040 of this title. Nursing care facility. Oasis. Obstruction. Off premises sign. See Chapter 21A.46 of this title. Off-site. Off street parking. Office. Office, accessory use supporting an institutional use. Office and/or reception center in landmark site. Office, excluding medical and dental clinic and office. Office, publishing company. Office, research related. Office, single practitioner medical, dental, and health. On premises sign. See Chapter 21A.46 of this title. Open air mall. See Chapter 21A.46 of this title. Open space. Open space area. Open space on lots less than four acres in size. Outdoor advertising sign. See Chapter 21A.46 of this title. Outdoor dining. Outdoor television monitor. Overlay district. Overspray. Owner occupant. Package delivery facility. Paint manufacturing. Parcel. Park. Park and ride lot. Park banner sign. See Chapter 21A.46 of this title. Park strip.

Park strip landscaping. Parking, commercial. Parking facility, shared. Parking garage. Parking garage, automated. Parking, intensified reuse. Parking, leased. Parking, leased - alternative parking. Parking lot. Parking, off-site. Parking, shared. Parking space. Parking study. Parking study - alternative parking. Parking, tandem. Parking, unbundled. Patio. Pedestrian connection. Perennial. Performance standards. Performing arts production facility. Person. See also Section 21A.34.040 of this title. Persons with disabilities. Philanthropic use. Pitched roof. Place of worship. Place of worship on lot less than four acres in size. Planned development. Planning commission. Planning director. Planting season. Plaza. Pole sign. See Chapter 21A.46 of this title. Political sign. See Chapter 21A.46 of this title. Portable sign. See Chapter 21A.46 of this title. Poultry farm or processing plant. Precision instrument runway. See Section 21A.34.040 of this title. Premises. See Chapter 21A.46 of this title. Prepared food, takeout. Primary entrance. Primary surface. See Section 21A.34.040 of this title. Printing plant. Projecting building sign. See Chapter 21A.46 of this title. Projecting business storefront sign. See Chapter 21A.46 of this title. Projecting parking entry sign. See Chapter 21A.46 of this title. Public safety sign. See Chapter 21A.46 of this title.

Public transportation, employer sponsored. Quality of life. Radio, television station. Railroad, freight terminal facility. Railroad, passenger station. Railroad, repair shop. Rainwater harvesting. Real estate sign. See Chapter 21A.46 of this title. Rear yard. Reception center. Record of survey map. Recreation (indoor). Recreation (outdoor). Recreation vehicle park. Recreational (playground) equipment. Recycling collection station. Recycling container. Recycling processing center (indoor). Recycling processing center (outdoor). Refinery, petroleum products. Relocatable office building. Research and development facility. Research facility, medical. Research facility, medical/dental. Residential districts. Residential structure. Restaurant. Restaurant, with drive-through facility. Restaurant, with or without drive-through facility. Retail goods establishment. Retail goods establishment, plant and garden shop with outdoor retail sales area. Retail goods establishment, with drive-through facility. Retail goods establishment, with or without drive-through facility. Retail, sales and service accessory use when located within a principal building. Retail, sales and service accessory use when located within a principal building and operated primarily for the convenience of employees. Retail service establishment. Retail service establishment, electronic repair shop. Retail service establishment, furniture repair shop. Retail service establishment, upholstery shop. Retail service establishment, with drive-through facility. Retaining wall. Reuse water. Reverse vending machine. Rock, sand and gravel storage and distribution.

Roof sign. See Chapter 21A.46 of this title.

Runway. See Section 21A.34.040 of this title. Sales and display (outdoor). Salt Lake City landscape BMPs for water resource efficiency and protection. Salt Lake City plant list and hydrozone schedule. School, college or university. School, K - 12 private. School, K - 12 public. School, medical/nursing. School, music conservatory. School, professional and vocational. School, professional and vocational (with outdoor activities). School, professional and vocational (without outdoor activities). School, seminary and religious institute. Schools, public or private. Seasonal farm stand. Seasonal item sales. Setback. Sexually oriented business. Shopping center. Shopping center identification sign. See Chapter 21A.46 of this title. Shopping center pad site. Side yard. Sight distance triangle. Sign. See Chapter 21A.46 of this title. Sign face. See Chapter 21A.46 of this title. Sign face area. See Chapter 21A.46 of this title. Sign graphics. See Chapter 21A.46 of this title. Sign maintenance. See Chapter 21A.46 of this title. Sign master plan agreement. See Chapter 21A.46 of this title. Sign painting/fabrication. Sign painting/fabrication (indoor). Sign structure or support. See Chapter 21A.46 of this title. Single-family dwelling. Site development permit. Site plan. Sketch plan review. Slaughterhouse. Sludge. Small brewery. Smoke or smoking. Snipe sign. See Chapter 21A.46 of this title. Snow cone and shaved ice hut. Social service mission. Social service mission and charity dining hall. Soil amendment. Solar array.

Solar energy collection system, small. Sound attenuation. See Section 21A.34.040 of this title. Special event sign. See Chapter 21A.46 of this title. Special gateway. See Subsection 21A.46.160.B of this title. Special purpose districts. Specimen tree. See Subsection 21A.48.135.D of this title. Spot zoning. Stabilizing. Stable. Stadium. See also Chapter 21A.46 of this title. Storage, accessory (outdoor). Storage and display (outdoor). Storage (outdoor). Storage, public (outdoor). Storage, self. Store, convenience. Store, conventional department. Store, fashion oriented department. Store, mass merchandising. Store, pawnshop. Store, specialty. Store, specialty fashion department. Store, superstore and hypermarket. Store, warehouse club. Storefront. See Chapter 21A.46 of this title. Story (floor). Story, half. Street. Street frontage. Street trees. Streetscape. Structural alteration. Structural soil. Structure. See also Section 21A.34.040 of this title. Structure, accessory. Studio, art. Studio, motion picture. Subdivision. TV antenna. Taxicab facility. Temporarily irrigated area. Temporary embellishment. See Subsection 21A.46.160.B of this title. Temporary sign. See Chapter 21A.46 of this title. Temporary use. Theater, live performance. Theater, live performance or movie.

Theater, movie. Tier 2 water target. Tire distribution retail/wholesale. Transportation terminal, including bus, rail and trucking. Treasured landscape. Tree. See Section 21A.34.040 of this title. Tree protection fencing. See Subsection 21A.48.135.D of this title. Tree protection zone. See Subsection 21A.48.135.D of this title. Trellis. Truck freight terminal. Truck stop. Trucking, repair, storage, etc., associated with extractive industries. Turf. Twirl time. See Subsection 21A.46.160.B of this title. Two-family dwelling. Undevelopable area. Unique residential population. Unit. Unit legalization, implied permit. Unit legalization permit. Unit legalization, substantial compliance with Life and Safety Codes. Urban agriculture. Urban farm. Use, principal. Use, unique nonresidential. Used or occupied. Utility, building or structure. Utility, electric generation facility. Utility runway. See Section 21A.34.040 of this title. Utility, sewage treatment plant. Utility, solid waste transfer station. Utility, transmission wire, line, pipe or pole. Vacant lot. Vanpool. Vanpool, employer sponsored. Variance. Vegetation. Vehicle. Vehicle, auction. Vehicle, automobile and truck repair. Vehicle, automobile and truck sales and rental (including large truck). Vehicle, automobile part sales. Vehicle, automobile rental agency. Vehicle, automobile repair, major. Vehicle, automobile repair, minor. Vehicle, automobile sales/rental and service.

Vehicle, automobile sales/rental and service (indoor). Vehicle, automobile salvage and recycling (indoor). Vehicle, automobile salvage and recycling (outdoor). Vehicle, boat/recreational vehicle sales and service. Vehicle, boat/recreational vehicle sales and service (indoor). Vehicle, electric. Vehicle, recreational. Vehicle, recreational vehicle (RV) sales and service. Vehicle, truck repair (large). Vehicle, truck sales and rental (large). Vehicular sign. See Chapter 21A.46 of this title. Vending cart. Vending machine sign. See Chapter 21A.46 of this title. Vertical clearance. Vintage sign. See Chapter 21A.46 of this title. Visible. See Chapter 21A.46 of this title. Visual runway. See Section 21A.34.040 of this title. Wall sign. See Chapter 21A.46 of this title. Warehouse. Warehouse, accessory. Warehouse, accessory to retail and wholesale business (maximum 5,000 square foot floor plate). Water body/waterway. Water budget. Water feature. Welding shop. Wholesale distribution. Wind energy system, large. Wind energy system, small. Window sign. See Chapter 21A.46 of this title. Wireless telecommunications facility. Woodworking mill. Yard. Yard, corner side. Yard, front. Yard, interior side. Yard, rear. Yard, side. Zoning Administrator. Zoning districts. Zoning lot. Zoning map. Zoological park.

SECTION 26. Amending the Text of Salt Lake City Code Section 21A.62.040. That Section

21A.62.040 of the Salt Lake City Code (Zoning: Definitions: Definitions of Terms), shall be and

hereby is amended as follows:

a. Amending the definition of "Automobile." That the definition of "Automobile" shall

be amended to read as follows:

AUTOMOBILE: A self-propelled vehicle with wheels that can legally operate within a public right-of-way. The term includes but is not limited to passenger cars, light trucks, and recreational vehicles.

b. Amending the definition of "Alternative parking property." That the definition of

"Alternative parking property" shall be amended to read as follows:

ALTERNATIVE PARKING PROPERTY: The property for which an alternative parking requirement is proposed, pursuant to Section 21A.44.050 of this title.

c. Amending the definition of "Biodetention." That the definition of "Biodetention"

shall be amended to read as follows:

BIODETENTION: A low impact development term also sometimes called a rain garden, biofilter or porous landscape detention that achieves on-site retention of stormwater through the use of vegetated depressions engineered to collect, store, and facilitate runoff infiltration.

d. Amending the definition of "Car pool." That the definition of "Car pool" shall be

amended to read as follows:

CAR POOL: A group of two or more commuters, including the driver, who share the ride to and from work or other destination on a regularly scheduled basis.

e. Adding the definition of "Carshare." That Section 21A.62.040 shall be amended to

add the definition of "Carshare", which shall read as follows:

CARSHARE: A membership-based model of car use where people rent or borrow cars for short periods of time, often by the hour. Vehicles may be made available

through private individuals, a property owner/manager, or commercial companies, but are managed through a facilitator.

f. Amending the definition of "Change of use." That the definition of "Change of use"

shall be amended to read as follows:

CHANGE OF USE: The replacement of an existing use by a new use, or a change in the nature of an existing. A change of ownership, tenancy, name or management, or a change in product or service within the same use classification where the previous nature of the use, line of business, or other function is substantially unchanged is not a change of use. The conversion of existing residential units to condominiums is not a change of use.

g. Amending the definition of "Commercial vehicle." That the definition of

"Commercial vehicle" shall be amended to read as follows:

COMMERCIAL VEHICLE: A vehicle associated with a business that exceeds one (1) ton capacity. This includes but is not limited to buses, dump trucks, stake body trucks, step vans, tow trucks and tractor trailers. Taxis and limousines shall also be considered commercial vehicles.

h. Adding the definition of "Design capacity." That Section 21A.62.040 shall be

amended to add the definition of "Design capacity", which shall read as follows:

DESIGN CAPACITY: The maximum occupancy of a building or structure based on the fire and/or building code, whichever allows occupancy by a larger group of people.

i. Amending the definition of "Development." That the definition of "Development"

shall be amended to read as follows:

**DEVELOPMENT:** 

- A. The carrying out of any building activity, the making of any material change in the use or appearance of any structure or land, or the dividing of land into parcels by any person. The following activities or uses shall be taken for the purposes of these regulations to involve "development":
  - 1. The construction of any principal building or structure;

- 2. Increase in the intensity of use of land, such as an increase in the number of dwelling units or an increase in nonresidential use intensity that requires additional parking;
- 3. Alteration of a shore or bank of a pond, river, stream, lake or other waterway;
- 4. Commencement of drilling (except to obtain soil samples), the driving of piles, or excavation on a parcel of land;
- 5. Demolition of a structure;
- 6. Clearing of land as an adjunct of construction, including clearing or removal of vegetation and including any significant disturbance of vegetation or soil manipulation; and
- 7. Deposit of refuse, solid or liquid waste, or fill on a parcel of land.
- B. The following operations or uses shall not be taken for the purpose of these regulations to involve "development":
  - 1. Work by a highway or road agency or railroad company for the maintenance of a road or railroad track, if the work is carried out on land within the boundaries of the right-of-way;
  - 2. Utility installations as stated in sSubsection 21A.02.050.B of this title;
  - 3. Landscaping for residential uses; and
  - 4. Work involving the maintenance of existing landscaped areas and existing rights-of-way such as setbacks and other planting areas.
- j. Amending the definition of "Floor area, gross." That the definition of "Floor area,

gross" shall be amended to read as follows:

### FLOOR AREA, GROSS:

A. For determining size of establishment, the sum of the gross horizontal area of all floors of the building measured from the exterior face of the exterior walls or from the centerline of walls separating two (2) buildings. The floor area of a building shall include basement floor area, penthouses, attic space having headroom of seven feet (7') or more, interior balconies and mezzanines, enclosed porches, and floor area devoted to accessory uses. Space devoted to open air off street parking or loading shall not be included in floor area.

- B. The floor area of structures devoted to bulk storage of materials including, but not limited to, grain elevators and petroleum storage tanks, shall be determined on the basis of height in feet (i.e., 10 feet in height shall equal 1 floor).
- k. Amending the definition of "Floor area, usable." That the definition of "Floor area,

usable" shall be amended to read as follows:

FLOOR AREA, USABLE: For determining off street parking and loading requirements, the sum of the gross horizontal areas of all floors of the building, as measured from the outside of the exterior walls, devoted to the principal use, including accessory storage areas located within selling or working space such as counters, racks, or closets, and any floor area devoted to retailing activities, to the production or processing of goods or to business or professional offices. Floor area for the purposes of measurement for off street parking spaces shall not include:

- A. Floor area devoted primarily to mechanical equipment or unfinished storage areas;
- B. Floor area devoted to off street parking or loading facilities, including aisles, ramps, and maneuvering space.
- 1. Amending the definition of "Garage." That the definition of "Garage" shall be

amended to read as follows:

GARAGE: An accessory building or portion of a building designed or used for the storage of vehicles used by the occupants of the principle building.

m. Amending the definition of "Garage, attached." That the definition of "Garage,

attached" shall be amended to read as follows:

GARAGE, ATTACHED: A garage that has a roof or wall of which fifty percent (50%) or more is attached to and in common with a principal building. An attached garage shall be considered part of the principal building and shall be subject to all yard requirements of the principal building.

n. Amending the definition of "Hard surfaced." That the definition of "Hard surfaced" shall be amended to read as follows:

HARD SURFACED: A concrete, asphalt, brick, stone turf block, or other surface approved by the city engineer that is suitable for vehicle traffic.

o. Amending the definition of "Off site." That the definition of "Off site" shall be amended to read as follows:

OFF-SITE: A lot that is separate from the lot on which the principal use is located.

p. Amending the definition of "Off street parking." That the definition of "Off street

parking" shall be amended to read as follows:

OFF STREET PARKING: A site or portion of a site devoted to the parking of automobiles in an area that is not a public or private street or other public right-of-way, including parking spaces, aisles, driveways, and associated landscaped areas.

q. Amending the definition of "Outdoor dining." That the definition of "Outdoor dining"

shall be amended to read as follows:

OUTDOOR DINING: A dining area with seats and/or table(s) located outdoors of a restaurant, brewpub, bar establishment, tavern, market, deli, or other retail sales establishment that sells food and/or drinks, and which is either: a) located entirely outside the walls of the building of the subject business, or b) enclosed on two (2) sides or less by the walls of the building with or without a solid roof cover, or c) enclosed on three (3) sides by the walls of the building without a solid roof cover.

r. Adding the definition of "Park and ride lot." That Section 21A.62.040 shall be

amended to add the definition of "Park and ride lot", which shall read as follows:

PARK AND RIDE LOT: An area or structure intended to accommodate parked vehicles for the general public, where commuters park their vehicles and continue travel to another destination via public transit, carpool, vanpool, or bicycle. Parking lot may be shared with other uses or stand alone.

s. Adding the definition of "Parking garage." That Section 21A.62.040 shall be amended to add the definition of "Parking garage", which shall read as follows:

PARKING GARAGE: A structure or part of a structure used primarily for the housing, parking, or storage of automobiles.

t. Amending the definition of "Parking, intensified reuse." That the definition of

"Parking, intensified reuse" shall be amended to read as follows:

PARKING, INTENSIFIED REUSE: "Intensified reuse parking" means the change of the use of a building or structure, the past or present use of which may or may not be legally nonconforming as to parking, to a use which would require a greater number of parking stalls available on site which would otherwise be required pursuant to Section 21A.44.040 of this title. Intensified parking reuse shall not include residential uses in residential zoning districts other than single room occupancy residential uses and unique residential populations.

u. Amending the definition of "Parking, intensified reuse." That the definition of

"Parking, intensified reuse" shall be amended to read as follows:

PARKING LOT: An area on the surface of the land used for the parking of more than four (4) automobiles. Areas designated for the display of new and used vehicles for sale are not included in this definition.

v. Amending the definition of "Parking, off site" That the definition of "Parking, off

site" shall be amended to read as follows:

PARKING, OFF-SITE: An off-street parking area intended to serve one or more uses and that is located on a different parcel or lot than the use(s) it is intended to serve.

- w. Deleting the definition of "Parking, off site (to support nonconforming uses in a residential zone or uses in the CN or CB zones)." That Section 21A.62.040 shall be amended to delete the definition of "Parking, off site (to support nonconforming uses in a residential zone or uses in the CN or CB zones)".
- x. Deleting the definition of "Parking, park and ride lot." That Section 21A.62.040 shall be amended to delete the definition of "Parking, park and ride lot".

- y. Deleting the definition of "Parking, park and ride lot shared with existing use." That Section 21A.62.040 shall be amended to delete the definition of "Parking, park and ride lot shared with existing use".
- z. Amending the definition of "Parking, shared" That the definition of "Parking, shared" shall be amended to read as follows:

PARKING, SHARED: Joint use of a parking lot or area for more than one principal use.

aa. Amending the definition of "Parking space" That the definition of "Parking space"

shall be amended to read as follows:

PARKING SPACE: Space within a parking area of certain dimensions as defined in Chapter 21A.44 of this title, exclusive of access drives, aisles, ramps, columns, for the storage of one vehicle.

bb. Amending the definition of "Parking study" That the definition of "Parking study"

shall be amended to read as follows:

PARKING STUDY: A study prepared by a licensed professional traffic engineer specifically addressing the parking demand generated by a use and which provides information necessary to determine whether proposed parking will have a material negative impact to adjacent or neighboring properties.

cc. Amending the definition of "Parking, tandem" That the definition of "Parking,

tandem" shall be amended to read as follows:

PARKING, TANDEM: The in-line parking of one vehicle behind another in such a way that one parking space can only be accessed through another parking space.

dd. Adding the definition of "Planning director." That Section 21A.62.040 shall be

amended to add the definition of "Planning director", which shall read as follows:

PLANNING DIRECTOR: The director of the Salt Lake City Planning Division, or his/her designee.

- ee. Deleting the definition of "Planning official." That Section 21A.62.040 shall be amended to delete the definition of "Planning official".
- ff. Adding the definition of "Primary entrance." That Section 21A.62.040 shall be

amended to add the definition of "Primary entrance", which shall read as follows:

PRIMARY ENTRANCE: The entrance to a building, parcel, or development most used by the public for day-to-day ingress and egress.

gg. Amending the definition of "Street" That the definition of "Street" shall be amended

to read as follows:

STREET: A vehicular way which may also serve for all or part of its width as a way for pedestrian traffic, whether called street, highway, thoroughfare, parkway, throughway, road, avenue, boulevard, lane, place, alley, mall or otherwise designated.

hh. Amending the definition of "Vanpool" That the definition of "Vanpool" shall be

amended to read as follows:

VANPOOL: A group of seven (7) to fifteen (15) commuters, including the driver, who share the ride to and from work or other destination on a regularly scheduled basis.

ii. Adding the definition of "Vehicle." That Section 21A.62.040 shall be amended to add

the definition of "Vehicle", which shall read as follows:

VEHICLE: A device by which any person or property may be transported upon a public highway except devices used exclusively upon stationary rails or tracks or exclusively moved by human power.

jj. Amending the definition of "Vehicle, electric" That the definition of "Vehicle,

electric" shall be amended to read as follows:

VEHICLE, ELECTRIC: A device which is considered a vehicle that uses electricity as its primary source of power, such as a plug-in electric vehicle or a plug-in hybrid electric vehicle. An electric vehicle does not include devices that are moved by human power.

kk. Adding the definition of "Vehicle, recreational." That Section 21A.62.040 shall be

amended to add the definition of "Vehicle, recreational", which shall read as follows:

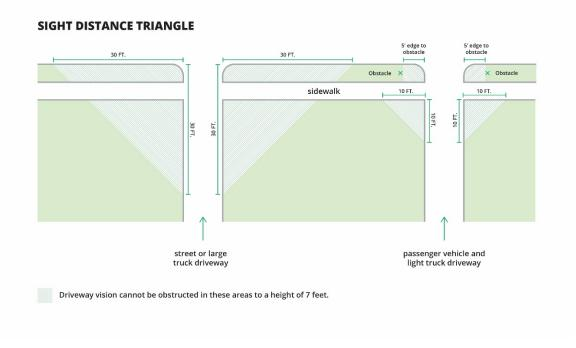
VEHICLE, RECREATIONAL: Any motorized vehicle and/or associated nonmotorized equipment used for camping, traveling, boating, or other leisure activities including, but not limited to campers, boats, travel trailers, motor homes, snow mobiles, wave runners, and other vehicles designed for traveling on water (motorized and non-motorized). Trailers used for transporting this type of vehicle are also included within this definition.

SECTION 27. Replacing Illustration I in Salt Lake City Code Section 21A.62.050. That

Section 21A.62.050 of the Salt Lake City Code (Zoning: Definitions: Illustrations of Selected

Definitions) shall be, and hereby is amended to replace Illustration I as follows:

# ILLUSTRATION I SIGHT DISTANCE TRIANGLE



SECTION 28. <u>Effective Date</u>. This Ordinance shall become effective on the date of its first publication.

Passed by the City Council of Salt Lake City, Utah, this \_\_\_\_\_ day of \_\_\_\_\_,

202\_.

ATTEST AND COUNTERSIGN:

CHAIRPERSON

CITY RECORDER

Transmitted to Mayor on \_\_\_\_\_\_.

Mayor's Action: \_\_\_\_\_Approved. \_\_\_\_\_Vetoed.

## MAYOR

CITY RECORDER (SEAL)

Bill No. \_\_\_\_\_ of 202\_. Published: \_\_\_\_\_\_\_.

Ordinance amending parking regulations (final)

APPROVED AS TO FORM Salt Lake City Attorney's Office

Date: August 31, 2020 By: C. Nielson, Senior City Attorney Pau

# **TABLE OF CONTENTS**

### **TABLE OF CONTENTS**

- 1. PROJECT CHRONOLOGY
- 2. NOTICE OF CITY COUNCIL HEARING
- 3. PLANNING COMMISSION
  - A) AGENDA NOTICE
  - B) STAFF REPORT
  - C) AGENDA AND MINUTES
  - D) STAFF PRESENTATION SLIDES
  - E) ADDITIONAL PUBLIC COMMENTS RECEIVED
- 4. ORIGINAL PETITION

# **1. PROJECT CHRONOLOGY**

# PARKING CHAPTER PROJECT CHRONOLOGY

Petition: PLNPCM2017-00753 21A.44- Off Street Parking, Mobility and Loading Zoning Text Amendments

| May 2017           | Planning staff developed and released a <i>Request for Proposal</i> to re-write Chapter 21A.44, Off Street Parking, Mobility and Loading Chapter of the zoning ordinance   |  |
|--------------------|--|--|
|                    | Clarion Associates submitted the lone response to the request  |  |
| June 2017          | Selection committee awarded contract to Clarion Associates. Committee<br>represented the following divisions/departments: Planning, Transportation,<br>Redevelopment Authority, and Housing and Neighborhood Development |  |
| July 2017          | Contract finalized, and project kickoff meeting held with Clarion<br>Associates to discuss issues and goals  |  |
| September 2017     | Mayor initiates the petition PLNPCM2017-00753 regarding Chapter 21A.44 amendment   |  |
|                    | City's Public Engagement Team conducts meeting with Clarion<br>Associates and identified business and developer stakeholders to gather<br>initial comments   |  |
|                    | Collected comments from Bicycle Advisory Board at monthly meeting  |  |
|                    | Internal meetings with the following divisions: Planning, Building Services, and Transportation divisions  |  |
| October 2017       | Planning Commission briefing   |  |
|                    | Business Advisory Board briefing   |  |
| November 2017      | Public survey conducted online with results given to Clarion Associates for consideration  |  |
| December 2017      | Public open house held at Liberty Senior Center  |  |
| February 2018      | Draft chapter received from Clarion Associates   |  |
| March – April 2018 | Draft chapter circulated to city departments for review and comment  |  |
|                    | Department comments sent to Clarion for incorporation into a public draft  |  |
| May 2018           | Clarion provided first public draft and met with external steering group   |  |

| June – Dec 2018  | Project on hold due to changes in Planning staff, new project manager   |  |  |
|------------------|---|--|--|
| Jan – June 2019  | Planning staff re-started work on the project and began public outreach with The Downtown Alliance and community council presentations  |  |  |
| June – July 2019 | Draft chapter published on city's website and emailed to more than 2,000 public contacts for review   |  |  |
|                  | <ul> <li>Planning staff conducted six public open houses to acquire public input</li> <li>Main library (2)</li> <li>Glendale library</li> <li>Partners in the Park evening event</li> <li>Sugar House fire station (2)</li> </ul> |  |  |
| September 2019   | Planning staff held two work sessions with the Planning Commission (September 11 and September 25)  |  |  |
| January 2020     | Public Hearing and Planning Commission recommendation for adoption  |  |  |

# 2. NOTICE OF CITY COUNCIL HEARING

## **NOTICE OF PUBLIC HEARING**

The Salt Lake City Council is considering Petition **PLNPCM2017-00753 Off Street Parking, Mobility, and Loading Ordinance** - A request by former Mayor Jackie Biskupski to modify Zoning Ordinance Chapter 21A.44 Off-Street Parking, Mobility, and Loading. The overall goal of the project is to make the parking chapter more user friendly while still accomplishing related citywide goals related to economic development, sustainability, and land use. The proposed text amendments to the Off Street Parking Ordinance include:

- 1. Updated parking requirements to better reflect current market demand in the City based on community feedback and previous parking studies commissioned by the City and RDA;
- 2. Simplify confusing parking regulations that are difficult for property owners to understand and use significant staff resource to interpret and administer;
- 3. Address technical issues that have been identified through the day to day administration of the parking chapter; and
- 4. Establish a framework that allows for a parking ordinance that can be responsive to the changing dynamics of Salt Lake City's development patterns.

The amendment will affect chapter 21A.44 of the zoning ordinance. Related parking provisions of Title 21A.44 may also be amended as part of this petition.

As part of their study, the City Council is holding two advertised public hearings to receive comments regarding the petition. During these hearings, anyone desiring to address the City Council concerning this issue will be given an opportunity to speak. The Council may consider adopting the ordinance on the same night of the second public hearing. The hearing will be held electronically:

- DATE: Date #1 and Date #2
- TIME: 7:00 p.m.
- PLACE: **\*\***This meeting will not have a physical location.

\*\*This will be an electronic meeting pursuant to the Salt Lake City Emergency Proclamation. If you are interested in participating in the Public Hearing, please visit our website at <u>https://www.slc.gov/council/</u> to learn how you can share your comments during the meeting. Comments may also be provided by calling the 24-Hour comment line at (801)535-7654 or sending an email to <u>council.comments@slcgov.com</u>. All comments received through any source are shared with the Council and added to the public record.

If you have any questions relating to this proposal or would like to review the file, please call Eric Daems at 801-535-7236 between the hours of 8:00 a.m. and 5:00 p.m., Monday through Friday or via e-mail at <u>eric.daems@slcgov.com</u>

People with disabilities may make requests for reasonable accommodation no later than 48 hours in advance in order to participate in this hearing. Please make requests at least two

business days in advance. To make a request, please contact the City Council Office at <u>council.comments@slcgov.com</u>, 801-535-7600, or relay service 711.

**3. PLANNING COMMISSION A. Original Notice and Postmark** December 30, 2019

| 4770 S. 5600 W.<br>WEST VALLEY CITY, UTAH 84118<br>FED.TAX I.D.# 87-0217663<br>801-204-6910 | Deseret News   | a The Salt Lake Tribune   |  |
|---|--|---|--|
| PROOF OF PUBLICATION CUSTOMER'S   | СОРУ   | <u> </u>  |  |
| CUSTOMER NAME AND ADDRESS   | ACCOUNT NUMBER   | - · ·   |  |
| PLANNING DIVISION,<br>ACCOUNTS PAYABLE<br>PO BOX 145480                                     | 9001394298   |   |  |
| FO BOX 143480   | 1  |   |  |
| SALT LAKE CITY UT 84114   | -  |   |  |
|   | Notice of Public Hearing   |   |  |
| ACCOUNT NAME  | On Wednesday, January 8, 2020, the Salt Lake City<br>Planning Commission will hold a public hearing to con-<br>sider making recommendations to the City Council re-      |   |  |
| PLANNING DIVISION,  |  | garding the following petitions:  |  |
| TELEPHONE   | ORDER # / INVOICE NUMBER   | <ol> <li>Off-Street Parking Chapter Ordinance Revision - A<br/>public hearing will be held in regard to the proposed<br/>revisions to the off-street parking dnapter of the zon-<br/>ing ordinance. The parking dnapter determines how<br/>much parking is required for each land use, where the<br/>parking can be located, bicycle parking requirements,<br/>and other similar requirements. The proceed amend<br/>and the similar requirements the proceed amend.</li> </ol> |  |
| 8015357759  | 0001277537 /   | much parking is required for each land use, where the<br>parking can be located, bicycle parking requirements,<br>and other similar requirements. The proposed amend-   |  |
| PUBLICATION SCHEDULE  |  | a. Update parking requirements to better reflect cur-   |  |
| START 12/28/2019 END 12/28/2019   |  | rent market demand in the City based on community<br>feedback, City master plans, and planning best practi-<br>ces;   |  |
| CUSTOMER REFERENCE NUMBER   | b. Simplify confusing parking regulations that are dif-<br>ficult for property owners to understand and use sig-<br>nificant staff resource to interpret and administer; |   |  |
| Planning Commission Meeting 1/8/20  | <ul> <li>c. Address technical issues that have been identified<br/>through the day to day administration of the parking<br/>drapter;</li> </ul>                          |   |  |
| CAPTION   |  | d. Establish a framework that allows for a parking or-  |  |
| Notice of Public Hearing On Wednesday, Januar   | v 8 2020 the Salt Lake City Planning Co  | dinance that can be responsive to the changing dynam-<br>ics of Salt Lake City's development patterns.  |  |
| SIZE  | (Staff contact: Eric Daems at (801) 535-7236 or eric.<br>daems@slcgov.com) Case number PLNPCM2017-00753  |   |  |
| 48 LINES 2 COLUMN(S)  |  | The public hearing will begin at 5:30 p.m. in room 326 of the City County Building, 451 South State Street, Salt Lake City, UT.   |  |
| TIMES TOTAL COST  | The City & County Building is an accessible facility.<br>People with disabilities may make requests for reason-  |   |  |
| 101112-0051   |  | able accommodation, which may include differnate for-<br>mats, interpreters, and other auxiliary aids and serv-<br>ices. Please make requests at least two business days in   |  |
| 2 125.00  | advance. To make a request, please contra<br>ning Office at 801-535-7757, or relay ser<br>1277537  |   |  |

#### AFFIDAVIT OF PUBLICATION

AS NEWSPAPER AGENCY COMPANY, LLC dba UTAH MEDIA GROUP LEGAL BOOKER, I CERTIFY THAT THE ATTACHED ADVERTISEMENT OF <u>Notice of Public Hearing On Wednesday, January 8, 2020, the Salt Lake City Planning Commission will hold a public hearing to consider making recommendations to FOR PLANNING DIVISION, WAS PUBLISHED BY THE NEWSPAPER AGENCY COMPANY, LLC dba UTAH MEDIA GROUP, AGENT FOR DESERET NEWS AND THE SALT LAKE TRIBUNE, DAILY NEWSPAPERS PRINTED IN THE ENGLISH LANGUAGE WITH GENERAL CIRCULATION IN UTAH, AND PUBLISHED IN SALT LAKE CITY, SALT LAKE COUNTY IN THE STATE OF UTAH. NOTICE IS ALSO POSTED ON UTAHLEGALS.COM ON THE SAME DAY AS THE FIRST NEWSPAPER PUBLICATION DATE AND REMAINS ON UTAHLEGALS.COM INDEFINITELY. COMPLIES WITH UTAH DIGITAL SIGNATURE ACT UTAH CODE 46-2-101; 46-3-104.</u>

| PUBLISHED ON Start 12/28/2019 End 12/28/2019   | Il Da ha  |
|--|---|
| DATE <u>12/30/2019</u>                         | SIGNATURE   |
| STATE OF UTAH )                                |   |
| COUNTY OFSALT LAKE)                            |   |
| SUBSCRIBED AND SWORN TO BEFORE ME ON THIS 28TH | DAY OF DECEMBER IN THE YEAR 2019                                |
| BY_LORAINE GUDMUNDSON                          |   |
| NOT MY   | JAE LEVI<br>TARY PUBLIC - STATE OF UTAH<br>Comm. Exp 05/29/2022 |

Commission # 700608



**3. PLANNING COMMISSION B. Staff Report** January 8, 2020



**Staff Report** 

#### PLANNING DIVISION COMMUNITY & NEIGHBORHOODS

TO: Salt Lake City Planning Commission

**FROM:** Eric Daems, AICP, Principal Planner

DATE: January 8<sup>th</sup>, 2020

**RE:** PLNPCM2017-00753- Off-Street Parking, Mobility, and Loading Ordinance Amendment

# ZONING TEXT AMENDMENT

#### **PROPERTY ADDRESS:** City-Wide **MASTER PLAN:** Plan Salt Lake **ZONING DISTRICTS:** All

#### **REQUEST:**

A request by Mayor Jackie Biskupski to review and modify Zoning Ordinance Chapter 21A.44 Off-Street Parking, Mobility, and Loading. The overall goal of the project is to make the parking chapter more user friendly while still accomplishing related citywide goals related to economic development, sustainability, and land use. The proposed text amendments to the Off-Street Parking Ordinance include:

- 1. Updated parking requirements to better reflect current market demand in the City based on community feedback and previous parking studies commissioned by the City and RDA;
- 2. Simplify confusing parking regulations that are difficult for property owners to understand and use significant staff resource to interpret and administer;
- 3. Address technical issues that have been identified through the day to day administration of the parking chapter; and
- 4. Establish a framework that allows for a parking ordinance that can be responsive to the changing dynamics of Salt Lake City's development patterns.

#### **RECOMMENDATION:**

Based on the information in this staff report and the factors to consider for zoning text amendments, Planning Staff recommends that the Planning Commission forward a positive recommendation to the City Council to adopt the proposed zoning ordinance text amendments with the following condition:

1. Ordinance language be amended as necessary to ensure consistency with other code sections and references in the zoning ordinance.

#### **ATTACHMENTS:**

- A. <u>Petition Initiation</u>
- B. Proposed Parking Ordinance

- C. Off-Street Parking Manual
- D. Parking Context Map
- E. <u>Analysis of Standards</u>
- F. <u>Master Plan Compatibility</u>
- G. Public Process Timeline
- H. Public Comments
- I. <u>City Department Comments</u>

#### **BACKGROUND:**

As transportation and land uses change over time, the demand for parking changes. Cities frequently struggle to strike a balance between too much parking and inadequate parking. Parking requirements that are too high can waste land, increase development costs, lead to demolition of structures to meet parking requirements, increase stormwater runoff, compromise water quality, and discourage pedestrian activity. Parking requirements that are too low may lead to increased traffic congestion, difficulty leasing or selling property, and spillover parking onto adjacent residential streets.

In June 2017, the Planning Division hired consulting firm Clarion and Associates to perform a comprehensive review and update of Chapter 21A.44 Off-Street Parking, Mobility, and Loading of the zoning ordinance. The provisions of this chapter determine the parking regulations in all areas of the City, but do not include regulations for on-street parking. The process included internal meetings with City divisions most closely involved with the parking chapter and a thorough public engagement plan that is outlined in Attachment G of this report. Following the completion of the work of the consultant, Planning Staff worked to address commentary received, finish the public engagement efforts, and to produce a fully revised parking ordinance. The proposed revisions are primarily located within Chapter 21A.44, but other sections of the zoning code related to parking are also proposed to be amended.

#### **Project Scope**:

This project updates the City's regulations for off-street parking including:

- Minimum and maximum number of parking stalls required/allowed
- Permitted alternatives to off-street parking requirements
- Parking lot design, access, and dimensional standards

#### **Purpose:**

Implement citywide goals related to economic development, sustainability, and land use including:

- Create parking regulations that reflect current market demand in the City
- Reinforce Salt Lake City as a place for people, not cars
- Eliminate barriers to economic growth and affordable/sustainable housing
- Allow for flexibility
- Reduce auto dependency encourage safe and efficient alternatives
- Protect neighborhoods
- Minimize visual impacts of parking (surface and structured)
- Minimize pedestrian conflicts with vehicles
- Be environmentally friendly (emissions, water quality, heat island)

#### **PROPOSED AMENDMENTS:**

#### **General Comments**

The following sections introduce the proposed chapter 21A.44 and highlight significant changes. These changes are based on the cumulative feedback of the community and stakeholders, internal staff discussions, feedback from the Planning Commission, objectives identified in Salt Lake City's various master plans, recommendations from project consultant Clarion & Associates, and industry best practices. The proposed ordinance is included in Attachment B. A version of the proposed ordinance which includes comprehensive footnotes documenting each proposed revision is available upon request from the Salt Lake City Planning department.

#### 21A.44.010: Purpose

This section outlines the objectives of the off-street parking chapter. The language has been updated from the previous ordinance to include the stated purpose of:

- **A.** Avoiding and mitigating traffic congestion and reducing the financial burden on taxpayer funded roadways;
- **B.** Providing necessary access for service and emergency vehicles;
- **C.** Providing for safe and convenient interaction between vehicles, bicycles, and pedestrians;
- **D.** Providing flexible methods of responding to the transportation and access demands of various land uses in different areas of the city;
- **E.** Reducing storm water runoff, reducing heat island effect from large expanses of pavement, improving water quality, and minimizing dust pollution;
- **F.** Establishing context-sensitive parking standards to reflect the current and future built environment of neighborhoods; and
- **G.** Avoiding and mitigating the adverse visual and environmental impacts of large concentrations of exposed parking.

### 21A.44.020: Applicability

This section establishes the thresholds and requirements for when developments are required to comply with the parking regulations. All new development is required to comply.

#### Expansions

The current standards require compliance with the parking regulations for any expansions – large or small. A low threshold tends to discourage small expansion projects as the cost to improve and/or expand the parking facilities may outweigh the benefits of expanding the building or use. The proposed expansion threshold would require expansions (and cumulative expansions over a two-year period) that are larger than 25 percent of usable floor area to come into compliance with the parking regulations. Expansions less than 25 percent would not be required to comply with the proposed provisions. Developments would also be required to comply with the addition of one or more dwelling units, and the addition to or expansion of one or more structures that require conditional use permit approval.

#### Change of Use

This section proposes significant changes to the applicability thresholds for when a property changes from one type of land use to another. The current zoning code exempts development in the D-1, D-2, and D-3 zoning districts from needing to provide additional parking as a result of a change of use. To allow for broader flexibility and to encourage infill development and redevelopment, this exemption has been expanded to include all developments within the Urban Center Context and Transit Context areas.

Any change of use outside of the Urban Center Context area or Transit Center Context area that would require an increase in the minimum number of off-street parking spaces by 10 or more spaces or by 25 percent or more spaces, would be required to provide additional parking in compliance with the parking regulations.

Older buildings (built prior to 1944) would not require additional parking to be provided for changes in use. This provision is intended to encourage adaptive reuse of older buildings.

#### **Exemptions from Parking Requirements**

This section also introduces changes to which developments are exempt from parking requirements all-together. The current zoning code exempts nonresidential uses in buildings smaller than 1,000 square feet within commercial districts and the D-2 and D-3 zoning districts from having to provide parking. This exemption is now expanded to apply city-wide to all uses on lots (other than single-family or two-family dwellings) created prior to April 12, 1995 that are smaller than 5,000 square feet. This adds another level of flexibility and relief for small property and business owners that would otherwise not be able to use or develop the lot due to parking constraints.

Any development that is exempt from providing parking, but that elects to provide parking, will be required to comply with all location and design standards adopted by the City.

#### 21A.44.030: Calculation of Parking

This section explains how parking and loading requirements are calculated in the proposed parking chapter as well as identifies which types of parking spaces do not count toward minimum and maximum parking space requirements. This section has been mostly carried forward from the current code, with grammatical and formatting edits. All parking and loading requirements based on square footage are calculated using "usable floor area" as is current practice in Salt Lake City. Usable floor area includes all areas of a building with the exception of areas devoted to mechanical equipment and unfinished storage.

The section includes a proposed procedure for how parking and loading requirements are determined for a land use that is not listed in the table of *Minimum and Maximum Off-street Parking* requirements. The current zoning ordinance assigns a "catch-all" minimum parking requirement of three (3) spaces per 1,000 square feet for "all other uses." The proposed section retains that minimum and adds a maximum parking allowed requirement of five (5) spaces per 1,000 square feet. Two additional means have also been introduced by which parking requirements can be assigned to an unlisted use. The Planning Director now has the authority to assign a minimum or maximum number of off-street parking spaces required for an unlisted use based on a listed use with similar operating characteristics, occupancy classification or other factors. The Director can also determine the parking and loading requirements for any use based on a parking study submitted by the applicant that demonstrates the anticipated demand for the proposed development.

#### 21A.44.040: Required Off-street Parking

#### **Context Areas**

The current parking ordinance largely treats minimum parking required and maximum parking allowed based solely on the use of the property. Yet, Salt Lake City has a wide variety of development contexts that make any single approach to minimum and maximum parking requirements ineffective. The parking demand for a downtown area served by transit will be lower

than a downtown adjacent neighborhood or suburban shopping center. To ensure that minimum and maximum parking requirements reflect the built context (and future built context) of the area, the proposed parking ordinance includes four distinct "context areas" with minimum and maximum parking standards tailored to each. The *Minimum and Maximum Off-street Parking Table* lists the specific zoning districts included in each context area. The following is a brief narrative introducing each context area:

**General Context**: This context includes the City's zoning districts that tend to be more auto dependent and/or suburban in scale and parking needs. This context applies broadly to all zoning districts that are not specifically listed in the other context areas. Areas that fall into this category are the 300 West commercial corridor, the Redwood Road commercial corridor, and other developments that are in zoning districts not identified in a specific context area in the *Minimum and Maximum Off-Street Parking Table*.



Image 1: Typical Development Patterns within General Context

**Neighborhood Center**: This context includes areas with small- or moderate-scale shopping, gathering, or activity spaces, often within or adjacent to General Context areas, but that are not necessarily well served by transit. This category includes zoning districts with pedestrian-scale development patterns, building forms, and amenities. Areas that fall into this category are the 9th and 9th commercial node, the 15th and 15th commercial node, and other moderate scale commercial and mixed-use developments that are within the zoning districts identified in the *Minimum and Maximum Off-Street Parking Table*.



Image 2: Areas such as 9<sup>th</sup> and 9<sup>th</sup> are included as part of the Neighborhood Center Context **Urban Center**: This context includes zoning districts with dense, pedestrian-oriented development within more intensely developed urban centers. The parking demand in this context is higher than in the Transit Center Context, but lower than areas in the Neighborhood Center Context. Areas that fall into this category are the Sugar House Business District, areas adjacent to Downtown, and other developments that are within the zoning districts identified in the *Minimum and Maximum Off-Street Parking Table*.



Image 3: Areas such as Sugar House are included as part of the Urban Center Context

**Transit Context**: This context includes those zoning districts that immediately surround mass-transit facilities and/or are in the downtown core. These areas have the lowest parking demand and may be exempt from minimum parking requirements or be required to provide minimal off-street parking. Areas that fall into this category are the Central Business District, Central Ninth, the North Temple/400 South transit corridor, and other developments that are within the zoning districts identified in the *Minimum and Maximum Off-Street Parking Table*.



Image 4: Areas well serviced by mass-transit are included as part of the Transit Context

#### **Required Parking Table**

This section replaces and consolidates the current tables in Section 21A.44.030.G(1): Schedule of Minimum Off-street Parking Requirements; Section 21A.44.030.G(2): Table of District Specific Minimum Off-street Parking Requirements; and Section 21A44.030.H(2): Table of District Specific Maximum Parking Allowance. This table includes all of the use types listed in current Section 21A.33: Land Use Tables, making it clear how much parking is required for each land use allowed in the City. To make the table more user-friendly, similar use types have been grouped into categories and subcategories. All land uses have been included in the table. The inclusion of a land use within the parking table does not authorize the use within a zone or context. Section 21A.33 will still be used to authorize land uses within a zoning district.

#### **Parking Minimums**

All minimum parking standards have been reviewed against those used in other large but relatively low-density cities, and numerous changes have been made. In many cases the minimum requirements have been reduced or eliminated altogether (Transit/Urban Center contexts), but in a few cases (notably retail and restaurant uses) the exceptionally low standards in the current ordinance have been increased in order to reduce overflow parking in neighborhoods. The concerns of "spill-over" parking within neighborhoods was a major concern brought to light by the public and within the neighborhood master plans.

#### **Parking Maximums**

In effort to limit excess parking on a lot, the current parking chapter limits the amount of parking that can be provide on a property to 125% of the minimum parking amount. The current 125 percent maximum parking standard has been replaced with tailored maximums, by context, and targeted at the limited number of land uses where excessive parking significantly undermines planning goals aimed at walkability and urbanism. Land uses that are not typically associated with over-parking, such as day cares, parks, warehouses, and several industrial uses, do not have maximum parking requirements in the revised chapter. The maximum parking standards column in the table of *Minimum and Maximum Off-Street Parking* clarifies whether the maximum standard applies to only one context area, a combination of context areas, or to all context areas.

Parking provided in structures such as parking garages is proposed to include maximum parking allowed. Well located and planned parking garages can provide shared parking solutions for multiple properties. The placement and design of parking garages is already governed by the parking chapter and design standards of the zoning code. The intent of this provision is to encourage and facilitate parking solutions that serve multiple properties. Discussions with Downtown Alliance also revealed that national employers may insist on certain parking counts being provided for their employees. In this sense, parking garages can be a tool to incentivize employers to relocate downtown.

#### **Electric Vehicle Parking**

These standards were carried forward with minor grammatical and formatting edits. No substantive changes are proposed. Although not included as part of the proposed ordinance, Planning Staff worked closely with Salt Lake City's Sustainability department on new language and standards for Electric Vehicle Readiness. The intent will be to propose requirements that multi-family developments provide a certain percentage of Electric Vehicle Ready parking stalls at the time of development. The language should be anticipated as part of a future ordinance revision and could be included in the design section of the parking ordinance.

### Accessible Parking

These standards were carried forward and simplified with minor grammatical and formatting edits. A proposed standard clarifies that parking areas with four (4) or fewer vehicle parking spaces are not required to identify an accessible space with signs or striping, but that a minimum of one (1) space needs to comply with ADA standard dimensions. The table of *Accessible Parking Required* was simplified.

#### **Bicycle Parking**

This section has been thoroughly revised as existing standards were not meeting the goals and objectives listed in the various City master plans. The existing bicycle parking standards are based on a percentage of vehicle parking provided. This meant that the less parking a development provided, whether through reductions or otherwise, the less bicycle parking that was required to be provided. That logic does not match the City's goals to be more bikeable and less dependent on automobiles. The proposed standards are based on use and are categorized by context. They have been compared with cities of similar size and dynamic. When a development provides secure/enclosed bicycle parking, the requirement is reduced by half.

#### 21A.44.050: Alternatives to Minimum and Maximum Parking Calculations

To increase flexibility, this section is proposed to include new tools allowing by-right adjustments to parking requirements as well as authorizing the Planning Director to modify parking requirements based on an approved parking study. The adjustments allowed under this section can be used in any combination to reduce the minimum number of required parking spaces identified in the *Minimum and Maximum Off-street Parking* table by up to 40 percent.

Certain alternatives are proposed to be removed from the current ordinance based on community feedback and internal observation. It was found that certain provisions were not reducing overall parking demand and that the burden was shifting from developers to neighboring properties, including along the public right-of-way. For example, the provision to allow on-street parking proved hard to administer and created a sense of ownership or entitlement to parking that should have been public. Removing the standard would allow for future flexibility within the public right-of-way. Those alternatives that are proposed to be eliminated include: credit for on-street parking, pedestrian friendly amenities, off-site parking (as a reduction tool), and use of excess parking in a park and ride lot.

Many of the items currently listed as Transportation Demand Management (TDM) strategies are now included in other sections of the proposed parking chapter and are not listed in this section.

#### **Shared Parking**

These standards explain how much parking is required when two (2) or more uses share a parking area. A new system for calculating parking reductions is introduced that establishes reduction factors based on the land uses rather than the hours of operation (which is difficult to enforce and administer). The current maximum distance allowed for shared parking areas of 500 feet has been increased between 600-1,200 feet, based on parking context and to reflect national trends and Salt Lake City's large block sizes. This proposed approach allows mixed-use development the opportunity to reduce the minimum number of required parking spaces to better reflect the parking demands of a mixed-use development. For reference, example calculations have been provided in the text to help users navigate the proposed methods for determining parking requirements. Standards for required documentation for shared parking facilities are introduced and are intended to simplify administration and avoid continued monitoring of cooperation agreements over time.

### **Proximity to Fixed-Rail Transit**

This standard is proposed to allow all multi-family or commercial properties (not just new development) within one-quarter (1/4) mile of a fixed transit station to reduce the number of minimum required parking spaces by 25 percent (down from 50%). The measurement technique is changed from "based on walking distance" to "measured radially in a straight line." The reduction is available for all contexts except Transit, as the minimums in that context are already based on their proximity to transit.

### Affordable and Senior Housing

These standards would allow for a reduction to the number of minimum parking spaces required if the development provides income restricted and/or age restricted units. The current reduction of 50 percent has been decreased to 25 percent to reflect the already reduced parking requirements and tailored minimums in the *Minimum and Maximum Off-street Parking* table. Eligibility requirements and thresholds are also clarified.

New to this chapter is that qualifying affordable or senior housing projects could reduce their parking by an additional 15 percent when they are located within one-quarter mile of a bus stop that is serviced by a high-frequency bus route.

### **Car Pool and Carshare Parking**

These proposed standards would allow developments with 100 or more parking spaces to count every dedicated van pool space towards seven of the minimum parking spaces required, and every car pool space to count towards three of the minimum parking spaces required. Working with the City Sustainability department, the section is proposed to include a provision to allow for parking lots of any size to count four spaces towards each designated carshare vehicle space.

### Valet Parking Services

These provisions would allow for parking stalls be replaced on a one-to-one basis for each valet stall provided. The section clarifies qualifying standards but is largely carried over from the current code.

### Parking Study Demonstrating Different Parking Needs

This standard is proposed to allow an applicant to submit a parking study to the Planning Director justifying adjustments to the minimum or maximum required parking standards. This provides a "relief valve" for unique projects that justify alternative parking requirements.

### 21A.44.060: Parking and Loading Location and Design

The current parking and loading location and design standards are found throughout chapter 21A.44 and other parts of the zoning ordinance. This section proposes to consolidate those standards and update them to reflect the proposed context area approach. Notably, the table for parking setbacks has been reorganized into parking contexts and relocated to this section. Specific design standards for the D-1, D-3, D-4, G-MU, TSA, and parking garages have been relocated to this chapter with minor grammatical modifications. The provisions for recreational vehicle parking have been clarified and are located at the end of this section. Some standards were simplified and/or removed because they were no longer necessary as a result of other edits within the parking chapter. Technical standards were largely moved to the proposed *Parking Standards Manual*.

### 21A.44.070: Off-street Loading Areas

This section includes the proposed standards for how many off-street loading areas are required for developments. These standards were revised to reflect current trends toward more frequent

deliveries by smaller trucks that do not require large spaces to load or unload without blocking traffic or parking areas. The standards were also clarified to include mixed-use buildings.

### 21A.44.080: Drive-Through Facilities and Vehicle Stacking Areas

This section includes the standards regulating drive-through facilities and vehicle stacking areas. Standards were largely carried over from the existing code, however drive-through stacking spaces were organized by parking context. As part of this revision, redundant provisions for drive-through facilities found in chapter 21.A.40.060 have been proposed to be eliminated.

### 21A.44.090: Modifications to Parking Areas

### Administrative Adjustments

This tool is largely carried over from the existing ordinance and would grant the Planning or Transportation Director the authority to make minor modifications to the standards in the parking chapter based on certain criteria. Examples include modifications to dimensions or geometries of parking, loading, or maneuvering areas.

#### **Special Exceptions**

The revised ordinance would eliminate the parking "catch-all" exception (#7), currently found in the Special Exceptions chapter 21A.52, as more specific standards have been incorporated into the provisions throughout. The two special exceptions that would continue to be authorized are for front yard parking and surfacing materials for vehicle and equipment storage.

#### 21A.44.100: Use and Maintenance

This section proposes standards for how parking areas can be used as well as the maintenance requirements. These standards were largely carried forward as-is with minimal edits.

### 21A.44.110: Nonconforming Parking and Loading Facilities

This section includes the proposed standards addressing nonconforming parking and loading facilities. Chapter 21A.38: *Nonconforming Uses and Noncomplying Structures*, lays the foundation for how nonconformities are addressed in the zoning ordinance; however, there is some overlap with the standards provided in chapter 21A.44 specific to parking and loading facilities. The current 21A.38.070.B is proposed to be deleted as this content is now addressed in the proposed parking chapter. The ordinance includes proposed tools that will provide a level of flexibility that should address any concerns related to the reconstruction of parking and loading areas on challenging sites. It also introduces a standard that allows a site made nonconforming as a result of an acquisition of property by eminent domain for a right-of-way to be deemed lawful and conforming. This provides an outlet for a site that is made non-conforming when land area or setbacks are reduced by circumstances outside of their control.

### **Parking Standards Manual**

City staff has elected to create a new *Parking Standards Manual* (Attachment C) in conjunction with this effort to relocate technical/engineering material from chapter 21A.44 into a technical design manual. This approach would simplify the zoning ordinance and remove details from the code that are of little/no interest to the general public. Including design and engineering minutia in the zoning code makes it more difficult for citizens to navigate and find what they are looking for.

This approach would also allow the City to update minor technical/engineering standards without going through the zoning ordinance amendment procedure. It is important for the City to continue updating its technical standards as research and best practices emerge.

### **Grammar and Minor Corrections**

The proposed ordinance includes updated grammar and formatting throughout. Spelling errors, typos, or grammatical errors from the current regulations have been corrected.

### Definitions

The revised chapter includes proposed parking-related definitions that were not previously included in chapter 21A.62: *Definitions*.

### **KEY CONSIDERATIONS:**

The following key considerations have been identified for the Planning Commission's review and potential discussion.

- 1. Align with the goals of Plan Salt Lake and the various neighborhood master plans
- 2. Encourage infill development and redevelopment
- 3. Simplify to be more user-friendly and easier to implement
- 4. Modernize to reflect best practices and current market trends for parking
- 5. Reconsider the current "one-size fits all" approach in favor of "context based" parking
- 6. Required parking minimums for multi-family developments in General Context
- 7. Parking Reductions for Developments Adjacent to High-Frequency Bus Stops

### Consideration 1: Align with the goals of Plan Salt Lake and the various neighborhood master plans

The various City master plans contain the collective goals and objectives of Salt Lake City. Many of these goals and adopted policies relate to how the City grows and how to provide balanced transportation networks that reduce automobile dependency while supporting economic growth and affordability. Goals of the City also focus on neighborhood vitality, providing transportation choices, and enhancing the public realm through design, architecture, and development that is context sensitive. Throughout the revision process, Staff sought to implement as many objectives within the master plans as possible. A comprehensive analysis of those standards and the proposed changes can be found in Attachment F of this report.



Image 5: Master Plans such as Plan Salt Lake helped frame the proposed ordinance

### Consideration 2: Encourage infill development and redevelopment

Infill development and the redevelopment of under-utilized properties are important components for economic growth within an established community like Salt Lake City. The proposed ordinance encourages these types of developments by:

- Establishing context-based parking standards that are responsive to the unique characteristics of Salt Lake City's neighborhoods and development patterns
- Providing alternative methods to modify minimum and maximum parking
- Allowing parking reductions for affordable/senior housing
- Relaxing parking requirements for change or expansion of use

### Consideration 3: Simplify to be more user-friendly and easier to implement

Improved ordinance usability was a focus of the revised parking chapter. The goal was to create a chapter that was clear for the public and developers to use but was also simpler to administer for City Staff. The proposed ordinance has been modified to include:

- Improved ordinance usability through the use of tables and the consolidation of parking standards that were previously scattered throughout the code
- New parking requirement tables with uses organized by category and context
- Simplified processes for adjustments to minor technical matters
- Clarified layout and language throughout

### Consideration 4: Modernize to reflect best practices and current market trends for parking

The current parking ordinance for Salt Lake City has not evolved with modern planning practices. Many of the parking count figures are based on outdated models and have not considered the built context or alternative options to traditional parking. The proposed ordinance seeks to implement the latest planning practices and allow for more flexibility based on current market demands for parking. Specifically, the proposed ordinance includes:

- Tailored standards based on four parking contexts
- Market driven minimum and maximums, particularly where mass transit is available
- Adjusted standards for drive-through & loading areas based on best practices
- Revised method of calculating bicycle parking standards to match development activity
- New options for car/van-pool, car share, and shared parking
- Lowered overall required parking in effort to reduce surface area heat gain and water contamination from parking lots and to encourage alternative means of transportation to lower emissions

### Consideration 5: Reconsider the current "one-size fits all" approach in favor of "context based" parking

The existing ordinance contains parking minimums and maximums that are largely based only on a proposed land use. In some cases, there were some minor modifications based on the underlying zoning designation, but it was still largely a one-size fits all approach. The idea of standards that were adaptive to their setting or context was a key consideration presented throughout the various master plans of the City and was a common theme throughout the public engagement process. To this end, the revised parking ordinance has been organized to include four parking contexts: Transit Center, Urban Center, Neighborhood Center, and General. These contexts will help the parking standards to be more responsive to the unique circumstances of the various neighborhoods within Salt Lake City. The proposed ordinance also establishes a frame work that would allow for additional parking contexts in the future if needed.

### Consideration 6: Required parking minimums for multi-family developments in General Context

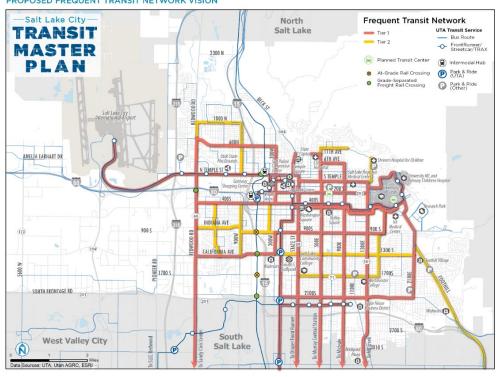
Throughout the public engagement process, the minimum parking requirements for multi-family uses was listed at 2 stalls per dwelling unit, regardless of bedroom type. The public was generally supportive of this standard in each of the engagement events held. However, during the work sessions with the Planning Commission, most felt that this number was too high. Staff has now proposed 1 stall per unit for studio and 1-bedroom apartments and 1.25 stalls per unit for units with more than 1 bedroom. Staff felt this would provide some additional parking for residents that have more than 1 vehicle or for guest parking. Furthermore, these would only be the minimums. A development may choose to include surface parking for up to 2 spaces per dwelling unit for studio ad 1-bedroom units, or 3 stalls per unit for larger apartments. Typical multi-family developments in the general context are averaging about 1.6 stalls per unit. The proposed standards would still allow for that amount of parking to be provided but would not dictate that it had to be installed if the market demand was for less.

|  |   | Minimum Parking  | g Requirement   |  |   |
|--|---|--|---|--|---|
|  | General   | Neighborhood   | Urban Center  | Transit  |   |
|  | Context   | Center Context   | Context   | Context  | Maximum   |
| Land Use   | All zoning districts not<br>listed in another<br>context area                 | RB, SNB, CB, CN, R-<br>MU-35,<br>R-MU-45, SR-3,<br>FB-UN1, FB-SE | D-2, MU, TSA-T,<br>CSHBD1. CSHBD2   | D-1, D-3 D-4, G-MU,<br>TSA-C, UI,<br>FB-UN2, FB-UN3, FB-<br>SC. R-MU | Parking Allowed   |
| Vehicle Stacking and Drive-Thr<br>Outdoor Sales/Display/Leasing, |   | A.44.040A.6  |   |  |   |
| Residential Uses   |   |  |   |  |   |
| Household Living   |   |  |   |  |   |
| Artists' loft/studio   | 1.5 spaces<br>per DU  | 1 space<br>per DU  | 0.5 spaces<br>per DU  | No Minimum   | No Maximum  |
| Manufactured home  |   |  |   |  |   |
| Mobile home  | 2 spaces per DU   | 1 space per DU   |   |  | All Contexts:<br>4 spaces, not<br>including   |
| Single-family (attached)   |   |  |   | No Minimum   |   |
| Single-family (detached)   |   |  |   |  |   |
| Single-family cottage<br>development building form               | 1 space per DU  | , space  |   |  | recreational vehicle<br>parking spaces  |
| Twin home  | 2   |  |   |  |   |
| Two-family   | 2 spaces per DU   |  |   |  |   |
| Multi-family   | Studio and 1<br>bedrooms: 1 space<br>per DU, 2+ bedrooms<br>1.25 space per DU | Studio and 1+<br>be trooms: 1 space<br>per DU                    | Studio: No<br>Minimum<br>1 bedroom: 0.5<br>space per DU<br>2+ bedrooms: 1<br>space per DU | No Minimum   | All Contexts:<br>Studio & 1 Bedroon<br>2 spaces per DU<br>2+ bedrooms: 3<br>spaces per DU |

### **Consideration 7: Parking Reductions for Developments Adjacent to High-Frequency Bus Stops**

This particular consideration has produced a split opinion throughout the revision process. Most residents felt that parking reductions should not be granted alone for proximity to high-frequency bus stops. The reasons cited included that they felt the stops lacked permanency and they feared the service was not reliable enough to be counted on for users other than commuters. This was discussed considerably in the work-sessions with the Planning Commission. Some commissioners agreed with public sentiment, while others felt it would be a lost opportunity considering the amount of investment Salt Lake City has made in these routes, particularly when the other goals of the City, such as improved air quality and providing affordable housing, are considered.

Given these viewpoints, Staff has recommended to tie the reduction specifically to the goal for more affordable housing by allowing for an additional parking reduction of up to 15% for qualifying affordable housing developments located within one-quarter mile of a bus stop that is serviced by high-frequency routes (proposed 21A.44.050.D). Currently, this would include routes 2,9,21, and 200 (see map and chart below). As additional routes improve frequency, including for nights and weekends, they would also qualify for this provision.



PROPOSED FREQUENT TRANSIT NETWORK VISION

Images 7 (map) & 8 (table): Existing and proposed high-frequency bus routes

|      | Bus Service Frequency |         |        |        |               |  |  |  |  |  |
|------|-----------------------|---------|--------|--------|---------------|--|--|--|--|--|
| Rte. | Street                | Weekday | Sat.   | Sun.   | After 7PM     |  |  |  |  |  |
| 2    | 200 S                 | 15 min  | 15 min | 30 min | 30 min        |  |  |  |  |  |
| 9    | 900 S                 | 15 min  | 15 min | 30 min | 30 min        |  |  |  |  |  |
| 21   | 21 S                  | 15 min  | 15 min | 30 min | 30 min        |  |  |  |  |  |
| 200  | State St. North       | 15 min  | 15 min | 30 min | 30 wk/60 Sat  |  |  |  |  |  |
| 205  | 500 E                 | 15 min  | 30 min | 60 min | 60 min        |  |  |  |  |  |
| 209  | 900 E                 | 15 min  | 30 min | 60 min | 60 min        |  |  |  |  |  |
| 217  | Redwood Rd.           | 15 min  | 30 min | 60 min | 60 min        |  |  |  |  |  |
| 220  | Highland/1300 E       | 15 min  | 30 min | 60 min | 30 wk./60 Sat |  |  |  |  |  |

**NEXT STEPS:** The City Council has the final authority to make changes to the text of the Zoning Ordinance. The recommendation of the Planning Commission for this petition will be forwarded to the City Council for their review and decision.

### **ATTACHMENT A: PETITION INITIATION**



### **Petition Initiation Request**

#### Planning Division Community & Neighborhoods Department

| To:   | Mayor Biskupski  |
|-------|--|
| From: | Nick Norris, Planning Director   |
| Date: | September 7, 2017  |
| CC:   | Patrick Leary, Chief of Staff; Mike Reberg, CAN Director, Mike Akerlow, CAN Deputy Director; file        |
| Re:   | Initiate Petition to update Zoning Ordinance Chapter 21A.44 Off Street Parking,<br>Mobility and Loading. |

In June 2017, the Planning Division finalized an RFP with a consultant (Clarion and Associates) to review and update the off street parking chapter of the zoning ordinance. This update would address the following items:

- Update the parking requirements to better reflect current market demand in the City based on community feedback, and previous parking studies commissioned by the City and RDA;
- Simplify confusing parking regulations that are difficult for property owners to understand and result in an increase amount of staff resource to interpret and administer the regulations; and
- Address technical issues that have been identified through the day to day administration of the parking chapter.

The consultant has started the work on reviewing the parking chapter and is in the process of scheduling stakeholder and community meetings to be held towards the end of September and craft an online public input forum. This project includes staff from multiple City Departments and Divisions, including Community and Neighborhoods (Planning, Housing and Neighborhood Development, Transportation, Building Services) Economic Development (including RDA staff) and Sustainability. It is anticipated that the consultant portion of this project will take approximately 6 months. The Planning Commission process will take approximately 2-3 months. It is unknown how long the City Council process will take.

The overall goal of the project is to make the parking chapter more user friendly while still accomplishing related citywide goals related to economic development, sustainability and land use. The Planning Division will follow the regular public review process for this petition including obtaining early public input and conducting hearings with the Planning Commission and City Council. This project will include more public engagement opportunities that include online engagement, and community meetings to help identify current parking issues and solutions, review of draft proposals, and public hearings with the

Planning Commission and City Council. In person and internet based opportunities to provide input will be available to all interested parties.

If you have any questions, please contact me at extension 6173 or <u>nick.norris@slcgov.com</u> or JP Goates at extension 7236 or jonathan.goates@slcgov.com.

Thank you.

Concurrence to initiate the zoning text amendment petition as noted above.

shupshe ashee

Jackie Biskupski, Mayor

<u>9-8-17</u> Date

### **ATTACHMENT B: PROPOSED PARKING ORDINANCE**

The proposed ordinance revision is largely comprised of a re-written chapter 21A.44- Off-Street Parking, Loading, and Mobility. However, the following related sections of code are also proposed to be altered:

- Parking design elements from the D-1, D-3, D-4, G-MU, and TSA zoning chapters have been relocated to the proposed parking chapter with minor grammatical or other errors corrected
- Special Exception #7 (21A.52) is proposed to be eliminated
- Parking garage design standards (21A.37.050.M) has been relocated to the proposed parking chapter with minor grammatical or other errors corrected
- Some of the drive-through standards found in 21A.40.060 have been relocated to the proposed parking chapter and redundancies have been eliminated



## Chapter 21A.44: Off Street Parking, Mobility, and Loading

## December 2019

(Document format provided for convenience of Planning Commission. Adopted format will be consistent with standard ordinance formatting)

### **Table of Contents**

| Chapt               | er 21A.44: Off Street Parking, Mobility, and Loading  | 1   |
|---------------------|---|-----|
| 21A.44              | .010 Purpose  | . 1 |
| 21A.44              | .020 Applicability  | . 1 |
| А.                  | Amounts of Parking, Loading, and Drive-Through Facilities Required  | 1   |
|                     | Location and Design   |     |
|                     | .030 Calculation of Parking   |     |
|                     | Generally<br>Unlisted Uses  |     |
|                     | .040 Required Off Street Parking  |     |
|                     | Minimum and Maximum Parking Spaces Required   |     |
| В.                  | Electric Vehicle Parking  | 18  |
|                     | Accessible Parking  |     |
|                     | Bicycle Parking   |     |
|                     | .050 Alternatives to Minimum and Maximum Parking Calculations 2<br>Limitations on Adjustments to Minimum Required Parking |     |
|                     | Shared Parking  |     |
| C.                  | Proximity to Fixed-Rail Transit   | 22  |
|                     | Affordable and Senior Housing (Multi-family Structures)   |     |
| E.<br>F.            | Car Pool and Carshare Parking   |     |
|                     | Parking Study Demonstrating Different Parking Needs   |     |
| 21A.44              | .060 Parking Location and Design  | 24  |
|                     | Generally   |     |
|                     | Zone Specific Location and Design Standards   |     |
|                     | Recreational Vehicle Parking  |     |
|                     | .070 Off Street Loading Areas   |     |
|                     | Number and Size of Loading Areas Required<br>Location and Design of Loading Areas   |     |
|                     | .080 Drive-Through Facilities and Vehicle Stacking Areas  |     |
|                     | Number of Stacking Spaces Required  |     |
|                     | Location and Design of Drive-Through Facilities   |     |
| 21A.44              | .090 Modifications to Parking Areas   | 36  |
|                     | Administrative Modifications  |     |
|                     | Special Exceptions  |     |
|                     | .100 Use and Maintenance  |     |
| А.<br>В.            | Use of Parking Areas<br>Maintenance   |     |
|                     | .110 Nonconforming Parking and Loading Facilities   |     |
| <b>21A.44</b><br>A. |   |     |
| B.                  | Nonconformity Due to Governmental Acquisition   |     |
| C.                  | Damage or Destruction   |     |
|                     | Legalization of Garages Converted to Residential Use  | 38  |
| Defini              | tions 1   |     |

### Chapter 21A.44: Off Street Parking, Mobility, and Loading

### 21A.44.010 Purpose

This chapter is intended to require that new development and redevelopment projects provide off street parking and loading facilities in proportion to the parking, loading, and transportation demands of the buildings and land uses included in those projects. This chapter is also intended to help protect the public health, safety, and general welfare by:

- **A.** Avoiding and mitigating traffic congestion and reducing the financial burden on taxpayer funded roadways;
- B. Providing necessary access for service and emergency vehicles;
- C. Providing for safe and convenient interaction between vehicles, bicycles, and pedestrians;
- **D.** Providing flexible methods of responding to the transportation and access demands of various land uses in different areas of the city;
- **E.** Reducing storm water runoff, reducing heat island effect from large expanses of pavement, improving water quality, and minimizing dust pollution;
- **F.** Establishing context-sensitive parking standards to reflect the current and future built environment of neighborhoods; and
- **G.** Avoiding and mitigating the adverse visual and environmental impacts of large concentrations of exposed parking.

### 21A.44.020 Applicability

### A. Amounts of Parking, Loading, and Drive-Through Facilities Required

The standards of this chapter are intended to establish: minimum and maximum amounts of vehicle parking; minimum required bicycle parking, minimum required loading facilities, and minimum capacity of drive-through facilities and shall apply to projects involving the activities listed below. In some instances, other standards of this chapter provide alternatives for required compliance. Certain exemptions are intended to encourage utilization of existing structures and preserve desirable characteristics of locations built prior to parking requirements.

### 1. New Development

Unless otherwise exempted by Section 21A.44.020A.4, the standards in this chapter shall apply to all development and land uses upon adoption of this ordinance.

### 2. Expansion of Use or Structure

The number of off street parking and loading spaces for the expansion of a use or structure shall comply with the requirements of Table 21A.44.040-A: *Minimum and Maximum Off Street Parking* and the standards of this chapter when:

- a. One or more additional dwelling units is created; or
- b. The addition to or expansion of one or more structures or uses that, when considered together with any other expansions during the previous two-year period, would increase the total usable floor area of the structure(s) by more than twenty-five percent (25%); or

c. The addition to or expansion of one (1) or more structures or uses that requires conditional use permit approval.

### 3. Change of Use

- a. Except when located within an Urban Center or Transit Context, or as stated in subsection b below, off street parking shall be provided pursuant to this chapter for any change of use that increases the minimum number of required vehicle parking spaces by:
  - (1) More than ten (10) parking spaces; or
  - (2) More than twenty-five percent (25%) of the parking spaces that currently exist on-site or on permitted off-site locations.
- b. For changes in use in buildings built prior to 1944, no additional parking shall be required beyond what is existing.

### 4. Exemptions from Parking Requirements

The following shall be exempt from providing the minimum parking required by Table 21A.44.040-A: *Minimum and Maximum Off Street Parking*, but shall comply with maximum parking allowed and location and design standards in Section 21A.44.060 if parking is provided:

- a. Lots created prior to April 12,1995 that are less than five thousand (5,000) square feet in lot area, except those being used for single-family, two-family, and twin home dwelling uses;
- b. Expansions or enlargements that increase the square footage of usable floor area of an existing structure or parking requirements for the use by twenty-five percent (25%) or less, provided that existing off street parking and loading areas are not removed.

### **B.** Location and Design

Section 21A.44.060: *Parking Location and Design*, shall apply to all vehicle parking, bicycle parking, loading, and drive-through facilities, regardless of whether the project is subject to the requirements for additional parking spaces or other facilities pursuant to Section 21A.44.020A above. Parking garages are subject to design standards found in 21A.44.060.A.16 and specific requirements of other zoning districts found in 21A.44.060.B.

### 21A.44.030 Calculation of Parking

### A. Generally

- 1. All parking and loading requirements that are based on square footage shall be calculated on the basis of usable floor area of the subject use, unless otherwise specified in Table 21A.44.040-A: *Minimum and Maximum Off Street Parking*.
- 2. Parking spaces shall not be counted more than once for required off-site, shared, and/or alternative parking plans, except where the development complies with off-site, shared, and/or alternative parking standards.
- **3.** Parking spaces designed or designated exclusively for motorcycles, scooters, and other two wheeled vehicles shall not count toward the number of minimum required or maximum allowed off street parking spaces.

- **4.** Parking spaces intended for storage of business vehicles, such as fleet vehicles, delivery vehicles, or vehicles on display associated with sales or rental shall not count toward the number of minimum required or maximum allowed off street parking spaces unless otherwise stated in Table 21A.44.040-A: *Minimum and Maximum Off Street Parking*.
- **5.** Parking spaces designed or designated exclusively for recreational vehicles shall not count toward the number of minimum required or maximum allowed off street parking spaces.
- **6.** When calculations of the number of required off street parking spaces for vehicles or bicycles result in a fractional number, any fraction of 0.5 or larger shall be rounded up to the next higher whole number. Calculations for more than one use in a project shall be calculated for each individual use and may be rounded individually and added, or added then rounded as determined by the applicant.
- **7.** Lots containing more than one (1) use may provide parking and loading based on the shared parking calculations in section 21A.44.050BB: *Shared Parking*.

### **B. Unlisted Uses**

For uses not listed in Table 21A.44.040-A: *Minimum and Maximum Off Street Parking* the Planning Director is authorized to do any of the following:

- Apply the minimum or maximum off street parking space requirement specified in Table 21A.44.040-A: *Minimum and Maximum Off Street Parking*, for the listed use that is deemed most similar to the proposed use as determined by the Planning Director based on operating characteristics, the most similar related occupancy classification, or other factors related to potential parking demand determined by the Director.
- **2.** Apply a minimum parking requirement of three (3) spaces per one thousand (1,000) square feet of usable floor area for the use and a maximum parking allowance of five (5) spaces per one thousand (1,000) square feet of useable floor area for the use.
- **3.** Establish the minimum off street parking space and loading requirements based on a parking study prepared by the applicant according to Section 21A.44.050F.

### 21A.44.040 Required Off Street Parking

### A. Minimum and Maximum Parking Spaces Required

- 1. Unless otherwise provided in this Code, each development or land use subject to this chapter pursuant to Section 21A.44.020 shall provide at least the minimum number, and shall not provide more than the maximum number, of off street parking spaces required by Table 21A.44.040-A: *Minimum and Maximum Off Street Parking*.
- **2.** A parking standard shown in Table 21A.44.040-A: *Minimum and Maximum Off Street Parking*, is not an indication of whether the use is allowed or prohibited in the respective zoning district or context area. See Chapter 21A.33: *Land Use Tables* for allowed and prohibited uses.
- **3.** The maximum parking limit does not apply to parking provided in parking garages, stacked or racked parking structures, or to off-site parking that complies with all other requirements of this title.
- **4.** The maximum parking limit does not apply to properties in the M-1, M-2, BP, or Airport zoning districts that are located west of the centerline of Redwood Road.

- **5.** If a conditional use is approved by the Planning Commission in accordance with Chapter 21A.54: *Conditional Uses*, and the conditional use approval states a different parking requirement than that required by this Chapter 21A.44, and is determined necessary to mitigate a detrimental impact, then the parking requirement in the conditional use approval shall apply.
- **6.** All uses with vehicle stacking and/or drive-through facilities shall comply with Section 21A.44.080: *Drive-Through Facilities and Vehicle Stacking Areas*, in addition to the requirements of Table 21A.44.040-A: *Minimum and Maximum Off Street* Parking.
- 7. All uses with outdoor sales, display, leasing, and/or auction areas shall also provide one-half (1/2) parking space and no more than two (2) parking spaces per one thousand (1,000) sq. ft. of outdoor sales, display, leasing, and/or auction area. This additional parking shall not count toward the maximum allowed per Table 21A.44.040-A: *Minimum and Maximum Off Street* Parking, when a maximum is specified.

#### **Context Approach**

Salt Lake City has a wide variety of development contexts that make any single approach to minimum and maximum parking requirements ineffective. The parking demand for a downtown area served by transit will be much lower than a downtown adjacent neighborhood or suburban shopping center. To ensure that minimum and maximum parking requirements reflect the built context (and future built context) of the area, we created four distinct "context areas", and then tailored minimum and maximum parking standards to each. The *Minimum and Maximum Off Street Parking Table* below lists the specific zoning districts included in each context area. The following is a brief narrative introducing each context area:

- 1. **General Context:** This category includes the City's zoning districts that tend to be more auto-dependent and/or suburban in scale and parking needs. This context applies broadly to all of the zoning districts that are not specifically listed in the other context areas.
- 2. **Neighborhood Center:** This category includes areas with small- or moderate-scale shopping, gathering, or activity spaces, often within or adjacent to General Context areas, but that are not necessarily well served by transit. This category includes zoning districts with pedestrian-scale development patterns, building forms, and amenities.
- 3. **Urban Center:** This category includes zoning districts with dense, pedestrian-oriented development within more intensely developed urban centers. The parking demand in this context is higher than in the Neighborhood Center Context, but lower than areas with good transit service.
- 4. **Transit Context:** This category includes those zoning districts that immediately surround mass-transit facilities and/or are in the downtown core. These areas have the lowest parking demand and may be exempt from minimum parking requirements or be required to provide minimal off street parking.

| Table 21A.44.040-ADU = dwelling unitsq. f                    | ft. = square feet   |  |   |  |   |  |
|--|---|--|---|--|---|--|
|  |   | Minimum Parking  | g Requirement   |  |   |  |
| Land Use   | General<br>Context  | Neighborhood<br>Center Context   | Urban Center<br>Context   | Transit<br>Context   | Maximum   |  |
|  | All zoning districts not<br>listed in another<br>context area                 | RB, SNB, CB, CN, R-<br>MU-35,<br>R-MU-45, SR-3,<br>FB-UN1, FB-SE                         | D-2, MU, TSA-T,<br>CSHBD1. CSHBD2   | D-1, D-3 D-4, G-MU,<br>TSA-C, UI,<br>FB-UN2, FB-UN3, FB-<br>SC. R-MU | Parking Allowed   |  |
| Vehicle Stacking and Drive-T<br>Outdoor Sales/Display/Leasin |   |  |   |  |   |  |
| Residential Uses   | ig/Addition Arcus. See 2  | 17.141.0407.7  |   |  |   |  |
| Household Living   |   |  |   |  |   |  |
| Artists' loft/studio   | 1.5 spaces<br>per DU  | 1 space<br>per DU  | 0.5 spaces<br>per DU  | No Minimum   | No Maximum  |  |
| Manufactured home  |   |  |   |  |   |  |
| Mobile home  | 2 spaces per DU   |  |   |  | All Contexts:<br>4 spaces, not<br>including<br>recreational vehicle<br>parking spaces     |  |
| Single-family (attached)                                     |   |  |   | No Minimum   |   |  |
| Single-family (detached)                                     |   | 1 space  | per DU  |  |   |  |
| Single-family cottage<br>development building form           | 1 space per DU  |  |   |  |   |  |
| Twin home  | 2 spaces per DU   |  |   |  |   |  |
| Two-family   |   |  |   |  |   |  |
| Multi-family   | Studio and 1<br>bedrooms: 1 space<br>per DU, 2+ bedrooms<br>1.25 space per DU | Studio and 1+<br>bedrooms: 1 space<br>per DU   | Studio: No<br>Minimum<br>1 bedroom: 0.5<br>space per DU<br>2+ bedrooms: 1<br>space per DU         | No Minimum   | All Contexts:<br>Studio & 1 Bedroon<br>2 spaces per DU<br>2+ bedrooms: 3<br>spaces per DU |  |
| Group Living   |   |  |   | ·  |   |  |
| Assisted living facility                                     | 1 space for each 6 in<br>home<br>plus 1 space for eac                         | beds;  | 1 space for each 8<br>infirmary or<br>nursing home<br>beds;<br>plus 1 space for<br>each 6 rooming | No Minimum   | No Maximum  |  |
| Nursing care facility  | plus 1 space f  | plus 1 space for each 4 rooming units,<br>plus 1 space for each 3 DU<br>See Table Note A |   |  |   |  |
| Eleemosynary facility  |   |  |   |  |   |  |
| Group home   | 1 space per 4<br>persons design<br>capacity;<br>See Table Note A              | 1 space per 6<br>persons design<br>capacity;<br>See Table Note A                         | 1 space per 4<br>persons design<br>capacity;<br>See Table Note<br>A                               | No Minimum   | All Contexts:<br>1 space per 3<br>persons design<br>capacity;<br>See Table Note A         |  |
| Residential support  |   |  |   |  |   |  |
| Dormitory, fraternity, sorority                              | 1 space per 2<br>persons design<br>capacity                                   | 1 space per 3<br>persons design<br>capacity  | 1 space per 4<br>persons design<br>capacity   | No Minimum   | All Contexts:<br>1 space per 1<br>persons design<br>capacity                              |  |

| DU = dwelling unit sq. f  | t. = square feet   |  |  |  |   |
|---|--|--|--|--|---|
| bo – awening and sq. i  | t. – square reet   | Minimum Parking  | a Requirement  |  |   |
|   | General  | Neighborhood   | Urban Center   | Transit  |   |
|   | Context  | Center Context   | Context  | Context  | Maximum   |
| Land Use  | All zoning districts not<br>listed in another<br>context area                  | RB, SNB, CB, CN, R-<br>MU-35,<br>R-MU-45, SR-3,<br>FB-UN1, FB-SE | D-2, MU, TSA-T,<br>CSHBD1. CSHBD2  | D-1, D-3 D-4, G-MU,<br>TSA-C, UI,<br>FB-UN2, FB-UN3, FB-<br>SC. R-MU | Parking Allowed                                 |
| Vehicle Stacking and Drive-Tl<br>Outdoor Sales/Display/Leasin                       |  |  |  |  |   |
| Rooming (boarding) house  | 1 space per 2 guest<br>rooms   | 1 space per 3<br>guest rooms                                     | 1 space per 4<br>guest rooms   | No Minimum   | No Maximum                                      |
| Single room occupancy   | 0.5 spaces   | per unit   | 0.25 spaces per<br>unit  | No Minimum   | No Maximum                                      |
| Public, Institutio  | nal, and Civic   | Uses   |  |  |   |
| <b>Community and Cultura</b>  | al Facilities  |  | 1  | 1  |   |
| Art gallery   |  |  |  |  |   |
| Studio, Art   | 1 space per 2  | 1.000 cg. ft   | 0.5 spaces per<br>1,000 sq. ft.  | No Minimum   | All Contexts:<br>2 spaces per 1,000             |
| Exhibition hall   | i space per  | 1,000 sq. n.   |  |  | sq. ft.   |
| Museum  |  |  |  |  |   |
| Crematorium   |  |  | 1 spaces per<br>1,000 sq. ft.  | No Minimum   | No Maximum                                      |
| Daycare center, adult   |  |  |  |  |   |
| Daycare center, child   | 2 spaces per   | 1,000 sq. ft.  |  |  |   |
| Homeless resource center  |  |  |  |  |   |
| Library   |  |  |  |  |   |
| Community correctional facility,  | 3 spaces per 1,000   | 2.5 spaces per   |  |  |   |
| Community recreation center   | sq. ft.  | 1,000 sq. ft.  |  |  |   |
| Jail  |  |  |  |  |   |
| Government facility   |  |  | 1 spaces per   |  |   |
| Social service mission and charity dining hall                                      | 3 spaces per 1,000 s   | q. ft. of office area  | 1,000 sq. ft. of office area   | No Minimum   | No Maximum                                      |
| Municipal service use,<br>including city utility use and<br>police and fire station | 2 spaces per 1,000 sq. ft. of office area,<br>plus 1 space per service vehicle |  | 1 space per<br>1,000 sq. ft. of<br>office area, plus<br>1 space per<br>service vehicle | No Minimum   | No Maximum                                      |
| Club/lodge  | 1 space per 6 seats  | 1 space per 8  | 1 space per 10   |  | All Contexts:                                   |
| Meeting hall of membership<br>organization  | in main assembly<br>area   | seats in main<br>assembly area                                   | seats in main<br>assembly area   | No Minimum   | 1 space per 4 seats<br>in main assembly<br>area |
| Convent/monastery   | 1 space per 4<br>persons design<br>capacity                                    | 1 space per 6<br>persons design<br>capacity                      | 1 space per 8<br>persons design<br>capacity  | No Minimum   | No Maximum                                      |

| Table 21A.44.040-A            | : Mini <u>mum and</u>  | Maximum O  | ff Str <u>eet Par</u> | king                              |   |
|-------------------------------|--|--|-----------------------|-----------------------------------|---|
|                               | . = square feet  |  |                       |                                   |   |
|                               |  | Minimum Parking                                    | g Requirement         |                                   |   |
|                               | General  | Neighborhood                                       | Urban Center          | Transit                           |   |
|                               | Context  | Center Context                                     | Context               | Context                           | Maximum                                 |
| Land Use                      | All zoning districts not   | RB, SNB, CB, CN, R-                                |                       | D-1, D-3 D-4, G-MU,               | Parking Allowed                         |
|                               | listed in another  | MU-35,<br>R-MU-45, SR-3,                           | D-2, MU, TSA-T,       | TSA-C, UI,<br>FB-UN2, FB-UN3, FB- |   |
|                               | context area   | FB-UN1, FB-SE                                      | CSHBD1. CSHBD2        | SC. R-MU                          |   |
| Vehicle Stacking and Drive-Th |  |  | •                     |                                   |   |
| Outdoor Sales/Display/Leasing | g/Auction Areas: See 2   | 1A.44.040A.7                                       |                       |                                   |   |
|                               |  |  |                       |                                   | Urban Center and<br>Transit Center      |
|                               |  |  |                       |                                   | Context: 2 spaces                       |
|                               | 1 space per 4 seats  | 1 space per 5                                      | 1 space per 6         |                                   | per 4 seats in main                     |
| Funeral home                  | in main assembly   | seats in main                                      | seats in main         | No Minimum                        | assembly areas                          |
|                               | area   | assembly area                                      | assembly area         |                                   | Naighborhood                            |
|                               |  |  |                       |                                   | Neighborhood<br>Center and General      |
|                               |  |  |                       |                                   | Context: No                             |
|                               |  |  |                       |                                   | maximum                                 |
| Place of worship              |  | 1 space per 8                                      | 1 space per 10        |                                   | All Contexts:                           |
|                               | 1 space per 6 seats<br>or 1 space per 300  | seats or 1 space                                   | seats or 1 space      |                                   | 1 space per 3.5<br>seats or 1 space per |
|                               | sq. ft., whichever is  | per 400 sq. ft.,                                   | per 500 sq. ft.,      | No Minimum                        | 200 sq. ft.,                            |
|                               | less   | whichever is less                                  | whichever is<br>less  |                                   | whichever is                            |
|                               |  |  |                       |                                   | greater                                 |
| Fairground                    | See Table Note B   |  |                       |                                   | No Maximum                              |
|                               |  | All Contexts:<br>2 spaces per 1,000                |                       |                                   |   |
| Philanthropic use             |  | sq. ft. of office, plus                            |                       |                                   |   |
| •                             |  | 1 space per 6 seats                                |                       |                                   |   |
|                               |  |  |                       |                                   | in assembly areas                       |
| Zoological park               | -  | See Table  | Note B                |                                   |   |
| Ambulance service             |  |  |                       |                                   |   |
| Cemetery                      |  |  |                       |                                   | No Maximum                              |
| Plazas                        | -  | No Mini  | mum                   |                                   |   |
| Park                          | -  |  |                       |                                   |   |
| Open space                    |  |  |                       |                                   |   |
| <b>Educational Facilities</b> |  |  |                       |                                   |   |
|                               | 2 spaces per 1,000   |  |                       |                                   |   |
|                               | sq. ft. office,<br>research, and   | 1 space per 1,00                                   | 0 sq. ft. office,     |                                   |   |
| College and university        | library area, plus 1   | research, and libr                                 |                       |                                   |   |
|                               | space per 6 seats in   | space per 10 seats                                 | in assembly areas     |                                   |   |
|                               | assembly areas       Elementary or Middle: 1 space per 20 students design   No Minimum |  |                       | All Contexts:                     |   |
| K - 12 private                |  |  |                       | No Minimum                        | 4 spaces per 1,000                      |
| K - 12 public                 | High Schools: 1 s  | capacity<br>1 space per 8 students design capacity |                       |                                   | sq. ft.                                 |
| Dance/music studio            |  |  |                       | ]                                 |   |
| Music conservatory            | 3 spaces per 1,000   | 2.5 spaces per                                     | 1 space per           |                                   |   |
| Professional and vocational   | sq. ft.  | 1,000 sq. ft.                                      | 1,000 sq. ft.         |                                   |   |
|                               |  |  |                       |                                   |   |

| DU = dwelling unit sq. ft                                      | t. = square feet           |                                 |                               |                                   |  |
|--|----------------------------|---------------------------------|-------------------------------|-----------------------------------|--|
|  |                            | Minimum Parking                 | g Requirement                 |                                   |  |
|  |                            |                                 | Urban Center                  | Transit                           |  |
|  | Context                    | Center Context                  | Context                       | Context                           | Maximum  |
| Land Use   | All zoning districts not   | RB, SNB, CB, CN, R-             |                               | D-1, D-3 D-4, G-MU,               | Parking Allowe   |
|  | listed in another          | IVIU-35,                        | D-2, MU, TSA-T,               | TSA-C, UI,<br>FB-UN2, FB-UN3, FB- |  |
|  | context area               | R-MU-45, SR-3,<br>FB-UN1, FB-SE | CSHBD1. CSHBD2                | SC. R-MU                          |  |
| Vehicle Stacking and Drive-Th<br>Outdoor Sales/Display/Leasing |                            | A.44.040A.6                     |                               |                                   |  |
| Professional and vocational                                    |                            |                                 |                               |                                   |  |
| (with outdoor activities)                                      | -                          |                                 |                               |                                   |  |
| Seminary and religious<br>institute                            |                            |                                 |                               |                                   |  |
| Healthcare Facilities  | J                          |                                 |                               |                                   |  |
|  |                            | 1 000 ('                        | 1 space per                   |                                   | All Contexts: 6  |
| Clinic (medical, dental)                                       | 4 spaces per               | 1,000 sq. tt.                   | 1,000 sq. ft.                 |                                   | spaces per 1,000<br>sq. ft   |
| Blood donation center  | 3 spaces per 1,000 sq. ft. |                                 | 1 space per<br>1,000 sq. ft.  | No Minimum                        | Transit and Urba<br>Center Context: :<br>spaces per 1,000<br>sq. ft<br>Neighborhood<br>Center and Gener<br>Context: 6 space<br>per 1,000 sq. ft. |
| Hospital   |                            |                                 |                               | -                                 | All Contexts:  |
| Hospital, including accessory                                  | 1 space per 3 pati         | -                               | 1 space per 2<br>patient beds |                                   | 1 space per 2  |
| lodging facility   | сара                       | city                            | design capacity               |                                   | patient beds desig<br>capacity   |
| <b>Commercial Uses</b>   |                            |                                 |                               |                                   |  |
| Agricultural and Animal  | Uses                       |                                 |                               |                                   |  |
| Greenhouse   |                            |                                 |                               |                                   |  |
| Kennel   | 2                          | 1.000 cm ft                     | 1 space per                   |                                   |  |
| Pound  | 2 spaces per               | ι,υυυ sq. π.                    | 1,000 sq. ft.                 |                                   |  |
| Veterinary office  | 1                          |                                 |                               |                                   |  |
| Cremation service, animal                                      |                            |                                 | •                             |                                   | Transit and Urba   |
| Kennel on lots of 5 acres or                                   | 1                          |                                 |                               | No Minimum                        | Center Context:  |
| larger   | 4                          |                                 |                               |                                   | spaces per 1,000   |
| Poultry farm or processing<br>plant                            | 1 s                        | pace per 1,000 sq. ft.          |                               |                                   | sq. ft   |
| Raising of furbearing animals                                  | 1                          |                                 |                               |                                   | Neighborhood   |
| Slaughterhouse   |                            |                                 |                               |                                   | Center and Gener<br>Context: No  |
| Agricultural use   |                            |                                 |                               | 1                                 | Maximum  |
| Community garden   | -                          |                                 |                               |                                   |  |
| Farmer's market  | 4                          | No Mini                         | mum                           |                                   |  |
|  | 4                          |                                 | mann                          |                                   |  |
| Grain elevator   |                            |                                 |                               |                                   |  |

| DU = dwelling unit sq.                                      | ft. = square feet                             |   |                                   |  |  |  |
|---|---|---|-----------------------------------|--|--|--|
|   |   | Minimum Parking                                 | g Requirement                     |  |  |  |
|   | General                                       | Neighborhood                                    | Urban Center                      | Transit  |  |  |
|   | Context                                       | Center Context                                  | Context                           | Context  | Maximum  |  |
| Land Use  | All zoning districts not<br>listed in another | RB, SNB, CB, CN, R-<br>MU-35,<br>R-MU-45, SR-3, | D-2, MU, TSA-T,<br>CSHBD1, CSHBD2 | D-1, D-3 D-4, G-MU,<br>TSA-C, UI,<br>FB-UN2, FB-UN3, FB- | Parking Allowe   |  |
|   | context area                                  | FB-UN1, FB-SE                                   |                                   | SC. R-MU   |  |  |
| Vehicle Stacking and Drive-T<br>Outdoor Sales/Display/Leasi |   |   |                                   |  |  |  |
| Stable  | ing/Auction Areas. See 2                      | TA.44.040A.7                                    |                                   |  |  |  |
| Stockyard   | _   |   |                                   |  |  |  |
| Urban farm  | _   |   |                                   |  |  |  |
|   |   | See Table Note B                                |                                   |  |  |  |
| Botanical garden  | •   | See Table                                       | NOLE B                            |  |  |  |
| Recreation and Enterta                                      | inment  |   |                                   |  |  |  |
| Auditorium  | 1 space per 4 seats                           | 1 space per 6                                   | 1 space per 8                     |  | All Contexts:  |  |
| Theater, live performance                                   | in assembly areas                             | seats in assembly<br>areas                      | seats in<br>assembly areas        | No Minimum   | 1 space per 3 seat<br>in assembly areas                              |  |
| Theater, movie  |   | uicus   | asseringly areas                  |  | in asseribly areas   |  |
| Amphitheater  | _   | See Table Note B                                |                                   |  |  |  |
| Athletic Field  | _   |   |                                   |  |  |  |
| Stadium   |   |   | I                                 |  |  |  |
| Tennis court (principal use)                                | 2 spaces p                                    | per court                                       | <u>purt</u>                       |  | Transit and Urbar<br>Center Context: 2<br>spaces per court c<br>lane |  |
| Bowling   | 2 spaces                                      | 2 spaces per lane                               |                                   | No Minimum   |  |  |
| Convention center   | _   | 1000  |                                   |  |  |  |
| Swimming pool, skating rink o<br>natatorium                 | r 1s  | pace per 1,000 sq. ft.                          |                                   | -  | 3 spaces per 1,000<br>sq. ft.  |  |
| Health and fitness facility                                 | _   |   |                                   |  |  |  |
| Performing arts production facility                         | 2 spaces per                                  | 1,000 sq. ft.                                   | 1 space per                       | No Minimum   | All Contexts:  |  |
| Reception center  | 7   |   | 1,000 sq. ft.                     |  | 4 spaces per 1,000   |  |
| Recreation (indoor)   | 3 spaces per 1,000 sq.<br>ft.                 | 2 spaces per 1,000<br>sq. ft.                   |                                   |  | sq. ft.  |  |
| Recreational vehicle park                                   | 1   | 1 space per designated camping or RV spot       |                                   |  |  |  |
| (minimum 1 acre)  |   | See Table Note B                                |                                   |  | No Maximum   |  |
| Amusement park  |   |   |                                   |  |  |  |
| Recreation (outdoor)  | •   | See Table                                       | NOTE B                            |  |  |  |
| Food and Beverage Ser                                       |   |   |                                   |  |  |  |
| Brewpub   | Indoor tasting/seatin<br>1,000 s              |   | Indoor<br>tasting/seating         | No Minimum   | Transit and Urbar<br>Center Context: 5<br>spaces per 1,000           |  |

| DU = dwelling unit sq. ft                                       | . = square feet                               |                                |                              |                     |  |
|---|---|--------------------------------|------------------------------|---------------------|--|
| bo – dwennig unit sq. re  | . – square reet                               | Minimum Parking                | a Requirement                |                     |  |
|   | General                                       | Neighborhood                   | Urban Center                 | Transit             |  |
|   | Context                                       | Center Context                 | Context                      | Context             | Maximum                                |
| Land Use  |   | RB, SNB, CB, CN, R-            |                              | D-1, D-3 D-4, G-MU, | Parking Allowed                        |
|   | All zoning districts not<br>listed in another | MU-35,                         | D-2, MU, TSA-T,              | TSA-C, UI,          | r arking Anower                        |
|   | context area                                  | R-MU-45, SR-3,                 | CSHBD1. CSHBD2               | FB-UN2, FB-UN3, FB- |  |
|   |   | FB-UN1, FB-SE                  |                              | SC. R-MU            |  |
| Vehicle Stacking and Drive-Thi<br>Outdoor Sales/Display/Leasing | -   |                                |                              |                     |  |
| eutacor bules, Bisplay, Leasing                                 | 2 spaces per                                  |                                | area: 2 spaces               |                     | sq. ft indoor                          |
|   | p p p p                                       | .,                             | per 1,000 sq. ft.;           |                     | tasting/seating are                    |
| Restaurant  |   |                                | Outdoor                      |                     |  |
| Nestudium.  |   |                                | tasting/seating              |                     | Neighborhood                           |
|   |   |                                | area:                        |                     | Center and Genera                      |
|   | 1   |                                | 1 space per<br>1,000 sq. ft. |                     | Context: 7 spaces<br>per 1,000 sq. ft. |
|   |   |                                | 1,000 sq. n.                 |                     | indoor                                 |
|   |   |                                |                              |                     | tasting/seating are                    |
|   |   |                                |                              |                     | 5, 5                                   |
| Tavern  |   |                                |                              |                     | All Contexts:                          |
|   |   |                                |                              |                     | Outdoor tasting/                       |
|   |   |                                |                              |                     | seating area:                          |
|   |   |                                |                              |                     | 4 spaces per 1,000<br>sq. ft.          |
|   |   | 1 0                            | 1 space per 10               |                     | All Contexts:                          |
|   | 1 space per 6 seats                           | 1 space per 8<br>seats in main | seats in main                |                     | 1 space per 4 seats                    |
|   | in main assembly                              | assembly area, or              | assembly area,               |                     | in main assembly                       |
| Social club   | area, or 1 space per                          | 1 space per 400                | or 1 space per               | No Minimum          | area, or 1 space pe                    |
|   | 300 sq. ft.,<br>whichever is less             | sq. ft., whichever             | 500 sq. ft.,<br>whichever is |                     | 200 sq. ft.,<br>whichever is           |
|   | whichever is less                             | is less                        | less                         |                     | greater                                |
| Office, Business, and Pro                                       | fessional                                     |                                |                              |                     | <b>9</b>                               |
| Services  |   |                                |                              |                     |  |
| Check cashing/payday loan                                       |   |                                |                              |                     | General Context:                       |
| business  |   |                                |                              |                     | 4 spaces per 1,000                     |
| Dental laboratory/ research                                     |   |                                |                              |                     | N. · · · · · · ·                       |
| facility  | 2 spaces per                                  | 1,000 sq. ft.                  |                              |                     | Neighborhood<br>Center Context:        |
| Financial institution   |   |                                |                              |                     | 3 spaces per 1,000                     |
| Research and laboratory   |   |                                | 1 space per                  | No Minimum          | - spaces per 1,000                     |
| facilities  |   |                                | 1,000 sq. ft.                |                     | Urban Center and                       |
|   |   |                                |                              |                     | Transit Center                         |
| Office (excluding medical and                                   | 3 spaces per 1,000                            | 2 spaces per 1,000             |                              |                     | Contexts:                              |
| dental clinic and office)                                       | sq. ft.                                       | sq. ft.                        |                              |                     | 2 spaces per 1,000                     |
|   |   |                                |                              |                     |  |
| Retail Sales & Services   | •   |                                |                              | •                   |  |
| Photo finishing lab   |   |                                |                              |                     | Transit and Urban                      |
|   | 1   |                                |                              |                     | Center Contexts: 2                     |
| Electronic repair shop  |   |                                |                              |                     |  |
| Electronic repair shop<br>Furniture repair shop                 | No Min  | imum                           | 1 space per<br>1,000 sq. ft. | No Minimum          | spaces per 1,000<br>sq. ft.            |

| Table 21A.44.040-A:   | Minimum and   | Maximum O  | ff Street Par                     | king   |  |
|---|---|--|-----------------------------------|--|--|
| DU = dwelling unit sq. ft                                       | . = square feet   |  |                                   |  |  |
|   |   | Minimum Parking  | g Requirement                     |  |  |
|   | General   | Neighborhood Urban Center  |                                   | Transit  |  |
| Land Use  | Context   | Center Context   | Context                           | Context  | Maximum  |
|   | All zoning districts not<br>listed in another<br>context area | RB, SNB, CB, CN, R-<br>MU-35,<br>R-MU-45, SR-3,<br>FB-UN1, FB-SE | D-2, MU, TSA-T,<br>CSHBD1. CSHBD2 | D-1, D-3 D-4, G-MU,<br>TSA-C, UI,<br>FB-UN2, FB-UN3, FB-<br>SC. R-MU | Parking Allowed  |
| Vehicle Stacking and Drive-The<br>Outdoor Sales/Display/Leasing |   |  |                                   |  |  |
| Radio, television station                                       | 3 spaces per 1,000<br>sq. ft.                                 | 2 spaces per 1,000<br>sq. ft.                                    | 1 space per<br>1,000 sq. ft.      |  | Neighborhood<br>Center and General<br>Context: 3 spaces<br>per 1,000 sq. ft. |
|   |   |  |                                   |  | Transit and Urban<br>Center Contexts: 2<br>spaces per 1,000<br>sq. ft.       |
| Store, Convenience  | 3 spaces per 1,000<br>sq. ft.                                 | 2 spaces per 1,000<br>sq. ft.                                    | 1.5 spaces per<br>1,000 sq. ft.   |  | Neighborhood<br>Center: 3 spaces<br>per 1,000 sq. ft.                        |
|   |   |  |                                   |  | General Context: 5<br>spaces per 1,000<br>sq. ft.                            |
| Auction, Indoor   |   |  |                                   |  |  |
| Store, Department   |   |  |                                   | No Minimum   | Transit Context: 2   |
| Fashion oriented development                                    |   |  |                                   |  | spaces per 1,000   |
| Flea market (indoor)  |   |  |                                   |  | sq. ft.  |
| Flea market (outdoor)   |   |  |                                   |  | Urban Center and   |
| Store, Mass merchandising                                       | 2 spaces per 1,000  | 1.5 spaces per   | 1 space per                       |  | Neighborhood   |
| Store, Pawn shop  | sq. ft.   | 1,000 sq. ft.  | 1,000 sq. ft.                     |  | Center Context: 3<br>spaces per 1,000  |
| Store, Specialty  |   |  |                                   |  | sq. ft.  |
| Retail goods establishment                                      |   |  |                                   |  |  |
| Retail service establishment                                    |   |  |                                   |  | General Context: 4<br>spaces per 1,000                                       |
| Store, Superstore and hypermarket                               |   |  |                                   |  | sq. ft.  |
| Store, Warehouse club   |   |  |                                   |  |  |

| Table 21A.44.040-A:                                     | Minimum and                             | Maximum O                       | ff Street Par                | king                              |  |
|---|---|---------------------------------|------------------------------|-----------------------------------|--|
| DU = dwelling unit sq. ft                               | . = square feet                         |                                 |                              |                                   |  |
|   |   | Minimum Parking                 |                              |                                   |  |
|   | General                                 | Neighborhood                    | Urban Center                 | Transit                           |  |
| Land Use  | Context                                 | Center Context                  | Context                      | Context                           | Maximum                                  |
| Land Ose  | All zoning districts not                | RB, SNB, CB, CN, R-             |                              | D-1, D-3 D-4, G-MU,               | Parking Allowed                          |
|   | listed in another                       | MU-35,<br>R-MU-45, SR-3,        | D-2, MU, TSA-T,              | TSA-C, UI,<br>FB-UN2, FB-UN3, FB- |  |
|   | context area                            | FB-UN1, FB-SE                   | CSHIDD I. CSHIDDZ            | SC. R-MU                          |  |
| Vehicle Stacking and Drive-Th                           | rough Facilities: See 21                |                                 |                              |                                   |  |
| Outdoor Sales/Display/Leasing                           | /Auction Areas: See 2                   | 1A.44.040A.7                    |                              |                                   |  |
|   |   |                                 |                              |                                   | Transit and Urban                        |
|   |   |                                 |                              |                                   | Center Contexts: up                      |
|   |   |                                 |                              |                                   | to 100,000 sq. ft.: 2                    |
|   |   |                                 |                              |                                   | spaces per 1,000                         |
|   |   |                                 | Up to 100,000                |                                   | sq. ft., above<br>100,000 sq. ft.: 1.75  |
|   |   |                                 | sq. ft. : 1.5                |                                   | spaces per 1,000                         |
|   | Up to 100,000 sq. ft. :                 | 2. spaces per 1,000             | spaces per                   |                                   | sq. ft.                                  |
| Retail shopping center over                             | sq. f                                   |                                 | 1,000 sq. ft                 |                                   |  |
| 55,000 sq. ft. usable floor area                        | Above 100,0                             |                                 | Above 100,000                |                                   | Neighborhood                             |
|   | sq. ft. 1.5 spaces per 1,000 sq. ft.    |                                 | sq. ft. :                    |                                   | Center and Genera                        |
|   |   |                                 | 1.25 spaces per              |                                   | Context: Up to                           |
|   |   |                                 | 1,000 sq. ft.                |                                   | 100,000 sq. ft.: 3                       |
|   |   |                                 |                              |                                   | spaces per 1,000                         |
|   |   |                                 |                              |                                   | sq. ft.,                                 |
|   |   |                                 |                              |                                   | above 100,000 sq.<br>ft.: 2.5 spaces per |
|   |   |                                 |                              |                                   | 1,000 sq. ft.                            |
|   |   |                                 |                              |                                   | Transit and Urban                        |
|   |   |                                 |                              |                                   | Center Contexts:                         |
|   |   |                                 |                              |                                   | 1.5 spaces per                           |
|   |   |                                 |                              |                                   | 1,000 sq. ft.                            |
|   | 2 1 000                                 | 1 5                             | 1                            |                                   | N a chia a sha a sh                      |
| Plant and garden shop with<br>outdoor retail sales area | 2 spaces per 1,000                      | 1.5 spaces per<br>1,000 sq. ft. | 1 space per<br>1,000 sq. ft. |                                   | Neighborhood<br>Center: 2 spaces         |
|   | sq. ft.                                 | 1,000 Sq. 1t.                   | 1,000 sq. n.                 |                                   | per 1,000 sq. ft.                        |
|   |   |                                 |                              |                                   | per 1,000 sq. it.                        |
|   |   |                                 |                              |                                   | General Context: 3                       |
|   |   |                                 |                              |                                   | spaces per 1,000                         |
|   |   |                                 |                              |                                   | sq. ft.                                  |
| Lodging Facilities                                      |   |                                 |                              |                                   |  |
|   |   |                                 |                              |                                   | All Contexts:                            |
| Bed and breakfast                                       |   |                                 |                              |                                   | 1.25 spaces per                          |
|   | 1 space per gu                          | lest bedroom                    | 0.5 spaces per               | No Minimum                        | guest bedroom                            |
| Hotal /motal  |   |                                 | guest bedroom                |                                   | All Contexts:<br>1.5 spaces per          |
| Hotel/motel   |   |                                 |                              |                                   | guest bedroom                            |
| Vehicles and Equipment                                  | I                                       |                                 |                              | II                                | guest searcom                            |
|   |   |                                 | 1 space per                  |                                   |  |
|   | 2 502505 007 1 000 -                    | a ft of office area             | 1,000 sq. ft. of             |                                   |  |
| Vehicle Auction   | 2 spaces per 1,000 s<br>plus 1 space pe |                                 | office area plus             | No Minimum                        | No Maximum                               |
|   | pius i space pi                         | er service Day                  | 1 space per                  |                                   |  |
|   |   |                                 |                              |                                   |  |
| Automobile part sales                                   |   |                                 | service bay                  | No Minimum                        | All Contexts:                            |

| DU = dwelling unit sq. ft       | . = square feet          | Minimum Parking                     | _                                  |                     |                                |  |
|---------------------------------|--------------------------|-------------------------------------|------------------------------------|---------------------|--------------------------------|--|
|                                 |                          |                                     |                                    |                     |                                |  |
|                                 | General                  | Neighborhood                        | Urban Center                       | Transit             |                                |  |
| Land Use                        | Context                  | Center Context                      | Context                            | Context             | Maximum                        |  |
| Land Use                        | All zoning districts not | RB, SNB, CB, CN, R-                 |                                    | D-1, D-3 D-4, G-MU, | Parking Allowed                |  |
|                                 | listed in another        | IVIU-35,                            | D-2, MU, TSA-T,                    | TSA-C, UI,          |                                |  |
|                                 | context area             | R-MU-45, SR-3,                      | CSHBD1. CSHBD2                     | FB-UN2, FB-UN3, FB- |                                |  |
| Vehicle Stacking and Drive-Th   | rough Escilities: See 21 | FB-UN1, FB-SE                       |                                    | SC. R-MU            |                                |  |
| Outdoor Sales/Display/Leasing   |                          |                                     |                                    |                     |                                |  |
| Automobile and truck repair     |                          |                                     |                                    |                     | 3 spaces per 1,000             |  |
| sales/rental and service        |                          |                                     |                                    |                     | sq. ft. of indoor              |  |
| Boat/recreational vehicle sales |                          |                                     |                                    |                     | sales/leasing/ office          |  |
| and service (indoor)            |                          |                                     |                                    |                     | area, plus 1 space             |  |
| Equipment rental (indoor        |                          |                                     | 1 space per                        |                     | per service bay                |  |
| and/or outdoor)                 | 2 000000 1 000           | ) ca ft of ind                      | 1,000 sq. ft. of                   |                     |                                |  |
| Equipment, heavy (rental,       | 2 spaces per 1,000       |                                     | indoor                             |                     |                                |  |
| sales, service)                 | sales/leasing/office a   |                                     | sales/leasing/<br>office area plus |                     |                                |  |
| Manufactured/mobile home        | service                  | e bay                               | 1 space per                        |                     |                                |  |
| sales and service               | _                        |                                     | service bay                        |                     |                                |  |
| Recreational vehicle (RV) sales |                          |                                     | service bay                        |                     |                                |  |
| and service                     | -                        |                                     |                                    |                     |                                |  |
| Truck repair sales and rental   |                          |                                     |                                    |                     |                                |  |
| (large)                         |                          |                                     |                                    |                     | Transit and Urban              |  |
| Car wash                        |                          |                                     |                                    |                     |                                |  |
|                                 |                          |                                     |                                    |                     | Center Contexts: 1             |  |
|                                 |                          | space per 1,000 sq.<br>ft.          |                                    |                     |                                |  |
|                                 |                          |                                     |                                    |                     | 11.                            |  |
| Car wash as accessory use to    |                          |                                     |                                    |                     | Neighborhood                   |  |
| gas station or convenience      |                          | No Mini                             | mum                                |                     | Center: 2 spaces               |  |
| store that sells gas            |                          |                                     |                                    |                     | per 1,000 sq. ft.              |  |
| store that sens gas             |                          |                                     |                                    |                     |                                |  |
|                                 |                          |                                     |                                    |                     | General Context: 5             |  |
|                                 |                          |                                     |                                    |                     | spaces per 1,000               |  |
|                                 |                          |                                     |                                    |                     | sq. ft.                        |  |
|                                 |                          |                                     |                                    |                     | General Context:               |  |
|                                 |                          |                                     |                                    |                     | 5 spaces per 1,000 sq          |  |
|                                 |                          |                                     |                                    |                     | ft.                            |  |
|                                 |                          |                                     |                                    |                     |                                |  |
|                                 |                          |                                     |                                    |                     | Neighborhood Cente<br>Context: |  |
| Gas station                     | 2 spaces per 1,000       | 2 spaces per 1,000                  | No Minimum                         |                     |                                |  |
|                                 | sq. ft.                  | sq. ft.                             |                                    |                     | 3 spaces per 1,000 sq<br>ft.   |  |
|                                 |                          |                                     |                                    |                     | 11.                            |  |
|                                 |                          |                                     |                                    |                     | Urban Center                   |  |
|                                 |                          |                                     |                                    |                     | Context:                       |  |
|                                 |                          |                                     |                                    |                     | 1 space per 1,000 sq.          |  |
|                                 |                          |                                     |                                    |                     | ft.                            |  |
| Bus line yard and repair        |                          |                                     |                                    |                     |                                |  |
| facility                        | -                        |                                     |                                    |                     |                                |  |
| Impound lot                     | 1 space per 1,000 sq     | . ft. , plus 1 space per<br>vehicle | commercial fleet                   | No Minimum          | No Maximum                     |  |
| Limousine service               |                          | venicle                             |                                    |                     |                                |  |
| Taxicab facility                |                          |                                     |                                    |                     |                                |  |

| Table 21A.44.04   | 0-A: Minimum and  | l Maximum O  | ff Street Par   | king   |   |  |
|---|---|--|---|--|---|--|
| DU = dwelling unit  | sq. ft. = square feet   |  |   |  |   |  |
|   |   | Minimum Parking  | g Requirement   |  |   |  |
|   | General<br>Context  | Neighborhood Urban Center<br>Center Context Context              |   | Transit<br>Context   | Maximum   |  |
| Land Use  | All zoning districts not<br>listed in another<br>context area | RB, SNB, CB, CN, R-<br>MU-35,<br>R-MU-45, SR-3,<br>FB-UN1, FB-SE | D-2, MU, TSA-T,<br>CSHBD1. CSHBD2   | D-1, D-3 D-4, G-MU,<br>TSA-C, UI,<br>FB-UN2, FB-UN3, FB-<br>SC. R-MU | Parking Allowed   |  |
|   | ve-Through Facilities: See 2<br>easing/Auction Areas: See 2   |  |   |  |   |  |
| Tire distribution<br>retail/wholesale                           |   | 17.44.0407.7   |   |  |   |  |
|   | Adı   | ult Entertainment Esta   | blishments  |  |   |  |
| Sexually oriented business                                      | 3 spaces per  | <sup>-</sup> 1,000 sq. ft.                                       | 1 space per<br>1,000 sq. ft.  | No Minimum   | All Contexts:<br>5 spaces per 1,000<br>sq. ft.  |  |
| Transportatio   | n Uses  |  |   |  |   |  |
| Airport   |   | Determined by Ai   |   |  | No Maximum  |  |
| Heliport  |   | Determined by Airport Authority                                  |   |  |   |  |
| Bus line station/terminal<br>Intermodal transit passeng<br>hub  | Jer   | - No Minimum   |   |  |   |  |
| Railroad, passenger statior                                     | n   |  |   |  |   |  |
| Transportation terminal,<br>including bus, rail and<br>trucking |   |  |   |  |   |  |
| Railroad, repair shop   |   | sq. ft. , plus 1 space p   | er fleet vehicle  | No Minimum   | boardings   |  |
| Truck freight terminal<br>Railroad, freight terminal            | ge  | nerally stored on-site   |   |  | No Maximum  |  |
| facility  |   | No Mini  | mum   |  |   |  |
| Industrial Uses   | S   |  |   |  |   |  |
| Manufacturing and<br>Processing                                 |   |  |   |  |   |  |
| Artisan food production   | 1 space per 1,000 s<br>area, plus 2 spaces<br>office,         | per 1,000 sq. ft. of   | 0.5 spaces per<br>1,000 sq. ft. of<br>production<br>area, plus 1.5<br>spaces per<br>1,000 sq. ft. of<br>office/retail | No Minimum   | Transit and Urban<br>Center Contexts: 1<br>space per 1,000 sq.<br>ft. of production<br>area, plus 2 spaces<br>per 1,000 sq. ft. of<br>office/retail |  |

| Table 21A.44.040-A:                        | Mini <u>mum and</u>                           | Maximum O              | ff Str <u>eet Par</u>             | king                |   |
|--|---|------------------------|-----------------------------------|---------------------|---|
|  | . = square feet                               |                        |                                   |                     |   |
|  |   | Minimum Parking        | a Requirement                     |                     |   |
|  | General                                       | Neighborhood           | Transit                           |                     |   |
|  | Context                                       | Center Context         | Urban Center<br>Context           | Context             | Maximum   |
| Land Use                                   |   | RB, SNB, CB, CN, R-    |                                   | D-1, D-3 D-4, G-MU, | Parking Allowe  |
|  | All zoning districts not<br>listed in another | MU-35,                 | D-2, MU, TSA-T,                   | TSA-C, UI,          | · · · · · · · · · · · · · · · · · · ·   |
|  | context area                                  | R-MU-45, SR-3,         | CSHBD1. CSHBD2                    | FB-UN2, FB-UN3, FB- |   |
| Vehicle Stacking and Drive-Th              | rough Facilities: See 21                      | FB-UN1, FB-SE          |                                   | SC. R-MU            |   |
| Outdoor Sales/Display/Leasing              |   |                        |                                   |                     |   |
| Bakery, commercial                         |   |                        |                                   |                     | Neighborhood<br>Center and Genera<br>Context: 2 spaces<br>per 1,000 sq. ft. o<br>production area,<br>plus 3 spaces per<br>1,000 sq. ft. of<br>office/retail |
| Automobile salvage and recycling (outdoor) | 1 space per 1,000                             | ) sq. ft. of office    | 0.5 space per<br>1,000 sq. ft. of | No Minimum          | All Contexts: 7<br>spaces per 1,000<br>sq. ft. of   |
| Processing center (outdoor)                | office  |                        |                                   |                     | office/retail   |
| Automobile salvage and                     |   |                        |                                   |                     |   |
| recycling (indoor)                         |   |                        |                                   |                     |   |
| Blacksmith shop                            | -   |                        |                                   |                     |   |
| Bottling plant                             |   |                        |                                   |                     |   |
| Brewery/Small Brewery                      |   |                        |                                   |                     |   |
| Chemical manufacturing<br>and/or storage   |   |                        |                                   |                     |   |
| Commercial food preparation                | -   |                        |                                   |                     |   |
| Distillery                                 | 1   |                        |                                   |                     |   |
| Distillery<br>Drop forge industry          | 1   |                        |                                   |                     |   |
| Explosive manufacturing and                | 1   |                        |                                   |                     |   |
| storage                                    |   |                        |                                   | No Minimum          |   |
| Food processing                            | 1 s   | pace per 1,000 sq. ft. |                                   |                     | No Maximum  |
| Heavy manufacturing                        | 1   |                        |                                   |                     |   |
| Incinerator, medical                       | 1   |                        |                                   |                     |   |
| waste/hazardous waste                      |   |                        |                                   |                     |   |
| Industrial assembly                        | ]   |                        |                                   |                     |   |
| Jewelry fabrication                        |   |                        |                                   |                     |   |
| Laundry, commercial                        |   |                        |                                   |                     |   |
| Light manufacturing                        | 1   |                        |                                   |                     |   |
| Manufacturing and processing,<br>food      |   |                        |                                   |                     |   |
| Paint manufacturing                        |   |                        |                                   |                     |   |
| Printing plant                             | 1   |                        |                                   | No Minimum          |   |

| Land Use<br>Vehicle Stacking and Drive-Th<br>Outdoor Sales/Display/Leasing | General<br>Context<br>All zoning districts not<br>listed in another<br>context area<br>prough Facilities: See 21 | Minimum Parking<br>Neighborhood<br>Center Context<br>RB, SNB, CB, CN, R-<br>MU-35,<br>R-MU-45, SR-3, | Urban Center<br>Context                    | Transit<br>Context                                       |   |
|--|--|--|--|--|---|
| Vehicle Stacking and Drive-Th  | Context<br>All zoning districts not<br>listed in another<br>context area   | Center Context<br>RB, SNB, CB, CN, R-<br>MU-35,  | Context                                    |  |   |
| Vehicle Stacking and Drive-Th  | All zoning districts not<br>listed in another<br>context area  | RB, SNB, CB, CN, R-<br>MU-35,  |  | Context  |   |
| Vehicle Stacking and Drive-Th  | listed in another context area   | MU-35,   |  |  | Maximum   |
|  |  |  | D-2, MU, TSA-T,<br>CSHBD1. CSHBD2          | D-1, D-3 D-4, G-MU,<br>TSA-C, UI,<br>FB-UN2, FB-UN3, FB- | Parking Allowed   |
|  | nrough Facilities: See 21  | FB-UN1, FB-SE  |  | SC. R-MU   |   |
| Outdoor Sales/Display/Leasing  | a / Austian Anaga Cas 21   |  |  |  |   |
| Processing center (indoor)   | g/Auction Areas. See 2   | IA.44.040A.7   |  |  |   |
|  | _  |  |  |  |   |
| Recycling  | _  |  |  |  |   |
| Sign painting/ fabrication   | _  |  |  |  |   |
| Studio, motion picture   | _  |  |  |  |   |
| Welding shop   | _  |  |  |  |   |
| Winery   |  |  |  |  |   |
| Woodworking mill   |  |  |  |  |   |
| Collection station   |  |  |  |  |   |
| Concrete and/or asphalt<br>manufacturing                                   |  |  |  |  |   |
| Extractive industry  |  | No Minimum   |  |  |   |
| Manufacturing, concrete or asphalt   |  |  |  |  |   |
| Refinery, petroleum products   | _  |  |  |  |   |
| Storage and Warehousi  | ng   |  |  |  |   |
| Air cargo terminals and package delivery facility                          |  |  |  |  |   |
| Building materials<br>distribution   | _  |  |  |  |   |
| Flammable liquids or gases,<br>heating fuel distribution and               |  |  |  |  |   |
| storage<br>Package delivery facility                                       |  | sq. ft. , plus 1 space p   | er fleet vehicle                           |  | No Maximum  |
|  | ger  | nerally stored on-site   |  |  |   |
| Warehouse<br>Warehouse, accessory to retail                                | -  |  |  |  |   |
| and wholesale business<br>(maximum 5,000 square foot<br>floor plate)       |  |  |  |  |   |
| Wholesale distribution   |  |  |  |  |   |
| Storage, self  | 2 spaces per 1,000 s<br>plus 1 space per 3   |  | 2 spaces per<br>1,000 sq. ft. of<br>office |  | All Contexts: 1<br>space for every 15<br>storage units        |
| Contractor's yard/office   | 2 spaces p   | 2 spaces per 1,000 sq. ft. of office area  |  |  | All Contexts: 3<br>spaces per 1,000<br>sq. ft. of office area |
| Rock, sand and gravel storage and distribution                             |  | No Mini  | mum  |  | No Maximum  |

| <u> </u>   | t. = square feet         |                     |                     |                     |                                      |  |
|--|--------------------------|---------------------|---------------------|---------------------|--------------------------------------|--|
|  |                          | Minimum Parking     | g Requirement       |                     |                                      |  |
|  | General                  |                     |                     |                     |                                      |  |
|  | Context                  | Center Context      | Context             | Context             | Maximum                              |  |
| Land Use   | All zoning districts not | RB, SNB, CB, CN, R- |                     | D-1, D-3 D-4, G-MU, | Parking Allowed                      |  |
|  | listed in another        | MU-35,              | D-2, MU, TSA-T,     | TSA-C, UI,          | -                                    |  |
|  | context area             | R-MU-45, SR-3,      | CSHBD1. CSHBD2      | FB-UN2, FB-UN3, FB- |                                      |  |
| Vehicle Stacking and Drive-Th                            | rough Facilities: See 21 | FB-UN1, FB-SE       |                     | SC. R-MU            |                                      |  |
| Outdoor Sales/Display/Leasing                            |                          |                     |                     |                     |                                      |  |
| Storage and display                                      |                          |                     |                     |                     |                                      |  |
| (outdoor)  | _                        |                     |                     |                     |                                      |  |
| Storage, public (outdoor)                                |                          |                     |                     |                     |                                      |  |
| <b>Public and Semi-</b>                                  | Public Utility           | Uses                |                     |                     |                                      |  |
| Utility: Building or structure                           |                          |                     |                     |                     |                                      |  |
| Antenna, communication                                   |                          |                     |                     |                     |                                      |  |
| tower  | 4                        |                     |                     |                     |                                      |  |
| Antenna, communication<br>tower, exceeding the           |                          |                     |                     |                     |                                      |  |
| maximum building height in                               |                          |                     |                     |                     |                                      |  |
| the zone   |                          |                     |                     |                     |                                      |  |
| Large wind energy system                                 | 7                        |                     |                     |                     |                                      |  |
| Solar array  | 1                        |                     |                     |                     | No Maximum                           |  |
| Utility: Electric generation                             |                          | No Mini             | mum                 |                     |                                      |  |
| facility   |                          |                     |                     |                     |                                      |  |
| Utility: Sewage treatment                                |                          |                     |                     |                     |                                      |  |
| plant<br>Utility: Solid waste transfer                   | -                        |                     |                     |                     |                                      |  |
| station  |                          |                     |                     |                     |                                      |  |
| Utility: Transmission wire, line,                        | -                        |                     |                     |                     |                                      |  |
| pipe or pole   | _                        |                     |                     |                     |                                      |  |
| Wireless telecommunications facility                     |                          |                     |                     |                     |                                      |  |
|  |                          |                     |                     |                     |                                      |  |
| Accessory Uses   | T                        |                     | A 40 200 A          |                     |                                      |  |
| Accessory Dwelling Unit<br>Accessory guest and servant's |                          | See Section 21      | A.40.200: Accessory |                     |                                      |  |
| quarter  |                          |                     |                     |                     | All Contexts: 4                      |  |
| Living quarter for caretaker or                          | 1                        | 1 space per DU      |                     |                     | spaces per DU                        |  |
| security guard   |                          |                     |                     | No Minimum          |                                      |  |
| Retail, sales and service                                |                          | 1 000               | 1 space per         |                     | Transit and Urbar                    |  |
| accessory use when located                               | 2 spaces p               | ber 1,000           | 1,000               |                     | Center Contexts:                     |  |
| within a principal building                              |                          |                     | 1                   |                     | spaces per 1,000<br>sq. ft.          |  |
|  |                          |                     |                     |                     | 54. 10.                              |  |
| Retail, sales and service                                |                          |                     |                     |                     | Neighborhood                         |  |
| accessory use when located                               |                          | Center: 3 spaces    |                     |                     |                                      |  |
| within a principal building and                          |                          | No Mini             | mum                 |                     | per 1,000 sq. ft.                    |  |
| operated primarily for the                               |                          |                     |                     |                     | Conoral Courts                       |  |
| convenience of employees                                 |                          |                     |                     |                     | General Context:<br>spaces per 1,000 |  |
|  |                          |                     |                     |                     | spaces per 1,000<br>sq. ft.          |  |

|  | General                                       | Neighborhood Urban Center                       |                      | Transit  |                |
|--|---|---|----------------------|--|----------------|
|  | Context                                       | Center Context                                  | Context              | Context  | Maximum        |
| Land Use   | All zoning districts not<br>listed in another | RB, SNB, CB, CN, R-<br>MU-35,<br>R-MU-45, SR-3, | D-2, MU, TSA-T,      | D-1, D-3 D-4, G-MU,<br>TSA-C, UI,<br>FB-UN2, FB-UN3, FB- | Parking Allowe |
|  | context area                                  | FB-UN1, FB-SE                                   |                      | SC. R-MU   |                |
| Vehicle Stacking and Drive-Th<br>Outdoor Sales/Display/Leasing   |   |   |                      |  |                |
| Warehouse, accessory   | 0.5 spaces per 1,                             | 000 sq. ft. of warehou                          | se/wholesale         | No Minimum   |                |
| Accessory use, except those<br>that are otherwise specifically<br>regulated elsewhere in this<br>title |   | No Minimum                                      |                      |  |                |
| Heliport, accessory  |   |   |                      |  |                |
| Reverse vending machine  |   |   |                      |  |                |
| Storage, accessory (outdoor)   |   |   |                      |  |                |
| Temporary Uses   |   |   |                      |  |                |
| Mobile food business<br>(operation in public right-of-<br>way)   |   |   |                      |  |                |
| Mobile food business<br>(operation on private<br>property)   | No minimum, unless                            | s required by tempora                           | ary use permit or as | determined by the  |                |
| Mobile food court  |   | Zoning Adm                                      |                      |  | No Maximum     |
| Vending cart, private<br>property  |   |   |                      |  |                |
| Vending cart, public property  |   |   |                      |  |                |
| Farm stand, seasonal   |   |   |                      |  |                |

B. Parking requirements to be determined by Transportation Director based on considerations of factors such as estimated facility use, vehicle traffic to the facility, transit use to the facility, potential traffic congestion, and likelihood of overflow parking in surrounding neighborhoods.

### **B.** Electric Vehicle Parking

Each multi-family use shall provide a minimum of one (1) parking space dedicated to electric vehicles for every twenty five (25) parking spaces provided on-site. Electric vehicle parking spaces shall count toward the minimum required number of parking spaces. The electric vehicle parking space shall be:

- 1. Located in the same lot as the principal use;
- 2. Located as close to a primary entrance of the principal building as possible;
- **3.** Signed in a clear and conspicuous manner, such as special pavement marking or signage, indicating exclusive availability to electric vehicles; and

4. Outfitted with a standard electric vehicle charging station.

### C. Accessible Parking

- **1.** The number and design of accessible (ADA) parking spaces shall be pursuant to the standards provided in the Salt Lake City Off-Street Parking Standards Manual.
- **2.** Parking areas with four (4) or fewer vehicle parking spaces are not required to identify an accessible parking space; however, if parking is provided, a minimum of one (1) parking space shall comply with the ADA standard dimensions.
- **3.** The number of required accessible spaces shall be based on the total number of vehicle spaces provided to serve the principal uses, as shown below in *Table 21A.44.040-B: Accessible Parking Required*

| Table 21A.44.040-B: Accessible Parking Required |   |  |  |
|---|---|--|--|
| Off Street Parking Spaces Provided              | Minimum Required Accessible Spaces                |  |  |
| 1 to 100  | 1 per 25 parking spaces                           |  |  |
| 101 to 500                                      | 1 per 50 parking spaces                           |  |  |
| 501 to 1,000                                    | 2 percent of total number of parking spaces       |  |  |
| 1,001 and more                                  | 20, plus 1 for each 100 parking spaces over 1,000 |  |  |

### **D.** Bicycle Parking

### 1. Applicability

The following regulations apply to all uses except for single-family, two-family, and twin home residential uses and nonresidential uses having less than one thousand square feet (1,000 sq. ft.) of usable floor area.

### 2. Calculation of Mimimum Required Bicycle Parking Spaces<sup>31</sup>

The number of required bicycle spaces shall be based on the use within the defined parking contexts as shown in *Table 21A.44.040-C: Minimum Bicycle Parking Requirements*, unless another City standard requires a different number of bicycle parking spaces for a specific use, in which case the use-specific bicycle parking standard shall apply.

(Calculation of Bicyle Parking Spaces to be Provided per Residential Unit or Based on Usable Floor Area)

|                  | General<br>Context  | Neighborhood<br>Center Context  | Urban Center<br>Context        | Transit<br>Context                                   |
|------------------|---|---|--------------------------------|--|
| Use              | All zoning districts<br>not listed in another<br>context area | RB, SNB, CB, CN,<br>CSHBD2, R-MU-35,<br>R-MU-45, SR-3,<br>FB-UN1, FB-SE | D-2, D-3, MU,<br>TSA-T, CSHBD1 | D-1, D-4, G-MU,<br>TSA-C, UI, FB-UN2,<br>FB-SC, R-MU |
| Residential Uses | 1 per 5 units   | 1 per 4 units   | 1 per 3 units                  | 1 per 2 units  |

| Table 21A.44.040-C: Minimum Bicycle Parking Requirements*(Calculation of Bicyle Parking Spaces to be Provided per Residential Unit or Based onUsable Floor Area) |   |   |   |  |  |  |  |  |
|--|---|---|---|--|--|--|--|--|
|  | General<br>Context  | Neighborhood<br>Center Context  | Urban Center<br>Context   | Transit<br>Context                                   |  |  |  |  |
| Use  | All zoning districts<br>not listed in another<br>context area | RB, SNB, CB, CN,<br>CSHBD2, R-MU-35,<br>R-MU-45, SR-3,<br>FB-UN1, FB-SE | D-2, D-3, MU,<br>TSA-T, CSHBD1  | D-1, D-4, G-MU,<br>TSA-C, UI, FB-UN2,<br>FB-SC, R-MU |  |  |  |  |
| Public, Institutional,<br>and Civic Uses   | 1 per 10,000 sq. ft.  | 1 per 5,000 sq. ft.   | 1 per 5,000 sq. ft.   | 1 per 3,000 sq. ft.                                  |  |  |  |  |
| Commercial Uses  | 1 per 20,000 sq. ft.  | 1 per 5,000 sq. ft  | 1 per 4,000 sq. ft.   | 1 per 2,000 sq. ft.                                  |  |  |  |  |
| Industrial Uses  | No requirement  | No requirement  | No requirement  | No Requirement                                       |  |  |  |  |
| *For all uses: In determ   | 5   | ,                                 | *For all uses: In determining the minimum number of bicycle parking spaces required, fractional spaces are rounded to<br>the nearest whole number, with one-half counted as an additional space |  |  |  |  |  |

### 3. Building Expansions or Changes of Use

Building expansions or changes of use that require additional vehicle parking spaces pursuant to section 21A.44.020 and section 21A.44.040 shall provide additional bicycle parking spaces based on the calculations in *Table 21A.44.040-C: Minimum Bicycle Parking Requirements* for the entire use.

### 4. Secure/Enclosed Bicycle Parking

Each one (1) bicycle parking space that is within a secure/enclosed bicycle parking facility may be used to satisfy the requirement of two (2) required bicycle parking spaces.

#### 5. Existing Public Bicycle Parking Facilities

Permanent public bicycle racks or bike corrals located within fifty feet (50') of the primary entrance to the principal building may be used to satisfy up to two (2) required bicycle parking spaces.

#### 6. Accessory and Temporary Uses

No bicycle parking spaces are required for accessory or temporary uses.

# 21A.44.050 Alternatives to Minimum and Maximum Parking Calculations

The amount of off street vehicle parking required pursuant to Table 21A.44.040-A: *Minimum and Maximum Off Street Parking*, may be adjusted by the factors listed in this section. These adjustments may be applied as part of the calculation of parking requirements and do not require discretionary approval by the City.

#### A. Limitations on Adjustments to Minimum Required Parking

The adjustments listed in sections 21A.44.050B.B through 21A.44.050F.H may be used in any combination, but shall not be combined to reduce the minimum required parking established in Table 21A.44.040-A: *Minimum and Maximum Off Street Parking* by more than forty percent (40%).

### **B.** Shared Parking

### 1. Shared Parking for Two or More Uses

- a. Where two (2) or more uses listed in Table 21A.44.040-A: *Minimum and Maximum Off Street Parking* share a parking garage or parking lot that is located on one of the properties that is sharing parking, or is located within the maximum permitted distance of all of the properties sharing parking shown in Table 21A.44.060-B: *Maximum Distances for Off-Site Parking*, the total minimum off street parking requirement for those uses may be reduced by the factors shown in Table 21A.44.050-A: *Shared Parking Reduction Factors*.
- b. The minimum number of off street parking spaces shall be the sum of the parking requirements for the uses divided by the factor shown in Table 21A.44.050-A: *Shared Parking Reduction Factors* for that combination of uses.

**Example:** If a 5,000 square foot art gallery shared a parking lot with a 5,000 square foot retail goods establishment, and a 100 unit multi-family residential use in the Urban Center Context, the minimum off street parking required would be calculated as follows:

| C |   |   |   |
|---|---|---|---|
| C |   |   |   |
| L | Ŧ | T |   |
| L |   |   | J |

>

>

>

) )

>

>

>

 $\rangle$ 

>

>

- Use 1: Art Gallery
  - 0.5 per 1,000 sq. ft. x (5,000 sq. ft.) = 3 parking spaces
- > Use 2: Retail Goods Establishment
  - 1 per 1,000 sq. ft. x (5,000 sq. ft.) = 5 parking spaces
  - Use 3: Multi-Family Residential
    - 0 per studio unit x (20 studio units) = 0 parking spaces
  - 0.5 per 1 bedroom unit x (36 1 bedroom units) = 18 parking spaces
  - 1 per 2+ bedroom units x (44 2+ bedroom units) = 44 parking spaces
  - 0+18+44 = 62 parking spaces
- > Sum of two largest minimum parking requirements:
  - 5 (retail goods establishment) + 62 (multi-family) = 67 parking spaces
- > Reduction Factor (two largest minimums):
  - 67 ÷ 1.2 reduction factor = 55.8 or 56 parking spaces
- > Add Remaining Minimum(s):
  - 56 (retail & multi-family) + 3 (art gallery) = **59 parking spaces required**

| Table 21A.44.050-A: Shared Parking Reduction Factors |                             |                                       |   |                 |                           |  |
|--|-----------------------------|---------------------------------------|---|-----------------|---------------------------|--|
| Property Use   | Multi-Family<br>Residential | Public,<br>Institutional, or<br>Civic | Food and<br>Beverage,<br>Recreation and<br>Entertainment,<br>or Lodging | Retail<br>Sales | Other Non-<br>Residential |  |
| Multi-Family Residential [1]                         |                             |                                       |   |                 |                           |  |
| Public, Institutional and Civic                      | 1.1                         |                                       |   |                 |                           |  |

| Food and Beverage, Recreation and Entertainment, or Lodging   | 1.1 | 1.2 |     |     |  |
|---|-----|-----|-----|-----|--|
| Retail Sales  | 1.2 | 1.3 | 1.3 |     |  |
| Other Non-Residential   | 1.3 | 1.5 | 1.7 | 1.2 |  |
| [1] Applies to multi-family residential, assisted living facility (large), group home (large), and residential support (large) uses |     |     |     |     |  |

### 2. Documentation Required

- a. The owners of record involved in the joint use of shared parking shall submit written documentation of the continued availability of the shared parking arrangement to the Transportation Director for review.
- b. The Director shall approve the shared parking arrangement if the Director determines that the documentation demonstrates the continued availability of the shared parking facility for a reasonable period of time. No zoning or use approval shall be issued until the Director has approved the shared parking documentation.
- c. If the shared parking arrangement is later terminated or modified and the Director determines that the termination or modification has resulted in traffic congestion, overflow parking in residential neighborhoods, or threats to pedestrian, bicycle, or vehicle safety, the property owners involved in the shared parking arrangement may be held in violation of this chapter.

### **C.** Proximity to Fixed-Rail Transit

Required parking for a development located within one-quarter mile (when measured radially in a straight line from the subject property line) of a fixed-rail transit station platform in the General Context, Neighborhood Center Context, and Urban Center Context areas may be reduced by up to twenty-five percent (25%). This shall not apply to single or two-family uses including: single-family (attached or detached), twin homes, or two-family.

### D. Affordable and Senior Housing (Multi-family Structures)

The minimum number of required off street parking spaces for multi-family residential developments with at least ten (10) dwelling units may be reduced by twenty-five percent (25%) if the multi-family development has:

**1.** A minimum of twenty-five percent (25%) of the dwelling units are restricted to residents with no greater than sixty percent (60%) area median income (AMI) for leased units; or

**2.** A minimum of thirty-five percent (35%) of the dwelling units are restricted to residents with no greater than eighty percent (80%) AMI for sale units; or

**3.** A minimum of seventy-five percent (75%) of the dwelling units are restricted to persons sixty-five (65) years of age or older.

For a development that meets any of the scenarios above, an additional reduction of up to fifteen percent (15%) may be allowed when the development is located within one-quarter mile (when measured radially in a straight line from the subject property line) of a bus stop that is serviced by the same route at least every fifteen (15) minutes during daytime hours, Monday - Saturday.

#### E. Car Pool and Carshare Parking

- 1. For parking lots with one hundred (100) or more parking spaces, each off street parking space designated and signed for the exclusive use of a shared car pool vehicle shall count as three (3) spaces toward the satisfaction of minimum off street vehicle parking requirements.
- **2.** For parking lots with one hundred (100) or more parking spaces, each off street parking space designated and signed for the exclusive use of a shared vanpool vehicle shall count as seven (7) spaces toward the satisfaction of minimum off street vehicle parking requirements.
- **3.** For parking lots of any size, each off street parking space designated and signed for the exclusive use of a carshare vehicle shall count as four (4) spaces toward the satisfaction of minimum off street vehicle parking requirements.

#### F. Valet Parking Services

Modifications to minimum on site parking spaces may occur on a one-to-one basis if off site valet parking is provided and:

- 1. The design of the valet parking does not cause customers who do not use the valet services to park off the premises or cause queuing in the right-of-way;
- **2.** The availability of valet parking service is clearly posted outside the establishment and near the main entrance; and
- **3.** The applicant provides adequate written assurances for the continued operation of the valet parking, and a written agreement to notify future owners and tenants of the property of the duty to continue to provide off-site valet parking.

#### **G.** Parking Study Demonstrating Different Parking Needs

- 1. The Transportation Director, in consultation with the Planning Director, may authorize a change in the amount of off street parking spaces. The authorization shall be based on the applicant submitting a parking study that demonstrates a different off street parking demand for the proposed development, use, or combination of uses than calculated from Table 21A.44.040-A: *Minimum and Maximum Off Street Parking*, and subject to the overall limits on parking adjustments in Section 21A.44.050.A above.
- **2.** The Directors shall determine whether the information and assumptions used in the study are reasonable and whether the study accurately reflects anticipated off street parking demand for the proposed development, use, or combination of uses.
- **3.** Considerations for an alternative parking requirement (parking provided below the minimum required or exceeding the maximum allowed) shall be granted only if the following findings are determined:

- a. That the proposed parking plan will satisfy the anticipated parking demand for the use;
- b. That the proposed parking plan will be at least as effective in maintaining traffic circulation patterns, reducing the visibility of parking areas and facilities as would strict compliance with the otherwise applicable off street parking standards;
- c. That the proposed parking plan does not have a materially adverse impact on adjacent or neighboring properties;
- d. That the proposed parking plan includes mitigation strategies for any potential impact on adjacent or neighboring properties; and
- e. That the proposed alternative parking plan is consistent with applicable City plans and policies.

### 21A.44.060 Parking Location and Design

All required parking areas shall be located and designed in accordance with the standards in this Chapter 21A.44: *Off Street Parking, Mobility, and Loading* and the standards in the Off-Street Parking Standards Manual. Modifications to the standards of this section 21A.44.060 may be granted through the design review process, subject to conformance with the standards and procedures of Chapter 21A.59: Design Review.

#### A. Generally

#### 1. Parking Located on Same Lot as Use or Building Served

All parking spaces required to serve buildings or uses erected or established after the effective date of this ordinance shall be located on the same lot as the building or use served, unless otherwise allowed pursuant to section 21A.44.060A.4 *Off-Site Parking Permitted*.

#### 2. Biodetention and Landscape Islands in General and Neighborhood Center Contexts

For parking lots with one hundred (100) or more parking spaces in the General Context and Neighborhood Center Context areas, parking lot islands or biodetention areas shall be provided on the interior of the parking lot to help direct traffic flow and to provide landscaped areas within such lots.

#### 3. Parking Location and Setbacks

All parking shall comply with the parking restrictions within yards pursuant to Table 21A.44.060-A: *Parking Location and Setback Requirements* 

| Table 21A.44.060-A: Parking Location and Setback Requirements         N = parking prohibited between lot line and front line of building |                                  |                         |   |   |  |
|--|----------------------------------|-------------------------|---|---|--|
| Zoning District  | Front<br>Lot Line                | Corner Side<br>Lot Line | Interior Side<br>Lot Line   | Rear<br>Lot Line  |  |
| <b>General Cont</b>  | ext                              |                         |   |   |  |
| <b>Residential (FR Dis</b>   | stricts, RB, RMF, RO)            |                         |   |   |  |
| FR   | N<br>Parking in driveways that c |                         | 6 ft.   |   |  |
| R-1, R-2, SR-1, SR-2   | City standards is exemp          |                         | 0 ft.   |   |  |
| RMF-30   | Ν                                |                         | 0 ft.; or 10 ft. when<br>abutting any 1-2 family<br>residential district  | 0 ft.   |  |
| RMF-35, RMF-45,<br>RMF-75, RO  | N                                |                         | ; 0 ft.; or 10 ft. when<br>abutting any 1-2 family<br>residential district.<br>Limited to 1 side yard<br>except for single-family<br>attached lots. | - υπ.   |  |
| Commercial and N   | lanufacturing (CC, CS,           | CG, M-1, M-2, SNB)      |   |   |  |
| СС   | 15 1                             | ít.                     | 0 ft.; or 7 ft. when abutt<br>distric   |   |  |
| CS   |                                  |                         | 0 ft.; or 15 ft. when abutting any residential  |   |  |
| CG<br>M-1  | <u> </u>                         |                         | - district  |   |  |
| M-2  | 15 ft.                           |                         | 0 ft.; or 50 ft. when abutting any residential district   |   |  |
| Special Purpose Di   | stricts                          |                         |   |   |  |
| A  | 0 f                              | t.                      |   |   |  |
| AG, AG-2, AG-5,<br>AG-20   | Ν                                |                         | 0 ft.   |   |  |
| BP   | Ν                                |                         | 8 ft.; or 30 ft. when abutting any residential district   |   |  |
| El   | 10 ft.                           | 30 ft.                  | 30 ft.  | 20 ft.  |  |
| FP<br>I  | 20 1                             |                         | 6 ft.<br>0 ft.; or 15 ft. when abut   | 5,  |  |
| МН   | 201                              | ft.                     | distric<br>0 ft.  |   |  |
| OS   | 30 1                             |                         | 10 ft.  |   |  |
| PL   | 30 1                             |                         | 0 ft.; or 10 ft. when abutting any residentia   |   |  |
| PL-2   | 20 1                             | t.                      | district  |   |  |
| RP 30 ft. 8 ft.; or 30 ft. when abutting any resider district  |                                  |                         |   |   |  |
| Neighborhoo  | d Center Contex                  | (t                      |   |   |  |
| CB , CN, CSHBD2, SNB   |                                  |                         | 0 ft.; or 7 ft. when abut<br>residential  |   |  |
| R-MU-35, R-MU-45   | Ν                                |                         | Limited to 1 side yard, 0<br>ft.; or<br>10 ft. when abutting<br>any 1-2 family<br>residential district  | 0 ft.; or 10 ft. when<br>abutting any 1-2<br>family residential<br>district |  |

| Table 21A.44.060-A: Parking Location and Setback Requirements         N = parking prohibited between lot line and front line of building |  |                         |   |   |  |  |
|--|--|-------------------------|---|---|--|--|
| Zoning District  | Front<br>Lot Line  | Corner Side<br>Lot Line | Interior Side<br>Lot Line   | Rear<br>Lot Line  |  |  |
| RB, SR-3, FB-UN1,<br>FB-SE   | Ν  | l                       | 0 ft.   |   |  |  |
| <b>Urban Cente</b>   | r Context  |                         |   |   |  |  |
| D-2  | Ν  |                         |   |   |  |  |
| D-3  | See section 2 <sup>-</sup>   | 1A.44.060.B.1           | 0 ft.   |   |  |  |
| MU   | Ν  | I                       | 0 ft.; limited to 1 side<br>yard  | 0 ft.   |  |  |
| R-MU   | Surface Parking: 30 ft.<br>Parking Garages: 45 ft.                                 |                         | 0 ft.; or 10 ft. when<br>abutting any 1-2 family<br>residential district<br>Surface parking at least<br>30 ft. from front lot line.<br>Parking garages at least<br>45 ft. from front lot line | 0 ft.; or 10 ft. when<br>abutting any 1-2<br>family residential<br>district                       |  |  |
| TSA-T  | See section 21   | A.44.060B.22            | 0 ft.   |   |  |  |
| CSHBD1   | Ν  | I                       | 0 ft.; or 7 ft. when abutt<br>distric   |   |  |  |
| <b>Transit Conte</b>   | ext  |                         |   |   |  |  |
| D-1  |  | See section 21A.4       | 4.060B.11   |   |  |  |
| D-4  | See section Error! Refere  | nce source not found.1  | 0 ft.   |   |  |  |
| FB-UN2, FB-SC  | Ν  |                         | 0 ft.   |   |  |  |
| TSA-C  | See section 21   |                         | 0 ft.   |   |  |  |
| G-MU   | See section <b>Error! Reference source not found.</b> 1<br>0 ft; Hospitals: 30 ft. |                         | 0 ft.   |   |  |  |
| UI   |  |                         | 0 ft.; or 15 ft. when<br>abutting any 1-2 family<br>residential district;<br>Hospitals: 10 ft.  | 0 ft.; or 15 ft. when<br>abutting any 1-2<br>family residential<br>district; Hospitals:<br>10 ft. |  |  |

#### 4. Off-Site Parking Permitted

When allowed as either a permitted or conditional use per Chapter *21A.33 Land Use* Tables, offsite parking facilities may be used to satisfy the requirements of this chapter and shall comply with the following standards:

#### a. Maximum Distance of Off-Site Parking

Off-site parking shall be located according to the distance established in Table 21A.44.060-B: *Maximum Distances for Off-Site Parking* (measured in a straight line from the property boundary of the principal use for which the parking serves to the closest point of the parking area).

| Table 21A.44.060-B: Maximum Distances for Off-Site Parking |         |  |
|--|---------|--|
| Context Maximum Distance to Off-Site Parking               |         |  |
| Neighborhood Center  | 600 ft. |  |
| General  | 000 IL. |  |

| Legal Nonconforming Use in Residential District |           |
|---|-----------|
| Urban Center                                    | 1,200 ft. |
| Transit   | 1,000 ft. |

#### b. Documentation Required

- (1) The owners of record involved in an off-site parking arrangement shall submit written documentation of the continued availability of the off-site parking arrangement to the Planning Director for review.
- (2) The Planning Director shall approve the off-site parking arrangement if the Director determines the location meets the standards of this section. No zoning or use approval shall be issued until the Director has approved the off-site parking arrangement and the documentation has been recorded in the office of the Salt Lake County Recorder.
- (3) If the off-site parking arrangement is later terminated or modified and the Planning Director determines that the termination or modification has resulted in traffic congestion, overflow parking in residential neighborhoods, or threats to pedestrian, bicycle, or vehicle safety, the property owners of the uses for which the off-site parking was provided may be held in violation of this chapter.

#### 5. Circulation Plan Required

Any application for a building permit shall include a site plan, drawn to scale, and fully dimensioned, showing any off street parking or loading facilities to be provided in compliance with this title. A tabulation of the number of off street vehicle and bicycle parking, loading, and stacking spaces required by this chapter shall appear in a conspicuous place on the plan.

#### 6. Driveways and Access

#### a. Compliance with Other Adopted Regulations

- (1) Parking lots shall be designed in compliance with applicable City codes, ordinances, and standards, including but not limited to title 12 of the City Code: *Vehicles and Traffic* and the Off-Street Parking Standards Manual to the maximum degree practicable, with respect to:
  - (a) Minimum distances between curb cuts;
  - (b) Proximity of curb cuts to intersections;
  - (c) Provisions for shared driveways;
  - (d) Location, quantity and design of landscaped islands; and
  - (e) Design of parking lot interior circulation system.
- (2) Notwithstanding the provisions of 21A.44.060A.6.a(1) above, relocation of a driveway for a single-family, two-family, or twin home residence in any zoning district shall only be required when the residence is replaced, and shall not be required when the residence is expanded or renovated in compliance with the City code.

#### b. Access Standards

Access to all parking facilities shall comply with the following standards:

- (1) To the maximum extent practicable, all off street parking facilities shall be designed with vehicular access to a street or alley that will least interfere with automobile, bicycle, and pedestrian traffic movement.
- (2) Parking facilities in excess of five (5) spaces that access a public street shall be designed to allow vehicles to enter and exit the lot in a forward direction.
- (3) Parking facilities on lots with less than one hundred feet (100') of street frontage shall have only one (1) curb cut, and lots with one hundred feet (100') of street frontage or more shall be limited to two (2) curb cuts, unless the Transportation Director determines that additional curb cuts are necessary to ensure pedestrian, bicycle, and vehicle safety or to comply with the fire code. Public safety uses shall be exempt from limitations on curb cuts.
- (4) All vehicular access roads/driveways shall be surfaced as required in accordance with section *21A.44.060.A.8 Surface Materials*.

#### c. Driveway Standards

All driveways shall comply with the following standards:

#### (1) Driveway Location in Residential Zoning Districts

With the exception of legal shared driveways, driveways shall be at least twenty feet (20') from street corner property lines and five feet (5') from any public utility infrastructure such as power poles, fire hydrants, and water meters. Except for entrance and exit driveways leading to approved parking areas, no curb cuts or driveways are permitted.

#### (2) Driveway Widths

All driveways serving residential uses shall be a minimum eight feet wide and shall comply with the standards for maximum driveway widths listed in Table 21A.44.060-C: *Minimum and Maximum Driveway Width*.

| Table 21A.44.060-C: Minimum and Maximum Driveway Width                                |   |  |  |  |
|---|---|--|--|--|
| Zoning District   | Minimum Driveway Width<br>(in front and corner side yard) | Maximum Driveway Width*<br>(in front and corner side yard) |  |  |
| SR-1, SR-2 and SR-3   | 8 ft.   | 22 ft.   |  |  |
| МН  | 8 ft.   | 16 ft.   |  |  |
| Other Residential Zoning<br>Districts   | 8 ft.   | 30 ft.   |  |  |
| M-1 and M-2   | 12 ft. single lane and 24 ft. for two-way                 | 50 ft.   |  |  |
| Other Non-Residential<br>Zoning Districts   | 12 ft. single lane and 24 ft. for two-way                 | 30 ft.   |  |  |
| * Maximum width is for all driveways combined when more than one driveway is provided |   |  |  |  |

#### (3) Shared Driveways

Shared driveways, where two (2) or more properties share one (1) driveway access, may be permitted if the Transportation Director determines that the design and location of the shared driveway access will not create adverse impacts on traffic congestion or public safety.

#### (4) **Driveway Surface**

All driveways providing access to parking facilities shall be improved and maintained pursuant to the standards in the Off-Street Parking Standards Manual.

#### 7. Minimum Dimensional Standards

All parking spaces shall comply with the dimensional standards in the Off-Street Parking Standards Manual.

#### 8. Surface Materials

All parking spaces shall comply with the standards for surfacing of access, driving, and parking surfacing in the Off-Street Parking Standards Manual.

#### 9. Grading and Stormwater Management

All surface parking areas shall comply with City grading and stormwater management standards and shall be reviewed for best management practices by Salt Lake City Department of Public Utilities. Refer to the Salt Lake City Stormwater Master Plan, Storm Drainage Manual, and Green Infrastructure Toolbox for additional information.

#### **10. Sight Distance Triangles**

All driveways and intersections shall comply with the sight distance triangle standards as defined in the Off-Street Parking Standards Manual.

#### **11. Landscaping and Screening**

All parking areas and facilities shall comply with the landscaping and screening standards in Chapter 21A.48: *Landscaping and Buffers*.

#### 12. Lighting

Where a parking area or parking lot is illuminated, the light source shall be shielded so that the light source is not directly visible from any abutting property or abutting private or public street.

#### 13. Signs

All signs in parking areas or related to parking facilities shall comply with Chapter 21A.46; *Signs*, and applicable provisions of the Manual on Uniform Traffic Control Devices (MUTCD).

#### 14. Pedestrian Walkways

- a. Surface parking lots with between twenty-five (25) and one hundred (100) parking spaces shall provide a pedestrian walkway or sidewalk through the parking lot to the primary entrance of the principal building. Pedestrian walkways shall be identified by a change in color, material, surface texture, or grade elevation from surrounding driving surfaces.
- b. Parking lots with more than one hundred (100) parking spaces shall provide:
  - (1) One (1) or more grade-separated pedestrian walkway(s), at least five feet (5') in width, and located in an area that is not a driving surface, leading from the furthest row of parking spaces to the primary entrance of the principal building.
  - (2) Vehicles shall not overhang the pedestrian walkway(s).

- (3) Where the walkway(s) crosses a drive aisle, pedestrian walkway(s) shall be identified by a change in color, material, surface texture, or grade elevation from surrounding driving surfaces.
- (4) One (1) pedestrian walkway meeting these standards shall be provided for each one hundred (100) parking spaces provided on site or part thereof, after the first one hundred (100) parking spaces.

#### 15. Parking Garages

The following standards shall apply to all above-ground parking garages except those located in the FB zones subject to 21A.27.030.C.4, whether freestanding or incorporated into a building:

- a. Each façade or a parking garage adjacent to a public street or public space shall have an external skin designed to conceal the view of all parked cars. Examples include heavy gauge metal screen, precast concrete panels, live green or landscaped walls, laminated or safety glass, or decorative photovoltaic panels.
- b. No horizontal length of the parking garage façade shall extend longer than 40 feet without the inclusion of architectural elements such as decorative grillwork, louvers, translucent screens, alternating building materials, and other external features to avoid visual monotony. Facade elements shall align with parking levels.
- c. Internal circulation shall allow parking surfaces to be level (without any slope) along each parking garage facade adjacent to a public street or public space. All ramps between levels shall be located along building facades that are not adjacent to a public street or public space, or shall be located internally so that they are not visible from adjacent public streets or public spaces.
- d. The location of elevators and stairs shall be highlighted through the use of architectural features or changes in façade colors, textures, or materials so that visitors can easily identify these entry points.
- e. Interior parking garage lighting shall not produce glaring sources toward adjacent properties while providing safe and adequate lighting levels. The use of sensor dimmable LEDs and white stained ceilings are recommended to control light levels on-site while improving energy efficiency.
- f. In the Urban Center Context and Transit Context areas, the street-level facades of all parking garages shall be designed to meet applicable building code standards for habitable space to allow at least one (1) permitted or conditional use, other than parking, to be located where the parking garage is located.
- g. Vent and fan locations shall not be located on parking garage facades facing public streets or public spaces, or adjacent to residential uses, to the greatest extent practicable.

#### 16. Tandem Parking

Where more than one (1) parking space is required to be provided for a residential dwelling unit, the parking spaces may be designed as tandem parking spaces, provided that:

- a. No more than two (2) required spaces may be included in the tandem parking layout; and
- b. Each set of two (2) tandem parking spaces shall be designated for a specific residential unit.

#### 17. Cross-Access between Adjacent Uses

The Transportation Director may require that access to one or more lots be through shared access points or cross-access through adjacent parcels when the Transportation Director determines that individual access to abutting parcels or limited distance between access points will create traffic safety hazards due to traffic levels on adjacent streets or nearby intersections. Such a determination shall be consistent with requirements of state law regarding property access from public streets. Required cross-access agreements shall be recorded with the Salt Lake County Recorder's Office.

#### **B.** Zone Specific Location and Design Standards

#### 1. D-1, D-3, D-4, and G-MU Zoning Districts

The following regulations shall apply to surface or above-ground parking facilities. No special design and setback restrictions shall apply to below-ground parking facilities.

#### a. Block Corner Areas

- Within the D-1 zoning district, above-ground parking facilities located within the block corner areas and on Main Street, shall be located behind principal buildings and;
  - a. All above-ground parking facilities that front a street shall contain uses other than parking along the entire length of the building façade and along all stories or levels of the building.
  - b. Vehicle access to parking shall be located to the side of the building or as far from the street corner as possible unless further restricted by this Title.
- (2) Within the D-3, D-4, or G-MU zoning districts, above-ground parking facilities shall be located behind principal buildings, or at least seventy-five feet (75') from front and corner side lot lines, and shall be landscaped to minimize visual impacts.

#### b. Mid-Block Areas

- (1) Within the D-1 zoning district, above-ground parking facilities shall be located behind the front line of principal buildings or shall be located at least seventy-five feet (75') from front and corner side lot lines;
  - a. Parking lots proposed as a principal use to facilitate a building demolition are prohibited.
- (2) Within the D-3, D-4, or G-MU zoning districts, parking facilities shall be located behind principal buildings, or at least thirty feet (30') from front and corner side lot lines.
- (3) Parking garages shall meet the following:
  - a. Retail goods/service establishments, offices and/or restaurants shall be provided on the first floor adjacent to the front or corner side lot line. The

facades of such first floors shall be compatible and consistent with the associated retail or office portion of the building and other retail uses in the area.

b. Levels of parking above the first level facing the front or corner side lot line shall have floors and/or facades that are horizontal, not sloped.

#### c. Landscape Requirements

Surface parking lots, where allowed shall have a minimum landscaped setback of fifteen feet (15') and shall meet interior parking lot landscaping requirements as outlined in Chapter 21A.48: *Landscaping and Buffers*.

#### 2. TSA Zoning District

New uses and development or redevelopment within the TSA zoning district shall comply with the following standards.

#### a. Surface Parking on Corner Properties

On corner properties, surface parking lots shall be located behind principal buildings or at least sixty feet (60') from the intersection of the front and corner side lot lines.

#### b. Surface Parking in the Core Area

Surface parking lots in the core area are required to be located behind or to the side of the principal building.

#### (1) When located to the side of a building, the parking lot shall be:

- (a) Set back a minimum of thirty feet (30') from a property line adjacent to a public street. The area between the parking lot and the property line adjacent to a public street shall be landscaped or activated with outdoor dining, plazas, or similar features;
- (b) Screened with a landscaped hedge or wall that is at least thirty-six inches (36") above grade and no taller than forty-two inches (42") above grade. Landscaping berms are not permitted; and
- (c) No wider than what is required for two (2) rows of parking and one (1) drive aisle as provided in the Off-Street Parking Standards Manual.
- (2) Unless a second driveway is necessary to comply with the fire code, a maximum of one (1) driveway and drive aisle shall be permitted per street frontage. The access point shall be located a minimum of one hundred feet (100') from the intersection of the front and corner side lot lines. If the front or corner side lot line is less than one hundred feet (100') in length, then the edge of the drive approach shall be located within twenty feet (20') of the side or rear property line.

#### c. Surface Parking In the Transition Area

(1) Surface parking lots in the transition area are required to be located behind the principal building or to the side of a principal building.

#### (2) When located to the side of a principal building, the parking lot shall be:

(a) Set back so that no portion of the parking area (other than the driveway) shall be closer to the street than the front wall setback of the building. In cases where the front wall of the building is located within five feet (5') of a property line adjacent

to a street, the parking lot shall be set back a minimum of eight feet (8'). The space between the parking lot and the property line adjacent to a street shall be landscaped or activated with outdoor dining, plazas, or similar features; and

(b) Screened with a landscaped hedge or wall that is at least thirty-six inches (36") above grade and no taller than forty-two inches (42") above grade. Landscaped berms are not permitted.

#### **C.** Recreational Vehicle Parking

#### 1. Generally

- a. Recreational vehicle parking spaces shall be in addition to, and not in lieu of, required off street vehicle parking spaces.
- b. Recreational vehicles shall not be used for storage of goods, materials, or equipment other than those that are customarily associated with the recreational vehicle.
- c. All recreational vehicles shall be stored in a safe and secure manner. Any tie downs, tarpaulins, or ropes shall be secured from flapping in windy conditions.
- d. Recreational vehicles shall not be occupied as a dwelling while parked on the property.
- e. Recreational vehicle parking is permitted in any enclosed structure conforming to building code and zoning requirements for the zoning district in which it is located.
- f. Recreational vehicle parking outside of an approved enclosed structure shall be permitted for each residence and shall be limited to one motor home or travel trailer and a total of two (2) recreational vehicles of any type.
- g. Recreational vehicle parking outside of an enclosed structure shall comply with the standards in this section.

#### 2. Front Yard Parking

Recreational vehicle parking is prohibited in any required or provided front yard.

#### 3. Rear Yard Parking

Recreational vehicles may be parked in the rear yard when they are on a hard surfaced pad compliant with surfacing standards in the Off-Street Parking Standards Manual and with access provided by either a hard surfaced driveway, hard surfaced drive strips or an access drive constructed of turf block materials with an irrigation system.

#### 4. Side Yard Parking

Recreational vehicle parking in side yards shall be allowed only when topographical factors, the existence of mature trees, or the existence of properly permitted and constructed structures prohibit access to the rear yard. The existence of a fence or other structure that is not part of a building shall not constitute a lack of rear yard access. Any recreational vehicle parking area in a side yard shall:

- a. Be on a hard surface compliant with the Off-Street Parking Standards Manual;
- b. Be accessed via a driveway compliant with driveway standards of this chapter;
- c. Not obstruct access to other required parking for the use.

# 21A.44.070 Off Street Loading Areas

#### A. Number and Size of Loading Areas Required

- Unless otherwise specified, a required off street loading berth shall be at least ten feet (10') in width by at least thirty-five feet (35') in length for short berths, and twelve feet (12') in width by at least fifty feet (50') in length for long berths, exclusive of aisle and maneuvering space. Maneuvering aprons of appropriate width and orientation shall be provided and shall be subject to approval by the Transportation Director.
- 2. All loading areas shall have a vertical clearance of at least fourteen feet (14').
- **3.** Off street loading facilities for new developments or for expansion of an existing development shall be provided at the rate specified for a particular use, or if multiple uses, at the rate of the uses combined, in Table 21A.44.070-A: *Off Street Loading Requirements*. Regardless of the combination of uses, all buildings with a gross floor area over 50,000 square feet shall have a minimum of 1 short berth.

| Table 21A.44.070-A: Off Street Loading Requirements |   |                                   |  |  |
|---|---|-----------------------------------|--|--|
| Use   | Gross Floor Area<br>(Square Feet)                         | Number and Size of<br>Berths      |  |  |
| Hotels, Institutions, and Institutional Living      | 50,000 - 100,000<br>Each additional 100,000               | 1 short<br>1 short                |  |  |
| Office/Commercial                                   | 50,000 - 100,000<br>Each additional 100,000 up to 500,000 | 1 short<br>1 short                |  |  |
| Retail  | 50,000 - 100,000<br>Each additional 100,000               | 1 long<br>1 long                  |  |  |
| Industrial  | 25,001 - 50,000<br>50,001 - 100,000                       | 1 long<br>2 long                  |  |  |
|   | Each additional 100,000                                   | 1 long                            |  |  |
|   | # of Dwelling Units<br>(Per Building)                     | Number and Size of<br>Berths      |  |  |
| Multi- Family Residential <sup>86</sup>             | 40-150  | 1 short                           |  |  |
|   | 151-300<br>Greater than 300                               | 2 short<br>1 additional short per |  |  |
|   |   | 200 units                         |  |  |

#### **B.** Location and Design of Loading Areas

- 1. All required loading berths shall be located on the same development site as the use(s) served.
- No loading berth shall be located within thirty feet (30') of the nearest point of intersection of any two (2) streets.
- 3. No loading berth shall be located in a required front yard.
- **4.** Each required loading berth shall be located and designed to:

- a. Allow all required vehicle maneuvering and backing movements on-site;
- b. Minimize conflicts with pedestrian, bicycle, and traffic movement or encroachments into any pedestrian walkway, bicycle lane, public right-of-way, and fire lane; and
- c. Avoid the need to back into a public street while leaving the site to the maximum extent practicable, as determined by the Planning Director and the Transportation Director.
- **5.** Landscaping and screening of all loading berths shall be provided to comply with the requirements of Chapter 21A.48: *Landscaping and Buffers*.
- **6.** Where a loading berth is illuminated, the light source shall be shielded so that the light source is not directly visible from any abutting property or abutting private or public street.
- **7.** All signs in loading areas shall comply with Chapter 21A.46: *Signs*, and applicable provisions of the Manual on Uniform Traffic Control Devices.
- **8.** All required loading berths shall comply with the surfacing standards of the Off-Street Parking Standards Manual.

## 21A.44.080 Drive-Through Facilities and Vehicle Stacking Areas

#### **A.** Number of Stacking Spaces Required

The following standards apply for all uses with vehicle stacking and/or drive-through facilities.

**1.** All uses with drive-through facilities shall provide the minimum number of on-site stacking spaces indicated in Table 21A.44.080-A: *Required Vehicle Stacking Spaces*.

| Table 21A.44.080-A: Required Vehicle Stacking Spaces |   |   |  |  |  |  |
|--|---|---|--|--|--|--|
|  | General Neighborhood<br>Context Center Context                |   | Urban Center<br>Context                  | Transit<br>Context                             |  |  |
| Use  | All zoning districts<br>not listed in another<br>context area | RB, SNB, CB, CN,<br>CSHBD2, R-MU-35,<br>R-MU-45, SR-3,<br>FB-UN1, FB-SE | D-2, D-3, MU, R-<br>MU, TSA-T,<br>CSHBD1 | D-1, D-4, G-MU,<br>TSA-C, UI, FB-UN2,<br>FB-SC |  |  |
| Car Wash, Self-Service                               | 3 spaces pe   | r bay or stall  | 2 spaces per bay or stall                |  |  |  |
| Car Wash, Automated                                  | 4 spaces pe   | r lane or stall   | 3 spaces per lane or stall               |  |  |  |
| Food and Beverage Service Uses                       | 5 spaces per service lane 4 spaces per service lan            |   | er service lane                          |  |  |  |
| Other Uses   | 3 spaces pe   | 3 spaces per service lane 3 spaces per service lane                     |  |  |  |  |

#### **B.** Location and Design of Drive-Through Facilities

- 1. In zoning districts where uses with drive-through facilities are allowed and where no front or corner side yard setback is required, the drive-through lanes shall not be located between the front or corner side lot line and any walls of the principal building.
- **2.** Drive-through lanes shall be arranged to avoid conflicts with site access points, access to parking or loading spaces, and internal circulation routes, to the maximum extent practicable.

- **3.** In the General Context zoning districts, a by-pass lane, driveway, or other circulation area around a drive-through facility stacking lane shall be provided for all uses other than automated car washes. financial institutions and restaurant/retail uses.
- **4.** All required stacking spaces shall measure nine (9) feet by twenty (20) feet and shall be counted from the point of service, or final service window.
- 5. Air quality: Drive through facilities shall post idle-free signs pursuant to Chapter 12.58 of the city code.
- **6.** When a drive through use adjoins any residential use or any residential zoning district, a minimum six foot (6') high masonry wall shall be erected and maintained along such property line.
- **7.** Drive through facility will not result in adverse impacts upon the vicinity after giving consideration to the hours of operation, noise and light generation, traffic circulation, and the site plan.

### 21A.44.090 Modifications to Parking Areas

Applicants requesting development permits or approvals may request adjustments to the standards and requirements in this Chapter 21A.44: *Off Street Parking, Mobility, and Loading,* and the City may approve adjustments to those standards, as described below.

#### A. Administrative Modifications

The Planning Director or Transportation Director may approve the following types of modifications without requiring approval of a Special Exception, provided that the Director determines that the adjustment will not create adverse impacts on pedestrian, bicycle, or vehicle safety and that the adjustment is required to accommodate an unusual site feature (such as shape, topography, utilities, or access point constraints) and that the need for the adjustment has not been created by the actions of the applicant.

- Modification to dimensions or geometries of parking, loading, or stacking space, aisles, or maneuvering areas otherwise required by this chapter, other City regulations, or the Off-Street Parking Standards Manual; provided that those modifications are consistent with federal and state laws regarding persons with disabilities, including but not limited to the Americans with Disabilities Act.
- 2. Modifications to bicycle parking or loading berth location or design standards.

#### **B.** Special Exceptions

The following types of exceptions may be approved through the Special Exception process in section 21A.52.040, provided that the application meets the criteria for approval of a Special Exception in section 21A.52.060 in addition to the standards provided in this section.

#### 1. Exceptions Permitted

#### a. Front Yard Parking Exception

For any zoning district, if front yard parking is prohibited in Table 21A.44.060-A: *Parking Location and Setback Requirements*, it may be allowed if all of the following conditions are met:

- (1) The rear or side yards cannot be reasonably accessed by vehicles, specifically;
  - (a) Clearance for a driveway could not be provided in the side yard on either side of the building that is free from obstructions that cannot reasonably be avoided, such as utilities, window-wells, a specimen tree, a direct elevation change of three feet (3') or greater, or retaining walls three feet (3') high or greater; and
  - (b) There is not a right-of-way or alley adjacent to the property with established rights for access, where:
    - a. The travel distance to the property line is less than one hundred feet (100') from an improved street and the right-of-way or alley has at least a minimum twelve foot (12') clearance that is, or could be paved; or
    - b. The travel distance to the property line is more than one hundred feet (100') from an improved street and the right-of-way or alley has an existing minimum twelve foot (12') wide paved surface.
- (2) It is not feasible to build an attached garage that conforms to yard area and setback requirements;
- (3) Parking is limited to an area that is surfaced in compliance with the Off-Street Parking Standards Manual;
- (4) The parking area is limited to nine feet (9') wide by twenty feet (20') deep;
- (5) Vehicles using the parking area will not project across any sidewalk or into the public right-of-way; and
- (6) Parking is restricted to passenger vehicles only.

#### b. Vehicle and Equipment Storage Surfacing Exception

Vehicle and equipment storage without hard surfacing may be permitted in the CG, M-1, M-2 and El zoning districts provided that:

- (1) The lot is used for long-term vehicle storage, not for regular parking and/or maneuvering;
- (2) The vehicles or equipment stored are large and/or are built on tracks that could destroy normal hard surfacing;
- (3) The parking surface is compacted with six inches (6") of road base and other semihard material with long lasting dust control chemical applied annually;
- (4) A hard-surfaced cleaning station is installed to prevent tracking of mud and sand onto the public right-of-way; and
- (5) Any vehicles or equipment that contain oil are stored with pans, drains, or other means to ensure that any leaking oil will not enter the soil.

## 21A.44.100 Use and Maintenance

#### A. Use of Parking Areas

1. Except as otherwise provided in this section, required off street parking facilities provided for uses listed in Table 21A.44.040-A: *Minimum and Maximum Off Street* Parking shall be solely for the parking of automobiles or authorized temporary uses.

#### **B.** Maintenance

- 1. Space allocated to any off street loading berth or related access or maneuvering area shall not be used to satisfy the parking space requirements for any off street parking.
- Except in the M-1, M-2, CG, and D districts, no cleaning or maintenance of loading areas using motorized equipment may be performed between ten o'clock (10:00) P.M. and seven o'clock (7:00) A.M. each day, except for snow removal.

### 21A.44.110 Nonconforming Parking and Loading Facilities

Nonconforming parking and loading facilities shall be subject to the standards established in Chapter 21A.38: *Nonconforming Uses and Noncomplying Structures*, and the criteria established in this section.

#### A. Continuation of Nonconforming Parking and Loading Facilities

Any parking spaces, loading facilities, or access to public rights-of-way that were lawfully existing or created prior to the effective date of this Ordinance, but that have since become nonconforming with the provisions of this chapter through the actions of the City or any governmental entity, shall be allowed to continue, but any expansion of the use or structure, or change of use, after the adoption date of this Ordinance shall comply with the provisions of this Chapter 21A.44: *Off Street Parking, Mobility, and Loading.* 

#### **B.** Nonconformity Due to Governmental Acquisition

Where a lot, tract, or parcel is occupied by a lawful structure or use, and where the acquisition of right-of-way by eminent domain, dedication, or purchase by a City, county, state, or federal agency creates noncompliance of the parking, loading, or drive-through facilities with any requirement of this chapter, the parking, loading, or drive-through facility shall be deemed lawful and conforming. This designation shall apply only to noncompliance resulting directly from the acquisition of right-of-way.

#### C. Damage or Destruction

Reconstruction, reestablishment, or repair of any nonconforming parking, loading, or drive-through area involuntarily damaged or destroyed by fire, collapse, explosion or other natural cause is not required to comply with the standards of this chapter. The parking and loading facilities may be restored or continued as they existed prior to the damage or destruction, or in a manner that reduces any nonconformity that existed prior to the damage or destruction.

#### D. Legalization of Garages Converted to Residential Use

Garages attached to single-family and two-family residential structures converted to residential uses before April 12, 1995, and any associated front yard parking, may be legalized by complying with the following requirements:

1. The property owner shall obtain a building permit for all building modifications associated with converting the garage to residential use and the City shall inspect the conversion for substantial compliance with adopted life safety regulations.

- **2.** The driveway leading to the converted garage shall not be removed without replacing the same number of parking spaces (up to the minimum required by this chapter) in a location authorized by this chapter.
- **3.** Parking on the driveway in the front yard is restricted to passenger vehicles only.

# Definitions

#### AUTOMOBILE

A self-propelled vehicle with wheels that can legally operate within a public right-of-way. The term includes but is not limited to passenger cars, light trucks, and recreational vehicles.

#### **BIODETENTION**

A low impact development term also sometimes called a rain garden, biofilter or porous landscape detention that achieves on-site retention of stormwater through the use of vegetated depressions engineered to collect, store, and facilitate runoff infiltration.

#### CAR POOL

A group of two or more commuters, including the driver, who share the ride to and from work or other destination on a regularly scheduled basis.

#### CARSHARE<sup>129</sup>

A membership-based model of car use where people rent or borrow cars for short periods of time, often by the hour. Vehicles may be made available through private individuals, a property owner/manager, or commercial companies, but are managed through a facilitator.

#### **CHANGE OF USE**

The replacement of an existing use by a new use, or a change in the nature of an existing. A change of ownership, tenancy, name or management, or a change in product or service within the same use classification where the previous nature of the use, line of business, or other function is substantially unchanged is not a change of use. The conversion of existing residential units to condominiums is not a change of use.

#### **COMMERCIAL VEHICLE**

A vehicle <u>associated with a business</u> that exceeds one (1) ton capacity. This includes but is not limited to buses, dump trucks, stake body trucks, step vans, tow trucks and tractor trailers. Taxis and limousines shall also be considered commercial vehicles.

#### **DESIGN CAPACITY**

The maximum occupancy of a building or structure based on the Fire and/or Building Code, whichever allows occupancy by a larger group of people.

#### DEVELOPMENT

- <u>A.</u> The carrying out of any building activity, the making of any material change in the use or appearance of any structure or land, or the dividing of land into parcels by any person. The following activities or uses shall be taken for the purposes of these regulations to involve "development":
  - 1. The construction of any principal building or structure;
  - 2. Increase in the intensity of use of land, such as an increase in the number of dwelling units or an increase in nonresidential use intensity that requires additional parking;
  - 3. Alteration of a shore or bank of a pond, river, stream, lake or other waterway;
  - Commencement of drilling (except to obtain soil samples), the driving of piles, or excavation on a parcel of land;
  - 5. Demolition of a structure;
  - <u>6.</u> Clearing of land as an adjunct of construction, including clearing or removal of vegetation and including any significant disturbance of vegetation or soil manipulation; and

- 7. Deposit of refuse, solid or liquid waste, or fill on a parcel of land.
- <u>B.</u> The following operations or uses shall not be taken for the purpose of these regulations to involve "development":
  - 1. Work by a highway or road agency or railroad company for the maintenance of a road or railroad track, if the work is carried out on land within the boundaries of the right of way;
  - 2. Utility installations as stated in subsection 21A.02.050.B of this title;
  - 3. Landscaping for residential uses; and
  - <u>4.</u> Work involving the maintenance of existing landscaped areas and existing rights of way such as setbacks and other planting areas.

#### FLOOR AREA, GROSS<sup>138</sup>

- <u>A.</u> For determining size of establishment, the sum of the gross horizontal area of all floors of the building measured from the exterior face of the exterior walls or from the centerline of walls separating two (2) buildings. The floor area of a building shall include basement floor area, penthouses, attic space having headroom of seven feet (7') or more, interior balconies and mezzanines, enclosed porches, and floor area devoted to accessory uses. Space devoted to open air off street parking or loading shall not be included in floor area.
- <u>B.</u> The floor area of structures devoted to bulk storage of materials including, but not limited to, grain elevators and petroleum storage tanks, shall be determined on the basis of height in feet (i.e., 10 feet in height shall equal 1 floor).

#### FLOOR AREA, USABLE<sup>138</sup>

For determining off street parking and loading requirements, the sum of the gross horizontal areas of all floors of the building, as measured from the outside of the exterior walls, devoted to the principal use, including accessory storage areas located within selling or working space such as counters, racks, or closets, and any floor area devoted to retailing activities, to the production or processing of goods or to business or professional offices. Floor area for the purposes of measurement for off street parking spaces shall not include:

- A. Floor area devoted primarily to mechanical equipment or unfinished storage areas;
- <u>B.</u> Floor area devoted to off street parking or loading facilities, including aisles, ramps, and maneuvering space.

#### GARAGE

An accessory building or portion of a building designed or used for the storage of vehicles used by the occupants of the principle building.

#### **GARAGE, ATTACHED**

A garage that has a roof or wall of which fifty percent (50%) or more is attached to and in common with a principal building. An attached garage shall be considered part of the principal building and shall be subject to all yard requirements of the principal building.

#### HARD SURFACED<sup>138</sup>

A concrete, asphalt, brick, stone, turf block, or other surface approved by the City Engineer that is suitable for vehicle traffic.

#### **OFF STREET PARKING<sup>138</sup>**

A site or portion of a site devoted to the parking of automobiles in an area that is not a public or private street or other public right-of-way, including parking spaces, aisles, driveways, and associated landscaped areas.

#### **OFF-SITE<sup>138</sup>**

A lot that is separate from the lot on which the principal use is located.

#### **OUTDOOR DINING<sup>138</sup>**

A dining area with seats and/or table(s) located outdoors of a restaurant, brewpub, social club, tavern, market, deli, or other retail sales establishment that sells food and/or drinks, and which is either:

- A. Located entirely outside the walls of the building of the subject business, or
- B. Enclosed on two (2) sides or less by the walls of the building with or without a solid roof cover, or
- <u>C.</u> Enclosed on three (3) sides by the walls of the building without a solid roof cover.

#### PARKING GARAGE

A structure or part of a structure used primarily for the housing, parking, or storage of automobiles.

#### **PARKING LOT**

An area on the surface of the land used for the parking of more than four (4) automobiles. Areas designated for the display of new and used vehicles for sale are not included in this definition.

#### **PARKING, OFF-SITE**

An off-street parking area intended to serve one or more uses and that is located on a different parcel or lot than the use(s) it is intended to serve.

#### PARK AND RIDE LOT<sup>138</sup>

An area or structure intended to accommodate parked vehicles for the general public, where commuters park their vehicles and continue travel to another destination via public transit, carpool, vanpool, or bicycle. Parking lot may be shared with other uses or stand alone.

#### **PARKING, SHARED**

Joint use of a parking lot or area for more than one principal use.

#### PARKING SPACE<sup>138</sup>

Space within a parking area of certain dimensions as defined in Chapter 21A.44 of this title, exclusive of access drives, aisles, ramps, columns, for the storage of one vehicle.

#### **PARKING STUDY**

A study prepared by a licensed professional traffic engineer specifically addressing the parking demand generated by a use and which provides information necessary to determine whether proposed parking will have a material negative impact to adjacent or neighboring properties.

#### PARKING, TANDEM<sup>138</sup>

The in-line parking of one vehicle behind another in such a way that one parking space can only be accessed through another parking space.

#### PLANNING DIRECTOR<sup>144</sup>

The director of the Salt Lake City Planning Division, or his/her designee.

#### PRIMARY ENTRANCE

The entrance to a building, parcel, or development most used by the public for day-to-day ingress and egress.

#### STREET<sup>144</sup>

A vehicular way which may also serve for all or part of its width as a way for pedestrian traffic, whether called street, highway, thoroughfare, parkway, throughway, road, avenue, boulevard, lane, place, mall or otherwise designated.

#### VANPOOL

A group of seven (7) to fifteen (15) commuters, including the driver, who share the ride to and from work or other destination on a regularly scheduled basis.

#### VEHICLE<sup>138</sup>

A device by which any person or property may be transported upon a public highway except devices used exclusively upon stationary rails or tracks or exclusively moved by human power.

#### **VEHICLE, ELECTRIC**

A device which is considered a vehicle that uses electricity as its primary source of power, such as a plugin electric vehicle or a plug-in hybrid electric vehicle. An electric vehicle does not include devices that are moved by human power.

#### VEHICLE, RECREATIONAL<sup>138</sup>

Any motorized vehicle and/or associated non-motorized equipment used for camping, traveling, boating, or other leisure activities including, but not limited to campers, boats, travel trailers, motor homes, snow mobiles, wave runners, and other vehicles designed for traveling on water (motorized and non-motorized). Trailers used for transporting this type of vehicle are also included within this definition.

# ATTACHMENT C: OFF-STREET PARKING MANUAL

# Salt Lake City // 2019 OFF-STREET PARKING STANDARDS MANUAL





VERSION 1.0 // NOV 2019

| 1. | OFF | STREET PARKING DIMENSIONS                                | 3  |
|----|-----|--|----|
|    | 1.1 | General Off Street Parking Dimensions                    | 3  |
|    | 1.2 | Drive Aisles   | 6  |
|    | 1.3 | Parallel Parking   | 7  |
|    | 1.4 | Parking Stalls Adjacent to Columns or Sidewalks          | 7  |
|    | 1.5 | ADA Parking  | 8  |
| 2. | DRI | VEWAY STANDARDS  | 9  |
|    | 2.1 | Maximum Driveway Slopes and Critical Angles              | 9  |
|    | 2.2 | Visually Clear Sight Zone Areas at Residential Driveways | 10 |
|    | 2.3 | Additional Parking Access Standards                      | 11 |
| 3. | SUF | RFACING STANDARDS  | 13 |
|    | 3.1 | Materials  | 13 |
| 4. | BIC | YCLE RACKS   | 16 |
|    | 4.1 | Location and Distribution                                | 16 |
|    | 4.2 | Preferred Bicycle Rack                                   | 17 |
|    | 4.3 | Bicycle Rack Parking Area Dimensions                     | 17 |
|    | 4.4 | Unpermitted Racks  | 18 |
|    | 4.5 | Bicycle Parking Area Outline                             | 18 |
|    | 4.6 | Covered Bicycle Racks                                    | 19 |
|    | 4.7 | Custom Rack Designs                                      | 19 |
|    | 4.8 | Racks on Public Property                                 | 19 |

The standards of this manual can change, visit our website to ensure latest version of the manual.

Version 1.0 // NOV 2019

slc.gov/page - TBD

# **1.1 GENERAL OFF STREET PARKING DIMENSIONS**

- 1.1.1 All off-street parking designs shall conform to the accompanying standards and be approved by the Transportation Director or his/her designee.<sup>1</sup>
- 1.1.2 The dimensions for parking spaces and associated aisles are established by the Transportation Division and are set forth in Table 1 of this manual.<sup>2</sup>
- 1.1.3 Stalls shall be striped to 80% of the vehicle projection to encourage pulling further into the stall.<sup>3</sup>
- 1.1.4 Substandard stalls shall not be allowed in new uses or developments even when they are not needed to meet parking requirements.

Designated compact car stalls shall not be allowed. The dimensions given in the policy are for a 'one size fits all' design. <sup>4</sup>

- 1.1.5 Requests for parking angles other than those shown on *Table* 1 of this manual may be approved by the city Transportation Director or his/her designee.<sup>5</sup>
- 1.1.6 If a public alley is used as a parking aisle additional space shall be required on the lot to provide the full width of aisle as required on *Table* 1 of this manual.<sup>6</sup>
- 1.1.7 Tandem parking is allowed for single-family dwellings, two-family dwellings or twin homes.<sup>7</sup>
- 1.1.8 The dimensions of parking spaces in a valet attended parking lot can be modified with approval of the Transportation Director or his/her designee.<sup>8</sup>
- 1.1.9 Parking spaces in an automated parking garage are exempt from the off-street parking dimensions found in this *Table* 1 provided the design of the automated parking garage has been approved by the Transportation Director or his/her designee. <sup>9</sup>

<sup>1</sup> From SLC Engineering Standards – Section F1.c2.

<sup>2</sup> From current 21A.44.020.E(1).

<sup>3</sup> From SLC Engineering Standards – Section F1.c2.

<sup>4</sup> From SLC Engineering Standards – Section F1.c2.

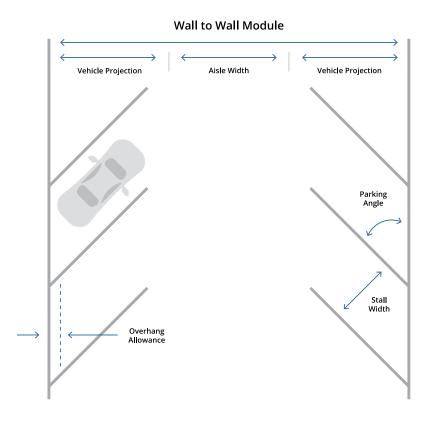
<sup>5</sup> From current 21A.44.020.E(2)(B). Revised to reflect staff's redline edits.

<sup>6</sup> From current 21A.44.020.E(2)(C). Revised to reflect staff's redline edits.

<sup>7</sup> New provision to reflect staff's redline edits

<sup>8</sup> From current 21A.44.020.E(2)(D).

<sup>9</sup> From current 21A.44.020.E(2)(E).



#### Table 1 // Off Street parking Dimensions <sup>10</sup>

| Parking<br>Angle | Stall<br>Width | Vehicle<br>Projection | Aisle<br>Width | Wall-to-Wall<br>Module Width | Interlock<br>Reduction | Overhang<br>Allowance |
|------------------|----------------|-----------------------|----------------|------------------------------|------------------------|-----------------------|
| 0                | 22′0″          | 8′3″                  | 12′8″          | 29'2"                        | 0'0"                   | 2′0″                  |
| 45               | 8'3"           | 16'10"                | 14'11"         | 48'7"                        | 2'3"                   | 2′0″                  |
| 50               | 8'3"           | 17'5"                 | 15'6"          | 50'4"                        | 2′0″                   | 2′0″                  |
| 55               | 8'3"           | 17'11″                | 16′2″          | 52'0"                        | 1'10"                  | 2′1″                  |
| 60               | 8'3"           | 18'3"                 | 16'10"         | 53'4"                        | 1′7″                   | 2'2"                  |
| 65               | 8'3"           | 18'6"                 | 17'9"          | 54'9"                        | 1′4″                   | 2'3"                  |
| 70               | 8'3"           | 18'7"                 | 18′7″          | 55'9"                        | 1′1″                   | 2'4"                  |
| 75               | 8'3"           | 18'6"                 | 20'1"          | 57'1″                        | 0'10"                  | 2′5″                  |
| 90               | 8'3"           | 17'6"                 | 24'10"         | 59'10"                       | 0′0″                   | 2'6"                  |

<sup>10</sup> Multiple adjustments have been suggested by staff to simplify the table so that it is more intuitive for the audience. Future adjustments to the table will be considered and made by the Transportation Department as part of future updates to the Off-Street Parking Standards Manual.

#### Table 1 // Continued

| Parking<br>Angle | Stall<br>Width | Vehicle<br>Projection | Aisle<br>Width | Wall-to-Wall<br>Module Width | Interlock<br>Reduction | Overhang<br>Allowance |
|------------------|----------------|-----------------------|----------------|------------------------------|------------------------|-----------------------|
| 0                | 22'0"          | 8'6"                  | 11'11"         | 28'11"                       | 0'0"                   | 2′0″                  |
| 45               | 8'6"           | 16'10"                | 14′2″          | 47'10"                       | 2′3″                   | 2′0″                  |
| 50               | 8'6"           | 17'5″                 | 14'9"          | 49'7"                        | 2′0″                   | 2′0″                  |
| 55               | 8'6"           | 17'11"                | 15′5″          | 51′3″                        | 1'10"                  | 2′1″                  |
| 60               | 8'6"           | 18'3"                 | 16′1″          | 52'7"                        | 1′7″                   | 2'2"                  |
| 65               | 8'6"           | 18'6"                 | 17'0"          | 54'0"                        | 1′4″                   | 2′3″                  |
| 70               | 8'6"           | 18'7"                 | 17'10"         | 55'0"                        | 1′1″                   | 2'4"                  |
| 75               | 8'6"           | 18'6"                 | 19'4"          | 56'4"                        | 0'10"                  | 2′5″                  |
| 90               | 8'6"           | 17'6″                 | 24'1"          | 59'1"                        | 0'0"                   | 2'6"                  |
|                  |                | 1                     |                |                              |                        |                       |
| 0                | 22'0"          | 8'9"                  | 10'8"          | 28'2"                        | 0'0"                   | 2′0″                  |
| 45               | 8'9"           | 16'10"                | 13′5″          | 47'1"                        | 2'3"                   | 2′0″                  |
| 50               | 8'9"           | 17'5″                 | 14'0"          | 48'10"                       | 2′0″                   | 2′0″                  |
| 55               | 8'9"           | 17'11"                | 14'8"          | 50'6"                        | 1'10"                  | 2'1"                  |
| 60               | 8'9"           | 18'3"                 | 15′4″          | 51'10"                       | 1′7″                   | 2'2"                  |
| 65               | 8'9"           | 18'6"                 | 16′3″          | 53'3"                        | 1′4″                   | 2′3″                  |
| 70               | 8'9"           | 18'7"                 | 17'1"          | 54'3"                        | 1′1″                   | 2'4"                  |
| 75               | 8'9"           | 18'6"                 | 18'7"          | 55′7″                        | 0'10"                  | 2'5"                  |
| 90               | 8'9"           | 17'6″                 | 23'4"          | 58'4"                        | 0'0"                   | 2'6"                  |
|                  |                | 1                     |                |                              |                        |                       |
| 0                | 22'0"          | 9'0"                  | 9'5"           | 27′5″                        | 0'0"                   | 2′0″                  |
| 45               | 9'0"           | 16'10"                | 12'6"          | 46'4"                        | 2′3″                   | 2′0″                  |
| 50               | 9'0"           | 17'5"                 | 13′3″          | 48'1"                        | 2′0″                   | 2′0″                  |
| 55               | 9'0"           | 17'11"                | 13′11″         | 49'9"                        | 1'10"                  | 2'1"                  |
| 60               | 9'0"           | 18'3"                 | 14'7"          | 51'1"                        | 1′7″                   | 2'2"                  |
| 65               | 9'0"           | 18'6"                 | 15'6"          | 52'6"                        | 1′4″                   | 2'3"                  |
| 70               | 9'0"           | 18'7"                 | 16'4"          | 53'6"                        | 1′1″                   | 2'4"                  |
| 75               | 9'0"           | 18'6"                 | 17'10"         | 54'10"                       | 0'10"                  | 2'5"                  |
| 90               | 9'0"           | 17'6"                 | 22'7"          | 57'7"                        | 0'0"                   | 2'6"                  |

# **1.2 DRIVE AISLES**<sup>11</sup>

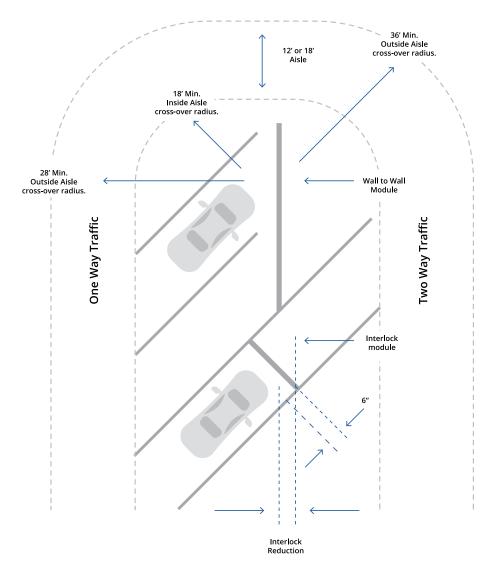
1.2.1 Maneuverability around the end of the aisles (aisle cross-overs) is dependent on the minimum acceptable turning radius of the vehicle.

For one-way traffic, the minimum inside radius is 18 feet and the minimum outside radius is 28 feet. For two-way traffic, the minimum inside radius is 18 feet and the minimum outside radius is 36 feet.

If perimeter parking is provided, then the cross-over aisle dimension shall be the greater of that required for access to the stall or that required for turning.

1.2.2 The width of the drive aisle shall be increased by one foot when no curb stops are provided.



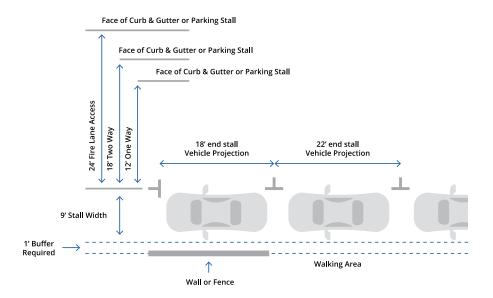


<sup>11</sup> From SLC Engineering Standards – Section F1.c2.

# **1.3 PARALLEL PARKING**<sup>12</sup>

1.3.1 Parallel parking spaces shall comply with the dimensional standards provided in *Figure 3: Parallel Parking Dimensional Standards*.

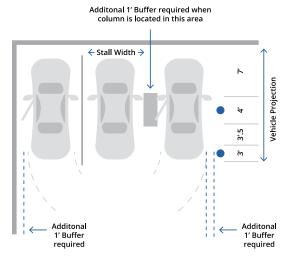
Figure 3 // Parallel Parking Dimensional Standards



# 1.4 PARKING STALLS ADJACENT TO COLUMNS OR SIDEWALKS <sup>13</sup>

1.4.1 The stall width for parking spaces located adjacent to walls or columns, where door opening is impacted, shall be one foot (1') wider to accommodate door opening clearance and vehicle maneuverability.

Figure 4 // Dimensional Standards for Parking Adjacent to Columns or Side Walls

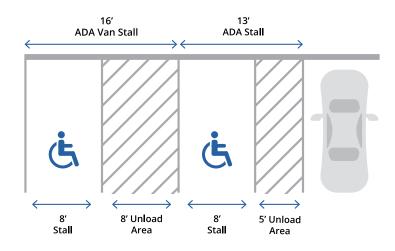


<sup>12</sup> From SLC Engineering Standards – Section F1.c2 and current 21A.44.020.E(2)(A). Modified to reflect staff's redline edits from previous staff comments. 13 From SLC Engineering Standards – Section F1.c2.

# **1.5 ADA PARKING**<sup>14</sup>

- 1.5.1 The first ADA (handicap) stall shall be van accessible, sixteen feet (16') wide (eight foot (8') stall and eight foot (8') unload area).
- 1.5.2 The standard ADA stalls after that shall be a minimum of thirteen feet (13') wide (eight foot (8') stall and five foot (5') unload area).
- 1.5.3 The number and design of accessible parking spaces shall be pursuant to the International Building Code (IBC) as adopted in the Salt Lake City Code and the Americans with Disabilities Act (ADA), as amended.

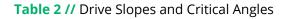
Figure 6 // ADA Parking



<sup>14</sup> From SLC Engineering Standards – Section F1.c2.

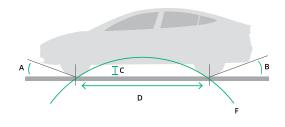
# 2.1 MAXIMUM DRIVEWAY SLOPES AND CRITICAL ANGLES 15

- 2.1.1 Driveways leaving a public right-of-way should not exceed a maximum slope of eight percent (8%) or (4.57°) from gutter to property line.
- 2.1.2 The slope should be transitioned beyond the property line no more than a maximum of sixteen percent (16%) or (9.09°) average grade to the parking pad.
- 2.1.3 Driveways cross-slopes of four percent (4%) to six percent (6%) or (2.3° to 3.4°) maximum.




| Driveway Slope and Angle Requirements | Stall Width   |  |  |
|---------------------------------------|---|--|--|
| A) Maximum approach angle             | 20.2° = 36.8%   |  |  |
| B) Maximum departure angle            | 9.2° = 16.2%  |  |  |
| C) Minimum running ground clearance   | 4.3″  |  |  |
| D) Design vehicle wheelbase           | 10.8' (Salt Lake City Design = 11')   |  |  |
| E) Maximum ramp breakover angle       | 8.2° (Salt Lake City Design = 10.5% (6°))   |  |  |
| F) Crest of curve arc                 | Design vehicle wheelbase ÷ Maximum ramp<br>breakover angle (Salt Lake City Design = 1.05) |  |  |

#### Figure 6 // Diagrammatic Legend for Table 2



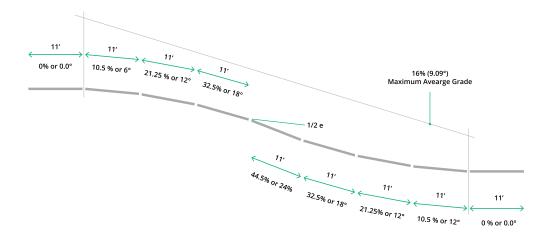
A) Maximum approach angleB) Maximum departure angle

C) Minimum running ground clearance



D) Design vehicle wheel baseE) Maximum ramp breakover angleF) Crest of curve arc

<sup>15</sup> From SLC Engineering Standards - Section E2.b1.



# 2.2 VISUALLY CLEAR SIGHT ZONE AREAS AT RESIDENTIAL DRIVEWAYS <sup>16</sup>

- 2.2.1 Bushes, trees, and other types of vegetation as well as walls and fences can visually block pedestrians, bicyclists, and cars from being seen by drivers entering the street from driveways. To provide the needed visibility for safety, vegetation should be kept trimmed within the clear sight zone areas on both sides of driveways as illustrated in *Figures 8 and 9*.
- 2.2.2 A clear sight zone area is achieved when vision is not blocked between thirty inches (30") and seven feet (7') above ground within a ten foot (10') by ten foot (10') triangle on both sides of the driveway and between the sidewalk and the street.
- 2.2.3 A new proposed driveway needs to provide a five foot (5') clearance in the park strip between the edge of driveway and edge of obstacle such as trees, poles and fire hydrants as illustrated in *Figure* 9.
- 2.2.4 When permitted by the zoning ordinance, a proposed retaining wall or fence located in the clear sight zone area as illustrated in *Figures 8 and 9*.

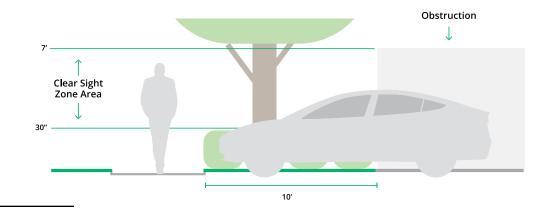
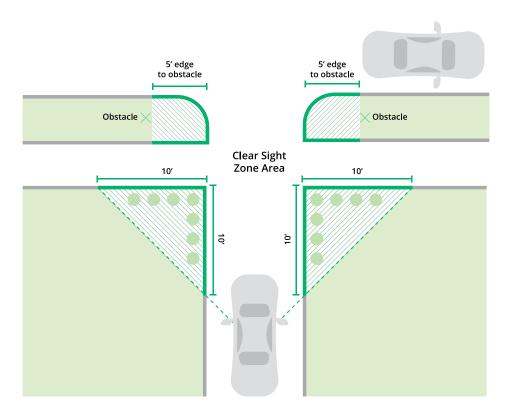


Figure 8 // Clear Sight Zone Perspective from Sidewalk

<sup>16</sup> From SLC Engineering Standards - Section E2.c2.

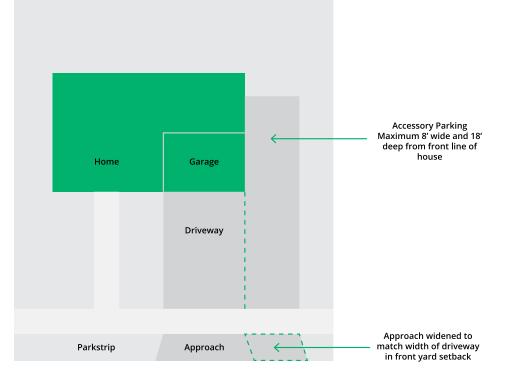


# 2.3 ADDITIONAL PARKING ACCESS STANDARDS 17

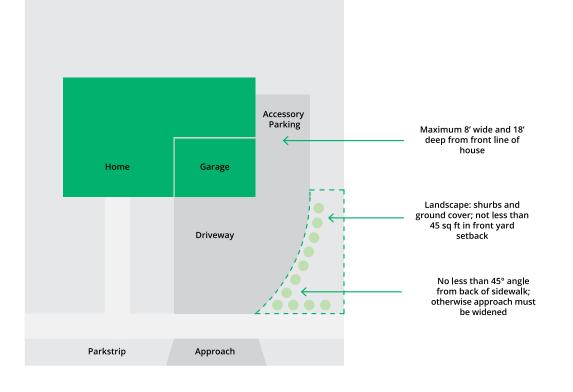
- 2.3.1 Access to additional parking shall be provided by either;
  - A. Widening the approach from the street to match the width of the new driveway provided all provisions for driveways from 21A.44.060.B.3.c can be met;
  - B. A driveway taper from the sidewalk at no less than a forty five degree (45°) angle with the remnant area in the front yard area landscaped with a minimum of shrubs and ground cover, provided that this option is not allowed if the remnant landscaped area is less than forty five (45) square feet or if curb, gutter and sidewalk are not present.

<sup>17</sup> Newly proposed section to clarify options for drive approaches to widened driveways.

#### Option A //



#### Option B //



Page 77

# 3.1 MATERIALS <sup>18</sup>

- 3.1.1 All driveways, parking areas or lots, and loading berths shall be improved and maintained as hard surface according to the following standards:
  - A. Materials used for driveway and parking areas for manufacturing, commercial or multi-family residential uses are limited to the following:
    - 1) Concrete: Minimum four inch (4") depth that covers the entire area used for access, maneuvering, and parking;
    - 2) Asphalt: Minimum two and one-half inch (2 <sup>1</sup>/<sub>2</sub>") depth that covers the entire area used for access, maneuvering, and parking; or
    - 3) Masonry or stone pavers rated for vehicle weight that cover the entire area used for access, maneuvering, and parking.
  - B. Materials used for driveway and parking areas for any single-family, two-family, or twin home uses are limited to the following:
    - 1) Concrete: Minimum four inch (4") depth that covers the entire area used for access, maneuvering, and parking;
    - 2) Asphalt: Minimum two and one-half inch (2 ½") depth that covers the entire area used for access, maneuvering, and parking; or
    - 3) Masonry or stone pavers rated for vehicle weight that cover the entire area used for access, maneuvering, and parking;
    - 4) Sod block

#### **Driveway Surface Materials //**

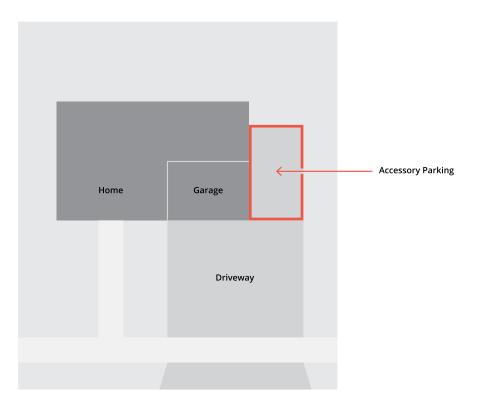


<sup>18</sup> Newly proposed standards related to acceptable hard surface materials, which are currently defined to "concrete, asphalt, brick, stone, turf block, or other surface approved by the City Engineer that is suitable for vehicle traffic"



- 3.1.2 Driveway and parking spaces for single-family, two-family, or twin home uses can be formed as a continuous pad or as drive strips designed to accommodate the wheels of the vehicle.
  - A. Each drive strip should be between sixteen inches (16") and twenty four inches (24") wide.
  - B. The interior space between the drive strips may be filled with ground cover, landscaping or gravel, but not dirt or road base.
- 3.1.3 Surface Materials for Recreational Vehicle Parking
  - A. The portion of the driveway providing access to the accessory parking area and the accessory parking area itself shall be constructed with:
    - 1) An approved hard surface material or drive strips as described in subsection 3.1.1 of this manual; or
    - 2) A gravel or crushed concrete surface, provided:
      - The gravel or crushed concrete is at least four inches (4") deep, compacted, and is sized between half inch (1/2") to one and one half inch (1 1/2").
      - A poured concrete or masonry border with a minimum four inch (4") width and four inch (4") depth is constructed on all exterior sides of the surface with masonry being limited to either brick, stone or precast concrete.
      - III) Road-base or other materials shall not be substituted for gravel or crushed concrete.
      - IV) The surface material is properly maintained, kept free of weeds or other vegetation and is kept fully contained within the allowed area.

#### **Recreational Vehicle Parking //**



#### **Alternative Surface Materials //**

#### **Border Materials //**



## 4.1 LOCATION AND DISTRIBUTION<sup>19</sup>

- 4.1.1 Except for multi-family uses that have provided a portion of their required bicycle parking spaces in an enclosed facility within a secure location, bicycle parking spaces, shall be:
  - A. Located on the same lot as the principal use;
  - B. Located within a principal building or located outside a principal building in a location(s) that is no more than fifty feet (50') from the primary entrance of each principal building, and that does not interfere with pedestrian access to any primary entrance of a building;
  - C. Distributed to serve all buildings if the development has multiple buildings on one or more lots; <sup>20</sup>
  - D. Racks should:
    - 1) Be visible from within the building.
    - 2) Be placed in parking garages only if the garage serves employees (not visitors) and is staffed. <sup>21</sup>
    - Be connected to the right-of-way, sidewalk or bicycle lane by a path that is clearly distinguished from the parking lot and drive lanes by color, materials, surface texture, or grade separation.<sup>22</sup>

<sup>19</sup> From current 21A.44.050.B(4). Requirements simplified to avoid subjective standards.

Did not carry forward design standards from 21A.44.050.B(5).

<sup>20</sup> Revised to require distribution to different buildings, but not different entrances of a principal building.

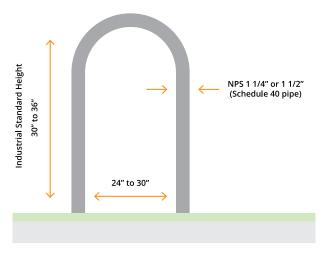
<sup>21</sup> From SLC Engineering Standards – Section F1.f2

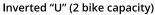
<sup>22</sup> From current 21A.44.050.B(4). Requirement simplified to avoid subjective standards.

### 4.2 PREFERRED BICYCLE RACK

- 4.2.1 Concrete Pier Foundations: On private property, rack feet may be submerged in concrete without hardware
- 4.2.2 Material: Galvanized, paint over galvanization, powder-coated, or stainless steel.

Figure 10 // Standard Dimensions for an Inverted "U" Rack





### 4.3 BICYCLE RACK PARKING AREA DIMENSIONS

4.3.1 Bicycle parking stall dimensions shall be provided as illustrated in *Figure 11: Bicycle Parking Area Dimensions*.

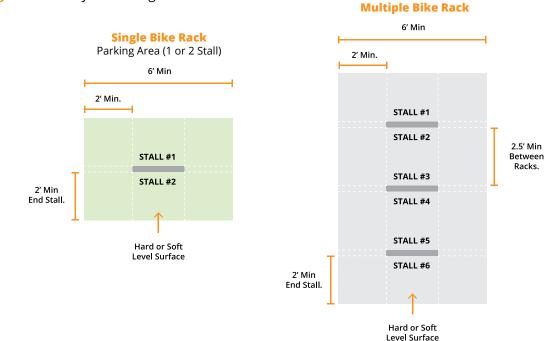



Figure 11 // Bicycle Parking Area Dimensions

### 4.4 UNPERMITTED RACKS

4.4.1 The following racks do not meet the bicycle parking standard and will not be permitted to meet the requirements of Salt Lake City's bicycle parking ordinance (Salt Lake City Code, Section 21A.44.080).

#### Figure 12 // Unpermitted Bicycle Racks



### 4.5 BICYCLE PARKING AREA OUTLINE

4.5.1 It is recommended that paint or pavers be used to outline the footprint and discourage intrusion of merchandise, motor vehicles, etc., into the bicycle parking area.



## 4.6 COVERED BICYCLE RACKS

4.6.1 It is recommended that bicycle racks be installed under an overhang or roof (pictured), with a seven foot (7') minimum overhead clearance. The roof should cover the entire bicycle area footprint.



### 4.7 CUSTOM RACK DESIGNS

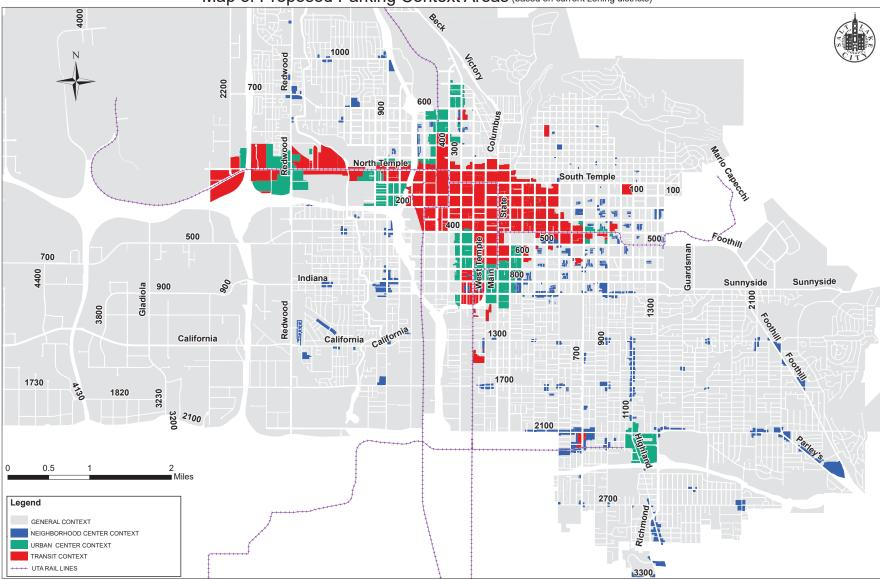
- 4.7.1 Bicycle racks shall be approved by the Transportation Division on a case-by-case basis and shall:
  - A. Support the bicycle frame at two contact points;
  - B. Meet specifications for materials and diameter provided in Section 4.1: Preferred Bicycle Rack; and
  - C. Enable the frame and one wheel to be secured with a U-lock.

### 4.8 RACKS ON PUBLIC PROPERTY

4.8.1 Bicycle racks located on public property (sidewalk, park strip, etc.) shall be approved by the SLC Transportation Division's Design Section and City Property Management (see Section F1.g1, "Rack Install on City Property").<sup>23</sup>

<sup>23</sup> STAFF: This information was not provided in the materials we received for the manual. If it is available, we can include those standards here and remove the reference.

## ATTACHMENT D: PARKING CONTEXT MAP



Map of Proposed Parking Context Areas (based on current zoning districts)

ATTACHMENT E: ANALYSIS OF STANDARDS As per section 21A.50.050, a decision to amend the text of this title or the zoning map by general amendment is a matter committed to the legislative discretion of the city council and is not controlled by any one standard.

| Factor  | Finding  | Rationale   |
|---|----------|---|
| 1. Whether a proposed<br>text amendment is<br>consistent with the<br>purposes, goals,<br>objectives, and policies<br>of the city as stated<br>through its various<br>adopted planning<br>documents; | Complies | As outlined above in the 'Key Considerations' section, the<br>proposed text amendments support multiple principles and<br>initiatives of Plan Salt Lake (2015).<br>In addition, the proposed amendments are consistent with<br>many of the goals and objectives of Salt Lake City's<br>Neighborhood Master Plans. A comprehensive list of those<br>goals can be found in Attachment F of this report.<br>Staff finds that the proposed text amendments are<br>consistent with City purposes, goals, and policies.   |
| 2. Whether a<br>proposed text<br>amendment<br>furthers the<br>specific purpose<br>statements of<br>the zoning<br>ordinance;   | Complies | The proposed text amendments advance the following<br>purposes and intents of the Zoning Ordinance:<br>to promote the health, safety, morals, convenience,<br>order, prosperity and welfare of the present and future<br>inhabitants of Salt Lake City, to implement the adopted<br>plans of the city<br>Specifically, the purposes are to:<br>A. Lessen congestion in the streets or roads:<br>By introducing four different parking contexts, the<br>proposed ordinance encourages more multi-modal<br>transportation solutions. Traditional development<br>patterns are encouraged through a reduction of<br>required surface parking, making areas more<br>walkable and conducive to mass transit.<br>In the Neighborhood Center context, parking<br>minimums were increased for restaurant and retail<br>uses. The intention is to reduce parking from spilling<br>into neighboring residential streets.<br>D. Classify land uses and distribute land development and<br>utilization;<br>The introduction of parking context areas would create<br>more specific classifications for parking as a land use and<br>allows for more efficient utilization of land for development.<br>The general reductions of minimum parking requirements<br>and revised parking alternatives are proposed to allow for |

| more remnant parcels or underutilized land to be redeveloped.  |
|--|
| E. Protect the tax base;   |
| The proposed standards encourage economic vitality by<br>reducing constraints for the reuse of existing buildings and<br>by lowering costs associated with installing parking that<br>would otherwise not be in line with market demand.   |
| F. Secure economy in governmental expenditures;  |
| Low, wide, suburban style development yields a very<br>inefficient use of a city's tax dollars by requiring a large<br>amount of service (road maintenance, snow removal, utility<br>lines) for a very small percentage of users. Surface parking<br>exasperates that inefficiency by spreading taxable entities<br>over a larger area. By reducing excessive surface parking,<br>the ordinance encourages tighter more traditional style<br>development especially in the Transit, Urban Center, and<br>Neighborhood Center context areas. That development<br>pattern is intended to encourage a more efficient use of<br>governmental expenditures. |
| Additionally, the proposed ordinance has been streamlined<br>in a way that is easier and less time consuming for City Staff<br>to administer and interpret, which is anticipated to result in<br>added governmental economy.   |
| <i>G.</i> Foster the city's industrial, business and residential development.  |
| The City's industrial areas are proposed within the General<br>parking context. Many of the minimum and maximum<br>parking requirements for common industrial and<br>manufacturing uses are proposed to be removed. The intent<br>is to allow the businesses to install parking according to<br>their needs, rather than by an imposed number. Our studies<br>show that most industrial businesses were required to<br>provide more parking than they needed. Businesses can be<br>more profitable by not spending money on parking that<br>would not be utilized.   |
| Within the Transit and Urban Center contexts, many of the<br>minimums and maximums parking requirements have<br>been reduced. This would allow for more residential infill<br>development and encourages use of alternative<br>transportations solutions such as car share or mass transit.  |

|   |          | Affordable housing has also been proposed with lower<br>parking requirements in effort to encourage additional<br>development.<br><i>H. Protect the environment.</i><br>The proposed amendments would foster increased mobility<br>choices and allow for a reduced dependency on the<br>automobile. They would reward development that chooses<br>to locate in areas that are better serviced by mass transit.<br>The standards are intended to encourage efficient<br>development that does not devote large expanses to surface<br>parking. These changes would help reduce impacts to air   |
|---|----------|--|
| 3. Whether a proposed<br>text amendment is<br>consistent with the<br>purposes and<br>provisions of any<br>applicable overlay<br>zoning districts which<br>may impose additional<br>standards; | Complies | quality and the environment.<br>The proposed parking standards are consistent with the<br>purposes of the zoning overlays in that they are context<br>based and therefore more tailored to the underlying<br>zoning and development patterns of a given area. The<br>lower proposed parking minimums and more flexible<br>shared parking standards would help protect properties<br>within the historic overlays that may be threatened by the<br>need to provide large amounts of parking.  |
| 4. The extent to which<br>a proposed text<br>amendment<br>implements best<br>current, professional<br>practices of urban<br>planning and design.  | Complies | Many of the elements of the proposed ordinance are<br>derived from the research and principles presented in<br><i>Parking Reform Made Easy</i> by Chuck Marohn and <i>The</i><br><i>High Cost of Free Parking</i> by Donald Shoup. These<br>principles are supported by data and observation collected<br>by Salt Lake City and Clarion Associates.<br>Additionally, the American Planning Association (APA),<br>Congress for New Urbanism (CNU), Urban Land Institute<br>(ULI), and planning advocacy groups such as Strong<br>Towns have all published numerous articles in support of<br>reducing or eliminating parking minimums, capping<br>maximums in certain situations, and general movement<br>towards market-based parking solutions. |
|   |          | The proposed text amendments implement best current<br>planning practices for off-street parking and establish a<br>framework for continued changes as the City continues to<br>grow.<br>In particular, the context-based parking approach,<br>modified minimum and maximums, and revised parking<br>alternatives would allow for more vibrant and walkable<br>urban spaces.   |

## ATTACHMENT F: MASTER PLAN COMPATABILITY

| Master Plan    | Principle or Initiative  | Additional Discussion   |
|----------------|--|---|
| PLAN SALT LAKE | <ul> <li>Guiding Principle #2: Growing responsibly while providing people with choices about where they live, how they live, and how they get around.</li> <li>Growth Initiative #3: promote infill and redevelopment of underutilized land.</li> <li>Transportation and Mobility initiative #4: reduce automobile dependency and single occupancy vehicle trips.</li> <li>Transportation and Mobility initiative #7: Encourage transit-oriented development</li> <li>Air Quality initiative #3: increase mode share for public transit, cycling, walking and carpooling.</li> <li>Air Quality initiative #4 Minimize impact of car emissions.</li> <li>Beautiful City initiative #5: support and encourage architecture, development, and infrastructure that is people focused and responds to its surrounding context and enhances the public realm.</li> <li>Preservation initiative #1: preserve and enhance neighborhood and district character</li> <li>Equity initiative #3: support policies that providing housing choices, including affordability, accessibility and aging in place.</li> <li>Economy initiative #2: support the growth of small businesses, entrepreneurship, and neighborhood business nodes.</li> </ul> | <ul> <li>The objectives of Plan<br/>Salt Lake were directly<br/>targeted with the<br/>proposed parking<br/>standards.</li> <li>The parking contexts,<br/>revised parking<br/>alternatives (including<br/>for affordable and<br/>senior housing), and<br/>the generally lower<br/>minimums and<br/>maximums would<br/>support the initiatives<br/>outlined in the plan.</li> </ul> |
| TRANSPORTATION | <ul> <li>Focus on Public Transit: Examples of TDM programs include limiting development of new parking spaces in congested areas.</li> <li>On-street parking could be eliminated to provide bicycle lanes.</li> <li>SLC will lower the max allowable parking requirements in the downtown area, in conjunction with implementation of trip reduction strategies.</li> <li>Residential neighborhoods will be protected from the negative impact of overflow parking from adjacent uses.</li> </ul>  | <ul> <li>On-street parking<br/>would no longer count<br/>toward required<br/>parking under the<br/>proposed provisions.</li> <li>The revised parking<br/>standards would help<br/>ensure appropriate<br/>parking is provided for<br/>each of the identified<br/>context areas of the<br/>City.</li> </ul>   |
| DOWNTOWN       | • Challenge #1: unrealized development potential.<br>Surface parking is a dominant land use, comprising 27%<br>of all developable land downtown.   | <ul> <li>Allowed surface<br/>parking would be<br/>greatly reduced in the</li> </ul>   |

|                             | <ul> <li>Vibrant and Active, Goal 3, initiative 3: On pedestrian oriented streets, active ground floor uses should be prioritized over parking uses. Structured parking should be designed to accommodate, where feasible, street level businesses and other active uses.</li> <li>Is Connected Goal 4, initiative #1; examine parking policy to ensure adequate parking is provided.</li> <li>Initiative #2: update zoning regulations to locate surface parking lots in appropriate locations.</li> <li>Granary District Initiatives, is vibrant and active: rethink and reclaim public rights of way and find creative solutions to enabling people to use more of the right of way, including median parking.</li> <li>Is prosperous: allow on-street parking to count towards parking requirements</li> <li>South State District Initiatives, is prosperous: allow on-street parking requirements.</li> </ul> | <ul> <li>downtown, however, structured parking would not include maximums.</li> <li>Although on-street parking would not count towards parking requirements, most of the downtown is part of the Transit or Urban Center parking context and would require very low or no minimum parking requirements.</li> </ul>                          |
|-----------------------------|--|---|
| AVENUES                     | Guidelines for either redevelopment or a new use of<br>existing structures: sufficient parking to meet realistic<br>needs must be provided on site without encroaching into<br>required yard   | • Parking for reuse of<br>existing structures is<br>proposed with updated<br>regulations and is more<br>market-based which<br>would help ensure that<br>businesses have the<br>flexibility to provide<br>parking according to<br>their needs.   |
| CAPITOL HILL                | <ul> <li>Ensure adequate community parking while mitigating adverse effects of parking that comes from outside the community.</li> <li>Develop a parking plan for Marmalade, Kimball, and West Capitol Hill which analyses various solutions including the following: Shared parking arrangements</li> <li>Cut back on parking</li> </ul>  | • The proposed parking<br>contexts ensure more<br>appropriate standards<br>that provide for the<br>needs of businesses and<br>help reduce parking<br>from spilling into the<br>neighborhoods.   |
| <b>CENTRAL</b><br>COMMUNITY | <ul> <li>Encourage commercial centers to minimize parking and traffic congestion impacts upon surrounding residential neighborhoods.</li> <li>Support shared parking facilities</li> <li>Encourage parking solutions to support commercial, neighborhood and transit-oriented development.</li> <li>Investigate the use of shared parking between day and evening land uses to encourage off-street parking.</li> <li>Develop transportation and parking policies that favor the use of mass transit and non-motorized transportation methods in order to help reduce cumulative air emissions.</li> <li>Commercial land uses: periodically evaluate municipal regulations to ensure zoning, business licensing and parking regulations do not hamper the success of small locally owned businesses.</li> </ul>  | <ul> <li>The proposed increased parking maximums for retail and restaurants will provide a path for developments to provide more parking on-site.</li> <li>The proposed provisions for shared parking and the introduction of context-based parking help favor the use of mass transit and non-motorized transportation methods.</li> </ul> |

| EAST BENCH            | <ul> <li>Institutional land uses: provide tools like residential parking or shared parking lots to help mitigate the effect of traffic and parking congestion caused by existing institutional land uses.</li> <li>Mitigate parking impacts on properties adjacent to neighborhood business districts.</li> </ul>   | • The proposed increases<br>to the parking<br>maximums for retail<br>and restaurants would<br>provide a path for<br>developments to<br>provide more parking<br>on-site.   |
|-----------------------|---|---|
| NORTHWEST             | Reduction in parking requirements should not be granted   | <ul> <li>The Northwest Master<br/>Plan is nearly 30 years<br/>old. The proposed<br/>chapter has fewer<br/>options for parking<br/>reductions but includes<br/>uses that are proposed<br/>to have no parking<br/>minimums and others<br/>that would qualify for<br/>reductions. This would<br/>be justified through the<br/>implementation of the<br/>goals and objectives<br/>listed in Plan Salt Lake,<br/>which is a much newer<br/>planning document<br/>that addresses current<br/>challenges facing Salt<br/>Lake City.</li> </ul> |
| NORTHWEST<br>QUADRANT | <ul> <li>Restrict runoff from parking lots flowing directly into<br/>natural areas, wetlands, and green corridors</li> <li>Minimize the size of parking lots</li> </ul>   | The proposed parking<br>requirements rely on<br>more market-based<br>parking counts that are<br>intended to result in a<br>reduction of excess<br>parking for some uses.  |
| SUGAR HOUSE           | <ul> <li>High Intensity Mixed Use policies: Improve all modes of mobility including street and trail networks, transit, pedestrian and bicycle movement opportunities, and off-street cooperative parking facilities.</li> <li>Multifamily housing needs to provide open space amenities, adequate off-street parking, etc.</li> <li>Incorporate adequate off-street parking into development with identified access, proper buffering and landscaping and encourage coordinated and structured parking</li> <li>Provide for coordinated and structured parking, with underground parking wherever possible.</li> <li>Flexibility in parking requirements may be an option in the future as light rail develops in the area. Shared parking and parking structures should be encouraged.</li> </ul> | <ul> <li>The introduction of the proposed parking contexts would require parking that is more sensitive to the unique situations within Sugar House.</li> <li>The revised shared parking standards and elimination on maximum parking provided within parking structures would help make it more economically feasible for businesses</li> </ul>  |

|          | <ul> <li>Transportation demand management techniques should<br/>be used within the business district.</li> <li>Encourage coordinated parking in the business district<br/>and around commercial nodes.</li> <li>Encourage structured and underground parking<br/>wherever feasible to minimize the impacts upon<br/>surrounding land uses and reduce the land area used.</li> <li>Require adequate parking for each development and<br/>flexibility on parking standards when served by other<br/>mobility options.</li> <li>A well-run and utilized transit system has many<br/>benefits, including a reduction in parking requirements</li> <li>Minimize cutbacks for on-street parking areas in order<br/>to maintain wider sidewalks and landscape areas.</li> <li>Locate parking lots behind buildings in every possible<br/>circumstance in order to encourage use of transit,<br/>facilitate pedestrian circulation and improve aesthetics</li> <li>Encourage coordinated or structured parking facilities<br/>with subsurface parking lots</li> <li>Encourage the implementation of shared parking<br/>agreements</li> <li>Evaluate the feasibility of reducing the parking<br/>requirements for new structures in the business district<br/>when coordinated with shared parking arrangements<br/>and alternatively mobility options</li> </ul> | <ul> <li>to build shared parking garages to serve an area as a regional parking amenity.</li> <li>The proposed elimination of some TDM allowances will help ensure that multifamily projects provide enough parking to meet their demand.</li> <li>The proposed parking alternatives are intended to encourage more practical alternatives than are currently allowed.</li> </ul> |
|----------|--|---|
| WESTSIDE | <ul> <li>Neighborhood nodes contain little parking as they are not normally major attractions for residents outside of the neighborhood.</li> <li>Office and businesses should be integrated with one another to take advantage of shared parking to make more efficient use of developable land.</li> <li>Glendale Plaza should have flexible parking.</li> <li>Parking should be required for all uses but located behind or to the side of buildings and shared parking should be encouraged to maximize developable space.</li> <li>Redwood Rd section: residential development should be encouraged via parking reductions and other incentives.</li> </ul>   | • These objectives are<br>largely made possible<br>through the more<br>flexible provisions of<br>the proposed ordinance<br>and the proposed<br>revisions to the shared<br>parking section.  |

## ATTACHMENT G: PUBLIC PROCESS TIMELINE

| May 2017           | Planning staff developed and released a <i>Request for Proposal</i> to re-<br>write Chapter 21A.44, Off-street Parking, Mobility and Loading<br>Chapter of the zoning ordinance   |  |  |
|--------------------|---|--|--|
|                    | Clarion Associates submitted the lone response to the request   |  |  |
| June 2017          | Selection committee awarded contract to Clarion Associates.<br>Committee represented the following divisions/departments:<br>Planning, Transportation, Redevelopment Authority, and Housing<br>and Neighborhood Development |  |  |
| July 2017          | Contract finalized, and project kickoff meeting held with Clarion<br>Associates to discuss issues and goals   |  |  |
| September 2017     | Mayor initiates the petition PLNPCM2017-00753 regarding Chapter 21A.44 amendment  |  |  |
|                    | City's Public Engagement Team conducts meeting with Clarion<br>Associates and identified business and developer stakeholders to<br>gather initial comments  |  |  |
|                    | Collected comments from Bicycle Advisory Board at monthly meeting   |  |  |
|                    | Internal meetings with the following divisions: Planning, Building Services, and Transportation divisions   |  |  |
| October 2017       | Planning Commission briefing  |  |  |
|                    | Business Advisory Board briefing  |  |  |
| November 2017      | Public survey conducted online with results given to Clarion<br>Associates for consideration  |  |  |
| December 2017      | Public open house held at Liberty Senior Center   |  |  |
| February 2018      | Draft chapter received from Clarion Associates  |  |  |
| March – April 2018 | Draft chapter circulated to city departments for review and comment   |  |  |
|                    | Department comments sent to Clarion for incorporation into a public draft   |  |  |
| May 2018           | Clarion provided first public draft and met with external steering group  |  |  |
| June – Dec 2018    | Project on hold due to changes in Planning staff, new project manager   |  |  |

| Feb – June 2019  | Planning staff re-started work on the project and began public<br>outreach with The Downtown Alliance and community council<br>presentations (Ballpark, Sugar House, ELPCO)   |  |  |
|------------------|---|--|--|
| May 2019         | Draft chapter published on city's website and emailed to more than 2,000 public contacts for review   |  |  |
| June – July 2019 | <ul> <li>Planning staff conducted six public open houses to acquire public input <ul> <li>Main library (2)</li> <li>Glendale library</li> <li>Partners in the Park evening event</li> <li>Sugar House fire station (2)</li> </ul> </li> </ul> |  |  |
| September 2019   | Planning staff held two work sessions with the Planning Commission<br>(September 11 and September 25)   |  |  |

## **ATTACHMENT H: PUBLIC COMMENTS**

#### Public Survey:

As part of this update process, an online community survey was made available in November of 2017. Respondents were given the opportunity to offer their opinions and thoughts about off-street parking in Salt Lake City. Six questions were asked with the intended purpose of using the results to help inform future changes to the City's Off-Street Parking Chapter. Over 700 people participated in the survey.

#### Common themes of the survey:

- Minimize spill-over parking into residential neighborhoods.
- All projects (regardless of size) should provide adequate parking to meet the anticipated demand.
- The market should have a larger role in controlling the amount of parking provided.
- Elevate the level of quality and design required for large parking lots.
- Empower City Staff to approve minor adjustments to parking requirements if specific and consistent criteria are met.

#### **Community Councils:**

All recognized community-based organizations were notified of the proposed text amendments at the beginning of the project and once the draft ordinance was available. Most opted to direct their residents to our project website or to attend one of the open houses. Staff did attend community council meetings with Sugar House, ELPCO, and Ballpark Community Councils. Primarily they wanted an overview of the proposed changes and then to focus on the specifics of the parking contexts within their council areas, including parking counts for common land uses. Additionally, most were interested in the changes to alternative parking options. Most were pleased to see that the Transportation Demand Management options being eliminated as they felt that the provision was not resulting in decreased parking demand. They were also interested to see what provisions were put in place to encourage shared parking arrangements. The delicate balance of providing enough parking within neighborhood centers, without destroying character or spilling into the neighborhoods was also discussed.

Focus Groups: Planning Staff met the following groups:

- Bicycle Advisory Board
- Business Advisory Board
- Downtown Alliance
- Developer Stakeholders

The groups provided feedback at the onset of the project and in response to the draft ordinance. Some of the themes that emerged from these meetings includes that they want an ordinance that:

- Is clear and predictable
- Allows for more market driven parking counts
- Does not limit parking within parking garages
- Prioritizes alternative transportation methods where feasible

#### **Open Houses:**

One open house was held as a kick-off for the project. Once the draft ordinance was made available, Staff held an additional six open house events in different parts of the City and at different times of day. Staff presented a summary of the proposed ordinance, the parking context map, and information sheets on each of the parking contexts. Although attendance was generally low, nearly all that came expressed support of the proposed revisions. The feedback was nearly unanimously positive.

#### **Commission Briefings:**

The following points and recommendations were made during the most recent briefings with the Planning Commission where they were asked for their direct feedback on the proposed changes:

#### PC Briefing – September 2019

- Project scope, purpose, and general updates
- Public process updates and key take-aways
- Proposed alternatives to parking calculations
- Parking minimums for Cottage Developments
- Parking minimums for Multi-Family Developments in the General Context
- Parking reductions for development located near high-frequency bus stops

#### Planning Commission Notice of the public hearing for the proposal included:

- Agenda posted on the Planning Division and Utah Public Meeting Notice websites on Friday, December 20, 2019
- Newspaper notice ran on Saturday, December 28, 2019.

### ATTACHMENT I: CITY DEPARTMENT COMMENTS

Throughout the revision process, Planning Staff has worked closely with applicable City divisions/departments, including:

- Housing and Neighborhood Development
- Fire
- Building Department
- Engineering
- Public Utilities
- Attorney's Office
- Sustainability
- Police Department
- Transportation
- Zoning

Each department has provided feedback and suggested revisions which have been incorporated into the various drafts. The comments below represent any final comments for the proposed off-street parking ordinance:

**Housing and Neighborhood Development:** The section on affordable housing on page 23 (item D) covers all the groups of residents that HAND requested be included for consideration of parking requirement reductions. I'll look forward to seeing what the Planning Commission and Council move ahead with.

**Public Utilities:** Stormwater quality treatment is required for all off-street parking. Wherever possible low impact green infrastructure should be used. Interior landscape islands and park strips should be used for stormwater filtering and treatment. Best management practices for stormwater must be reviewed and approved by Salt Lake City Department of Public Utilities. Refer to the SLC Stormwater Master Plan, Storm Drainage Manual, and Green Infrastructure Toolbox for additional information.

#### **Transportation:**

- 1. In 21A.44.020A.3, Change of Use, a. The first paragraph refers to subsections b and c, but there is no subsection c. Also, the existing ordinance says that only the incremental increase in parking is to be added. Does this ordinance state the project must provide the entire minimum parking requirement?
- 2. Table 21A.44.040. I am not sure what a single-family cottage development is. Also, it seems to me that there should at least two spaces required for single family developments in the Neighborhood Center Context.
- 3. There are some boxes in the Table 21A.44.040-A that are blank.
- 4. In some parts of the Table 21A.44.040-A, the maximum allowance does not cover all of the contexts.
- 5. In Table 21A.44.040-A, the minimum parking requirement for restaurants is listed as 2 per 1,000 sf. This number could be boosted up to maybe 3 per 1,000 sf.

- 6. Retail Sales and Service. There is no minimum parking requirement for Photo finishing lab, Electronics repair shop, Furniture repair shop and Upholstery shop. This causes employees and customers to park on street. There should be a minimum parking requirement.
- 7. Bicycle parking. This section has been substantially changed. I will need to run this by our bicycle coordinator, Becka, for her input. It would be safe to leave this part of the existing ordinance as is.
- 8. Valet Parking Services. "Modifications to on-site parking spaces may occur on a one-to-one basis..." I'm not sure what this means.
- 9. Table 21A.44.060-A. In some of the boxes in the table, there is the letter "N". I'm assuming that this means "None". It is unclear.
- 10. Sight Distance Triangle. We may need to adjust other ordinances (21A.40.120.E and 21A.62.050, Illustration I) so as not to be redundant or conflicting.
- 11. There is no mention in the ordinance of parking ramps (slopes and maximum breakover points). There should be a referral to the Off-streets Parking Standards Manual.

#### Staff Discussion on Comments from Transportation:

Minor corrections were made to the draft ordinance based on comments 1, 3, 4, & 10. Modifications to the required parking counts as mentioned in comments 2, 5, & 6 were not made as these counts have already gone through the public process and have been presented to the Planning Commission in work sessions without requests to be modified. Staff provided the reviewer with explanations requested in comments 1, 2, 8, & 10. The bicycle standards (comment 7) have not been modified since the draft was last sent for department review in May. Planning staff is inclined to present them to the Planning Commission as presented in the proposed ordinance attached to this report.

**3. PLANNING COMMISSION C. Agenda/Minutes** Minutes approved January 22, 2020

#### SALT LAKE CITY PLANNING COMMISSION MEETING AGENDA In Room 326 of the City & County Building January 8, 2020 at 5:30 p.m. (The order of the items may change at the Commission's discretion)

FIELD TRIP - The field trip is scheduled to leave at 4:00 p.m.

<u>DINNER</u> - Dinner will be served to the Planning Commissioners and Staff at 5:00 p.m. in Room 126 of the City and County Building. During the dinner break, the Planning Commission may receive training on city planning related topics, including the role and function of the Planning Commission.

#### <u>PLANNING COMMISSION MEETING WILL BEGIN AT 5:30 PM IN ROOM 326</u> APPROVAL OF MINUTES FOR DECEMBER 11, 2019 REPORT OF THE CHAIR AND VICE CHAIR REPORT OF THE DIRECTOR

### PUBLIC HEARINGS

- 1. <u>Conditional Use for ADU 2651 S. Imperial Street</u> Andrea Palmer, representing the property owner and Modal Living, is requesting Conditional Use approval for a 432-square foot accessory dwelling unit (ADU) to be located to the back-northeast corner of the property at approximately at 2651 S. Imperial Street. The property zoned R-1/7,000 (Single-Family Residential), where ADUs must be processed as a conditional use. The property is located within District 7, represented by Amy Fowler. (Staff contact: Lauren Parisi at (801) 535-7226 or lauren.parisi@slcgov.com) Case number PLNPCM2019-00999
- 2. Zoning Map Amendment at approximately 1172 E Chandler Dr Bruce Baird, representing the property owner, is requesting a Zoning Map Amendment to rezone the property at the above listed address from OS Open Space to FR-3/12,000 Foothills Residential. The intent of the rezone is to match the zoning of the property to the east, which is under the same ownership, in order to allow residential accessory uses on the property after the two lots are combined. The subject property is located within Council District 3, represented by Chris Wharton. (Staff contact: Mayara Lima at (801) 535-7118 or mayara.lima@slcgov.com) Case number PLNPCM2019-00795
- 3. <u>Cleveland Court at approximately 1430 S 400 E</u> Cleveland Court LLC, property owner, is requesting approval from the City to develop a 7-unit rowhouse at the property located at approximately 1430 S 400 E. This project requires the following applications:
  - a. Master Plan Amendment The future land use map in the Central Community Master Plan designates the property as "Low Density Residential". The petitioner is requesting to amend the future land use map for the parcel to "Medium Density Residential". Case number PLNPCM2019-00189;
  - b. Zoning Map Amendment The property is currently zoned RMF-35 Moderate Density Multi-Family Residential, which would permit a 5-unit multifamily development on the lot. The petitioner is requesting to amend the zoning map designation to FB-UN1 Form

Based Urban Neighborhood. Form based districts are intended to focus primarily on form, scale, placement, and orientation of buildings rather than density. **Case number PLNPCM2019-00190;** 

**c.** Planned Development – The applicant is requesting modifications to the FB-UN1 building regulations allowing for reduced setbacks in front and rear yards and a reduced setback for an attached garage. **Case number PLNSUB2019-00934.** 

The subject property is located within City Council District 5, represented by Erin Mendenhall (Staff contact: Mayara Lima at (801) 535-7118 or mayara.lima@slcgov.com)

- 4. <u>Off-Street Parking Chapter Ordinance Revision</u> A public hearing will be held in regard to the proposed revisions to the off-street parking chapter of the zoning ordinance. The parking chapter determines how much parking is required for each land use, where the parking can be located, bicycle parking requirements, and other similar requirements. The proposed amendments seek to:
  - **a.** Update parking requirements to better reflect current market demand in the City based on community feedback, City master plans, and planning best practices;
  - **b.** Simplify confusing parking regulations that are difficult for property owners to understand and use significant staff resource to interpret and administer;
  - **c.** Address technical issues that have been identified through the day to day administration of the parking chapter;
  - **d.** Establish a framework that allows for a parking ordinance that can be responsive to the changing dynamics of Salt Lake City's development patterns.

(Staff contact: Eric Daems at (801) 535-7236 or eric.daems@slcgov.com) Case number PLNPCM2017-00753

The files for the above items are available in the Planning Division offices, room 406 of the City and County Building. Please contact the staff planner for information, Visit the Planning Division's website at www.slcgov.com /planning for copies of the Planning Commission agendas, staff reports, and minutes. Staff Reports will be posted the Friday prior to the meeting and minutes will be posted two days after they are ratified, which usually occurs at the next regularly scheduled meeting of the Planning Commission. Planning Commission Meetings may be watched live on SLCTV Channel 17; past meetings are recorded and archived and may be viewed at <u>www.slctv.com</u>. The City & County Building is an accessible facility. People with disabilities may make requests for reasonable accommodation, which may include alternate formats, interpreters, and other auxiliary aids and services. Please make requests at least two business days in advance. To make a request, please contact the Planning Office at 801-535-7757, or relay service 711.

#### SALT LAKE CITY PLANNING COMMISSION MEETING City & County Building 451 South State Street, Room 326, Salt Lake City, Utah Wednesday, January 8, 2020

A roll is being kept of all who attended the Planning Commission Meeting. The meeting was called to order at 5:35:06 PM. Audio recordings of the Planning Commission meetings are retained for a period of time.

Present for the Planning Commission meeting were: Chairperson Adrienne Bell, Vice Chairperson Brenda Scheer; Commissioners Maurine Bachman, Amy Barry, Carolynn Hoskins, Matt Lyon, Darin Mano, Andres Paredes, and Sara Urquhart. Commissioner Lee was excused.

Planning Staff members present at the meeting were Nick Norris, Planning Director; Paul Nielson, Attorney; Lauren Parisi, Principal Planner; Mayara Lima, Principal Planner; Eric Daems, Principal Planner; and Marlene Rankins, Administrative Secretary.

#### Field Trip

A field trip was held prior to the work session. Planning Commissioners present were: Maurine Bachman, Carolynn Hoskins, Brenda Scheer and Sara Urquhart. Staff members in attendance were Nick Norris, and Mayara Lima.

#### APPROVAL OF THE DECEMBER 11, 2019, MEETING MINUTES. <u>5:35:15 PM</u> MOTION <u>5:35:25 PM</u>

Commissioner Bachman moved to approve the minutes from December 11, 2019. Commissioner Scheer seconded the motion. Commissioners Paredes, Lyon, Barry, Hoskins, Bachman, Scheer and Mano voted "Aye". Commissioner Urquhart abstained from voting. The motion passed 7-1.

#### REPORT OF THE CHAIR AND VICE CHAIR 5:36:00 PM

Chairperson Bell informed the Commission that Weston Clark resigned from the Planning Commission due to his employment to the City.

Vice Chairperson Scheer stated she had nothing to report.

#### **REPORT OF THE DIRECTOR** <u>5:36:27 PM</u>

Nick Norris, Planning Director, provided the Commission with updates: First, being that the Third District Court issued their decision on the City vs. the State regarding the inland port and unfortunately the court granted the State summary judgement. Second, he informed the Commission that by City Ordinance, staff is required to do an annual report on ADU's and that it will be coming in the near future.

#### <u>5:39:51 PM</u>

<u>Conditional Use for ADU 2651 S. Imperial Street</u> - Andrea Palmer, representing the property owner and Modal Living, is requesting Conditional Use approval for a 432-square foot accessory dwelling unit (ADU) to be located to the back-northeast corner of the property at approximately

#### <u>7:45:08 PM</u>

<u>Off-Street Parking Chapter Ordinance Revision</u> - A public hearing was held in regard to the proposed revisions to the off-street parking chapter of the zoning ordinance. The parking chapter determines how much parking is required for each land use, where the parking can be located, bicycle parking requirements, and other similar requirements. The proposed amendments seek to:

- **a.** Update parking requirements to better reflect current market demand in the City based on community feedback, City master plans, and planning best practices;
- **b.** Simplify confusing parking regulations that are difficult for property owners to understand and use significant staff resource to interpret and administer;
- **c.** Address technical issues that have been identified through the day to day administration of the parking chapter;
- **d.** Establish a framework that allows for a parking ordinance that can be responsive to the changing dynamics of Salt Lake City's development patterns.

(Staff contact: Eric Daems at (801) 535-7236 or eric.daems@slcgov.com) Case number PLNPCM2017-00753

Eric Daems, Principal Planner, reviewed the petition as outlined in the Staff Report (located in the case file). He stated Staff recommended that the Planning Commission forward a positive recommendation to the City Council.

The Commission and Staff discussed the following:

- Whether the map will have to be periodically updated
- Clarification on schedule for parking study
- What the maximum of the general context zone is
- Whether reducing the parking would discourage neighborhood from accepting affordable housing
- Clarification if there is additional reductions for affordable housing besides this one
- Whether general contract includes the street parking in front of a property
- How this changes the accessory dwelling units
- Whether staff considered making modifications for number of bedrooms for units

#### PUBLIC HEARING 8:20:04 PM

Chairperson Bell opened the Public Hearing;

- Raised concern that several of the proposed parking minimums were too low. was please the proposal fulfills many master plan objectives and the proposed parking alternatives. was stated would like to see parking authority added to the revision.

- Stated the Sugar House business district should not be an example of urban context as some of the proposed parking minimums are too low.

– Requested the Commission not close the public hearing and believes there should be a lot more public comments and not to approve this until there is additional public outreach. Stated that parking minimums for some uses were too low.

- Stated why feels this project is still important. One is that the biggest obstacle to compatible infill is the need to store the cars. Secondly, the space required for storing cars reduces the potential density for housing. Third, developments thrive or fail based on the perceived availability of parking.

— Stated there is no public policy more damaging to the structure of cities than mandatory off-street parking limits and stated support of the ordinance change.

Seeing no one else wished to speak; Chairperson Bell closed the Public Hearing.

The Commission and Staff further discussed the following:

- Whether anything in the ordinance preclude the creation of parking authority in Sugar House or anywhere else in the City
- Clarification on public engagement process
- Additional detail on parking requirements
- Outreach steps that were taken for the business community and development community
- Clarification on future reviews of the ordinance
- Clarification on on-street parking

#### MOTION <u>8:47:05 PM</u>

Commissioner Lyon stated, based on the information in the staff report, the information presented, and the input received during the public hearing, I move that the Planning Commission recommends approval of the Ordinance Amendment petition for PLNPCM2017-00753 off-street parking, mobility, and loading with the condition listed in the staff report.

Commissioner Scheer seconded the motion. Commissioners Mano, Urquhart, Scheer, Bachman, Hoskins, Barry, Lyon, and Paredes voted "Aye". The motion passed unanimously.

The meeting adjourned at <u>8:48:18 PM</u>

**3. PLANNING COMMISSION** D. Staff Presentation Slides





## OFF-STREET PARKING, MOBILITY, AND LOADING

Zoning Ordinance: Chapter 21A.44

## Request & Background

Update regulations for off-street parking including:

Minimum/maximum parking requirements
 Permitted alternatives
 Parking lot design and dimensional standards



## Purpose:

- Create parking regulations that reflect market demand
- Reinforce Salt Lake City as a place for people, not cars
- Eliminate barriers to economic growth and affordable/sustainable housing
- Allow for flexibility
- Reduce auto dependency encourage alternatives
- Protect neighborhoods
- Minimize visual impacts of parking (surface and structured)
- Protect the environment ( air & water quality, reduce heat island)

## Chapter Updates

- Purpose statements
- Expansion or change of use
- Parking "contexts"
- Bike parking
- Parking alternatives
- Table for minimum and maximum parking
- Parking Standards Manual
- Consolidated standards from other chapters
- Grammatical and minor corrections throughout

# Parking Contexts

## **TRANSIT CONTEXT**

(e.g. Downtown, Gateway, North Temple and 400 South corridors, Central 9th)

- Highest density development
- Adjacent to mass-transit facilities
- · Lowest parking demand



APPLICABLE ZONING DISTRICTS: D-1, D-3, D-4, G-MU, TSA-C, UI, FB-UN2, FB-SC

## URBAN CENTER CONTEXT

(e.g. Sugar House, Marmalade, Downtown Adjacent, Guadalupe)

Higher density, pedestrian-scale development

APPLICABLE ZONING DISTRICTS: D-2, MU, R-MU, TSA-T, CSHBD1

- Increased development/mobility options
- Low/moderate parking demand



## NEIGHBORHOOD CENTER CONTEXT

(e.g. 9th & 9th, 1100 E Commercial Corridor, Foothill Village, 9th S & 900 W)

- Small/moderate-scale activity nodes
- Pedestrian-scale development & amenities
- Usually not well served by transit
- Most varied parking needs

APPLICABLE ZONING DISTRICTS: RB, SNB, CB, CN, CSHBD2, R-MU-35, R-MU-45, SR-3, FB-UN1, FB-SE



## **GENERAL CONTEXT**

(e.g. Redwood Rd., South State Street, Single-family Neighborhoods, Industrial Areas)

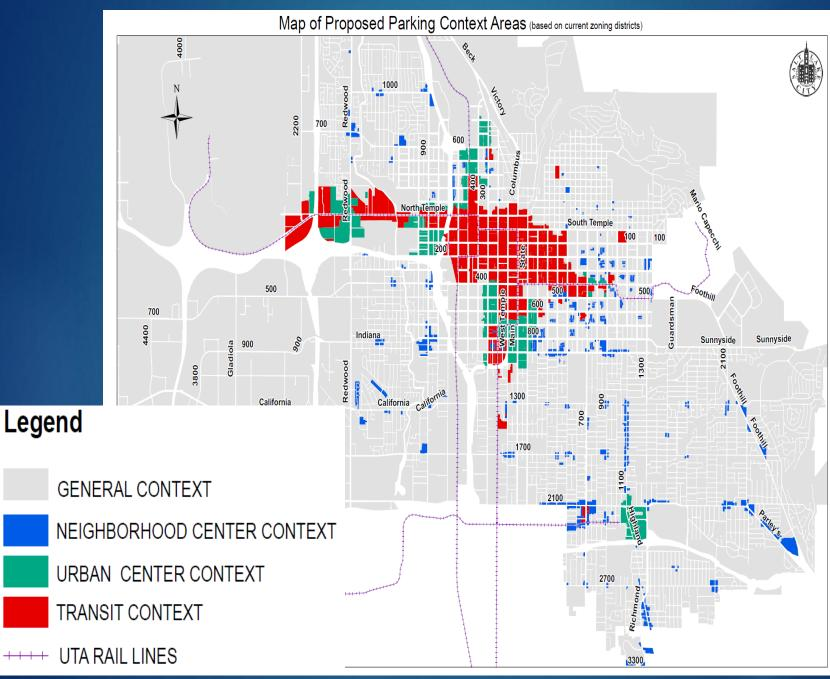
- Applies in all areas not defined in other contexts
- More auto-dependent and/or suburban in scale
- Fewest mass-transit options available
- Highest parking demand



APPLICABLE ZONING DISTRICTS: All areas not defined in other contexts

# Parking Contexts

++



## Standards Table

| Table 21A.44.040-A: Minimum and Maximum Off Street Parking         DU = dwelling unit       sq. ft. = square feet |   |   |   |   |  |
|---|---|---|---|---|--|
|   | Minimum Parking Requirement   |   |   |   |  |
| Land Use  | General<br>Context  | Neighborhood<br>Center Context                      | Urban Center<br>Context   | Transit<br>Context  | Maximum  |
|   | All zoning districts not<br>listed in another<br>context area                 | MU-35,<br>MU-35,<br>R-MU-45, SR-3,<br>FB-UN1, FB-SE | D-2, MU, TSA-T,<br>CSHBD1. CSHBD2   | D-1, D-3 D-4, G-MU<br>TSA-C, UI,<br>FB-UN2, FB-UN3, FB-<br>SC. R-MU | Parking Allowed  |
| Vehicle Stacking and Drive-Th   | -   |   |   |   |  |
| Outdoor Sale /Display/Leasing   | /Auction Areas: See 21  | IA.44.040A.7  | · · ·   |   | · · · · ·  |
| Residential Uses  |   |   |   |   |  |
| Household Living  |   |   |   |   |  |
| Artists' loft/studio  | 1.5 spaces<br>per DU  | 1 space<br>per DU                                   | 0.5 spaces<br>per DU  | No Minimum  | No Maximum   |
| Manufactured home   |   |   |   |   |  |
| Mobile home   | 2   |   |   |   |  |
| Single-family (attached)  | 2 spaces per DU   |   |   |   | All Contexts:<br>4 spaces, not<br>including  |
| Single-family (detached)  |   | 1 space (   | per DU  | No Minimum  |  |
| Single-family cottage<br>development building form  | 1 space per DU  | i space per Do                                      |   |   | recreational vehicle<br>parking spaces   |
| Twin home   | 2   |   |   |   |  |
| Two-family  | 2 spaces per DU   |   |   |   |  |
| Multi-family  | Studio and 1<br>bedrooms: 1 space<br>per DU, 2+ bedrooms<br>1.25 space per DU | Studio and 1+<br>bedrooms: 1 space<br>per DU        | Studio: No<br>Minimum<br>1 bedroom: 0.5<br>space per DU<br>2+ bedrooms: 1<br>space per DU | No Minimum  | All Contexts:<br>Studio & 1 Bedroom:<br>2 spaces per DU<br>2+ bedrooms: 3<br>spaces per DU |

## Alternatives to Parking Calculations


## Up to 40% combined reductions

- Shared parking
- Proximity to mass transit
- Valet parking
- Affordable and senior housing
- Car pool and car share
- Parking study

## Key Considerations

The proposed updates seek to accomplish the following:

Align with the goals of master plans
Encourage redevelopment
Simplify to be more user-friendly
Modernize to reflect best practices
Implement "context based" parking



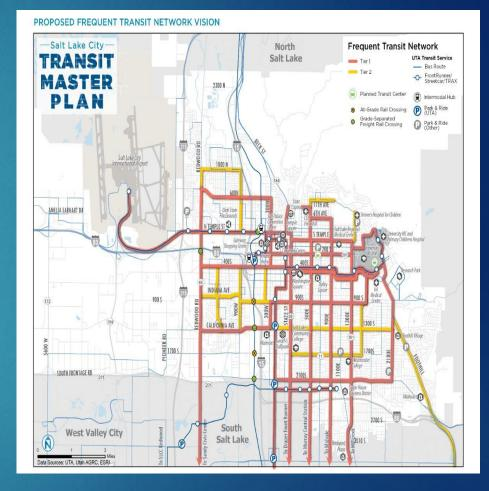
Key Consideration Multi-Family Uses in General Context

Proposed:
Studio & 1 bedroom= 1 stall per DU
2+ bedroom= 1.25 stalls per DU

## Key Consideration Parking Reductions for Proximity to Mass Transit


## Proposed:

Additional 15% reduction for qualifying affordable housing located within ¼ mile of bus stop serviced by highfrequency bus routes



# Feedback / Discussion

Eric Daems, AICP eric.daems@slcgov.com 801-535-7236





**3. PLANNING COMMISSION E. Additional Public Comments Received** 

| From:    |   |
|----------|---|
| To:      | Daems, Eric   |
| Cc:      | Norris, Nick; Larsen, Jonathan                                    |
| Subject: | (EXTERNAL) I am against lowering off street parking requirements. |
| Date:    | Wednesday, January 8, 2020 12:08:58 PM                            |
|          |   |

Despute public comments to increase parking requirements, the Commission pushed Planning to reduce parking minimums. The proposal ignores the large car lots that Salt Lake City encourages due to the large tax revenue that they generate. I am against these proposals:

Building use or expansions of more than 25% would require new parking regulations with no additional parking in D1 D2 D3 and Urban Center context and Transit Context areas when there is a change of use. Buildings older than 1944 do not require more parking for adaptive reuse. All lots other than single or two family dwellings smaller than 5000 sq ft created prior to April 12, 1995 have exemptions to parking requirements but any parking needs City approval. Currently D2 and D3 less than 1000 sq ft is exempt from parking requirements. There is a minimum parking of 3 per 1000 sq ft (now)adds 5 max per 1000 sq ft. I disagree with these reductions in parking.

"In many cases the minimum requirements have been reduced or eliminated altogether (Transit/Urban Center Contexts), but in a few cases (notably retail and restaurant uses) the exceptionally low standards in the current ordinance have been increased in order to reduce overflow parking in neighborhoods."

"day cares, parks, warehouses, and several industrial uses, do not have maximum parking requirements in the revised chapter."

I still disagree that parking requirements should be reduced.

The parking proposal allows secure/enclosed bicycle parking to reduce parking in half; and the Planning Director can modify parking requirements, using approved adjustments to reduce requirements by up to 40%. I am against both of those.

It increases shared parking from 500 ft away to up to 1200 ft. All multi-family or commercial properties within a 1/4 mile of a fixed transit station can reduce parking minimums 25% (used to be decreased 50%) (changed to radial straight line) (Transit Context minimums not changed). I am against that.

Income restricted and/or age restricted units minimum parking reduced to 25%, with a further 15% reduction within a quarter mile of a high frequency bust route stop (2, 9, 200, 205, 209, 217 220). Developments with 100 or more parking spaces could reduce 7 spaces for each van pool space. Valet stalls can reduce parking one for one. Developers can submit parking studies to justify reducing parking. I am against that.

During public engagement, the public wanted 2 spaces per unit. Planning Staff, under pressure from Planning Commission, reduced it to 1 per studio and 1 bedroom and 1.25 for more than 1 bedroom. I think that the citizens should be listened to and respected.

It is important to note that in Salt Lake City, "Typical multi-family developments in the general context are averaging about 1.6 stalls per unit." That shows that parking requirements/minimums should not be reduced, especially in the Transit Context which has no minimum!!

Lowering parking requirements will actually encourage residents to relocate to the suburbs, and, if done for stores, it will encourage driving to nearby cities to spend money and increase pollution.

In addition, the pre-eminent study on fare elasticities (Booz Allen Hamilton) show that lack of parking at transit stations discourages mass transit ridership increases.

Lowering parking requirements for residential units will discourage car owners and shift the units to mostly low income which will defeat the SLC housing policy of mixed income.

Salt Lake City should slow down this process until the public are fully informed with a more thorough outreach. Otherwise, this process will be less popular than the recent so called Utah tax cut.



| From:    |  |
|----------|--|
| То:      | Daems, Eric  |
| Subject: | (EXTERNAL) Fwd: text amendments for off-street parking |
| Date:    | Wednesday, January 8, 2020 5:13:39 PM                  |
|          |  |

Why is this project so important? Three reasons: One is that the biggest obstacle to compatible infill is the need to store the cars somewhere. Secondly, the space required for storing cars reduces the potential density for housing. You can provide housing for a person or a couple very comfortably in the space required to park 3 cars. Third, developments thrive or fail based on the perceived availability of parking.

Historically, parking for automobiles was in the rear of a property behind the owner's home. Now vehicles are accommodated on the front façade of a house, as if they were family members.

Compliments to Eric Daems and J.P. Goates before him. It is challenging to get excited about a necessary evil.

Here are some bullet points for your consideration.

1 Without question, you should **earmark a review** of the changes within 2-3 years of their adoption by the City Council. It is very clear that some of the previous strategies did not work.

**2** p. 3 "Expansions less than 25 percent (of usable floor area) would not be required to comply with the proposed regulations." A business owner would not go through incremental expansions within a 2-year time frame because of the disruption to business and the inefficiency in terms of costs of construction. BUT incremental expansion is a viable business model which occurs over a longer period of time than 2 years and would certainly be used to circumvent the parking requirements.

**3** Bravo for allowing historic buildings to continue with existing uses or adaptive reuses without modifications to parking.

**4** Tricky on p. 2 If the City exempts a development from providing parking but then holds the developer to the current standards for voluntarily providing parking, that **appears to be punishment for voluntarily providing parking to me**.

**5** Another sticky wicket: Eliminating of credit for on-street parking Yes, this option has been much abused and sent drivers into adjacent neighbors in search of parking because the on-street parking was already in use when the City allowed the developer to count it!

HOWEVER, if the developer creates on-street parking spaces and pays for them by using cutback parking or diagonal parking, then **on-street parking created at the developer's expense should be considered.** 

**6** Bravo for recognizing that affordable units do not have the same requirements for parking. The parking level at the Liberty Walk apartments Downtown is largely empty, no matter what

time of day I check. Some Seniors do retain their cars after they stop driving, but certainly a reduction in the parking requirement would work for assisted living. The definition of "senior" varies from 50 to 60 in this County. A reduction is not warranted in projects targeting 'active Seniors.'

7 Thanks to staff for recognizing that the most frequent delivery is by a van or UPS/Fed Ex. 8 We all know that the parking requirement for restaurants has been inadequate, but the worst offenders in terms of demand for parking spaces are businesses which have overlapping appointments such as beauty salons and doctors' offices. When a beauty salon opened in one of three pads available in a project, its operation alone exceeded the parking required for all three pads. Date: February 24, 2020

Salt Lake City Council City County Building 451 South State St Salt Lake City, UT 84111

**RE:** Parking Ordinance Changes

Dear City Council Members

Thank you for your time. Salt Lake City is proposing a new Parking Ordinance (Section 21A.44 of the City Zoning Ordinance) that has a considerable impact on current and future developments. The majority of the ordinance changes are very positive for development, but the new ordinance is extremely excessive with regards to loading zone requirements. The current Table 21A.44.080 requires off street loading berths be provided for specific building square footage. Under that current zoning ordinance, a building of under 200 units would only require one loading berth. The new zoning ordinance requires loading berths based off number of units. Per Table 21A.44.070-A of the new parking ordinance, a building of 200 units would now require 2 loading berths.


It is my professional opinion that the previous ordinance was more appropriate regarding the number of berths. Most projects having more than one loading berths for less than 300 units end up having empty loading berths following initial lease up. In that initial lease up, which is usually the first 4 months of a project's life, you may have multiple tenants moving in, however they are usually staggered in times and one loading berth would be enough. Requiring the dedication of two loading berths on such tight urban sites in downtown Salt Lake City is excessive.

I humbly request the city look closely at this issue and accept my recommendation that the verbiage either be amended to "1 Loading berth per every 200 units," or that the current language remain. Also, we have been designing several new developments in Salt Lake City for nearly six months and have already been through the DRT process, a change to the parking code at this point would be extremely detrimental to existing projects. We would like to request that the council entertain a six-month transition period for those projects that have already been reviewed and submitted through DRT.



| From:    |                                     |
|----------|-------------------------------------|
| То:      | Daems, Eric                         |
| Subject: | (EXTERNAL) New parking ordinance    |
| Date:    | Sunday, January 26, 2020 9:33:27 AM |

Eric, I am in support of the new parking ordinance. When do you expect it will be approved?



| From:    |  |
|----------|--|
| To:      | Daems, Eric                            |
| Subject: | (EXTERNAL) Parking ordinance           |
| Date:    | Wednesday, January 29, 2020 3:47:33 PM |

#### Hi Eric,

I may be a day late on this, and you may not be the correct contact, but I just got word that you are working on modifying the parking ordinance by my colleagues on the

I live about . It has always bothered me that the S-line was billed by Mayor Becker as a transit-oriented development corridor and yet no one has seemed to take that to heart over the years and enforce lower parking requirements while simultaneously incentivizing public transit use along the transit corridors.

Is there some way to get UTA, SLC, and the property managers/owners of the units, particularly along the S-line, but also within a 1/4 mile radius of all rail transit lines in the city to build in UTA passes into HOA fees and rents? I have asked UTA about this they just keep saying "well check out the HIVE pass..." The HIVE pass does not seem like the right solution to this. The HIVE pass may be prohibitively expensive to most people, especially since rents are so high right now. However, if there was a way to get several high density developments on board, then the costs could be spread out over a larger segment of the population. This could help mitigate traffic, parking issues, and air pollution.

I feel like UTA is stuck in this chicken and egg scenario - they can't increase service and routes because they don't have enough ridership but they can't increase ridership because the incentives for people to use transit are low and barriers are high. I don't know why no one is taking the opportunity to carve out a solution. We have all of these high density developments downtown and in Sugar House. There should be no reason the people living in those developments shouldn't be given a transit pass or some incentive to use transit. I realize you have zero control over UTA but I feel as though it is worthwhile to bring some folks to the table and really find some solutions not only to parking, but to air quality and transit as well.

Thank you for your time and consideration on this. I apologize if this is out of your wheelhouse.

Please let me know if there is anyone else I can reach out to in order to continue this conversation or be of assistance in building community support. I am happy to speak with Mayor Mendenhall, Councilwoman Fowler, and any one else you might feel would be interested.

Thank you!



Hi Eric,

I spoke with you a couple weeks ago regarding the upcoming parking requirements that are going to be changing in the near future.

You asked me to send you a quick email with information regarding what is or isn't working with the new code that is being proposed. I appreciate the opportunity to weigh in. Overall I feel the new parking chapter is great.

#### The main concern is the necessity of a loading birth for multi family complexes that are 40-150 units.

#### Referenced in Table 21A.44.070-A: Off Street Loading Requirements:

We have 3 projects right now that range from 40 units to 90 units. All three of these projects are in the TSA zone and are on lots that are roughly **.25 acres or smaller.** 

The challenge we are running into is trying to fit a 10' x 35' x 14' tall loading birth into the design. These smaller lots just don't allow for it from a design or cost perspective, especially when you factor in the additional space needed to maneuver around this area. We just don't have the room to accommodate a loading birth and still be able to make the projects pencil.

My humble suggestion (knowing that loading births are helpful and needed). Would be to increase the unit count, so that 1 loading birth is required for complexes that are 80-150 units (at the very least). If it would be possible to get that number up to 90-150 units, that would be even more helpful. But I feel if it isn't raised to at least 80 units minimum, then it will kill the potential for a vast majority of infill and smaller development opportunities.

We definitely would not be able to do the 3 projects we are currently working on.

Please let me know if you have any questions for me. Thank you again for the opportunity to weigh in on this.

#### **4. ORIGINAL PETITION** Petition PLNPCM2017-00753



### **Petition Initiation Request**

#### Planning Division Community & Neighborhoods Department

| To:   | Mayor Biskupski  |
|-------|--|
| From: | Nick Norris, Planning Director   |
| Date: | September 7, 2017  |
| CC:   | Patrick Leary, Chief of Staff; Mike Reberg, CAN Director, Mike Akerlow, CAN Deputy Director; file        |
| Re:   | Initiate Petition to update Zoning Ordinance Chapter 21A.44 Off Street Parking,<br>Mobility and Loading. |

In June 2017, the Planning Division finalized an RFP with a consultant (Clarion and Associates) to review and update the off street parking chapter of the zoning ordinance. This update would address the following items:

- Update the parking requirements to better reflect current market demand in the City based on community feedback, and previous parking studies commissioned by the City and RDA;
- Simplify confusing parking regulations that are difficult for property owners to understand and result in an increase amount of staff resource to interpret and administer the regulations; and
- Address technical issues that have been identified through the day to day administration of the parking chapter.

The consultant has started the work on reviewing the parking chapter and is in the process of scheduling stakeholder and community meetings to be held towards the end of September and craft an online public input forum. This project includes staff from multiple City Departments and Divisions, including Community and Neighborhoods (Planning, Housing and Neighborhood Development, Transportation, Building Services) Economic Development (including RDA staff) and Sustainability. It is anticipated that the consultant portion of this project will take approximately 6 months. The Planning Commission process will take approximately 2-3 months. It is unknown how long the City Council process will take.

The overall goal of the project is to make the parking chapter more user friendly while still accomplishing related citywide goals related to economic development, sustainability and land use. The Planning Division will follow the regular public review process for this petition including obtaining early public input and conducting hearings with the Planning Commission and City Council. This project will include more public engagement opportunities that include online engagement, and community meetings to help identify current parking issues and solutions, review of draft proposals, and public hearings with the

Planning Commission and City Council. In person and internet based opportunities to provide input will be available to all interested parties.

If you have any questions, please contact me at extension 6173 or <u>nick.norris@slcgov.com</u> or JP Goates at extension 7236 or jonathan.goates@slcgov.com.

Thank you.

Concurrence to initiate the zoning text amendment petition as noted above.

shupshe restre

Jackie Biskupski, Mayor

<u>9-8-17</u> Date