A Review on Embedded Position and Orientation Determination Algorithm for Low Cost INS using ANN

Seema Rawat

¹Department of Electronics & Communication Engineering, DBIT, Dehradun (UTU)

Abstract—Virtual mobile mapping with the integration of virtual imaging directly referencing spatial information which includes georeferencing demand high level of research and development, direct geo- referencing is the determination of the time- variable position and orientation parameters for a cell virtual imager. Most widely acceptable technique are Satellite TV Positioning, Global Positioning System (GPS) and Inertial Navigation gadget (INS) it also include an Inertial dimension Unit (IMU). They are generally incorporated in this type of manner that the GPS receiver is the primary position sensor, even as the IMU is the primary orientation sensor. The Kalman Filter (KF) is taken into consideration because the top-rated estimation device for actual-time INS/GPS included kinematic role and orientation dedication. A shrewd hybrid scheme which includes a synthetic neural network (ANN) and KF has been proposed to overcome the limitations of KF and to improve the performance of the INS/GPS integrated system in preceding studies. But, the accuracy requirements of general cellular mapping applications can't be accomplished effortlessly, even by means of the usage of the ANN-KF scheme. consequently, In this work proposed methods role and orientation determination scheme that ensemble artificial neural network with traditional Rauch-Tung- Striebel (RTS) smoother to improve the target accuracy of a MEMS INS/GPS integrated machine in put up-project mode. With the aid of combining the Micro Electro Mechanical systems (MEMS) INS/GPS incorporated gadget and the clever ANN-RTS smoother scheme proposed on this have a look at, a less expensive however still fairly accurate position and orientation determination scheme can be anticipated.

Keywords—Artificial Neural Networks; Mobile Mapping Systems; Integration; INS; GPS.

I. INTRODUCTION

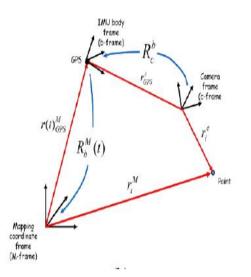
The first experiments on MMS (Mobile Mapping System) was limited to be of usage [1].Based on [2], Mobile mapping describes a means of gathering geospatial information by making use of sensors of mapping which are installed on a movable device. Study regarding mobile mapping is going on since the 1980s. This technique is integrated on a movable automobile for mapping applications. Objects of interest is mapped and measured directly, from geo- referenced images making use of positioning and navigating sensors. Primarily used in the infrastructure mapping of highways and inventories of transport corridors. During the early nineties, developments in inertial technologies and satellites made it feasible to consider mobile mapping in a totally different manner. Rather than using units of ground control as points of

reference for orientation of space images, the behavior and trajectory of an image platform can also be found out directly [3]. Positioning and navigation sensors, and cameras, are mounted and To determine the time-variable orientation and positional parameters for any mobile imager is called direct geo-referencing [1]. The most commonly used technologies these days for this method is IMU (Inertial Navigation Using) and satellite positioning using GPS. Also any of these single schemes can also be used in both orientation and position determination, which are mostly employed in such a manner that the GPS receiver works as a main positional sensor and an IMU unit works as a primary sensor for orientation. The accuracy of orientation by any IMU unit is dependent on the rate of gyro drifts, described typically by an angular random walk, Bias stability of a short term and a constant drift rate called the bias [13,12].

Siwen Guo (2017) proposed a new method in which a quaternion-based Kalman filter scheme is designed. The quaternion kinematic equation is employed as the process model.H.Koyuncu (2017) determined the 2D position of mobile objects in the indoor environment. Jie Hu et al (2018) presented a real-time positioning method for Extended Kalman Filter (EKF) and Back Propagation Neural Network (BPNN) algorithms based on Antilock Brake System (ABS) sensor and GNSS information. O.I. Abiodun (2018) studied many applications of ANN techniques in various disciplines which science, engineering, include computing, medicine, environmental, agriculture, mining, technology, climate, business, arts, and nanotechnology, etc.



Figure 1: (a) MMS based on land example



(b) Direct geo-referencing an object of interest example (Adopted form [1])

A KF scheme is mainly called as the primary optimal estimation method in the present GPS/INS integration techniques. Also it has certain disadvantages mentioned by a number of researchers [11-13].

ANN methods on the other hand were applied to form alternative GPS/INS integrated schemes to remove the disadvantages of Kalman Filter so as to provide efficient positional accuracy of the vehicular navigation system at the blockage times in GPS signals [8]. A proper Positioning and Orientation System (POS) was not proposed in any of the formly known methods so as to satisfy the mobile mapping application requirements in achievable accuracy and available states terms. Whereas, earlier study scopes were limited to compensate ANN to form a gap among the various GPS outages through developing a feature of accurate positioning for navigation usage. Hence, the problems centered on different orientation angles are not explained in detail.

II. PROBLEM STATEMENTS

When compared with a real time filtering process, postmission processing processes an advantage of acquiring the information about whole mission to calculate the trajectory. It becomes impossible by using filtering as only a few part of information is provided on every trajectory point, other than the last point [20].

The very first step used in filtering is the method involving optimal smoothing, like usage of RTS backward smoother. It uses the filtered results and their covariance as a first approximation. Such approximations are refined by applying additional information which was earlier not used in the process of filtration. According to the data type used, an improvements made through optimal type of smoothing are considered. Implementation of data acquisition in real time is

ISSN: 2393-9028 (PRINT) | ISSN: 2348-2281 (ONLINE)

done in order to achieve superior accuracy in all the surveying applications. On the other hand, data analysis and computation is allowed for post-processing.

Generally, the direct applications involving georeferencing might use platforms with high accuracy, specifically in determining the attitude. Additionally, a work flow of basic mobile mapping applications comprises of Geographical Information System (GIS) processing, measurement, geo-referencing, and data acquisition [1]. For the collection of CCD, GPS, IMU images data, only real time implementation of data acquisition can be done.

In the current study, a hybrid scheme which uses both ANN as well as an optimum smoothing algorithm is suggested for achieving greater precision POS parameters for immediate geo referencing uses with an inexpensive MEMS IMU. The goals of this particular study are to:

1) Create an ANN embedded RTS softer pattern for an INS/GPS incorporated POS employed for land based movable mapping programs;

(2) Verify the functionality of the proposed method with a MEMS INS/GPS integrated program in land vehicular locations, and

(3) Evaluate the functionality with an earlier established ANN KF hybrid scheme.

III. AN OPEN LOOP DESIGN FOR ANN-RTS SMOOTHERSCHEME

RTS and KF smoother are used to optimally calculate the placement errors, velocity errors, mindset errors, as well as the sensor biases, and also to compensate for the consequence of theirs in real time and post mission modes, respectively. In reality, both strategy is able to offer well approximated course-plotting variables like attitudes, velocity, and position. Additionally, sensor biases as well as level elements may be approximated and responses on the INS mechanization to fix the raw dimensions offered by an IMU. Nevertheless, because the range of the analysis is restricted to POS details, like roles as well as mindset perspectives, just the parts regarding the POS variables are revealed.

To attain extremely precise POS details, an intelligent compensation technique could be applied to foresee the blunder of RTS or KF smoother during GPS signal outages. Of the prediction method when no GPS signal is offered, the outputs of RTS or KF smoother could include errors which can't be believed nicely as a result of the limits stated in Chiang [8]. So, the general precision of the approximated POS details are able to decline. Thus, an algorithm which will predetermine the error conduct of RTS or KF smoother during GPS outages is required. Thus, the ANN KF as well as ANN RTS crossbreed systems are suggested.

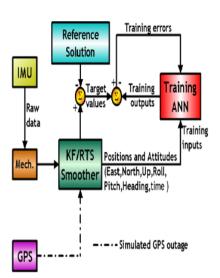


Figure 2: Training architecture of ANN

As suggested in Figure 2, the errors of POS variables approximated by RTS and KF smoother are utilized as the preferred output or maybe goal values throughout the mastering activity of the suggested ANN architectures. They may be employed in the prediction or maybe compensation setting once the new dimensions are supplied by an IMU during outages of GPS. Like the training function, the smart architectures initially get raw details from an IMU and next make use of the INS mechanization along 2 states of RTS and KF smoother to calculate POS details, respectively Meanwhile, the estimated POS variables are delivered to the suggested ANN structure alongside time information to produce expected errors to compensate for the estimated POS variables supplied by RTS and KF smoother concurrently. Errors of POS variables are predicted with the suggested ANN plan. The modification may be accomplished after the expected errors are taken out of the outputs of RTS and KF smoother, respectively. It's well worth noting the suggested architectures are usually operated in time that is true for compensating mindset errors when KF is utilized.

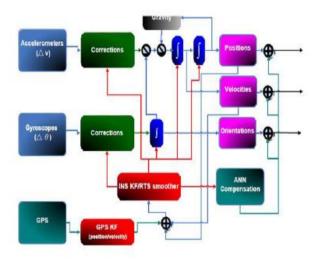


Figure3: ANN embedded RTS smoother and KF implementation.

Figure 2 represents the proposed ANN scheme topology structure. The application complexity directly affects the complexity for applying MFNN in a particular application. Whereas the ANN complexity is topology based that comprises of several uncovered layers and neurons. The best approximation accuracy is provided by MFNN that uses an optimal topology foe the new model by using suitable amount of hidden depth (layers) and size (neurons). The most suitable amount of hidden size is discovered in several ways [4]. The typical concept suggests that the best quantity of concealed neurons is application reliant and will just be decided empirically throughout the first phases of the topology layout. It's pretty typical in the layout stage of neural networks to instruct a number of different choice networks which have various numbers of concealed neurons and after that to choose the very best, in terminology of its overall performance according to an impartial validation established [12]. In this particular research, the empirical strategy is used to choose the perfect quantity of concealed neurons needed for the suggested plan.

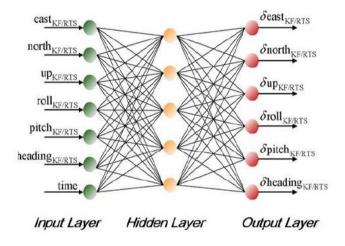


Figure 3: The topology of proposed ANN scheme

IV. CONCLUSION

This particular analysis created an ANN embedded POS algorithm to achieve greater evaluation precision of POS variables utilizing a new process for post mission processing which includes RTS smoother as well as an ANN architecture. The ANN architectures had been initially proficient to study the KF error behavior and RTS smoother utilizing among the area information sets gathered up by using a tactical quality INS/GPS integrated process. Furthermore, the remaining test data sets are used to verify the well-trained schemes.

This proposed ANN-KF compensation scheme can be used to improve the orientation components and positional components accuracy. Right after using ANN KF compensation, the orientations approximated by the KF may be made better on the amount of utilizing RTS smoother in real time setting despite having the usage of an affordable MEMS IMU. The errors for MEMS systems of POS parameters that are calculated by RTS smoother and KF can be improved by this proposed ANN-RTS smoother scheme. As this proposed scheme improves the POS parameters it is noticed that orientation parameters should be improved significantly rather than positional parameter improvement. Therefore, proposed scheme for low cost MEMS system compensates and the improvement can be done in the RTS smoother estimated POS parameters to the medium tactical grade system level.

This particular analysis advances the precision of POS parameters via changing the POS algorithms rather than taking the immediate course by installing a tactical quality IMU or even greater. Obviously the replacing an affordable MEMS IMU with a tactical quality IMU or maybe greater could really improve the functionality of POS straightaway, nonetheless, the accessibility of tactical quality IMUs or even greater is restricted in terminology of expense or even federal regulation.

REFERENCES

- Shin, E.H. Estimation Techniques for Low-Cost Inertial Navigation. Ph.D. thesis; UCGE Report 20219,DepartmentofGeomaticsEngineering,TheUniversityofCal gary:Calgary,Canada,2005.
- [2] of the Institute of Navigation, Salt 7 Lake City, Utah, 1994, Part 1: pp. 85–93.
- [3] Li, D.; Zhong, S. D.; He, X.; Zheng, H. A mobile mapping system based on GPS, GIS and multi- sensor. Int. Arch. Photogramm. Remote Sensing 1999, 32,1.3.1–1.3.5.
- [4] Grejner-Brzezinska, D.; Toth, C. Precision Mapping of Highway Linear Features. In Proceedings of the XIXth ISPRS Congress, Amsterdam, Netherlands, July 16–23, 2000; pp.233–240.
- [5] Park, M.; Gao, Y. Error and Performance Analysis of MEMSbased Inertial Sensors with a Low- cost GPS Receiver. Sensors 2008,8,2240-2261.

- [6] Titterton, D. H.; Weston, J. L. Strapdown Inertial Navigation Technology, Second edition; AIAA: Reston, VA, U.S.A.,2004.
- [7] Chiang, K.W. INS/GPS Integration Using Neural Networks for Land Vehicular Navigation Applications. Department of Geomatics Engineering, the University of Calgary: Calgary, Canada, 2004.
- [8] Goodall, C.; El-Sheimy, N.; Chiang, K.W. The Development of a GPS/MEMS INS Integrated System Utilizing a Hybrid Processing Architecture. Institute of Navigation GNSS 2005 proceedings, Long Beach, California, Sep.13-16,2005.
- [9] Gelb, A. Applied Optimal Estimation. The MIT Press: Cambridge, MA, U.S.A., 1974.
- [10] Chiang, K.W.; Noureldin, A.; El-Sheimy, N. A New Weight Updating Method for INS/GPS Integration Architectures Based on Neural Networks. Meas. Sci. Technol. 2003,15,2053-2061.
- [11] Shin, E.H.; El-Sheimy, N. Navigation Filter Design for Pipeline Pigging. J. Navig. 2005,58, 283- 295.
- [12] SiwenGuo,Jin Wu, Zuocai Wang, Jide Qian (2017), Novel MARG-Sensor Orientation Estimation Algorithm Using Fast Kalman Filter, Journal of Sensors, https://doi.org/10.1155/2017/8542153.
- [13] HakanKoyuncu, BakiKoyuncu (2017), An Application of Kalman Filtering and Artificial Neural Network with K-NN Position Detection Technique, Wireless Sensor Network, 9, 239-249.
- [14] Jie Hu, Zhongli Wu, Xiongzhen Qin, HuangzhengGeng, Zhangbing Gao (2018), An Extended Kalman Filter and Back Propagation Neural Network Algorithm Positioning Method Based on Anti-lock Brake Sensor and Global Navigation Satellite System Information, Sensors, 18, 2753.
- [15] O.I.Abiodun (2018), State-of-the-art in artificial neural network applications: A survey, Computer Science, 4(11), https://doi.org/10.1016/j.heliyon.2018.e00938.