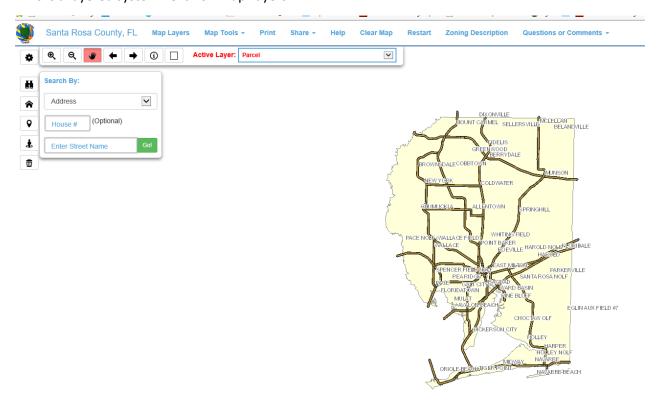
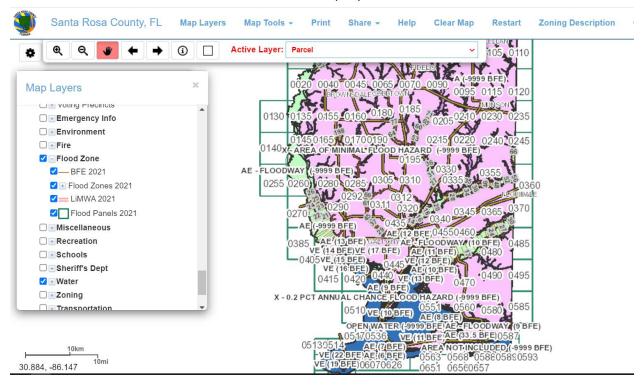
Interactive mapping system

https://cloud.santarosa.fl.gov/Gomaps/

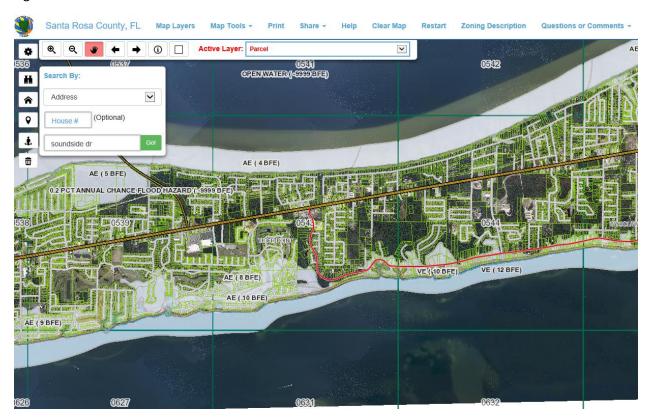
This is a layered system. Click on Map Layers



Scroll down and click on flood zone. Then close the map layers box.



Choose an address, owners name, parcel number or just zoom in using the magnifying glass with plus sign.



For questions, please feel free to contact me.

Karen Thornhill

850-981-7029

karent@santarosa.fl.gov