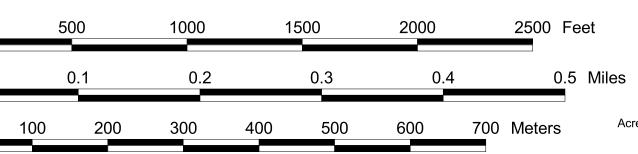
M.L. 14-1-1 Flood Hazard Areas See Cover Sheet For Disclaimer & Directions for Proper Usage 2 3 4 **Map Sheet** #9 9 10 11 12 OrthoPhoto Sheet 108060 North Alder 250' Buffer Area Flood Hazard Area

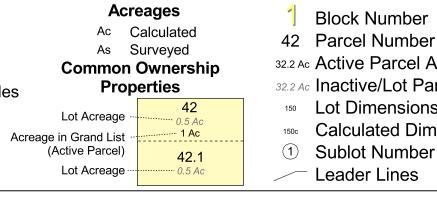
Disclaimer:
Cartographic Technologies, Inc. (CTI) assumes no liability as to the sufficiency, accuracy, or the user's interpretation of the data delineated hereon. Cartographic Technologies, Inc.

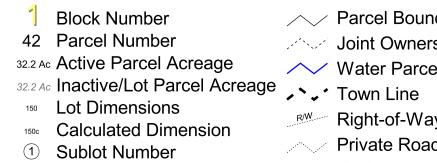
GIS • Tax Mapping • Programming P.O. Box 992, Putney, VT 053046

cartographictechnologiesinc@gmail.com

Map Scale 1:5,000 1 inch equals 416.7 feet 1/2 square inch equals 1 acre 1 square inch equals 4 acres This map is for assessment purposes only. It is not to be used for the determination of property line locations, or legal title descriptions, conveyances, or determinations.









∠^∠ Trails

