

FOR SALE or LEASE: "Class A" Office Building. Ideal for Various Users. 189-10 Hillside Ave, Hollis, NY., (Tax Block# 10454 Lot# 19)

Across the street from the exclusive "JAMAICA ESTATES" neighborhood. High area population. Lots of Apt Bldgs. Easy Access Via trains & Highways 26,000+ Traffic count (Department of Traffic)

FOR SALE: \$5,000,000

FOR LEASE: \$378,000 yr (\$40 per Sq.Ft. for 9,469 SF plus 8,000 SF parking)

## Property Video: https://youtu.be/kTUPr6lyWXI

**Featuring a 25 to 30 car indoor parking lot and elevator.** Ideal for medical, religious, school, childcare, adult care, corporate headquarters, law, management, real estate, insurance, or any office type, etc., Entire/Partial 1<sup>st</sup> Floor 8,800 SF can build out retail, while the above will have offices.

**Description:** A Professional, Modern High end 17,600 SF Building (which includes a 1<sup>st</sup> floor huge 8,800 gross SF parking lot) situated on a very busy street. Building is ideal for various users (mentioned above). Lots of construction taking place on Hillside Ave (including across the street. Located less than a mile from one of the busiest NYC commercial hubs in Jamaica. Priced to sell. A new building like this would cost more than \$5 Million to build.

**Attention Developers:** Building has additional air rights of 15,000+ SF, that can "possibly be added on the top of the building, without knocking down the existing structure (steel and concrete construction). Check with your engineer. Building is a must see to appreciate.





### **PROPERTY OVERVIEW**

### (NOTE: THIS PROPERTY IS LOCATED 70 FEET FROM JAMAICA ESTATES)

Address		Building	
Primary address	18910 Hillside Ave	Building class	Office Only 2-6 Stories (O2)
Alternate address(es)	189-06 Hillside Ave	Building sqft	17,600
a. 18-51	189-14 Hillside Ave	Building dimensions	100 ft x 95 ft
Zip code	11423	Buildings on lot	2
Neighborhood	Hollis	Stories	2
Borough	Queens	Roof height	28 ft
Block & lot	10454-0019	Year built	1997
		Garage soft	8,800
E TOT OF STATE		Use	
	11-11	Commercial units	1
	CHUN	Office sqft	8,800
	ylight	Garage soft	8,800
		Conside solic	0,000
DERS		and the second se	
		Contraction of the local data and the local data an	
	Extra wide West Side	Floor Area Ratio (FAR)	
Extra wide East Side Bl Garage entrance entr	Garage entrance	Residential FAR	3
	alues	Facility FAR	3
Property Taxes		FAR as built	1.64
Tax class	4	Allowed usable floor area	32,202
Current tax bill	\$122,932	Usable floor area as built	17,604
Projected tax bill	\$128,726	Unused FAR	14,598
Lot		aine	
Lot sqft	10,734	Building outline	
Lot dimensions	100.11 ft x 112.75 ft	Bullo	$\sum$
Ground elevation	80 ft	100 m	Y.
Corner lot	No	and the second s	
Zoning			
Zoning districts	R6A, C2-4, DJ		N. N.



WEST SIDE AERIAL VIEW



# SALES-RENTALS-APPRAISALS



## PRIME INVESTMENT/USER OFFICE BUILDING LOCATION...LOCATION...LOCATION...

NEARBY PUBLIC TRANSPORTATION

BLOCKS TO BO SUBWAYS

NEAR 0 05 043 076 077 BUSES

CLEARVIEW & VAN WYCK EXPRESSWAYS.

**INearby Retail and Landmarks:** 

CROSS ISLAND & GRAND CENTRAL PARKWAYS

MCDONALDS, TD BANK, SUBWAY, CHASE BANK,

BANK OF AMERICA FINANCIAL CENTER, KFC, WHITE

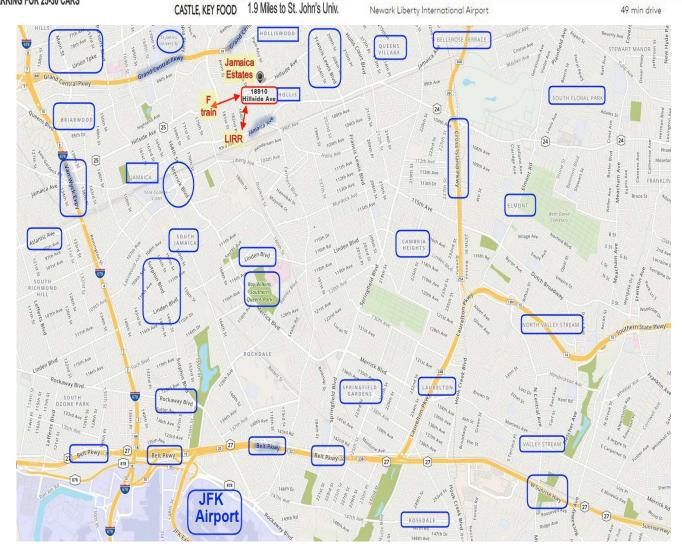
17,600 SF BLDG (includes 8,800 sf Parking)

BLOCK/LOT: 10454 / 19 ZONING: R6A, R2, C2-4, DJ \* STEEL CONCRETE CONSTRUCTION \* TONS OF WINDOWS FOR NATURAL LIGHT \* CAN BE COMBINED FOR 8,800 SF MEGA SPACE \* 15,000 SF "AS OF RIGHT" Air Rights \* CENTRAL AIR AND HEAT \* KITCHEN AND CONFERDENCE POOMS

- \* KITCHEN AND CONFERENCE ROOMS
- \* CUBICLE AREAS
- \* PARKING FOR 25-30 CARS



RANSIT/SUBWAY		
Jamaica-179 Street Transit Stop 脑 🏮	1	0.7 mi
Hollis Station Commuter Rail (Hempstead Branch)		0.6 mi
Saint Albans Station Commuter Rail (West Hempstead Branch)	8 min drive	2.4 mi
St. John's University.	4 min drive	1.9 mi
AIRPORT		
John F. Kennedy International Airport	13 min drive	8.2 mi
La Guardia Airport	14 min drive	8.7 mi
Newark Liberty International Airport	49 min drive	29.7 mi



### SALES-RENTALS-APPRAISALS VICTOR WEINBERGER **NYS Real Estate Associate** Top 1% USA Cell: 917-806-7040 E-mail: Victor@VictorWeinberger.com 71-15 Northern Blvd RE/MAX Jackson Heights, NY, 11370 TEAM

Off: 718-429-4400 Fax: 917-831-4774



SUBJECT



**EXTERIOR PHOTOS** 



Hillside Ave West to East View



Side and Rear view from 190 St (Note lots of windows for natural light)





### Garage East View Entrance (note the open sides for ventilation)



**Garage West View Entrance** 







Lobby Elevator (for 1<sup>st</sup> Floor, 2<sup>nd</sup> Floor and Basement area)



Front entrance Extra Wide Stairwell for 3 to 4 people



Rear Extra Wide Stairwell to the Roof and Garage area





2<sup>nd</sup> Floor Atrium (separates the West and East Wing of 8,800 SF floor)



West Wing reception area



East Wing reception area





























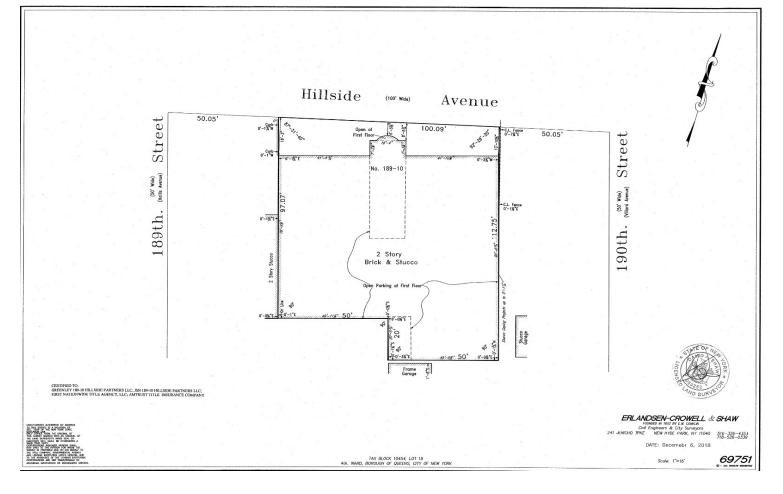




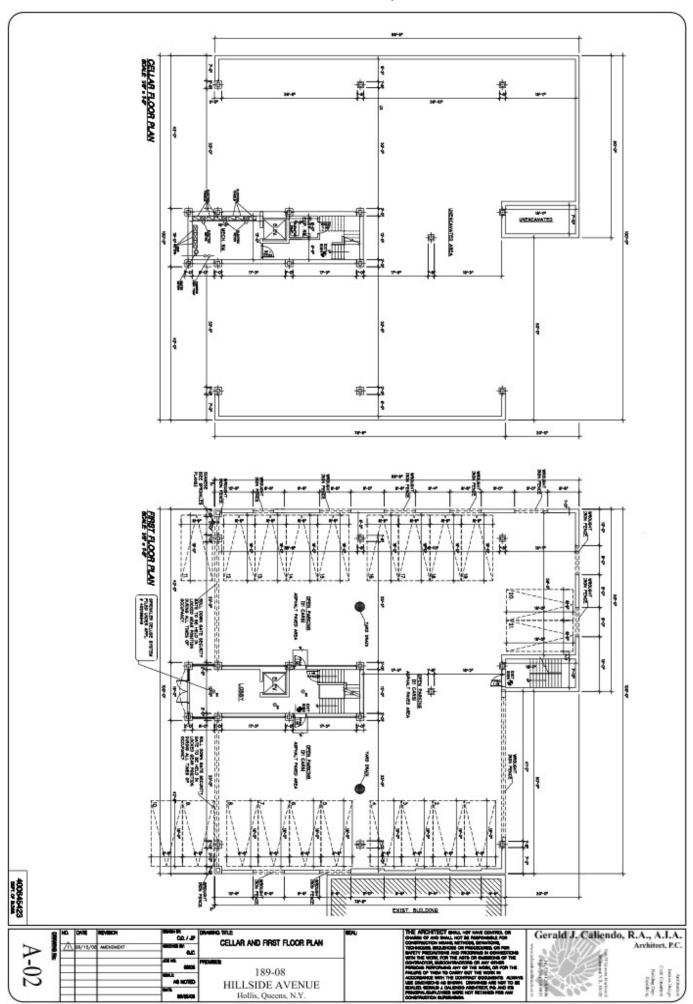


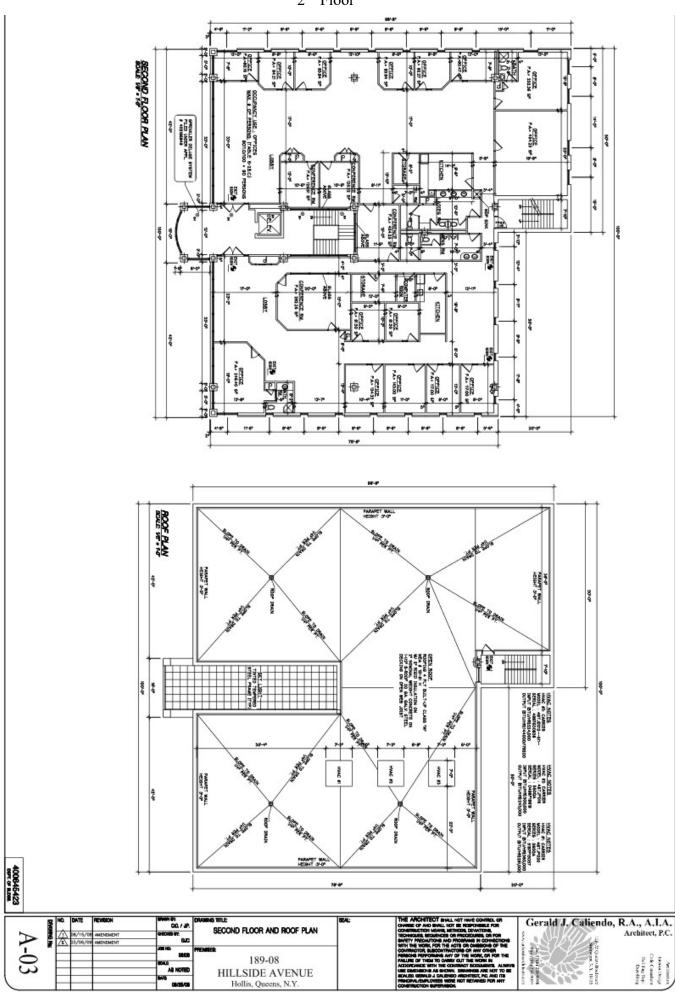






1st Floor and Cellar Layout





2<sup>nd</sup> Floor



## TAX MAP - BUILDING OUTLINE - ZONING MAP





TAX MAP (zoomed -in)





TAX MAP (zoomed-out)







# **Certificate of Occupancy**

CO Number:

Page 1 of 2

400645423F

This certifies that the premises described herein conforms substantially to the approved plans and specifications and to the requirements of all applicable laws, rules and regulations for the uses and occupancies specified. No change of use or occupancy shall be made unless a new Certificate of Occupancy is issued. This document or a copy shall be available for inspection at the building at all reasonable times.

Α.	Borough: Queens Address: 189-08 HILLSIDE AVENUE Building Identification Number (BIN): 444	Block Number: 10454 Lot Number(s): 19 47028 Building Type: New	Certificate Type: Final Effective Date: 09/19/2012
	For zoning lot metes & bounds, please set	e BISWeb.	A
В.	Construction classification:	1-D (1968 Cod	e)
	Building Occupancy Group classification: Multiple Dwelling Law Classification:	COM (Prior to 19 None	68 Code)
	No. of stories: 2	Height in feet: 38	No. of dwelling units: 0
с.	Fire Protection Equipment: None associated with this filing.		
D.	Type and number of open spaces: Parking spaces (25), Parking (9811 square fe	set)	
Ε.	This Certificate is issued with the followin None	g legal limitations:	

U

and lli

Borough Commissioner

Commissioner

DOCUMENT CONTINUES ON NEXT PAGE





## Certificate of Occupancy

CO Number:

400645423F

Page 2 of 2

			Perm	issible Us	e and Oc	cupancy
All Build	ding Code					ignations, except RES, COM, or PUB which roup designations.
Floor From To	Maximum persons permitted	lbs per	Building Code occupancy group	Dwelling or Rooming Units	Zoning use group	Description of use
CEL		OG	E	d	6F	ACCESSORY USE, METERS ROOM, MECHANICAL ROOM.
001		100	E		6	BUILDING LOBBY OPEN PARKING SPACES FOR 21 CARS
002	90	100	E		6, 4	OFFICES
				END OF	SECTION	

D

and 10 . Commissioner

Borough Commissioner

END OF DOCUMENT

400645423/000 9/19/2012 11:43:03 AM



## SCHEDULE A DESCRIPTION

ALL that certain plot, piece or parcel of land, situate, lying and being in the Borough and County of Queens, City and State of New York, bounded and described as follows:

BEGINNING at a point on the southerly side of Hillside Avenue, distant 50.04 feet easterly from the corner formed by the intersection of the said southerly side of Hillside Avenue with the easterly side of 189<sup>th</sup> Street, formerly Hollis Avenue;

RUNNING THENCE Southerly and parallel with 189<sup>th</sup> Street, 97.07 feet;

THENCE Easterly at right angles to 189th Street, 50 feet;

THENCE Southerly along a line forming an interior plot of angle of 270 degrees with the last mentioned course, 20.00 feet;

THENCE Easterly at right angles with the last mentioned course, 50.00 feet;

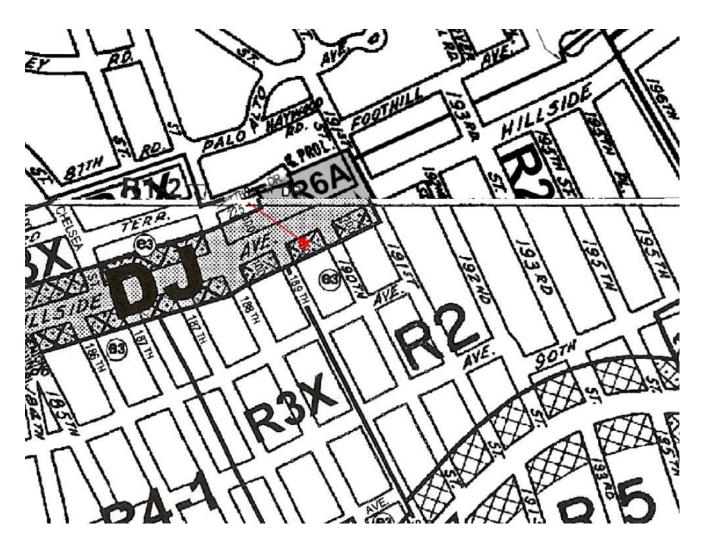
THENCE Northerly at right angles with the last mentioned course, 112.75 feet to the southerly side of Hillside Avenue;

THENCE Westerly along the southerly side of Hillside Avenue, 100.11 feet to the point or place of BEGINNING.

FOR CONVEYANCING ONLY: TOGETHER with all the right, title and interest of the party of the first part, of in and to the land lying in the street in front of and adjoining said premises.

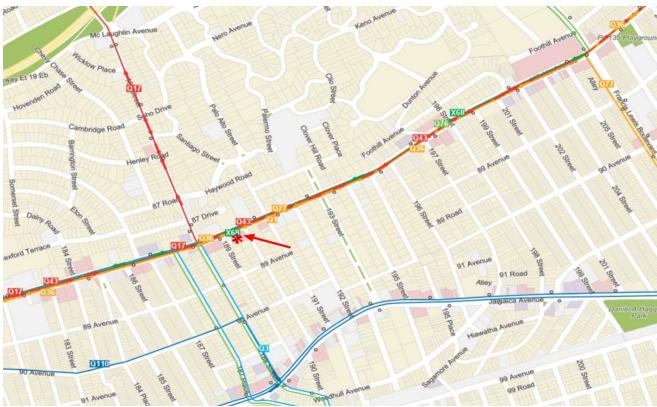


ZONING MAP

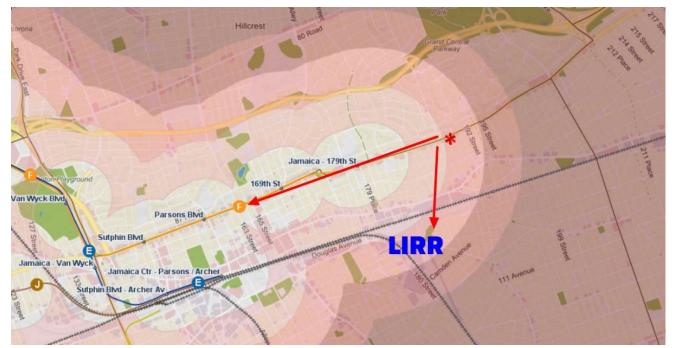




BUSES



**SUBWAY** 





DAILY TRAFFIC COUNT (Department of Traffic)





## DEMOGRAPHICS

## Demographics Zip Code: 11423

Total population	31,400
Female population	51.3%
Male population	48.7%
Median age	40.8
Male median age	39.7
Female median age	42.3
Education	
No highschool	8.6%
Some highschool or college	54.6%
Bachelors degree	8.3%
Other	
Citizens	83.3%
Citizens born in US	44.3%
English speakers	92.8%
Journey to Work	
Work in a metropolitan area	99.9%
Work in a micropolitan area	0.1%
Work at home	3.4%
Go to work by car	46.9%
Go to work after 10 am	22.2%

#### Economic/Employment Average household income \$90,438 White collar 79.9% Blue collar 20.1% Housing Family households 73.5% Households with kids 32.8% Housing units 10,499 Occupied housing units 9,787 58.0% Owner occupied units 3.16 Average number of people per household 1948 Median year structure built Houses with mortgages 66.7% Wealth Median value for units with a \$485,900 mortgage Median value for units without \$448,600 a mortgage Median gross rent \$1,411 Median housing costs per \$1,540 month 9.1% Population in poverty



## **NEARBY SCHOOOLS**

Nearest P	ublic El	ementary	School	(not	zoned)
-----------	----------	----------	--------	------	--------

School	P.S. 268 - Q
School code	29Q268
Distance (miles)	0.86
Principal	Lissa Grant-Stewart
Phone number	(718) 206-3240
Quality score	Good

Nearest Priva	ate Elementa	ry Schoo
---------------	--------------	----------

School Distance (miles) Principal Phone number

Wellspring Elementary
0.202
Jamiylah Jones
(718) 721-3523

### Nearest Public Middle School (not zoned)

School	P.S. 268 - Q
School code	29Q268
Distance (miles)	0.86
Principal	Lissa Grant-Stewart
Phone number	(718) 206-3240
Quality score	Good

#### Nearest Public High School (not zoned)

School	Cambria Heights Academy - Q
School code	29Q326
Distance (miles)	0.263
Principal	Melissa Menake
Phone number	(718) 776-2815
Quality score	Good

#### Nearest Private Middle School

School
Distance (miles)
Principal
Phone number

## Riverton Street Charter School 1.851 Andrea Whitehurst (718) 481-8200

#### Nearest Private High School

School	
Distance (miles)	
Principal	
Phone number	

### Yeshiva University HS For Girls 0.241 CB Neugroschl (718) 479-8550