

Prime location block-thru Industrial building 800 feet to Roosevelt Ave, #7 subway, LIRR & Bus Depot. 6,400 Sq.Ft. with a 6,400 Sq.Ft. Basement. Has 3 street 260 feet linear frontage.

Address: 38-02 61 St, Woodside, NY., 11377 (2nd entrance is at 38-01 60 Street)

Offered For Sale: \$3.95 Million or For Rent: \$35 per SF (Triple Net)

Ideal Use: Community facility, medical, religious, school, retail, supermarket, restaurant, etc. Lot Size: 32 x 200 built full with 3 street frontage. Over 260 feet frontage, easily divisible into 2 units. Zoning: R5B

Taxes: \$43,166 (2020-2021)



Property Video: https://youtu.be/wxo_PPkmcDk (highlight the link and open in separate window)

The asking price for the property was based on the information given to us by the owner(s) of the property and obtained from sources we deem reliable. Because Re/Max Team cannot guarantee this information, we suggest that the purchaser(s) do their own independent study pertaining to size, zoning analysis, as well as, the proper buildable square footage allowed on this property.



PROPERTY OVERVIEW

Primary address	3802 61st S
Alternate address(es)	38-01 60th S
Zip code	1137
Neighborhood	Woodside
Borough	Queen
Block & lot	01215-001

Property Taxes

Tax class	4
Current tax bill	\$42,532
Projected tax bill	\$0
Lot	
Lot sqft	6,400
Lot dimensions	33 ft x 200 ft
Ground elevation	46 ft
Corner lot	SE
Zoning	
Zoning districts	R5B
Zoning map	9d

Building	
Building class	Miscellaneous Religious Facility (M9)
Building sqft	6,400
Building dimensions Buildings on lot	200 ft x 32 ft 1
Roof height	13 ft
Year built	1930
Structure type	Might manufacturing facility
Construction type	Masonry
Grade	с
Use	
Commercial units	1
Other sqft	6,400
Certificate(s) of occupancy	
Floor Area Ratio (FAR)	
Residential FAR	1.35
Facility FAR	2
FAR as built	1.00
Allowed usable floor area	8,640
Usable floor area as built	6,400
Unused FAR	2,240
	1 1 1 1 1 1 1 1 1 1 1 1 1 1 1 1 1 1 1




AERIAL MAP





SURVEY





Front exterior 38-02 61 Street (from 61st Street to 60st Street view)



Rear exterior 38-01 60 street (from 60th Street to 61st Street view)













Panoramic photos

Interior front entrance set up as a coffee shop for video shoots (61 Street entrance)




Interior 1st floor






Commercial Rest rooms





















TAX MAP (Zoomed out)





TAX MAP (Zoomed in)





SCHEDULE A

ALL that certain plot, piece or parcel of land, with the buildings and improvements thereon erected, situate, lying and being in the Second Ward of the Borough and County of Queens, City and state of New York, bounded and described as follows:

BEGINNING at a point on the Easterly side of 60th Street (formerly known as 7th Street) distant 92 feet Northerly form the corner formed by the intersection of the Easterly side of 60th Street with the Northerly side of 39th Avenue (formerly known as Sryker Avenue);

RUNNING THENCE Easterly at right angles to 60th Street, 200 feet 1/4 inch to the Westerly side of 61st Street (formerly known as 8th street);

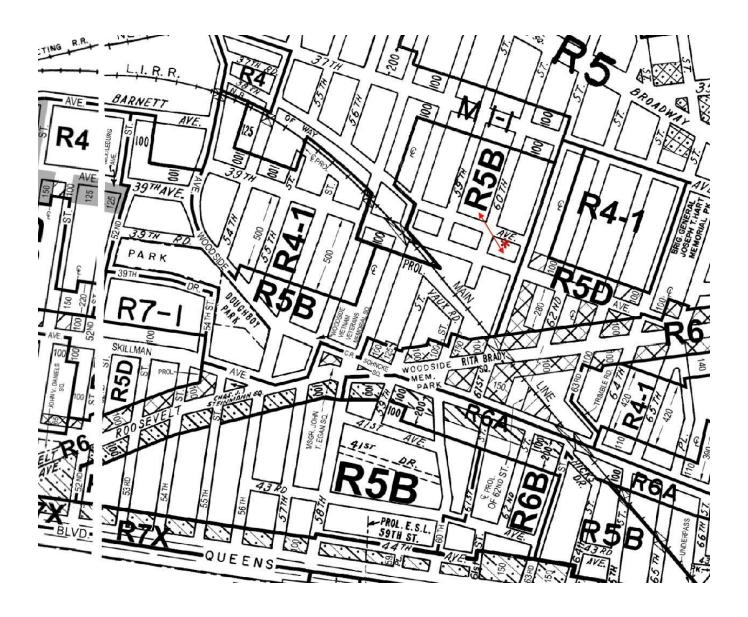
RUNNING THENCE Northerly along said Westerly side of 61st Street $f/k/a 8^{th}$ Street, 31 feet to the Southerly side of 38^{th} Avenue;

RUNNING THENCE Westerly and along land the Southerly side of 38th Avenue f/k/a Howell Avenue formerly Land of Flushing and Woodside Railroad, 200 feet to the easterly side of 60th Street;

RUNNING THENCE Southerly along said Easterly side of 60th Street, 33 feet to the point or place of BEGINNING.



ZONING MAP





NYC COMMUNITY DISTRICTS

New York City PUMAs and Community Districts

Public Use Microdata Areas (PUMAs) approximate NYC Community Districts (CDs).



CD 12 Community District boundaries

Joint Interest Areas (JIAs) e.g. parks and airports

Bronx

CD PUMA PUMA Name

8 3701 Riverdale, Fieldston & Kingsbridge

10 4013 Bay Ridge & Dyker Heights

11 4017 Bensonhurst & Bath Beach

14 4015 Flatbush & Midwood

18 4009 Canarsie & Flatlands

8 3805 Upper East Side

10 3803 Central Harlem

11 3804 East Harlem

16 4007 Brownsville & Ocean Hill

13 4018 Brighton Beach & Coney Island

17 4010 East Flatbush, Farragut & Rugby

8 4106 Briarwood, Fresh Meadows & Hillcrest

9 4111 Richmond Hill & Woodhaven

10 4113 Howard Beach & Ozone Park

12 4112 Jamaica, Hollis & St. Albans

11 4104 Bayside, Douglaston & Little Neck

3 3901 Tottenville, Great Kills & Annadale

Staten

Island

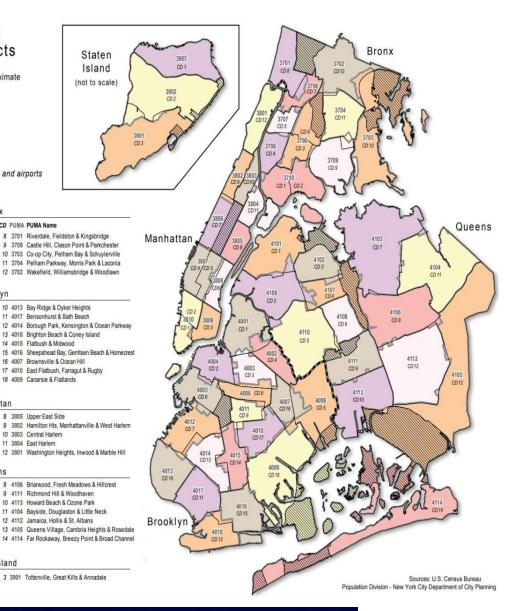
- CD PUMA PUMA Name
- 1 & 2 3710 Hunts Point, Longwood & Melrose 3 & 6 3705 Belmont, Crotona Park East & East Tremont
- 3708 Concourse, Highbridge & Mount Eden
- 3707 Morris Heights, Fordham South & Mount Hope 3706 Bedford Park, Fordham North & Norwood 5

Brooklyn

- 1 4001 Greenpoint & Williamsburg
- 4004 Brooklyn Heights & Fort Greene 4003 Bedford-Stuyvesant 2 3
- 4002 Bushwick 4
- 4008 East New York & Starrett City 5
- 4005 Park Slope, Carroll Gardens & Red Hook
- 7 4012 Sunset Park & Windsor Terrace
- 4006 Crown Heights North & Prospect Heights 8
- 9 4011 Crown Heights So., Prospect Lefferts & Wingate
 - Manhattan
- 1 & 2 3810 Battery Park City, Greenwich Village & Soho
- 3 3809 Chinatown & Lower East Side 4 & 5 3807 Chelsea, Clinton & Midtown Business District
- 3808 Murray Hill, Gramercy & Stuyvesant Town 6 7 3806 Upper West Side & West Side
 - Queens
- 1 4101 Astoria & Long Island City
- 4109 Sunnyside & Woodside 3
- 4102 Jackson Heights & North Corona 4107 Elmhurst & South Corona
- 4110 Ridgewood, Glendale & Middle Village 4108 Forest Hills & Rego Park 5
- 6
- 7 4103 Flushing, Murray Hill & Whitestone

Staten Island

- 1 3903 Port Richmond, Stapleton & Mariner's Harbor
- 2 3902 New Springville & South Beach





AREA MAP

