Iron County Outdoor Recreation Plan 2021-2025



TABLE OF CONTENTS

PURPOSE	4
PROCESS DOCUMENTATION	4
VISIONING FRAMEWORK	4
GOALS AND OBJECTIVES	5
DESCRIPTION OF THE PLANNING REGION	8
SOCIAL CHARACTERISTICS	8
PHYSICAL SETTING	8
POPULATION CHARACTERISTICS	9
NOTE: 2020 Census data was not available at the time of this writing	9
POPULATION PROJECTIONS	11
RECREATION AND COUNTY ECONOMICS	11
ECONOMY	13
PHYSICAL CHARACTERISTICS	14
TOPOGRAPHY	
GLACIAL GEOLOGY & SOILS	
BEDROCK GEOLOGY	
WATER RESOURCES	
CLIMATE	
LAND OWNERSHIP	
SUPPLY	17
OUTDOOR RECREATION INVENTORY	17
COUNTY PARKS	
CITY PARKS	
TOWN PARKS	20
PRIVATE CAMPGROUNDS	21
STATE CAMPGROUNDS	
WATERFALLS	22
NON-MOTORIZED TRAILS	23
MOTORIZED TRAILS	26
FISHING	
BICYCLING	
GOLF	28
SCENIC SITES/POINTS OF INTEREST	29
PUBLIC ACCESS LANDS	30
STATE OWNED AND MANAGED PROPERTIES	31
WAYSIDES/PICNIC AREAS	34
LOCAL EVENTS/FESTIVALS	35
SHOOTING RANGES	
PADDLESPORTS	37
RUSTIC ROADS	38
OUTDOOR RECREATION NEEDS ASSESSMENT	39
RECREATION NEEDS STANDARDS	39
PUBLIC INPUT ASSESSMENT	39
PUBLIC INPUT SUMMARY	

COMMUNITY INPUT	45
TOWN & MUNICPAL PARKS AND RECREATION ASSETS PLAN FOR IMPROVEMENTS 2021-2025	47
TOWN & MUNICPAL INPUT ON COUNTYWIDE AND LOCAL RECREATIONAL PLANNING ISSUES	
CLUB/ORGANIZATIONAL INPUT	
CLUB/ORGANIZATIONAL RECREATIONAL IMPROVEMENTS	51
PLAN IMPLEMENTATION	52
IRON COUNTY OUTDOOR RECREATION IMPLEMENTATION PLAN	52
COUNTY PARKS	53
NON-MOTORIZED TRAILS	53
MOTORIZED TRAILS	54
FIGURES	
FIGURE 1: IRON COUNTY: POPULATION 1990-2010	9
FIGURE 2: IRON COUNTY POPULATION PYRAMID	10
FIGURE 3: GROSS REGIONAL PRODUCT BY INDUSTRY	12
FIGURE 4: COUNTY PARKS	18
FIGURE 5: CITY PARKS	19
FIGURE 6: TOWN PARKS	
FIGURE 7: PRIVATE CAMPGROUNDS	
FIGURE 8: STATE RESOURCES	21
FIGURE 9: WATERFALLS	22
FIGURE 10: NON-MOTORIZED TRAILS	
FIGURE 11: HUNTING ACCESS	25
FIGURE 12: ATV/UTV TRAILS	
FIGURE 13: SNOWMOBILE TRAILS	
FIGURE 14: BOATING/FISHING ACCESS	27
FIGURE 15: BIKE ROUTES	
FIGURE 16: GOLF COURSES	20 28
FIGURE 17: SCENIC SITES/POINTS OF INTEREST	
FIGURE 18: PUBLIC LANDS	
FIGURE 19: FOREST TAX LAW LANDS	30
FIGURE 20: PICNIC AREAS/WAYSIDES	3 4
FIGURE 21: PUBLIC EVENTS	33
FIGURE 22: SHOOTING RANGES	
FIGURE 23: PADDLESPORTS	
FIGURE 24: RUSTIC ROADS	38
TABLES	
TABLE 1: IRON COUNTY DEMOGRAPHIC CHANGE, 2000-2010	10
TABLE 2: POPULATION PROJECTIONS	11
TABLE 3: EMPLOYMENT BY INDUSTRY, 2015	11
TABLE 4: ANNUAL AVERAGE WAGES BY INDUSTRY DIVISION	13
TABLE 5: LAND OWNERSHIP	16
TABLE 6: INVENTORY OF EXISTING RECREATIONAL FACILITIES	17
TABLE 7: IRON COUNTY LAKES WITH PUBLIC BOATING ACCESS	27

IRON COUNTY FORESTRY AND PARKS DEPARTMENT

607 3rd Avenue North ~ Suite 2 Hurley, Wisconsin 54534 Phone (715) 561-2697 Fax (715) 561-4801

FORESTRY & PARKS STAFF

Eric Peterson, Forest Administrator
Tara Krall. Office Manager/Trail Coordinator
Karl Linnemanstons, Forester
Tyler Wicklund, Forester
Jamin Partanen, Forester
Jim Maffesanti, Rec. Forest Tech.
Devin Czerneski, Rec. Forest Tech.
Kasey Krall, Mechanic
Neil Martinko, GIS

IRON COUNTY FORESTRY & PARKS COMMITTEE

Thomas Thompson, Jr., Chairman Scott Erickson, Vice-Chairman William Thomas Patrick Hanson John Sendra Joseph Pinardi, Iron County Board Chairman

IRON COUNTY OUTDOOR RECREATION PLANNING COMMITTEE

Eric Peterson, Forest Administrator Tara Krall, Forestry Office Manager/Trail Coordinator Rita Franzoi, Hurley Chamber Melissa Biszak, Mercer Chamber

IRON COUNTY BOARD OF SUPERVISORS

Kathleen Byrns (District 1)
Joseph Pinardi (District 2)
Jayme Francis (District 3)
Larry Youngs (District 4)
William Thomas (District 5)
Ken Saari, Jr. (District 6)
Brandon Snyder (District 7)
Karl Krall (District 8)
Patrick Hanson (District 9)
Scott Erickson (District 10)
John Sendra (District 11)
Opal Roberts (District 12)

Thomas Thompson, Jr. (District 13) Tanner Hiller (District 14) Anne McComas (District 15)

PURPOSE

The purpose of this plan is to update Iron County's existing outdoor recreation resources, anticipate future demands and to identify recommendations for public outdoor recreation facilities. Submission of this report to the Wisconsin Department of Natural Resources (WDNR) maintains eligibility for the County and local units of government for a variety of Federal and State Aids to purchase land, maintain and to add facilities to existing outdoor recreation lands. Preparation of this plan will be conducted in accordance with guidance found in Wisconsin Statute 23.30 Outdoor Recreation Program and the Wisconsin Statewide Comprehensive Outdoor Recreation Plan (SCORP).

PROCESS DOCUMENTATION

The Iron County Outdoor Recreation Plan was updated over a three-month period from February of 2021 through May of 2021. Iron County cities, towns, schools and outdoor recreation clubs and organizations were sent letters containing their inventory of recreation facilities as listed in the current outdoor recreation plan, asked to update their inventory and to comment on their outdoor recreation facility plans and needs for the next five years. In order to solicit public feedback on recreation issues within Iron County, an online outdoor recreation survey was developed in February, 2021. The survey became active on February 25th, 2021 and remained active until April 12, 2021. Survey results are included in **Appendix A.**

VISIONING FRAMEWORK

During the development of the Iron County Outdoor Recreation Plan 2016-2020, Iron County prepared a number of goals and objectives to address the outdoor recreational needs of the residents. The goals and objectives are intended to assist the County Board and other community leaders in implementing actions deemed important and in the best interest of the County. It is imperative that the goals and objectives continue to be implemented.

GOALS AND OBJECTIVES

GOAL

The Outdoor Recreation Plan shall serve to meet their varied recreation needs of Iron County residents and visitors while at the same time protecting, conserving, and enhancing the County's natural, historical, and cultural resources.

FACILITIES

OBJECTIVE 1.0:

Provide high quality recreation facilities for all users.

Policy 1.1

Improve and maintain existing facilities.

Policy 1.2

Develop new recreational facilities that will expand recreational opportunities for all residents and visitors.

Policy 1.3

Park and recreation facilities shall provide opportunities for all persons regardless of race, creed, age, sex, or economic status.

Policy 1.4

Develop, improve and maintain recreational facilities according to the Americans with Disabilities Act standard.

Policy 1.5

Encourage communities and local school districts to cooperate in the development of community recreational and playground facilities.

Policy 1.6

Measure the economic impacts provided by high quality recreation facilities in Iron County.

Policy 1.7

Include an educational component with recreational facilities, where appropriate.

OPPORTUNITES

OBJECTIVE 2.0:

Provide a network of parks and recreation areas that offer a diversity of high quality recreational opportunities.

Policy 2.1

Explore alternatives to expand recreational opportunities and programs throughout Iron County.

Policy 2.2

Expand recreational opportunities by proactively developing partnerships with public agencies and private entities.

Policy 2.3

Ensure balance of use, enjoyment and separation where appropriate between motorized and non-motorized modes of recreation.

Policy 2.4

Encourage/coordinate the multiple uses of recreational land, areas or facilities.

Policy 2.5

Measure the economic impacts of recreational opportunities and programs in Iron County

Policy 2.6

Include an educational component with outdoor recreational opportunities and programs, where appropriate.

RESOURCES

OBJECTIVE 3.0:

Protect, conserve and enhance natural, historical, and cultural resources.

Policy 3.1

Minimize recreational impacts to natural, scenic and historical resources.

Policy 3.2

Provide an appropriate level of access to publicly-owned areas unique in natural, historical or cultural resources.

Policy 3.3

Partner with communities, area school districts and other organizations to achieve a high level of educational benefits from the county's unique natural, historical and cultural resources.

Policy 3.4

Promote economic sustainability through natural, historical, and cultural resources protection.

PROMOTION

OBJECTIVE 4.0

Promote outdoor recreation in Iron County.

Policy 4.1

Improve funding opportunities for outdoor recreation

Policy 4.2

Focus on developing and maintaining partnerships to promote outdoor recreation in Iron County.

Policy 4.3

Improve public access to data and information about outdoor recreation in Iron County.

Policy 4.4

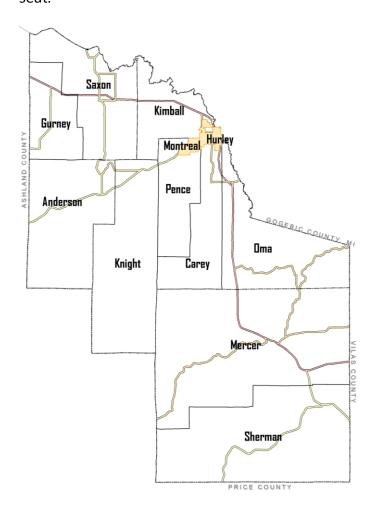
Promotional efforts should include an educational component, where appropriate.

DESCRIPTION OF THE PLANNING REGION

SOCIAL CHARACTERISTICS

PHYSICAL SETTING

Iron County is located in northern Wisconsin and borders the south shore of Lake Superior and the Upper Peninsula of the State of Michigan. Iron County borders the counties of Ashland, Price, and Vilas in Wisconsin, and Gogebic County in Michigan. Iron County is 757.23 square miles in size and had a 2019 estimated population of 5,687. Local units of government within Iron County include ten civil towns and two cities. The City of Hurley is the largest municipality in the county and is the county seat.





2019 Population: 5,687

Median Age: 54 Years

Land Area: 757.23 mi²

Water Area: 162.01mi²

Percent Public: 51.6%

Percent Private: 48.4 %

County Forest: 176,214 Acres

State Land: 85,738 Acres

Private Lands Open to Public Recreation: 64,205

Acres (2015)

Public Land Per Capita: 46

Acres/person (Statewide 1.2 Acres/Person)

Number of Lakes: 494

Miles of Shoreline: 740

Miles of Streams: 633

Miles of Trout Streams: 304

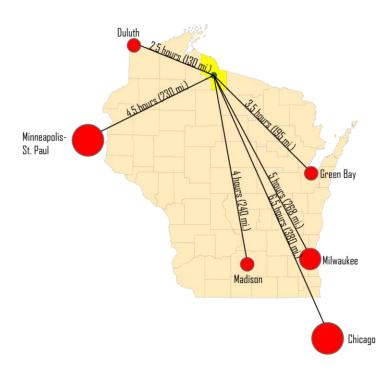
Direct Visitor Spending

(2014):

\$19 million (64th of 72 Counties)

Tourism Employment (2014):

264



Situated in the remote northern tier of Wisconsin, Iron County is one of the least densely populated counties in the state. Iron County is generally 4 or more hours, by vehicle, to major regional population centers.

POPULATION CHARACTERISTICS

NOTE: 2020 Census data was not available at the time of this writing.

Since the creation of Iron County from Ashland and Oneida Counties in 1893, the county's population has been quite erratic. The population increased the most in the ten years from 1910 to 1920, gaining 1,955 people, and sustained its greatest loss from 1940 to 1950, losing 1,335 residents. Recent data suggests the county's population has stabilized.

Figure 1: Iron County: Population 1990-2010

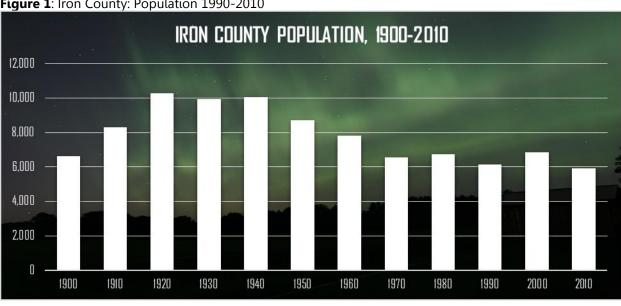
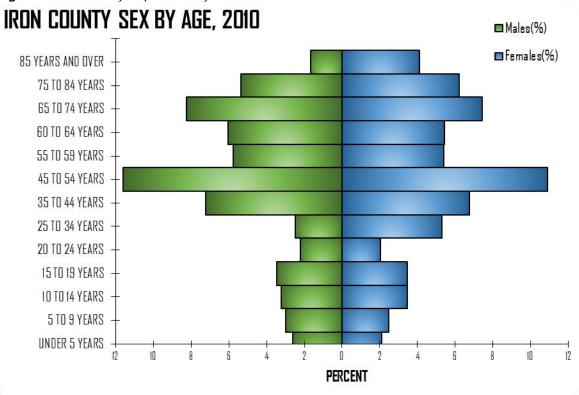


Figure 2: Iron County Population Pyramid



The population distribution of Iron County residents across age classes is reflective of many rural counties in northern Wisconsin. The graphical depiction of sex by age reveals a top-heavy structure, indicative of an aging population. A classic pyramidal shape is indicative of a young, rapidly growing population.

Table 1: Iron County Demographic Change, 2000-2010

Age Category	Absolute Change: 2000-2010	Percent Change: 2000-2010
Under 5	-61	-22.3%
5 to 14	-237	-30.1%
15 to 24	-171	-25.2%
25 to 34	-1241	-73.3%
35 to 44	-439	-40.8%
45 to 54	48	4.9%
55 to 64	170	19.8%
65 to 74	-92	-11.4%
75 to 84	-47	-8.2%
84 and over	50	23.5%

Source: U.S. Census Bureau, American FactFinder

The recreational needs of all Iron County age groups will be represented in this plan. Generally speaking, older residents are interested in more passive recreation, such as enjoying scenic views through the provision of seating and benches that allows for the enjoyment of nature trails and paths. Younger people tend to enjoy more active recreation, such as fishing and fitness trails and motorized recreation. Families often enjoy a broad range of activities such as camping and picnicking as well as motorized recreation.

POPULATION PROJECTIONS

Table 1.2 shows population projections for Iron County from 2010 to 2030. These projections are based on past and current population trends and are intended to be a baseline guide for county decision makers. The projections indicated that Iron County will experience a slow decline in population over the next 25 years. Although Iron County is "projected" to decline in population over the next 25 years, many feel that the county will actually increase in population like it has over the last decade.

Table 2: Population Projections

Year	Iron County
2020	5,680
2030	5,970
2040	5,420
Absolute Change 2010-2040	-496

Source: http://www.doa.state.wi.us/Divisions/Intergovernmental-Relations/Demographic-Services-Center/Wisconsin-Population-Projections/

RECREATION AND COUNTY ECONOMICS

In 2015, there were 1,945 jobs in Iron County (EMSI, 2015). A total of 648 (33.3%) jobs fall within the tourism and recreation-related categories of retail trade, accommodation and food services, real estate and rental/leasing, and arts entertainment and recreation. This means that one out of every three jobs in Iron County is either partially or wholly dependent upon tourism and recreation.

Table 3: Employment by Industry, 2015

Industry	2015 Jobs
Government	347
Retail Trade	261
Accommodation and Food Services	245
Health Care and Social Assistance	231
Construction	210
Manufacturing	183
Real Estate and Rental and Leasing	90
Wholesale Trade	60
Arts, Entertainment, and Recreation	52
Professional, Scientific, and Technical Services	50
Transportation and Warehousing	49
Other Services (except Public Administration)	42
Finance and Insurance	35
Administrative and Support/Waste Management and Remediation	33
Crop and Animal Production	20
Mining, Quarrying, and Oil and Gas Extraction	16
Information	11
Management of Companies and Enterprises	<10
Educational Services	<10

EMSI, 2015

Gross Regional Product (GRP) is a measurement of total economic output. GRP is defined as the market value of all final goods and services produced by all firms in a regional economy. In 2013, the total GRP for Iron County was \$207.1 million, resulting in \$129 million in earnings, \$15.2 million in taxes on production and \$63 million in property income. The total GRP for tourism-related categories was \$58 million, or 28% of total county GRP.

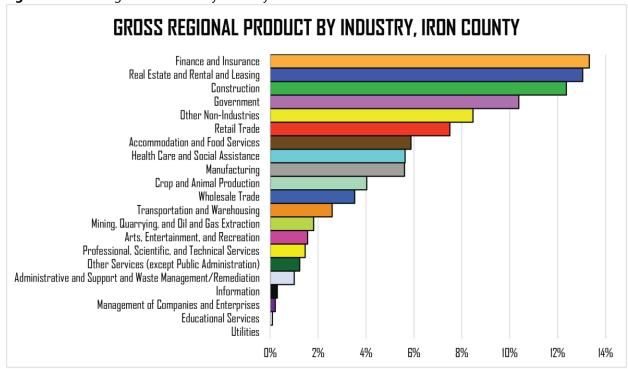


Figure 3: Gross Regional Product by Industry

According to the Wisconsin Department of Tourism, direct visitor spending was \$19 million in 2014. Total business sales related to recreation and tourism were \$26.1 million, while the total labor income was \$4.7 million. State and local tax revenue generated by tourism was \$2.4 million.

In Iron County, forestry is the largest employer in the county, providing 15.4% of all jobs. Forestry and logging account for \$3.3 million in output and \$1.3 million in value-added economic impacts. Sawmills and wood products provide \$77.7 million in total output and an additional \$18.5 million in value added impacts.

County forests are essential to Wisconsin's forest products industry and economy. Each year, these lands generate anywhere from \$25 to \$30 million in timber revenues for counties and towns. Statewide, approximately 16,000 jobs and \$4.6 billion in forest products production result from the timber harvested from county forests. County forests also provide many recreation and tourism opportunities.

Revenues from county forest lands is an important part of the county's annual budget portfolio. Under Wisconsin's Severance Tax Law, 10% of the gross revenue generated by timber sales on County Forest must be paid to towns. These individual payments are based on the acreage of county forest within each town.

ECONOMY

In addition to having one of the highest unemployment rates in the state, Iron County also has some of the lowest incomes in the state. As shown in Table 1.7, annual average wages earned by workers in Iron County in 2007 fell short of the statewide average for all industry sectors. Workers employed in the industry sectors of Manufacturing, Financial Activities, and Professional & Business Services received less than 60 percent of the State of Wisconsin average for workers in those same fields. Workers in the Construction industry sector earned the highest annual wage followed by the Public Administration industry.

Table 4: Annual Average Wages by Industry Division

made ways sy made	Iron County Average Annual Wage	State Average Annual Wage	Percent of State Average
All Industries	\$26,162	\$41,985	62.3%
Construction	\$32,035	\$51,670	62.0%
Education & Health Services	\$33,379	\$43,781	76.2%
Financial Activities	\$21,827	\$58,493	37.3%
Information	ND	\$56,015	NA
Leisure & Hospitality	\$12,868	\$15,221	84.5%
Manufacturing	\$27,968	\$52,413	53.4%
Natural Resources	\$57,579	\$33,047	174.2%
Other Service	ND	\$23,598	NA
Professional & Business Services	\$26,668	\$49,451	53.9%
Public Administration	\$33,011	\$42,198	78.2%
Trade, Transportation, Utilities	\$23,361	\$35,946	65.0%

Sources: Wisconsin Dept. of Workforce Development-Iron Co Workforce Profile 2012. ND = Non Disclosable—data do not meet BLS or State agency disclosure standards

PHYSICAL CHARACTERISTICS

TOPOGRAPHY

Iron County is divided by the Penokee-Gogebic Range, two parallel ridges running southwesterly from Hurley, that separate the Lake Superior lowlands to the north from the Northern Highland Peneplain to the south. This geologic feature is part of a large regional landscape that extends eastward to the Keweenaw Peninsula in the Upper Peninsula of Michigan. Ore deposits were mined extensively in these highlands from the 1880's through the 1960's. The northern third of Iron County slopes generally downward from the Penokee Range northward to Lake Superior, forming a large coastal plain. Numerous rivers and streams bisect this area. To the south of the range, the northern rim of the Northern Highland Peneplain begins its gradual rise. This region contains undulating gravely pitted outwash containing many lakes and wetlands. The highest elevation found in Iron County is approximately 1,877 feet above sea level at the former Pleasant Lake Lookout in Section 34, T44N-R1E in the Town of Knight. The lowest elevation of 603 feet above sea level is found at the Lake Superior coast in the Town of Saxon. Information related to topography was obtained through the United States Geological Survey.

GLACIAL GEOLOGY & SOILS

With the exception of the outcrop areas, all of Iron County is covered with a variety of glacial deposits. Clay deposits cover most of the northern end of the county and ground and end moraine glacial till deposits cover most of the center of the county. Pitted outwash covers the southern part of the county, and outwash is found in narrow areas, primarily stream beds. The clayey deposits consist of mostly clayey till, covered by a thin layer of clayey lake deposits in a few areas. The ground and end moraine till deposits consist of a mixture of sand, gravel, boulders, silt and clay. Most of these deposits in the county have a high proportion of sand except for end moraine deposits in the far northern part of the county which are mostly clayey till.

Soil survey interpretations are provided for specific soil uses. Interpretations for each soil use are based on a set of interpretative soil properties. Soil suitability ratings are usually made on the basis of restrictive soil interpretative properties such as slope, occurrence of internal free water, and texture of surface horizons. A rating of "very limited" indicates that the soil has one or more features that are unfavorable for the specified use. A rating of "moderately limited" indicates that the soil has features that are moderately favorable for the specified use. These limitations can be sometimes be overcome through special designs or planning.

Camp areas require site preparation, such as shaping and leveling the tent and parking areas, stabilizing roads and intensively used areas, and installing sanitary facilities and utility lines. Camp areas are subject to heavy foot traffic and some vehicular traffic. The ratings are based on the soil properties that affect the ease of developing camp areas and the performance of the areas after development. Slope, stoniness, and depth to bedrock are the main concerns affecting the development of camp areas.

In general, soil limitations for camping areas and trails in Iron County are primarily due to wetness and ponding (wetlands), slope, and sandiness.

BEDROCK GEOLOGY

Iron County is underlain by three general bedrock formations. Sedimentary rocks, which include sandstone, shale and conglomerate, are found under the extreme northwest corner of the county. Under the area along and to the north of the Gogebic Range are lava flows, formed mostly of basalt and crystalline rocks consisting of steeply dipping and complexly faulted layers of slate, iron formation and dolomitic marble. The remainder of the county is underlain by undifferentiated crystalline rocks. Numerous bedrock outcrop areas exist in the county, especially along streams, in the Hurley-Montreal area along the Gogebic Range, in the Saxon Harbor area and in an area west of Mercer. Depths to bedrock vary widely in the county from over 400 feet in the northwest corner to less than 50 feet in and around the Gogebic Range and other areas.

WATER RESOURCES

Water resources are an important component of the natural landscape. These dynamic resources provide many benefits to both humans and wildlife. Lakes, rivers, streams, waterfalls, wetlands and floodplains are part of a natural cycle and provide many outdoor recreational opportunities. These resources not only provide direct recreational opportunities, such as fishing and boating, but they also enhance wildlife habitat that offer wildlife hiking, viewing and hunting activities.

CLIMATE

The climate of Iron County is separated into two general classifications: a *lake modified continental* climate along the Lake Superior shoreline area and a continental climate throughout the rest of the county. The continental climate is generally characterized by hot summers and cold winters. This pattern is modified along the Lake Superior coast by the cold lake waters that serve to moderate summertime temperatures and increase wintertime temperatures. Average temperatures in Iron County range from 13° F in January to 67° F in July. Average temperatures along the lakeshore can be as much as 10-15° cooler in the summer and slightly warmer during the winter months.

Average annual precipitation varies from about 36 inches in the Penokee highlands of north central Iron County, to 32 inches along the lake and in the far southern part of the county. Average annual snowfall ranges from 160 inches at Hurley to 80 inches in the southwestern part of the county. Lake enhanced winter storms produce generally higher snowfalls across northern Iron County, particularly in areas of high elevation.

LAND OWNERSHIP

Land ownership has a significant impact on the natural resource base by influencing development patterns, land use, management, policy, and public use/access.

Table 5: Land Ownership

Total Area	514,292 acres
County	176,214 acres
Federal	0 acres
State	85,738 acres
Municipal	3,012 acres
Tribal Lands	16,982 acres

Sources: Iron County GIS

SUPPLY

OUTDOOR RECREATION INVENTORY

Table 6: Inventory of Existing Recreational Facilities

Table 6: Inventory of Existing Recreational Facilities											
	TABLE	TRASH CAN	GRILL	SHELTER	DOCK	LANDING	TOILET	PLAYGROUND	SHOWER	CAMPING	SWIMMING
COUNTY PARKS											
Lake of the Falls	✓	✓		✓	✓	✓	✓		✓	32	✓
Schomberg Park	✓	✓		✓			✓		✓	14	
Weber Lake	✓	✓		✓	✓	✓	✓	✓	✓	11	✓
Saxon Harbor	✓	✓	✓	✓	✓	✓	✓	✓	✓	31	✓
Potato River Falls	✓	✓		✓			✓			7	
CITY PARKS											
Al Riccelli Park	✓			✓			✓	✓			
Veteran's Memorial Field		✓					✓				
Cary Road Park							✓	✓			
Albert C. Morzenti Sr. Memorial Park	✓	✓	✓					✓			
Slugger Baron Park	✓							✓			
Gile Park on Gile Flowage	✓			✓	✓	✓	✓	✓			✓
Dan Young Park								✓			
TOWN PARKS											
Carow Community Park	✓			✓			✓	✓			✓
Upson Community Park	✓			✓			✓			✓	
Kimball Park	✓			✓			✓	✓		✓	
Kimball Town Baseball Field							✓				
Oma Town Park	✓			✓			✓	✓			✓
STATE CAMPGROUNDS											
Sandy Beach Campgrounds	✓					✓	✓			37	✓
Turtle Flambeau Flowage Islands	✓						✓			✓	
PRIVATE CAMPGROUNDS											
Frontier Bar Campgrounds	✓						✓	✓		✓	
Loon Lagoon Campground										✓	

There are many recreational facilities owned and managed by the towns, county and state that are available to residents and visitors of Iron County. In addition to the maintained recreational facilities, county forests and bodies of water also provide countless recreational opportunities. In addition to the campgrounds, the public is allowed to set up and camp on the County Forest for up to two weeks in the same location.

COUNTY PARKS



Figure 4: County Parks

Lake of the Falls

A 40-acre county park and campground (32 units) located at the beginning of the Turtle Flambeau Flowage, 6 miles west of Mercer on County Road FF. Facilities include picnic area, tables, fire rings, drinking water, restrooms, showers, swimming, boat ramp, fishing, pavilion, electrical hookups, dumpstation, and a caretaker.

Schomberg Park

A 160-acre county park and campground (14 units) located off Highway 51 in the Town of Oma along Layman's Creek. Facilities include a restrooms and showers, pavilion and picnic area, tables, fire rings, electrical hookups, drinking water, dump station, ATV wash station, ATV trail access. Schomberg Park also has a 1.7 mile snowshoe trail loop with parking available in the winter.

Weber Lake

This County Park and campground (12 units) is located west of Hurley off County Road E in the Town of Anderson. The park consists of ten acres with a picnic area, tables, fire rings, drinking water, pavilion, restrooms, changing rooms, boat ramp, fishing, swimming and electrical hookups.

Saxon Harbor

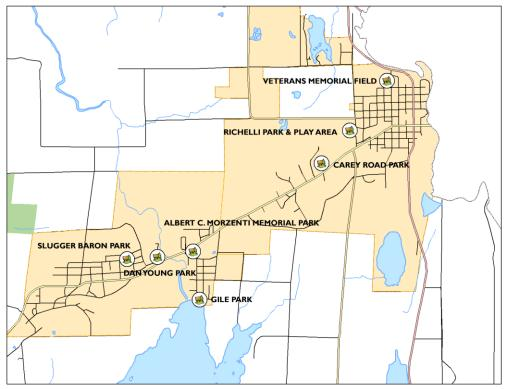
This County Park and campground (31 units) is at Lake Superior, north of U.S. 2 off Highway 122 and County Road A. The Harbor includes 81 slips for boats up to 45 feet long, 12 transient moorings, three boat launches, parking for 50 trailers, gas & fuel for sale, boat septic system pump out, water, boat-lift, restroom and shower facilities and dump station. Picnic tables, a pavilion, playground, fire rings, electrical hookup and swimming area are available. ATV trail access. In 2016 the entire campground and marina were destroyed in a flood. The campground and marina were rebuilt and opened in 2020.

Potato River Falls

Located two miles west of Highway 169 in the town of Gurney, rustic campsites (7 units) with fire rings & picnic tables are available at Potato River Falls. Hiking/biking trails, restrooms, picnic tables and a pavilion surround the waterfalls and trout fishing possibilities.

CITY PARKS

Figure 5: City Parks



Al Riccelli Park

This five-acre community park is located at 805 Maple Street in the City of Hurley. Facilities include playground equipment, picnic tables, basketball court, pavilion and restrooms. Little League fields are located adjacent to Riccelli Park, which includes bleacher seating and a concession stand.

Veteran's Memorial Field

Located on Fifth Avenue in Hurley, Veteran's Memorial Field offers opportunity for various forms of recreation. A football field with two large sets of bleachers offers a location for home football games in the fall accompanied by concession stands, restrooms and locker room facilities. Also, at Veteran's Memorial Field, there are basketball and tennis courts for public use.

Cary Road Park

This park is located off Highway 77 in the City of Hurley. Facilities include a softball field, volleyball court, horseshoe pits, bocce ball court, playground equipment, combination concession stand/restrooms and a paved walking trail.

Albert C. Morzenti Sr. Memorial Park

This 10-acre park is located on Highway 77 in the City of Montreal. The west fork of the Montreal River flows along this park near the picnic area. Facilities include picnic tables, grills, swing set, trash containers, and a historical marker commemorating the site of the world's deepest iron mine. Montreal baseball fields are adjacent to this park.

Slugger Baron Park

Located on Ohio Avenue in the City of Montreal, this park consists of picnic tables and new

playground equipment.

Gile Park of Gile Park Flowage

Gile Park is a park owned by the City of Montreal, located west of Hurley on Hwy 77, left into Gile to Flowage. The park has a picnic area, tables, fireplaces, drinking water, pavilion, restrooms, changing rooms, slide and swings, swimming, boat launching ramps and fishing.

Dan Young Park

Located in the City of Montreal. The park includes a local softball field, swing sets and other play equipment.

TOWN PARKS



Figure 6: Town Parks

Carow Community Park

This town park is located on County Road J on Grand Portage Lake in Mercer. Facilities include a picnic area, tables, fireplaces, pavilion, and restrooms, swimming area, playground equipment, bike racks, ball field and paved walking track.

Upson Community Park

This town park is maintained by the Town of Anderson, and is located on the Potato River west of Upson. Facilities include picnic area, tables, fireplaces, pavilion, restrooms, overnight camping, electrical hookups, waterfall and trout fishing.

Kimball Town Park

The Kimball Town Park west of Hurley and south on Park Road on the Montreal River offers a beautiful view of Kimball Falls. Other facilities include a picnic area, tables, fire rings, pavilion, restrooms, overnight camping, trout and walleye fishing, walking trails, and kayak options.

Kimball Town Baseball field

The Town of Kimball owns a baseball field situated on US Highway 2. This facility includes fences and an outhouse. This field has been neglected over the years and is in need of maintenance before any future use.

Oma Town Park

This town park located on County Road G is found on Pine Lake. Facilities include picnic area, tables, fireplaces, pavilion, restrooms, swimming and a playground.

PRIVATE CAMPGROUNDS



Frontier Bar Campgrounds
Camping options can be four

Camping options can be found just behind the Frontier Bar in Cedar off Highway 2. Facilities include fireplaces, drinking water, restrooms, picnic area and tables. Sewer, electrical, water, laundromat and pull thru sites are available to RVs. Easy access to ATV trail 2.

Loon Lagoon Campground

Located two blocks east of Highway 51 in Mercer, Wisconsin, on the outlet of Grand Portage Lake. It is an open, grassy park within walking distance of stores and restaurants. The grounds are centrally located for day trips and fishing in historic Iron County. Camping on Grand Portage Lake can be found at 2580 Margaret St., Mercer.

Figure 7: Private Campgrounds

STATE CAMPGROUNDS



Figure 8: State Resources

Sandy Beach Campgrounds

This state campground is located on Powell Marsh Road in the northeastern corner of the Town of Sherman. Facilities include rustic campsites, toilets, tables, picnic area, fire rings, drinking water, swimming and a boat launch. Maps are available at the Mercer Ranger Station and the Mercer Area Chamber of Commerce or by visiting the DNR web site. (http://dnr.wi.gov/topic/lands/turtleflambeau/) Boat launches are available in several locations.

Turtle Flambeau Flowage Islands

The Turtle Flambeau Flowage offers excellent fishing, canoeing and kayaking opportunities. Six group sites on Big Island are available by reservation only. There is a fee for these sites. Reservations can be made by contacting Reserve America or the WDNR website.

WATERFALLS



Figure 9: Waterfalls

Superior Falls - 90 feet

Montreal River (Lake Superior/Saxon Area)

Potato River Falls – 90 feet

Potato River (Gurney Area)

Peterson Falls - 35 feet

West Branch Montreal River (Gile Area)

Upson Falls – 18 feet

Potato River (Upson Area)

Gile Falls – 15 feet

West Branch Montreal River (Gile Area)

Shay's Dam Falls - 15 feet

Turtle River (Mercer Area)

Kimball Falls – 10 feet

West Branch Montreal River (Hurley Area)

Lake of the Falls – 10 feet

Turtle River (Flambeau Flowage Area)

Rock Cut Falls – 15 feet – (No Public Access)

West Branch Montreal River (Hurley Area)

Spring Camp Falls – 20 feet

East Branch Montreal River (Hurley Area)

Wren Falls – 15 feet

Tyler Forks River (Gurney Area)

Foster Falls – 25 feet

Potato River (Gurney Area)

Rice Lake Falls – 10 feet

Turtle River (Mercer Area)

Rouse Falls – 15 feet

Rouse Creek (Upson Area)

Little Balsam Falls – 8 feet

Tyler Forks River (Upson Area)

Saxon Falls – 78 feet

Montreal River (Lake Superior/Saxon Area)

NON-MOTORIZED TRAILS

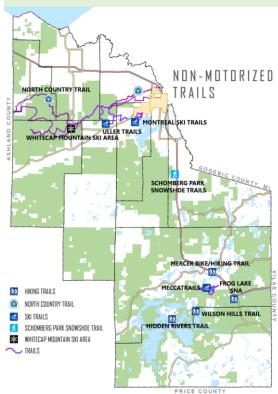


Figure 10: Non-Motorized Trails

Non-motorized recreational facilities in Iron County include scenic hiking and walking trails, off-road biking, cross country ski trails, and canoe routes. What follows is a listing and descriptions of current and proposed non-motorized trails in Iron County.

MECCA Trail

The MECCA (Mercer Cross-Country Association) Trail system is located in the Town of Mercer and consists of hiking, snowshoeing and cross-country ski trails. These trails also serve as hunter walking trails in the fall. There a 3 miles of looping snowshoe trails and new boardwalks for summer hiking. MECCA grooms 20 km for skiing through the woods and around the Little Turtle Flowage. The trails are on Iron County Forest and State lands. The club operates a log chalet at the main trailhead 2 miles off Hwy 51 on the south side of Mercer, via Beachway Street.

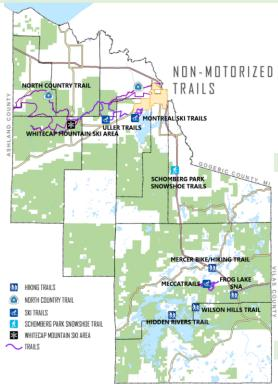
Flambeau Trail

The Flambeau Trail was the key transportation route for Native Americans long before European exploration. Later, the trail hosted voyagers, fur traders and settlers during their journeys throughout the region. The Flambeau Trail crossed the Continental Divide linking the Lake Superior and Mississippi watersheds. Today, the Flambeau Trail is used as an auto tour highlighting historic sites along the trail.

North Country Trail

The North Country National Scenic Trail is a premier footpath that stretches more than 4,000 miles to link communities and wilderness areas across seven northern states. Wisconsin has the smallest distance of any of the seven states the North Country Trail crosses, and the second smallest amount of trail developed to date. The trail crosses from Michigan on Hwy 122 Ironwood into Saxon and into Ashland County near Copper Falls State Park on Hwy 169.

NON-MOTORIZED TRAILS CONT...



Historic Montreal Ski Trails

The Historic Montreal Ski Trails are 11km of trails located in Montreal and Pence, WI. Trails are groomed for classic skiing with room for snowshoers, walkers and dogs. The trail winds through remnants of the old Montreal Mine.

Interpertive signs highlight a few of the mining era artifacts that remain along the trail. The trail is maintained by Penokee Ranger volunteers.

Uller Trail

The Uller Trail is part of the Nordic Ski Trails system and is located along the Penokee Range from Pence and Iron Belt to Weber Lake. Three loops have recently been constructed and are accessed from Weber Lake. Improved signage and a warming cabin have been added. The trail's terrain is hilly and remote and is approximately 23 km in length. Iron Co Forestry & Penokee Ranger volunteers maintain the trail.

Pines and Mines Mountain Bike Trail System

This trail system offers 300 miles of marked and mapped mountain biking opportunities in the abundant public lands of Iron County and the nearby Ottawa National Forest.

Hidden Rivers Nature Trail

This interpretive trail is located at Fisherman's Landing on the Turtle Flambeau Flowage in the Town of Mercer. The trail is two miles long and includes signage describing the history and resources of the Flowage.

Downtown Mercer Biking/Walking Trail Project

A paved hiking/biking trail has been constructed from the Mercer Chamber of Commerce on Hwy 51 in Mercer for 7.8 miles and into Vilas County hooking up with the 52 miles Heart of Vilas Trail System. The next segment planned is from the Mercer Chamber to Carow Park. A following segment would be from Carow Park to CTH J and CTH W.

NON-MOTORIZED TRAILS CONT...

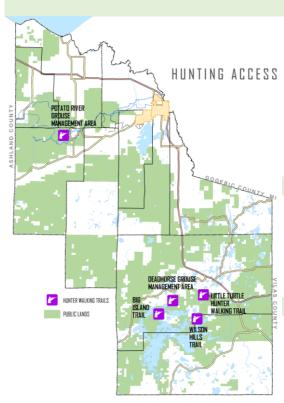


Figure 11: Hunting Access

Schomberg Park Snowshoe Trail

Two loops totaling 1.7 miles of snowshoe trail. Parking is available on the south parking lot. Future plans include bridges over the creeks in order to allow grooming for ski trails. This trail may also be used as a hiking trail in the summer.

Hunter Walking Trails

The Iron County Forestry Department has received a grant from the Ruffed Grouse Society to map and print hunting trails throughout Iron County on the County Forest. This project began in 2009 and continues on.

Deadhorse Trail

This hunter walking trail is located off of Popko Circle West in the Town of Mercer. The trail includes interpretive and informational signs about grouse habitat management and a deer/hare exclosure. It is managed in cooperation with the Ruffed Grouse Society.

MOTORIZED TRAILS

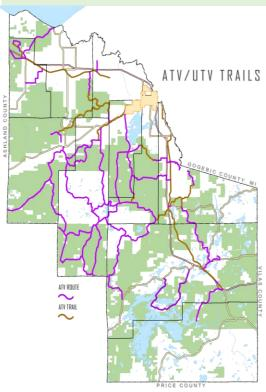


Figure 12: ATV/UTV Trails



Figure 13: Snowmobile Trails

ATV Trails

Iron County boasts one of Wisconsin's largest ATV system starting in the Hurley area, with more than 250 miles of trails and routes to take riders deep into the heart of Iron County. Along the routes, motorists will find a variety of pit stops offering food, beverages, gas, lodging and scenic outlooks. For maps on Iron County's ATV trails, contact the Iron County Development Zone Council or the Hurley and Mercer Chamber of Commerce.

The Iron County Forestry Department, along with the Iron County ATV Association and Mercer Dusty Loons, maintains 120 miles of ATV trails throughout the County. The Forestry Department also contracts with the White Thunder Riders and Mercer SnoGoers to maintain 167.5 miles of winter ATV trails.

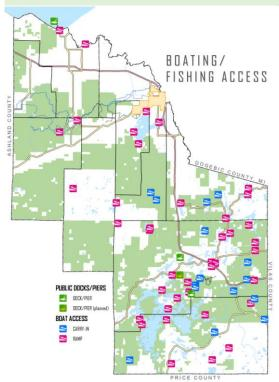
Snowmobile Trails

Over 300 miles of well-groomed, uncrowded snowmobile trails traverse Iron County. Unmatched beauty, with a unique microclimate, along with the most reliable snow in the Midwest guarantees Iron County snow even when other areas are without hence Governor Doyle's designation of Iron County as the Snow Capital of Wisconsin in 2009. In 2019, Iron County was designated a Snowmobile Friendly County.

Iron County's snowmobile trails connect and incorporate many of the county's historic communities, transportation corridors, mining and lumbering sites, as well as plenty of forests and lakes. As with the ATV trail system, varieties of establishments offer food, beverages, gas and lodging along the journey. Experienced riders may visit scenic outlooks.

The Iron County Forestry Department contracts with the White Thunder Riders and the Mercer SnoGoers to maintain 303 miles of snowmobile trails throughout the County.

FISHING



Boat Landings

There are a number of boat landings found within Iron County. Many are county and state owned, offering access to spectacular lakes as large as Lake Superior and as small as Lake Obadash. The number of landings located at each lake is listed. Depending on the lake, landings may be paved or rustic and vary from powerboat use to canoe.

Figure 14: Boating/Fishing Access

Table 7: Iron County Lakes with Public Boating Access

Lake	Lake	Lake
Bass Lake	Lake Obadash	Randall Lake
Bearskull Lake	Lake of the Falls	Sandy Beach Lake
Beaver Lake	Lake One	Saskatoon Lake
Brandis Lake	Lake Six	Saxon Falls
Cedar Lake	Little Moose	Saxon Harbor
Deer Lake	L. Turtle Flowage	Shay's Dam
Deer Tail Lake	Long Lake	Shirley Lake
Du Page Lake	McDermott Lake	Spider Lake
Echo Lake	Mercer Lake	Tamarack Lake
Fisher Lake	Moose Lake	Trude Lake
Fox Lake	Mud Lake	Turtle Flambeau
Gile Flowage	North Bass Lake	Twin Lakes
Grand Portage Lake	One Man Lake	Upson Lake
Hewitt Lake	Owl Lake	Weber Lake
Island Lake	Pike Lake	Wilson Lake
Lake Evelyn	Pine Lake	
Lake O'Brien	Plunkett Lake	

Source: Wisconsin Department of Natural Resources, 2016. Statewide inventory of public boat access and fishing sites. *Note: Public access data may not be complete and additional access points may exist.*

BICYCLING



Figure 15: Bike Routes

Bike Routes

The Wisconsin State Bike Map, published and distributed through the Bicycle Federation of Wisconsin, identifies and classifies state and county roads in terms of their bicycling conditions. The bicycle map for Iron County can be accessed on the WisDOT web site at

http://wisconsindot.gov/Documents/travel/bike/bike-maps/county/iron.pdf

GOLF



Figure 16: Golf Courses

Eagle Bluff Golf Club

Public, 18-hole golf course located in Hurley. The course features 5,870 yards of golf from the longest tees for a par of 70.

Skye Golf Course

The 18-hole "Whitecap Skye" course at the Skye Golf in the Whitecap Mountains facility in Upson, features 5,320 yards of golf from the longest tees for a par of 70.


Tahoe Lynx Golf Course

This 9-hole public golf course in Mercer opened in 1994 and measures 2606 yards from the longest tees. The course features 3 sets of tees for different skill levels.

SCENIC SITES/POINTS OF INTEREST



Figure 17: Scenic Sites/Points of Interest



Montreal River Canyon

Scenic and remote canyon on the Montreal River in northern Iron County. The canyon's contains high sheer rock walls straddle whitewater rapids (class II – class V) and boulder gardens which make this a destination for adventurous whitewater rafters. Located on private property.

Lake Superior Scenic Overlook

WisDOT overlook and rest area along US Highway 2.

Corrigan's Lookout

Rock outcrop overlooking Upson Lake and the Penokee Hills. Located on Iron County Forest lands, near Upson.

North-South Vista

Scenic views of the Penokee Hills landscape. ATV & snowmobile access via Trail 6.

Balanced Rock

Natural geologic feature located near the midpoint of the Uller Trail. ATV & snowmobile access via Trail 6.

Plummer Mine Headframe

The Plummer Mine Headframe is the last standing headframe in Wisconsin, and is listed on the National Register of Historic Places.

Eagle Bluff Scenic Vista

A spectacular vista of two states and Lake Superior. South of U.S. 2 on County D at the Eagle Bluff Golf Club, one mile west of Hurley.

Montreal Mine Stockpiles and Historical Marker

Neat white frame houses, gently curving streets, and gracious landscaping mark the City of Montreal—the only planned mining company town in Wisconsin.

World's Largest Loon

Statue of Claire d'Loon", the world's largest loon, in front of the Mercer Chamber of Commerce.

Turtle-Flambeau Dam

Dam constructed in 1926 on the Flambeau River which created the Turtle-Flambeau Flowage.

Flambeau Trail

Historical travel trade route trips from La Pointe, on Madeline Island, to Lac du Flambeau, 90 miles to the south.

CCC Camp (Mercer Trail)

Historical site of former Civilian Conservation Corp camp 660 established along the Manitowish River in the Town of Mercer.

PUBLIC ACCESS LANDS

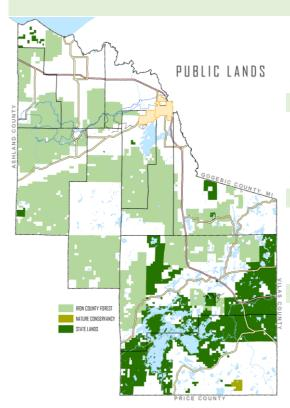


Figure 18: Public Lands

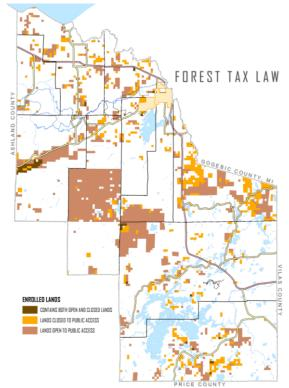


Figure 19: Forest Tax Law Lands

Iron County Forest

Encompassing over 176,000 acres, the Iron County Forest is an actively managed, working forest that provides tremendous recreational opportunities, jobs and timber products.

State Forest

The State of Wisconsin owns and manages over 85,000 acres of public access lands in Iron County, including the 35,500 acre Turtle-Flambeau Scenic Waters Area.

Nature Conservancy Lands

The Bass Lake Preserve in southern Iron County contains a diversity of trees, including aspen, sugar and red maple, yellow and white birch. This area was designated as a State Natural Area in 1986.

Forest Tax Law

Approximately 64,000 acres of privately-owned lands enrolled in Wisconsin's Forest Tax Law programs are open to public access and recreation. These programs encourage sustainable forest management on private lands by providing a property tax incentive to landowners. Two different forest tax law programs currently exist: the Managed Forest Law (MFL) and the Forest Crop Law (FCL).

STATE OWNED AND MANAGED PROPERTIES

Underwood State Wildlife Area (SWA)

Located in the Town of Oma, the Underwood State Wildlife Area is a 1,600 acre stateowned tract managed primarily for wildlife species such as ruffed grouse, deer, woodcock, bears, and wolves. Habitat types found within this area include forested uplands and cedar swamps.

Hay Creek-Hoffman Lake Wildlife Area (SWA)

This SWA encompasses portions of Ashland and Iron Counties. Within Iron County, the Wildlife Area is found within the Town of Sherman and a small portion of the Town of Mercer. The total acreage of this SWA is 13,424 acres, with 7,412 acres in Iron County. This SWA provides habitat for a wide range of wildlife species including ruffed grouse, deer, woodcock, bears, loons, waterfowl, beavers, otters, fishers, coyotes, bobcat, muskrats, ospreys, eagles, and timber wolves.

Moose Lake State Natural Area (SNA)

The Moose Lake SNA encompasses 1,113 acres within the Town of Mercer. This area contains high quality forest with several patches of old-growth hemlock forest. This SNA also contains rare plants and an important warbler breeding area. Frog Lake and Pines State Natural Area (SNA) This 192-acre SNA located in the Town of Mercer features an undisturbed wilderness lake surrounded by old-growth northern dry-mesic forest in a large lowland bordering the Manitowish River. This SNA is located entirely within the Northern Highland American Legion State Forest.

Bass Lake Preserve State Natural Area (SNA)

This 30-acre preserve is located within the Northern Highland American Legion State Forest in the Town of Sherman. This property features a wilderness type lake, conifer swamp and bog and northern hardwoods forest.

Lake Evelyn State Natural Area (SNA)

The Lake Evelyn State Natural Area encompasses 26 acres in Section 23, T44N R3E, in the Town of Oma. This SNA features an undeveloped soft-water seepage lake surrounded by wetlands and upland forest.

Caroline Lake State Natural Area (SNA)

The Caroline Lake SNA is located in T44N-R1W, Section 19, in the Town of Anderson. This SNA encompasses 118 total acres of northern hardwoods, conifer, wetland, and mixed forest. Caroline lake also forms the headwaters of the Bad River and contains unique plant communities and forested wetlands.

Springstead Muskeg State Natural Area (SNA)

The Springstead Muskeg SNA is a large peatland featuring an extensive undisturbed bog located at the headwaters area of the South Fork of the Flambeau River. This SNA encompasses 200 acres in Section 28 of the Town of Sherman.

Powell Marsh Wildlife Area (SWA)

This SWA lies within the boundary of the Northern Highland American Legion State Forest on the western edge of the Town of Sherman. Since 1980, management activities in this SWA have focused on enhancing habitat for waterfowl and sharp-tailed grouse. Total acreage of this SWA within Iron County is approximately 105 acres.

Turtle-Flambeau Flowage State Natural Area (SNA)

This 3,145 SNA is found in the Towns of Mercer and Sherman in Iron County. The Flowage was created in 1926 by the inundation of lowland wetlands and contains numerous unique and varied plant and animal communities.

Turtle-Flambeau Scenic Waters Area

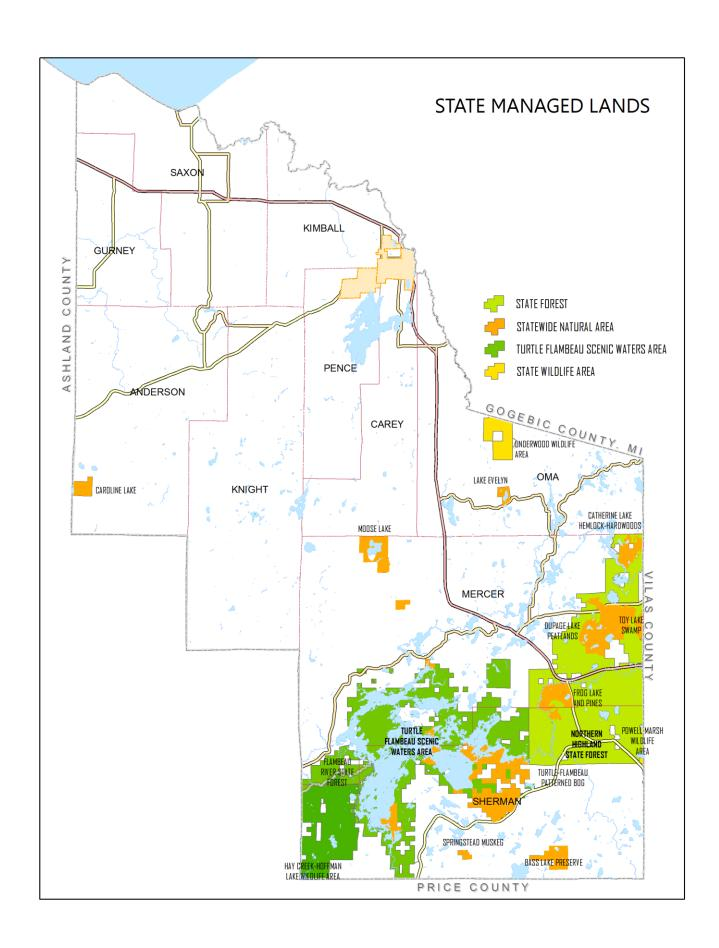
The Turtle-Flambeau Scenic Waters Area contains several thousand state-owned acres of water and miles of undeveloped shoreline. The Flowage itself is a 19,000-acre reservoir with 212 miles of predominantly wilderness shoreline. This area is a popular recreation destination for those seeking fishing and wilderness camping experiences. This area includes the once separate Boot Lake State Wildlife Area.

Northern Highland American Legion State Forest

This state forest was established in 1925 to protect the streamflow at the headwaters of the Wisconsin, Flambeau and Manitowish Rivers. The NHAL State Forest is the largest in Wisconsin, encompassing over 222,000 acres in Vilas, Oneida and Iron Counties. Within Iron County there are approximately 30,000 acres of land within the NHAL State Forest.

Flambeau River State Forest

The Flambeau River State Forest was established in 1930. This forest occupies a total of 90,000 acres of land surrounding the North and South Forks of the Flambeau River. Within Iron County, this forest occupies about 335 total acres.



WAYSIDES/PICNIC AREAS

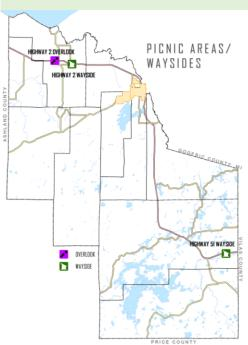


Figure 20: Picnic Areas/Waysides

Highway 2 Overlook (Apostle Islands)

WisDOT overlook along US Highway 2 in the Town of Saxon. No facilities.

Highway 2 Wayside

WisDOT wayside along US Highway 2 in the Town of Saxon. Interpretive signage and limited day-use facilities are present.

Highway 51 Wayside

WisDOT wayside along US Highway 51 in the Town of Mercer.

LOCAL EVENTS/FESTIVALS



Figure 21: Public Events

Iron County Fair

The Iron County Fair is one of the best small county fairs in Wisconsin. Located in the town of Saxon, the fair offers a multitude of activities for every age. Activities include, agricultural exhibits, animals, rides, food, entertainment, midway rides and games, and other fun.

Paavo Nurmi Marathon

Named for the Finnish winner of nine Olympic gold medals in the 1920s, this marathon draws about 300 participants annually. It starts in Upson, WI and finishes in downtown Hurley. It was established in 1969 and is considered to be the oldest running marathon in Wisconsin.

Loon Day

An annual art & craft show in Mercer with more than 250 exhibitors. Loon calling contest (trophies awarded), food, music, dancing, demonstrations, sidewalk and bake sales, face painting for kids and a flea market

SISU Ski Fest (Ironwood, MI)

XC Ski races and snowshoe events, held annually.

Festivale Italiano

Annual family fun event held in Hurley celebrating Italian heritage.

Heritage Festival

Two weeks of events to celebrate Iron County's rich cultural heritage. Held annually.

Musky Fishing Challenge

A catch and release musky fishing tournament that allows the use of both artificial and live bait. Held annually in Mercer

Lupine Junefest

Annual festival held in Mercer, featuring bike/hike tours, live music, arts/crafts, silent auction, photography, informational booth and classic car show.

Mercer Open All-Species Fishing Tournament

Fishing, Trade Show, Demos, and Live Music. Held in Mercer

Saxon Harbor Fishing Tournament

Annual spring fishing tournament on Lake Superior.

Winterfest (MECCA)

Turtle River Pursuit & Snowshoe tour

SHOOTING RANGES



Figure 22: Shooting Ranges

Northwood's Shooting Range

The Northwood's Shooting Range is maintained by the Northwood's Wildlife & Wetlands Club and is open to the public from April 1 to November 30. The range is located five miles south of Mercer, just off Hwy 51 on Range Road. The facility includes a 200-yard rifle and 100-yard pistol range and field course. Shooting events are held weekly throughout the summer.

The Knight Shooting Range

The Knight Shooting Range is located on Snake Track Road, two miles southwest of Iron Belt. This range is open to the public, and shooting benches and target backstops are provided.

PADDLESPORTS



Figure 23: Paddlesports

Inland Lakes and Streams

Iron County has 217 named inland lakes along with 277 smaller, unnamed lakes totaling 29,902 acres of surface water. The county also has 724 miles of perennial streams.

Turtle River Trail

The 27-mile Turtle River Trail connects 17 different lakes. There are many put-in and take-out possibilities on the Turtle River offering a wide variety of trips

Bear River

This trip is tranquil and unspoiled by development. Only one low hazard rapids, better described as a "riffle," will be encountered at the second bridge crossing. The usual put-in is below the outlet of Flambeau Lake. This makes for a 25-mile paddle to the Murray's landing take-out.

Manitowish River

This 20-mile route is a continuation of the popular Manitowish trip that begins at High Lake (Vilas County) at the river's origin on County Road B east of Presque Isle.

Gile Flowage

Gile Flowage, a 3,380-acre lake in northern Iron County, is the last large underdeveloped "Laurentian Shield" lake in Wisconsin. Most of the shoreline is ancient exposed bedrock and the flowage is dotted with bedrock islands reminiscent of the Boundary Waters and Quetico canoe- country region of northern Minnesota.

Turtle-Flambeau Scenic Waters Area

The Turtle-Flambeau Scenic Waters Area encompasses over 38,000 acres with its star attraction being the Turtle-Flambeau Flowage. A voluntary quiet area has been established on approximately the eastern one-fifth of the Flowage.

Montreal River - West Branch

Expert-only paddle route which includes high hazard Class V rapids, dams and inaccessible canyon-like areas.

Lake Superior Water Trail (LSWT)

The LSWT is a network of mapped access points and recreational resources along Wisconsin's Lake Superior south shore. The water trail provides a framework for a wealth of environmental, historical, and cultural experiences accessible along the Lake Superior coastline. A kayak launch is available at Saxon Harbor.

RUSTIC ROADS

RUSTIC ROADS

Figure 24: Rustic Roads

Rustic Road 100

A 13.5 mile designated Rustic Road extending from County Highway G from the Michigan/Wisconsin border, continuing south along County Highway H to Mercer. This route along part of the historic Flambeau Trail is Wisconsin's 100th designated Rustic Road.

OUTDOOR RECREATION NEEDS ASSESSMENT

To ensure that the needs of the public are served by this plan, a significant amount of time has been expressed gaining public input into the plan development. Gaining public input and support is a critical element to assessing the needs, development and implementation of this outdoor recreation plan.

RECREATION NEEDS STANDARDS

The National Recreation and Parks Association (NRPA) and Wisconsin Statewide Comprehensive Outdoor Recreation Plan (SCORP) identify standards for designing recreation facilities. The NRPA suggests that a park system, at a minimum, be composed of a "core" system of parklands, with a total of **6.25 to 10.5 acres** of developed open space per **1,000 population**. The size and amount of "adjunct" parklands will vary from community to community but must be taken into account when considering a total, well-rounded system of parks and recreation areas.

While not classified as parks *per se*, public lands including county and state forestlands provide many of the same park functions in terms of providing open space for a wide range of outdoor activities. Using the NRFA definition, Iron County would need between 37.0 and 59.1 acres of parks to satisfy the demands of county residents. Considering that Iron County has more than 230,000 acres of public recreation land available, the resource is more than sufficient to meet current and projected demands for residents and visitors alike.

PUBLIC INPUT ASSESSMENT

An online survey was developed requesting information from the public regarding their personal interest in the development and maintenance of outdoor recreation in Iron County. On February 25th, 2021, a press release was also submitted and published in the Iron County Miner. Social media was also used to distribute the survey link and solicit comments. The online survey became active on February 25th, 2021 and remained active until April 13th, 2021. A total of 356 unique responses were recorded. A letter was mailed to city and town elected officials on February 25th, 2021, requesting community input in the recreation plan (see appendix). A similar letter of was sent to the following key recreation stakeholders, school districts and interest groups in Iron County.

- Bad River Tribal Council
- ♣ Eagle Bluff Golf Course
- ♣ Fat Tire Bike Club
- Friends of the Gile Flowage
- Frontier Campground
- Gogebic Range Health Foundation
- Hurley Area Chamber of Commerce
- Hurley School District
- ♣ Iron County ATV Association
- ♣ Iron County Development Zone

- ♣ Iron County Lakes & Rivers Alliance
- ♣ Iron County Trail Safety Committee
- Iron County Outdoor Recreation Enthusiasts
- ♣ Iron County Recreation Council
- ♣ Iron County UW-Extension
- ♣ Lac Du Flambeau Tribal Council
- ♣ Loon Lagoon
- ♣ MECCA Ski Club

- Mercer Area Chamber of Commerce
- Mercer Dusty Loons
- Mercer School District
- Mercer SnoGoers
- **♣** NICER
- ♣ North Country Trail Association
- Northern Highland-American Legion State Forest
- Northland Wildlife & Wetlands Club
- Penokee Rangers
- Saxon Harbor Boating Club

- Tahoe Lynx
- ♣ Turtle Flambeau Flowage Business Owners Assoc
- Turtle Flambeau Flowage Lake Association
- Turtle Flambeau Flowage Trude Lake
- ♣ White Thunder Riders
- ♣ Whitecap Resort
- Whitecap Kayak
- ♣ Wisconsin Department of Natural Resources

PUBLIC INPUT SUMMARY

Recreation Uses

Popular outdoor recreation opportunities included:

- ATVing/UTVing
- Waterfall Viewing
- Fishing
- Boating
- Hiking
- Snowmobiling
- Kayaking
- Snowshoeing
- Road/Paved Biking
- Hunting
- Cross Country Skiing
- Camping
- Birding
- Other Water Sports
- Downhill Skiing
- Mountain Biking
- Playgrounds
- Horseback Riding

Key "other" identified recreational uses included hunting/nature activities, running, golfing, geochaching, pickleball, dirt bike/OHM riding.

Facilities Demand

In terms of county-owned and managed facilities, the most visited/used facilities identified in the survey include Saxon Harbor, campgrounds, ATV/UTV trails, boat landings, snowmobile trails, Potato River Falls, and Lake of the Falls County Park. Developed county parks also tended to receive much higher usage/visitation rates than minimally developed or primitive sites. The most popular boat landings included those on the Turtle-Flambeau Flowage, Gile Flowage and Saxon Harbor.

Local waterfalls, Montreal Trails, the Turtle-Flambeau Flowage and the Gile Flowage were the most popular non-county-owned or managed facilities or resources in Iron County.

Facilities Satisfaction

In terms of overall satisfaction with the condition of county-owned and managed facilities, 89 percent of survey respondents said they were either very or somewhat satisfied.

Public Water Access

More than 67 percent of survey respondents indicated that Iron County currently has adequate public water access. Less than 10 percent of respondents stated that there are additional needs for public water access in the county, 25 percent had no opinion. When asked where there were public access concerns, respondents identified the following:

- 1. Gile Flowage CTH C Landing
- 2. Weber Lake Parking
- 3. Montreal River
- 4. Little Oxbow Landing
- 5. Fisher Lake Landing
- 6. Turtle Flambeau Flowage Landings

When asked what improvements were needed at public boat landings and water access points, survey respondents indicated issues related to bathrooms, general maintenance, addition/repair or improvement of docks, piers and slips, more aquatic invasive species signage, concerns with the condition of the boat landing itself and parking.

Campgrounds

Nearly 20 percent of survey respondents felt that there is a need for additional campground facilities in Iron County was adequate. Only 7 percent of respondents felt that improvements are needed to existing facilities while 29 percent felt Iron County had an adequate number of campground facilities. Improvements needed most frequently citied included improving/expanding facilities, providing more utilities such as electric and Internet access and general maintenance concerns. When asked where additional camping facilities are needed, respondents listed the following:

- 1. Gile Flowage
- 2. Remote camping
- 3. Casey Sag area
- 4. Additional ATV/UTV friendly campgrounds

When asked what general concerns they had about county-owned campgrounds, survey respondents most often cited issues related to the camping experience (noise, privacy, visual), need for expanding opportunities (adding additional sites, backcountry opportunities, adding trails, etc.), and additional dump stations.

Snowmobile Trails

Nearly 64 percent of survey respondents felt that Iron County has an adequate number of snowmobile trails. The need for additional signage, addressing safety and trespassing, relocating trails off of routes and private land and onto public land when possible and expanding trails into new areas were commented on most often as concerns.

ATV/UTV Trails

One half (50%) of survey respondents felt that Iron County has an adequate number of ATV/UTV trails. Nearly 20 percent had no opinion and 30 percent felt more trails are needed most often commented in the southern part of the County. The most frequently expressed improvements needed included better signage, trail maintenance and a need for grading to fix rough trails. When asked to provide other concerns regarding ATV/UTV trails, respondents cited adding or expanding trails and allowing multi-use on existing trails (OHV/dirt bikes), the need for additional enforcement, and the need for a special use area with mud, sand, obstacles, etc.

Ski Trails

Nearly 24 percent of survey respondents felt that Iron County has an adequate number of kilometers of cross-country ski trails. Nearly 60 percent of respondents had no opinion. When asked to provide other concerns regarding ski trails, respondents cited the need to expand trails and develop new trails and keeping snowmobiles off of the trails.

Bike Trails

Over 32 percent of survey respondents felt that Iron County needs additional bike trails with 46 percent with no opinion. When asked to identify improvements needed, respondents cited construction of a bike trail between Hurley and Mercer and west to Montreal, the need for mountain bike trails, continue the Mercer trail to CTH J & W and just generally adding more bike trails.

Expanding Recreational Opportunities

Survey respondents were asked to identify recreational opportunities which the county should explore or investigate for possible future development. The most cited opportunity was the expansion of biking across the county, including the development new of trails for both mountain and road biking (paved). Another highly cited activity was the expansion of walking/hiking opportunities, including the development of new hiking/walking trails. Increasing opportunities for dual sport motorcycling was also highly cited. This activity involves motorcycles that are designed for both on and offroad use, which are currently not-permitted on the ATV/UTV trail system. A number of other recreational opportunities were identified including development and/or expansion of:

- 1. Kayak/Canoe
- 2. Other Recreation (swimming, dogsledding, etc.)
- 3. Remote Camping
- 4. Motorcycling
- 5. Horse Trails
- 6. Pickleball
- 7. Nature/Birding
- 8. Disc Golf
- 9. Camping
- 10. Snowshoe
- 11. Shooting Range
- 12. Rock Climbing
- 13. Dog Park
- 14. Skate Park
- 15. Winter Camping

Demographics

Residency of Respondents

- 47% Live in & own property in Iron County
- 1 % Live in but do not own property in Iron County
- 26% Own property but do not live in Iron County
- 27% Do not live in or own property in Iron County

Residency of Respondents living in Iron County

- 27% Mercer
- 8% Oma
- 5.5% Hurley
- 3.5% and less made up each of the other towns

Age of Respondents

- 22% 65+
- 27% 55-64
- 22% 45-54
- 19% 35-44

- 7% 25-34
- 2% 18-24

How far respondents travel to recreate in Iron County

- 36% 1-25 miles
- 15% 26-75 miles
- 9% 76-150 miles
- 13% 151-250 miles
- 24% 251+ miles

How much respondents spend per day recreating in Iron County

- 24% \$0-\$25
- 30% \$26-\$75
- 23% \$76-\$125
- 15% \$126-\$200
- 6% \$201-\$300
- 3% \$301-\$400

Annual household income of respondents

- 17% over \$150,000
- 22% \$100,000 \$150,000
- 20% \$75,000 \$99,000
- 21% \$50,000 \$75,000
- 14% \$30,000 \$50,000
- 4% \$15,000 \$30,000
- 2% Under \$15,000

COMMUNITY INPUT

TOWN & MUNICPAL PARKS AND RECREATION ASSETS

	PUBLIC RECREATION FACILITIES				
MCD	NAME	ТҮРЕ	AMENITIES AVAILABLE	IMPROVEMENTS MADE	
TOWN OF CAREY	Island Lake Boat Landing	Boat Landing	AVAILABLE	(LAST 5 YEARS)	
	Kimball Town Park & Falls	Park	Picnic Tables, Handicap Toilet, Grills, Fire Pits, Basketball Court, Playground Equipment, Handicap Fishing Deck, Pavilion, Electrical Power, Walk-in Accessible, Walking Trail	Bear proof trash cans	
TOWN OF KIMBALL	Softball/Volley ball Field	Field Area			
	Interstate Falls Park	Park		Viewing platform, hiking trail, benches, railings, stairs, kiosk, picnic tables, handicap accessible portapotty, bear proof trash cans	
	Kimball Community Center	Community Center	Multi-use hall, bar, kitchen, basketball court	Playground, benches, picnic tables, lighting upgraded on basketball court, caution & safety signs	
	Community Center	Community Center	Picnic Tables, playground		
TOWN OF KNIGHT	Snake Track Shooting Range	Shooting Range	Shooting Benches	DNR owned	

		PUBLIC RECREATION FACILITIES					
MCD	NAME	ТҮРЕ	AMENITIES AVAILABLE	IMPROVEMENTS MADE (LAST 5 YEARS)			
TOWN OF OMA	Oma Town Park	Park, Boat Landing	Boat Landing on Pine Lake, swimming, Pier, Open space, Pavilion, Picnic Tables, Grills Playground, Paved Parking, Pit Toilets	Extended boat landing pad 12', painted pavilion and pit toilets, updated signage, added 3 grills and 3 picnic tables, new pier			
	Oma Community Forest	80 acres of undisturbed woodland recreation area	Unimproved road access adjacent to US Hwy 51	None			

TOWN & MUNICPAL PARKS AND RECREATION ASSETS PLAN FOR IMPROVEMENTS 2021-2025

	DOOR RECREATIONAL IMPROVEMENTS DESIRED FROM JANUARY 2021 TO DECEMBER AS PLANNED TRAILS OR OTHER NEW RECREATION SITES).
TOWN OF CAREY	Improvements to the Island Lake boat landing are needed.
TOWN OF GURNEY	Improvements to the Community Park, playground equipment, picnic tables and ballfield.
TOWN OF KIMBALL	Expanding our trail system at Interstate Falls.
	Expanding our Community Center.
	Expanding the playgrounds at Community Center and at Kimball Falls Park.
	Improving all existing trail systems.
	Adding new pads at Interstate Falls Park.
	Upgrading small foot bridge at Interstate Falls Park.
TOWN OF KNIGHT	Add picnic tables at the Community Center.
	Construct small pavilion.
TOWN OF OMA	Renovate pit toilets at Town Park.
J. 11.	Replace pavilion at Town Park with modern structure that is ADA compliant.

TOWN & MUNICPAL INPUT ON COUNTYWIDE AND LOCAL RECREATIONAL PLANNING ISSUES

MCD	WHAT ARE THE TOP THREE RECREATIONAL ISSUES FACING YOUR COMMUNITY?	HOW DO YOU PLAN TO ADDRESS THE LOCAL RECREATION ISSUES IDENTIFIED.	ARE THERE OTHER TYPES OF RESOURCES THAT WOULD BE HELPFUL TO YOUR COMMUNITY IN PLANNING & IMPLEMENTING OUTDOOR RECREATION NEEDS?
TOWN OF CAREY			
TOWN OF GURNEY	Lack of cross-country ski trails & walking trails.	Need Funding	More Funding
	Dust from ATV/UTV trails.		
TOWN OF KIMBALL	COVID-19 activity restrictions	We have completed a town survey of residents for further planning.	Funding
	Determining top recreation needs vs Town budget	Searching for opportunities as available.	A centralized county committee or group comprised of representatives from each entity to tackle the issue on a strength through numbers basis.
	Winter recreational opportunities		
TOWN OF KNIGHT	ATV/snowmobile trail & road usage.	Not sure.	
	Trail access from CTH E into Iron Belt		
TOWN OF OMA		Be alert for grant opportunities.	

CLUB/ORGANIZATIONAL INPUT

Wi	WHAT ARE THE TOP THREE RECREATIONAL ISSUES FACING IRON COUNTY?						
CLUB/ORG.	ISSUE 1	ISSUE 2	ISSUE 3	HOW SHOULD RECREATION ISSUES BE STAISFIED?			
MERCER DUSTY LOONS	Lack of promoting our trail system. We have a great trail system, but need to market it more.	We need more trails in southern Iron County, including some challenging ones.	Need a "play area" for ATVs/UTVs.	More advertising & promotion. Open up logging trails in southern Iron Co. Put in a play area with several mud pits and hills.			
NORTH COUNTRY TRAIL ASSOCIATION – HERITAGE CHAPTER	Completion of the North Country National Scenic Trail across the County Forest.			Iron Co should continue to support Heritage Chapter of the NCTA. Help the NCTA, NPS, and WDNR acquire the remaining private property gaps along the NCT route in Iron County.			
WHITE THUNDER RIDERS	Developing silent sports opportunities without impacting well established motorized trail system.	Loss of trail access as properties are bought and sold.	Development of an online mapping system for both snowmobile and ATV/UTV.	Involve both motorized and non-motorized in planning and development of any new trail system. Secure permanent or long term easements for trails when possible. Create subcommittee of Rec Council to explore options for online mapping systems. Work with WDNR Snowmobile Council as they work on this as well.			

W	WHAT ARE THE TOP THREE RECREATIONAL ISSUES FACING IRON COUNTY?					
CLUB/ORG.	ISSUE 1	ISSUE 2	ISSUE 3	HOW SHOULD RECREATION ISSUES BE STAISFIED?		
UW EXTENSION – IRON COUNTY	The need to further develop non-motorized trails.	Help local municipalities expand and maintain recreational facilities.	Expand promotion of recreational opportunities on Iron County.	Work with local non-profits and municipalities to apply for and administer grant funds to expand the Iron Belle Trail into WI. Locate additional hiking & biking trails on public land. Work with county partners to update promotional strategies and resources.		

CLUB/ORGANIZATIONAL RECREATIONAL IMPROVEMENTS

	DESIRED IMPROVEN	MENTS AT COUNTY	NEW RECREATION	FACILITIES OR TRAILS
	MANAGED FACILITY		DESIRED AND FUNI	
CLUB/ORG.	FACILITY OR TRAIL	IMPROVEMENT NEEDED	NEW FACILITIES OR TRAILS	FUNDING SOURCES
MERCER DUSTY LOONS	ATV/UTV Trails	More challenging trails. Picnic areas, gazebos, tables, outhouses & fishing areas with ATV/UTV access.		WDNR Grants
NORTH COUNTRY TRAIL ASSOCIATION – HERITAGE CHAPTER	North Country Trail	Parking area at northern 169 crossing on ICF land. Parking area at Hwy 2 crossing on ICF land. Parking area on Harbor Drive crossing on ICF land.	Public purchase of the Kenyon Trust parcel between Saxon Harbor and Michigan boarder.	KN Stewardship funding, LWCF funding, NCTA Trail Protection grant and private funding.
WHITE THUNDER RIDERS	15a, 2 and others All 13c	Get trails off of roads/routes. Public parking/park & ride areas. Bathroom facility at B-47 Memorial Site.	Relocate Trail 13 onto more upland ground. Relocate Trail 8 west from W. Branch to eliminate wet areas. Relocate Trail 11 off of Gerry Rd.	WDNR Grants
UW EXTENSION – IRON COUNTY	Trails to waterfalls Rustic camping near waterfalls Signage	Alternate trails to waterfalls where ATV/UTVs are not allowed. Backpacking and hike-in sites available for tent camping near waterfalls. Continue to develop signage that promotes & directs people to our County's attractions.	on or cony har	Grant Opportunities

PLAN IMPLEMENTATION

Findings from the surveys of Iron County citizens, recreation users and outdoor recreation interest groups clearly show a high level of interest in outdoor recreation in Iron County, as well as the need to invest in the development, improvement and maintenance of facilities.

With finite resources available for outdoor recreation, it is critical to prioritize needs across the county. However, funding alone is not the answer. Active partnerships are also essential to meeting the outdoor recreation needs of county residents and visitors. At the core of the county's parks and recreation system are local, state and nonprofit agencies and organizations which can provide the resources and support that will be necessary to continue to grow and maintain the recreation system.

The Iron County Outdoor Recreation Plan Steering Committee, with input from the county's outdoor recreation stakeholders and communities, has identified one overall goal and four supporting objectives which serve as the vision to guide the management and development of Iron County's outdoor recreation base over the next five years. The plan's goals and objectives are implemented through a series of related policies, which guide future decision-making, and specific programs and actions which identify the priorities and outcomes for the next 5-year planning cycle.

IRON COUNTY OUTDOOR RECREATION IMPLEMENTATION PLAN

The Iron County Forestry Department (ICF) will continue maintenance of existing facilities. Iron County Forestry will increase promotion of recreation opportunities on the Iron County Forest via website, social media, Chambers, maps & brochures. ICF will also explore opportunities to promote outdoor recreation through outreach with local schools. ICF will also continue to assess the need to offer WIFI at the campgrounds as it becomes available. Funding for these activities continue to come from user fees set and assessed by the Forestry Committee annually, grant opportunities when applicable and Iron County.

RESOURCE	ACTIVITY	COST	SOURCE
COUNTY PARKS			
	Explore new water supply and add electrical service to sites for Side 2.	Est. \$7,000	To Be Determined
Lake of the Falls	Assess the need for campground expansion and additional restroom/shower buildings, plan & build if needed.	To Be Determined	Grant funding from WDNR Recreational Boating, Stewardship, Xcel Energy or any other eligible opportunities.
Schomberg Park	Continue maintenance.	To Be Determined	Co Parks Budget
Weber Lake	Construct Pavilion	Est. \$25,000	Co Parks Budget
	Explore management options	To Be Determined	Saxon Harbor Revenue
Saxon Harbor	Explore options for access to east side of Oronto Creek	To Be Determined	ATV/Snowmobile funding, North Country Trail Association
	Assess the need for rustic camping east of Oronto Creek	To Be Determined	Saxon Harbor Budget
Potato River Falls	Additional signage on Hwy 169 and trails within park. Tree and brush removal around viewing platforms.	Est. signing & brushing \$3,000	Unknown
	Upgrade bathroom	Unknown	Unknown
Waterfalls	Continue maintenance of trails and viewing areas.	Unknown	Unknown
NON-MOTORIZE	D TRAILS		
MECCA	Continue to work in cooperation with MECCA Ski Club in maintaining the MECCA trails by assisting in grant funding opportunities.	Unknown	Grant Funding Opportunities
Uller Trail	Continue to work with Penokee Rangers in maintaining the Uller Trail by providing some labor and equipment and continue to seek grant funding opportunities.	Unknown	Grant Funding Opportunities
	Level trail loops and make them suitable for year around use.	Unknown	Unknown
North Country Trail	Continued cooperation with the North Country Trail Association in expansion of certified portions of NCT.	Unknown	Funding sources from North Country Trail.
Schomberg Park Snowshoe Trail	Continue maintenance. Install footbridges over drainages.	Unknown	Unknown

RESOURCE	ACTIVITY	COST	SOURCE
Hunter walking trails	Continue to maintain the Potato River Grouse Management Area in Saxon/Upson. Continue to improve and develop additional hunting opportunities in cooperation with Ruffed Grouse Society and other interest groups. These trails may also be an opportunity for winter Fat Bike and snowshoeing use.	Unknown	Unknown
	Work with organized interest group to assess the need for mountain bike trails and fat tire bike trails (winter use). Help to plan and develop a trail system within Iron County Forest.	Unknown	Assist in seeking grant funding from WDNR and other sources
	Work with interested groups to continue expansion of Iron Belle Trail.	Unknown	Assist in seeking grant funding from WDNR, Coastal Management, WDOT and any other sources.
Other Projects/Activities	Work with WisDOT to install bike trails or lanes when highways are rebuilt.		WisDOT
	Explore the possibility of a bike path from Hurley to Mercer.	Unknown	Unknown
	Explore areas for additional campgrounds.	Unknown	Unknown
	Cooperate with interest groups and Chambers on special events and races with the use of County Forest for resources and event locations.	Unknown	Unknown
MOTORIZED TRA	AILS		
ATV/UTV Trails	Continue maintenance of existing ATV trails in cooperation with the Iron County ATV Association, Mercer Dusty Loons, Mercer Sno-Goers and White Thunder Riders by providing grant administration, labor, equipment and supplies.	Unknown	Funding from WDNR ATV/UTV maintenance and development grants.
Snowmobile Trails	Continue improving signage throughout the system.	Unknown	Funding from WDNR ATV/UTV Maintenance grants.
	Provide trail location assistance, easement acquisition, engineering and development, construction, funding opportunities and administration of required ATV trail relocations with priority of placement on public lands where possible.	Unknown	Unknown

RESOURCE	ACTIVITY	COST	SOURCE
ATV/UTV Trails Snowmobile Trails	Continue assessment of existing trails and bridges and assist clubs in engineering, construction, funding opportunities and administration of rehab projects needed on existing ATV trails.	Unknown	WDNR ATV & Snowmobile Grants
	administration of rehab projects needed on existing ATV trails. Work with Enbridge to construct a trail from Gurney to Mellen in conjunction with Line 5 relocation.	Unknown	WDNR ATV & Snowmobile Grants

Quiz Summary

AVERAGE SCORE

82% • 3.3/4 PTS



STATISTICS		
Lowest Score 0%	Median 75%	Highest Score 100%

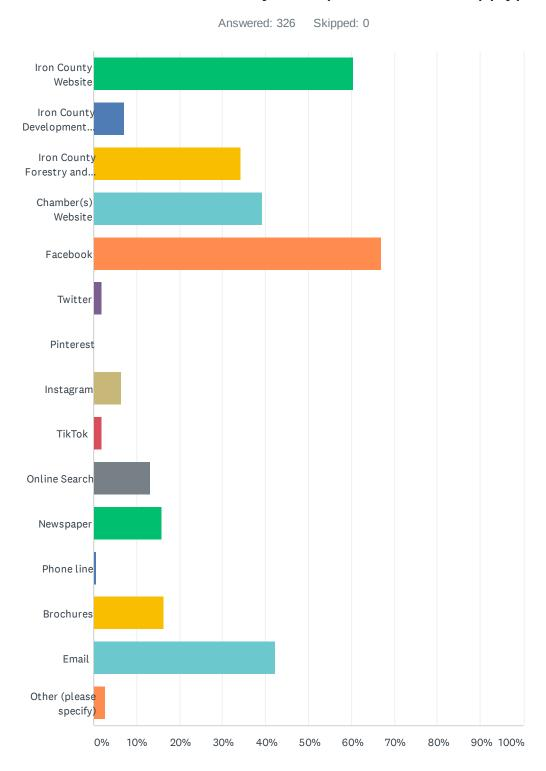
Mean: 82%

Standard Deviation: 18%

Question Ranking

QUESTIONS (1)	DIFFICULTY	AVERAGE SCORE
Q4 What is your overall satisfaction with the condition of the Iron County Forestry & Parks managed facilities, listed in the last question, that you visit?	1	82%

Q1 How would you like to obtain information about Outdoor Recreation activities in Iron County, WI. (Check all that apply)

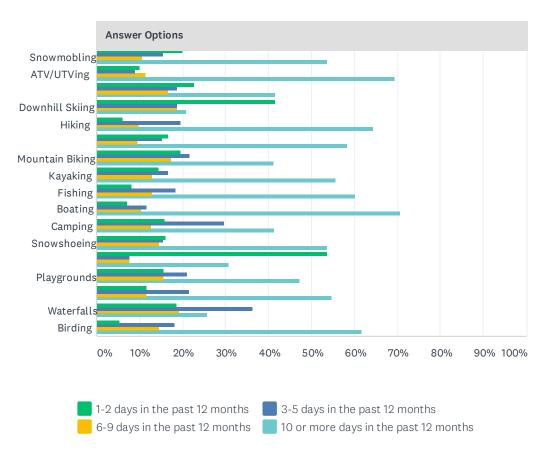


ANSWER CHOICES	RESPONSES	
Iron County Website	60.43%	197
Iron County Development Zone Website	7.06%	23
Iron County Forestry and Parks Website	34.36%	112
Chamber(s) Website	39.26%	128
Facebook	66.87%	218
Twitter	1.84%	6
Pinterest	0.00%	0
Instagram	6.44%	21
TikTok	1.84%	6
Online Search	13.19%	43
Newspaper	15.95%	52
Phone line	0.61%	2
Brochures	16.26%	53
Email	42.33%	138
Other (please specify)	2.76%	9
Total Respondents: 326		

#	OTHER (PLEASE SPECIFY)	DATE
1	ICORE website	3/30/2021 4:31 PM
2	MECCA members newsletters	3/29/2021 4:45 PM
3	TripAdvisor	3/23/2021 1:45 PM
4	personal knowledge	3/22/2021 2:19 PM
5	Mailing to tax roll address	3/17/2021 8:21 PM
6	Radio	3/16/2021 8:10 AM
7	radio	3/8/2021 7:40 AM
8	North Country Trail in Wisconsin Facebook	3/7/2021 12:32 PM
9	Silent Sport Clubs	3/5/2021 12:27 PM

Q2 How many days have you participated in the following Outdoor Recreation activities in Iron County, WI in the past 12 months?



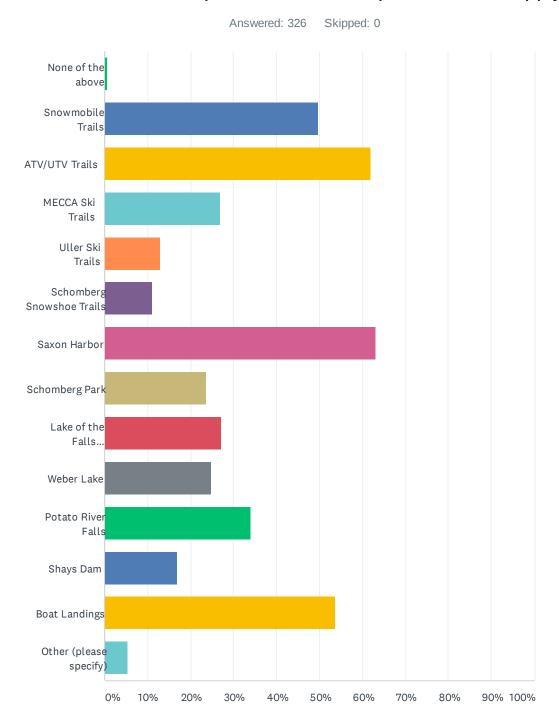


Answer Options					
	1-2 DAYS IN THE PAST 12 MONTHS	3-5 DAYS IN THE PAST 12 MONTHS	6-9 DAYS IN THE PAST 12 MONTHS	10 OR MORE DAYS IN THE PAST 12 MONTHS	TOTAL
Snowmobling	20.12% 34	15.38% 26	10.65% 18	53.85% 91	169
ATV/UTVing	10.00% 20	9.00% 18	11.50% 23	69.50% 139	200
Cross Country Skiing	22.77% 23	18.81% 19	16.83% 17	41.58% 42	101
Downhill Skiing	41.67% 20	18.75% 9	18.75% 9	20.83% 10	48
Hiking	6.01% 11	19.67% 36	9.84% 18	64.48% 118	183
Road/Paved Trail Biking	16.80% 21	15.20% 19	9.60% 12	58.40% 73	125
Mountain Biking	19.57% 9	21.74% 10	17.39% 8	41.30% 19	46
Kayaking	14.50% 19	16.79% 22	12.98% 17	55.73% 73	131
Fishing	8.15% 15	18.48% 34	13.04% 24	60.33% 111	184
Boating	7.02% 12	11.70% 20	10.53% 18	70.76% 121	171
Camping	15.96% 15	29.79% 28	12.77% 12	41.49% 39	94
Snowshoeing	16.15% 21	15.38% 20	14.62% 19	53.85% 70	130
Horseback Riding	53.85% 7	7.69% 1	7.69% 1	30.77% 4	13
Playgrounds	15.79% 6	21.05% 8	15.79% 6	47.37% 18	38
Other Water Sports	11.76% 6	21.57% 11	11.76% 6	54.90% 28	51
Waterfalls	18.72% 35	36.36% 68	19.25% 36	25.67% 48	187
Birding	5.45%	18.18% 10	14.55% 8	61.82% 34	55

#	OTHER ACTIVITIES (PLEASE SPECIFY)	DATE
1	Hunting	4/8/2021 6:31 AM
2	Off Highway Motorcycling	4/4/2021 5:02 PM
3	paddle boarding, swimming	3/31/2021 11:34 AM
4	observing wildlife, flora & fauna 10 or more days	3/30/2021 4:50 PM
5	Sight Seeing from Truck - 6-10 days.	3/30/2021 10:06 AM
6	Hunting	3/29/2021 4:45 PM
7	swimming	3/29/2021 4:11 PM

8	Grouse Hunting	3/24/2021 11:35 AM
9	Motorcycle rides	3/23/2021 3:04 PM
10	Grooming snowmobile trails for around 200 hours. Many days fishing at Saxon harbor	3/23/2021 2:16 PM
11	Dirt bike riding	3/23/2021 1:51 PM
12	Historical Sites	3/23/2021 1:45 PM
13	Rock climbing 6-9 days	3/23/2021 1:38 PM
14	Pickleball	3/22/2021 7:45 AM
15	Running	3/21/2021 7:29 PM
16	Stand - up Paddleboard	3/18/2021 6:00 PM
17	Geocaching	3/17/2021 10:56 AM
18	Golfing. 10 days	3/16/2021 12:11 PM
19	Hunting	3/16/2021 11:13 AM
20	Hunting (Deer and Grouse)	3/16/2021 7:44 AM
21	Swimming	3/8/2021 11:35 AM
22	off highway motorcycle riding	3/8/2021 11:21 AM
23	Trail running > 10 days	3/8/2021 7:52 AM
24	Hunting	3/5/2021 2:44 PM
25	regular biking on paved trails	3/4/2021 5:39 PM
26	Wildflower Identification/picking wild foods	2/28/2021 5:06 PM
27	Swimming, walking beach, rock hounding	2/27/2021 11:23 AM
28	hunting	2/27/2021 10:24 AM
29	Rock hounding 10+ days	2/26/2021 8:08 PM
30	Shopping	2/26/2021 7:59 AM
31	Geocaching	2/25/2021 12:49 PM
32	Hunting	2/25/2021 11:52 AM

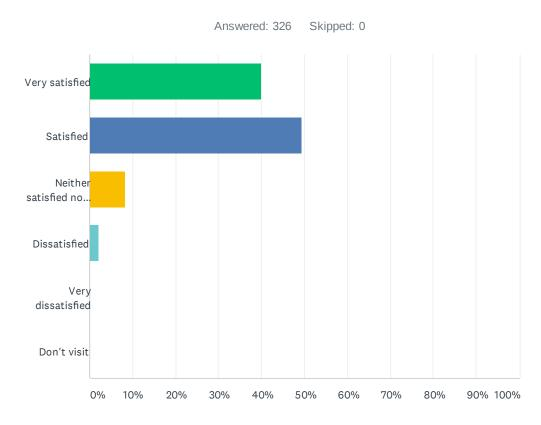
Q3 Which of the following Iron County Forestry & Parks facilities have you used/visited in the past 12 months? (check all that apply)



ANSWER CHOICES	RESPONSES	
None of the above	0.61%	2
Snowmobile Trails	49.69%	162
ATV/UTV Trails	61.96%	202
MECCA Ski Trails	26.99%	88
Uller Ski Trails	12.88%	42
Schomberg Snowshoe Trails	11.04%	36
Saxon Harbor	63.19%	206
Schomberg Park	23.62%	77
Lake of the Falls Campground	27.30%	89
Weber Lake	24.85%	81
Potato River Falls	34.05%	111
Shays Dam	16.87%	55
Boat Landings	53.68%	175
Other (please specify)	5.52%	18
Total Respondents: 326		

#	OTHER (PLEASE SPECIFY)	DATE
1	Montreal snowshoe trails	4/5/2021 2:50 PM
2	kayak small lakes without people	3/31/2021 11:34 AM
3	Hidden Rivers Trail, Big Island Trails, Gill Falls, Penokees	3/30/2021 4:50 PM
4	Turtle Flambeau Scenic Waterway	3/30/2021 4:31 PM
5	we are on Echo lake	3/29/2021 7:00 PM
6	Penske rangers	3/28/2021 11:59 AM
7	Black river harbor	3/27/2021 8:40 AM
8	Frontier Bar & Campground	3/26/2021 3:32 AM
9	Other waterfalls	3/23/2021 3:07 PM
10	Gravel Road biking	3/22/2021 11:08 AM
11	Corrigan's Lookout, County Forest Trails	3/17/2021 8:21 PM
12	Foster Falls, Wren Falls, North Country Trail	3/8/2021 9:24 AM
13	North Country Trail/Foster Falls	3/8/2021 8:37 AM
14	County forest land	3/5/2021 2:44 PM
15	Gile Flowage	2/28/2021 10:40 AM
16	SSchomberg Park is crème of the crop	2/26/2021 1:16 PM
17	Montreal XC Ski Trail	2/25/2021 8:16 PM
18	Turtle flambeau floweage	2/25/2021 2:17 PM

Q4 What is your overall satisfaction with the condition of the Iron County Forestry & Parks managed facilities, listed in the last question, that you visit?



QUIZ STATISTICS				
Percent Correct 40%	Average Score 3.3/4.0 (82%)	Standard Deviation 0.73	Difficulty 1/1	
ANSWER CHOICES		SCORE	RESPONSES	
Very satisfied		4/4	39.88%	130
Satisfied		3/4	49.39%	161
Neither satisfied nor diss	atisfied	2/4	8.28%	27
Dissatisfied		1/4	2.15%	7
Very dissatisfied		0/4	0.31%	1
Don't visit		0/4	0.00%	0
Total Respondents: 326				

#	COMMENT	DATE
1	Atv trails certainly can stand work railroad grade is normally in terrible condition and no reason for that. Signs need fixing, cabin on trail 6 really needs work, clean it up make it a stop to look forward to.	4/5/2021 6:55 PM
2	I think it's terrible what happened to Shey Dam r.e. the clear cutting. The clear cutting around Beaver lake was the worst job I have ever seen in my life. Ugly. I think if you are going to log,	3/31/2021 11:34 AM

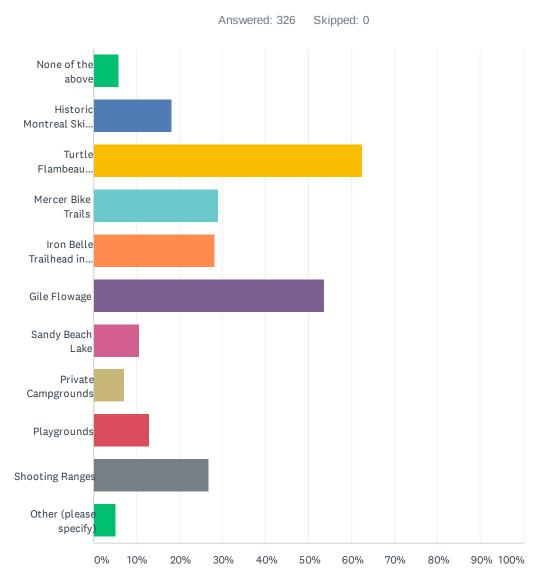
you should be more selective! And don't leave such a mess.

	you should be more selective! And don't leave such a mess.	
3	trails need more maintenance, we often are clearing deadfall as we hike	3/30/2021 4:50 PM
4	Haven't visited yet but planning	3/30/2021 4:22 PM
5	Trails are being ruined with crushed rock and gravel. Not likely to return after last fall. Trails were better right after Memorial Day in 2019.	3/30/2021 1:29 PM
6	Need to expand Atv/Utv trail system to attract more users.	3/28/2021 6:20 PM
7	Saxon needs better access to the beach	3/28/2021 11:59 AM
8	I wish the atv trails were expanded to more non gravel trails and possibly single direction trails. If there were One Direction trails possibly the trail could be Not as wide.	3/24/2021 2:47 PM
9	Open more Atv/Utv trails south of Manitowish. South on 17 to Powell rd	3/24/2021 11:35 AM
10	Did a nice job on Shay Dam park area last year.	3/24/2021 6:25 AM
11	The care taker at weber lake was VERY RUDE. She chased us out of our camp spot even though we were payed up an extra day, because someone complained to her that they wanted our spot. Our family has been camping at weber lake for years and never had any issues. The care taker there is on a power trip.	3/23/2021 11:32 PM
12	With the amount of ATV/UTV users, I'd hope that more time/money would be put into this as it would bring A LOT more to Iron County. This sport is not dependent on weather either. People can ATV/UTV no matter what!	3/23/2021 4:58 PM
13	Please ad dirt bike trails	3/23/2021 1:51 PM
14	Boat landings need work	3/23/2021 1:46 PM
15	We are only pissed off about scalping off all the trees around Shay Dam. Damn you.	3/21/2021 7:39 PM
16	Fisher lake boat landing is rough and no parking. Would like more atv trails and less gravel. More "trails". Snowmobile trail from fisher lake to winchester.	3/21/2021 3:27 PM
17	Southern County ATV Trails need more grading during the holiday weekends	3/21/2021 3:04 PM
L8	A few boat landings need work	3/16/2021 8:12 AM
L9	Need more UTV/ATV trails near Mercer	3/10/2021 1:07 PM
20	DESIGNATED HORSE TRAILS ARE NEEDED	3/9/2021 9:28 PM
21	Would like easier access to Saxon Harbor's Lake Superior shoreline/beach. Also dogs on leash advisory?	3/8/2021 11:35 AM
22	Fee at Saxon Harbor way too high. I pay taxes! Should be free or discount for residents. Disappointed in logging close to Falls and North Country Trail.	3/8/2021 9:24 AM
23	Depends on the location, facility	3/8/2021 9:01 AM
24	Our cottage is near Shay Dam and we like the improvements there, although it took awhile aesthetically given all the trees that were cut down.	3/8/2021 7:52 AM
25	With the except of Shay's Dam. Not a great camping area.	3/5/2021 1:57 PM
26	Could use some clean up, but understand this year, willing to carry out trash.	2/27/2021 11:23 AM
27	ATV's and UTVs tear up the trails that lead to the waterfalls, leaving mud and puddles that need to be crossed. there should be walking trails for people that hike or mt bike to see the county waterfalls. Snowmobilers tear up the xc ski trails despite the 100s of miles of trails specifically for them.	2/26/2021 2:40 PM
28	How about allowing self contained RV camping in the winter?	2/26/2021 6:59 AM
29	The Uller trail is magical.	2/25/2021 8:32 PM
30	Each facility should have a kiosks that tell about other nearby trails or recreational sites.	2/25/2021 6:40 PM
31	Constant maintenance must be planned for.	2/25/2021 3:35 PM
32	Boat launch on fisher lake is in need of serious repair	2/25/2021 1:03 PM

Please keep boat landings plowed during the winter.

2/25/2021 12:23 PM

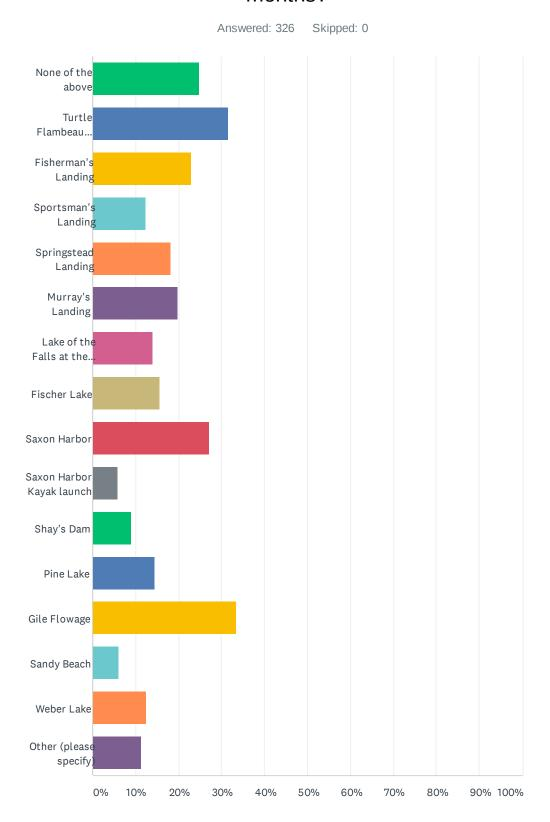
Q5 Which of the following other Outdoor Recreation facilities that are located in Iron County, WI have you used/visited in the past 12 months. (Check all that apply)



ANSWER CHOICES	RESPONSES	
None of the above	5.83%	19
Historic Montreal Ski Trails	18.10%	59
Turtle Flambeau Flowage	62.58%	204
Mercer Bike Trails	29.14%	95
Iron Belle Trailhead in Hurley	28.22%	92
Gile Flowage	53.68%	175
Sandy Beach Lake	10.74%	35
Private Campgrounds	7.06%	23
Playgrounds	12.88%	42
Shooting Ranges	26.69%	87
Other (please specify)	5.21%	17
Total Respondents: 326		

#	OTHER (PLEASE SPECIFY)	DATE
1	B47 memorial	4/8/2021 6:31 AM
2	B47 Memorial	4/5/2021 6:55 PM
3	Pine Lake, Mercer lakes/streams	4/4/2021 5:02 PM
4	Superior Falls, Interstate Falls	3/30/2021 4:50 PM
5	Logging roads for bird hunting	3/24/2021 11:13 AM
6	We've been on all ATV/UTV trails, but are starting to go elsewhere as they are the same.	3/23/2021 4:58 PM
7	Scenic Vistas Corrigans, Upson	3/23/2021 1:45 PM
8	Mercer ATV trails	3/21/2021 3:04 PM
9	Memorial sites	3/21/2021 1:43 PM
10	Kimball Falls & Interstate Falls	3/17/2021 10:56 AM
11	WinMan MTB Trails	3/16/2021 2:56 PM
12	SXo harbor	3/16/2021 10:29 AM
13	North Country National Scenic Trail	3/7/2021 12:32 PM
14	State Natural Areas	3/5/2021 1:57 PM
15	numerous undeveloped lakes (Brandt, Evelyn, Moose, Little Moose,	2/28/2021 5:06 PM
16	North country trail	2/27/2021 11:23 AM
17	Saxon Flowage	2/25/2021 11:52 AM

Q6 Which Iron County, WI boat landings have you used in the past 12 months?

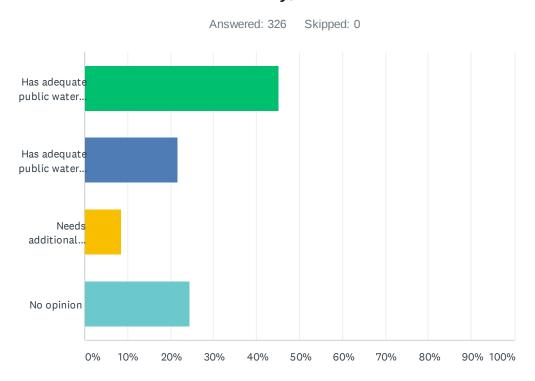


ANSWER CHOICES	RESPONSES	RESPONSES	
None of the above	24.85%	81	
Turtle Flambeau Flowage	31.60%	103	
Fisherman's Landing	23.01%	75	
Sportsman's Landing	12.27%	40	
Springstead Landing	18.10%	59	
Murray's Landing	19.94%	65	
Lake of the Falls at the Campground	14.11%	46	
Fischer Lake	15.64%	51	
Saxon Harbor	27.30%	89	
Saxon Harbor Kayak launch	5.83%	19	
Shay's Dam	8.90%	29	
Pine Lake	14.42%	47	
Gile Flowage	33.44%	109	
Sandy Beach	6.13%	20	
Weber Lake	12.58%	41	
Other (please specify)	11.35%	37	
Total Respondents: 326			

#	OTHER (PLEASE SPECIFY)	DATE
1	Island lake	4/5/2021 6:55 PM
2	landing in Mercer off J by the church	4/1/2021 10:00 AM
3	Echo Lake	4/1/2021 10:00 AM
4	North Bass Lake	3/31/2021 11:34 AM
5	mercer lake boat landing	3/31/2021 8:28 AM
6	Long Lake, Manitowish River (all), Pine Lake, Mercer Lake, Turtle River	3/30/2021 4:50 PM
7	Long Lake	3/30/2021 4:45 PM
8	Kichaks Landing	3/30/2021 11:20 AM
9	echo lake	3/29/2021 7:00 PM
10	Wilson Lake	3/24/2021 3:21 PM
11	Island lake and moose lake and lake six	3/24/2021 2:47 PM
12	WILSON lake	3/24/2021 10:59 AM
13	East echo lake	3/24/2021 5:07 AM
14	Spider	3/23/2021 5:58 PM
15	Island Lake	3/23/2021 4:38 PM
16	Island lake	3/23/2021 4:05 PM
17	Island Lake	3/23/2021 3:37 PM

18	Private on our lake	3/23/2021 3:07 PM
19	Island lake	3/23/2021 3:04 PM
20	Trude Lake	3/23/2021 2:31 PM
21	Winchester. Lake	3/21/2021 3:27 PM
22	Sturgeon bay, oxbow lake, spider lake	3/16/2021 8:12 AM
23	Bearskull lake	3/16/2021 8:10 AM
24	private	3/13/2021 7:47 AM
25	Spider	3/11/2021 8:46 PM
26	Multiple boat landings on various lakes	3/9/2021 7:09 PM
27	Upson Lake	3/8/2021 9:24 AM
28	sturgeon. bay	3/8/2021 7:47 AM
29	cedar lake, north bass lake	3/8/2021 7:40 AM
30	Various small lakes on state and county land	3/5/2021 2:44 PM
31	Echo lake	3/4/2021 11:22 PM
32	Long Lake, Turtle River/Oxbow Lake	2/28/2021 5:06 PM
33	Island Lake	2/26/2021 1:16 PM
34	Echo lake	2/26/2021 7:59 AM
35	Mercer lake, echo Lake, Grand Portage, lake of the falls & North bass	2/25/2021 12:23 PM
36	Saxon Flowage	2/25/2021 11:52 AM
37	long lake	2/25/2021 11:42 AM

Q7 Regarding public boat landing and water access do you feel Iron County, WI:



ANSWER CHOICES	RESPONSES	
Has adequate public water access.	45.09%	147
Has adequate public water access but facilities need improvement.	21.78%	71
Needs additional public water access.	8.59%	28
No opinion	24.54%	80
Total Respondents: 326		

Q8 What improvements are needed in Iron County, WI at public boat landings and water access? Be sure to specify landing or lake.

Answered: 161 Skipped: 165

#	RESPONSES	DATE
1	Clean up litter	4/8/2021 6:31 AM
2	Weber Lake needs more area for parking	4/6/2021 7:49 AM
3	Some docks need upgrades	4/5/2021 6:55 PM
4	None	4/4/2021 5:02 PM
5	lights at the springstead turtle flambeau flowage landing	4/1/2021 9:16 PM
6	None	4/1/2021 7:39 AM
7	Properly repair roads such as fixing pot holes.	3/31/2021 12:49 PM
8	Clean waters, clean boats: is there something you can set up so people can clean up their motors to prevent the spread of invasive species/plants?	3/31/2021 11:34 AM
9	Gile Flowage landing on C needs to be widened	3/31/2021 10:29 AM
10	No opinion	3/31/2021 10:26 AM
11	Gile Flowage Park enforcing the rule of keeping swimmers off dock where boats enter/exit water. DNR has been involved at times. People ignore one sign more signs, education needed of danger.	3/31/2021 8:28 AM
12	Lake of the Falls landing needs work	3/31/2021 7:58 AM
13	don't know	3/30/2021 6:32 PM
14	Restrooms or porta-potties at all public landings	3/30/2021 4:50 PM
15	Signage and monitoring of invasive species. Inspection of boats for invasive species.	3/30/2021 4:45 PM
16	Parking, Porta Potties, Signage	3/30/2021 4:31 PM
17	Little Oxbow Landing (Co Hwy H): unsafe, collapsing	3/30/2021 11:20 AM
18	no comment	3/30/2021 10:40 AM
19	We use Saxon Harbor mostly which was just completely rebuilt after the flood so its awesome.	3/30/2021 10:06 AM
20	More parking for kayaks.	3/30/2021 10:00 AM
21	N/A	3/29/2021 8:44 PM
22	Porta pottie at sturgeon bay landing	3/29/2021 7:44 PM
23	-	3/29/2021 7:00 PM
24	Cement ramp at fisherman's landing	3/29/2021 4:03 PM
25	Gile landing parking lot needs work county c	3/29/2021 2:48 PM
26	none	3/29/2021 10:49 AM
27	ramp improvement and parking area, more ramps	3/28/2021 7:44 PM
28	N/a	3/27/2021 8:40 AM
29	More toilet facilities	3/25/2021 4:48 AM
30	They are good	3/24/2021 11:01 PM

31	N/a	3/24/2021 7:03 PM
32	No problems	3/24/2021 6:57 PM
33	I don't use them so N/A	3/24/2021 5:40 PM
34	Lake six needs a wider Turn around and possible concrete area. Moose lake in Island lake and Pine Lake are pretty good	3/24/2021 2:47 PM
35	Na	3/24/2021 1:45 PM
36	Na	3/24/2021 1:23 PM
37	None	3/24/2021 1:03 PM
38	Some of the landings need to have piers installed for opener (sportsmens) for the seniors, county park could have a more access for bigger boats and pontoons, sturgeon bays could improved	3/24/2021 12:50 PM
39	So are all good	3/24/2021 11:57 AM
40	N/A	3/24/2021 11:53 AM
41	None at the locations I have used.	3/24/2021 11:35 AM
42	None	3/24/2021 11:35 AM
43	Na	3/24/2021 11:12 AM
44	Spider lake	3/24/2021 10:49 AM
45	more small canoe / kayak landings with parking for just a few vehicals. All over all waterways.	3/24/2021 10:42 AM
46	Fisher Lake Boat landing has needed repair. Boat landing is destroyed. Told it would be fixed this year.	3/24/2021 6:25 AM
47	Concrete boat landings	3/24/2021 5:07 AM
48	4H on the gile flowage landing should have a removable boat dock.	3/23/2021 11:32 PM
49	NA	3/23/2021 7:49 PM
50	Open bathrooms	3/23/2021 6:53 PM
51	They are good enough for us. We focus on a few lakes.	3/23/2021 4:58 PM
52	Don't use	3/23/2021 4:39 PM
53	Needs new dock at Island Lake	3/23/2021 4:38 PM
54	Need piers at many county landings. The ramps on some are in dire need of replacement and additional parking at some of the landings would be nice.	3/23/2021 3:48 PM
55	Na	3/23/2021 3:37 PM
56	Nothing	3/23/2021 3:07 PM
57	NA	3/23/2021 2:57 PM
58	Specify area for kayak landing to keep them out of the way for boat trailers	3/23/2021 2:31 PM
59	Bathrooms and pavement	3/23/2021 2:10 PM
60	NA	3/23/2021 1:47 PM
61	Garbage cans. Better ramps. Docks	3/23/2021 1:46 PM
62	Montreal river whitewater access needs improvement specifically at saxon falls and the gile flowage dam.	3/23/2021 1:38 PM
63	No concern	3/23/2021 1:22 PM
64	Some boat landings are in terrible shape. Ruts, holes, large rocks near landings, etc.	3/23/2021 8:07 AM
65	Dont know	3/22/2021 5:51 PM

66	Trudo lako poede o poir	2/22/2021 12:12 DM
66	Trude lake needs a peir.	3/22/2021 12:13 PM
67	More parking	3/22/2021 8:48 AM
68	Fischer Lake needs more parking area.	3/22/2021 7:45 AM
69	I like when boat landings allow enough access to launch a boat and tie up on the other side if need be. Some boat landing are busy and I have family that needs the extra time. Maybe access to launch off both sides if we have room.	3/21/2021 11:16 PM
70	New ramps. Allow private ramps to refurbish their ramps.	3/21/2021 7:39 PM
71	Fisher lake landing needs work and more parking room.	3/21/2021 3:27 PM
72	Fox lake	3/21/2021 3:05 PM
73	none	3/21/2021 3:04 PM
74	MORE LANDINGS	3/21/2021 2:43 PM
75	Gile flowage	3/21/2021 1:43 PM
76	I am very happy overall with all that you do for our boat landings	3/19/2021 11:19 AM
77	Need more information and avoidance of invasive species, loons, and wake rules	3/18/2021 6:00 PM
78	I would like to see a dock at the boat landing on spring camp road in the Town of Pence.	3/18/2021 7:31 AM
79	the access roads - move from gravel and dirt to pavement	3/17/2021 8:21 PM
80	None	3/17/2021 10:56 AM
81	Weber Lake-larger turn around area for landing, Lake One-gravel/chunk rock at landing	3/16/2021 3:08 PM
82	Weber lake needs work, huge rocks in the pavement and the turnaround/parking area is to small. Lots of other landings that need work, especially limited access landings.	3/16/2021 1:10 PM
83	None	3/16/2021 12:11 PM
84	Murray's Landing: Parking lot improvements, boat launch improvements Fisherman's Landing: Bathroom facility upgrades Manitowish River Canoe Landings (Circle Lily, HWY47 Landing, Wayside Landing): Signage to identify landing. Upgrades and maintenance of river landings to manage erosion and runoff.	3/16/2021 10:55 AM
85	Toilet	3/16/2021 10:54 AM
86	?	3/16/2021 10:29 AM
87	Gile flowage county C dock needed work all summer.	3/16/2021 9:07 AM
88		3/16/2021 8:12 AM
89	Landing pads, piers, water depth	3/16/2021 8:12 AM
90	More parking at some of the smaller lakes	3/16/2021 7:49 AM
91	Trash cans	3/16/2021 7:44 AM
92	The Pence Park boat landing on the gile flowage would benefit from having a dock.	3/16/2021 7:44 AM
93	Restroom, drinking water and garbage receptacles are not always available at Gile boat landing.	3/12/2021 11:34 AM
94	Improved in-water concrete ramps. Paved and wider approaches to ramps.	3/12/2021 8:43 AM
95	Sportsman's Landing needs lighting and public restrooms.	3/10/2021 12:32 PM
96	Garbage cans. Moose Lake, Long Lake, Pike Lake, Turtle River	3/9/2021 7:09 PM
97	Keep invasive species signs and loon alerts up to date on all waters. Would be great to have some programs offered at Saxon Harbor for campers and others.	3/8/2021 11:35 AM
98	more access to gile	3/8/2021 11:21 AM
99	Saxon Harbor parking should be free for residents to walk the beach. Launch should have a	3/8/2021 9:24 AM

resident and nonresident fee. My taxes should support my launching as a resident - especially the kayak launch, which requires no equipment.

	the kayak launch, which requires no equipment.	
100	Just general upgrades	3/8/2021 9:14 AM
101	Toilets	3/8/2021 9:13 AM
102	Nicer toilet facilities.	3/8/2021 8:23 AM
103	We kayak so we don't need much. We use Cedar Lake launch a lot and it's primo.	3/8/2021 7:52 AM
104	Landings at fisher lake, oxbow, and spider lake are almost unusable for boats.	3/8/2021 7:17 AM
105	Would be nice to have a landing at Twin Lake Couldn't find a landing at Little Pike Lake, Crystal Lake	3/6/2021 4:13 PM
106	Turtle River landing needs better signage	3/6/2021 7:55 AM
107	Brushing of backwoods launches. Purchase land on private lakes to provide access to all of the counties waters	3/5/2021 2:44 PM
108	They are good shape	3/4/2021 8:36 PM
109	A landing at Pike Lake would be awesomenot sure how long Ruggers will be there.	3/4/2021 6:57 PM
110	None, that I'm aware of.	3/4/2021 2:21 PM
111	n.a	3/4/2021 1:43 PM
112	none	3/4/2021 12:42 PM
113	None	3/4/2021 6:49 AM
114	None	3/2/2021 10:08 PM
115	none	3/2/2021 10:34 AM
116	N/A	3/2/2021 9:29 AM
117	Kayaks out of the way at Saxon Harbor. They don't use their launch	3/2/2021 9:12 AM
118	na	3/2/2021 8:55 AM
119	none	3/1/2021 11:48 AM
120	Murrays Landing could be improved to launch boats	2/28/2021 7:05 PM
121	Gile	2/28/2021 2:58 PM
122	N/a	2/28/2021 9:53 AM
123	Additional landings	2/27/2021 2:26 PM
124	Adequate	2/27/2021 2:00 PM
125	Piers and launches need improvements	2/27/2021 11:07 AM
126	It is too fancy. Just the basics please.	2/27/2021 10:24 AM
127	None	2/26/2021 8:06 PM
128	WE should have access to the rivers in the area. a put in and take out along the Montreal would be nice.	2/26/2021 2:40 PM
129	Ok	2/26/2021 11:47 AM
130	Sturgeonbay landing is too small. Not enough parking and no launch surface. Fisherman's landing needs to be widened to allow multiple launching sites. Springstead landing receives far too much attention and obvious favoritism towards the wealthy residents.	2/26/2021 11:25 AM
131	Improve boat launch ramps. Improve boat cleaning to reduce invasive species.	2/26/2021 8:34 AM
132	Lighting. Suggest Solar	2/26/2021 7:59 AM
133	None	2/26/2021 6:59 AM

134	None	2/26/2021 5:11 AM
135	Fish	2/25/2021 8:53 PM
136	Obadash boat landing, wider paved launch at Gile Flowage Cty C landing, Parking lot at Gile Flowage Cty C is getting frost heave.	2/25/2021 8:16 PM
137	No opinion	2/25/2021 7:02 PM
138	Pine lake and some others could use restroom facilities.	2/25/2021 6:40 PM
139	none	2/25/2021 6:39 PM
140	Saxon harbor needs better signing so kayaks are not launch from boat launches.	2/25/2021 4:41 PM
141	It would be nice if fischer lake landing was a little bigger so there could be more than 3 trailers and it would make it easier to turn around or back up.	2/25/2021 4:09 PM
142	Constant maintenance must be planned for.	2/25/2021 3:35 PM
143	Have not used boat landings	2/25/2021 3:22 PM
144	Na	2/25/2021 3:19 PM
145	good	2/25/2021 3:15 PM
146	Na	2/25/2021 2:29 PM
147	None that I use. Spring stead landing on the floweage is great	2/25/2021 2:17 PM
148	n/a	2/25/2021 1:33 PM
149	Gile Flowage docks and boat landings need to be upgraded and/or replaced. the water level is too high for the docks and water goes them. The lighting at both Gile Flowage landings is inadequate to see during a fog or rain. The lights should be brighter and the parking lots well lit. the Gile Park landing parking lot light goes out often every night.	2/25/2021 1:23 PM
150	Toilets, garbage cans	2/25/2021 1:19 PM
151	Gile Flowage east and south landings need ramp repair- very easy to fall off and break an axle due to settling over time	2/25/2021 1:15 PM
152	Fisher lake boat landing	2/25/2021 1:03 PM
153	None	2/25/2021 12:51 PM
154	Fisher Lake public boat launch is in rough shape	2/25/2021 12:49 PM
155	More space for turnarounds & parking at Oxbow Lake and Sturgeon Bay landing. A pier at Trude lake, a new pier at Echo Lake, and new concrete pad and pier at Fisher Lake and a concrete pad at Murray's Landing.	2/25/2021 12:23 PM
156	Need a bathroom at boat landing by dam not sure what the name of the landing is. This is a very popular landing	2/25/2021 12:20 PM
157	Gile landing on CTH C is in very poor shape. Hewitt and Owl lake could use improvements	2/25/2021 11:46 AM
158	long lake- dredged out, sportsmans landing docks put in on time	2/25/2021 11:42 AM
159	More public access to lakes	2/25/2021 11:41 AM
160	na	2/25/2021 11:36 AM
161	Make sure WDNR has TFF docks installed and/or removed on timely basis. Have had problems with this sdue over the last few years. When docks are not in for fishing opener its a problem.	2/25/2021 11:31 AM

Q9 Please provide concerns or comments regarding public water access in Iron County, WI.

Answered: 127 Skipped: 199

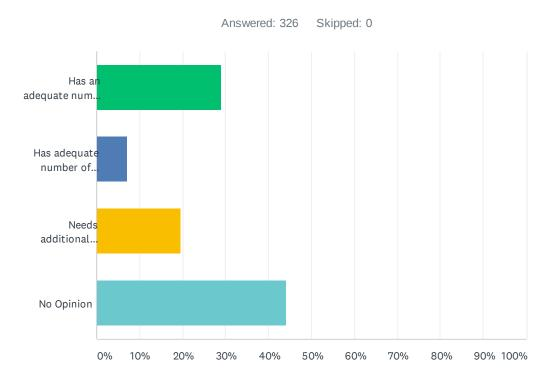
#	RESPONSES	DATE
1	None	4/8/2021 6:31 AM
2	na	4/6/2021 7:49 AM
3	None	4/4/2021 5:02 PM
4	None	4/1/2021 7:39 AM
5	I strongly recommend the DNR changing their requirement for a group to get a grant to NOT have the lake install a boat landing. This will be very counter productive on Rice lake (they will receive a grant but have to have a public boat landing installed; the grant is to get rid of curly leaf pond weed). Obviously the new boat landing would further compound the invasive plant problem on Rice L. Also, on an entirely different topic, jet skis are becoming quite a nuisance on Fisher L. Can we have certain hours for this loud obnoxious activity?	3/31/2021 11:34 AM
6	No opinion	3/31/2021 10:26 AM
7	Gile Park needs improvement, lawn groomed better, clean up, open bathrooms, people can wear masks and wash hands to use bathrooms!. Enforcement of dock safety for boating-swimmers and their parents aren't following rules!!! Would help if Montreal Council would encourage swim area to be grass and rock free for swimmers. Rake, pick rocks, pull weeds. This park is lovely but not properly maintained. Cookie and Dale do a lot of volunteer work there now. Can't expect them to do more. Workers of Gile need to clean up park. So many people come to Gile Park. There are issues of people running dogs in park and dog dirt/ plus there are geese issues which can't be controlled.	3/31/2021 8:28 AM
8	Public toilets would be nice	3/30/2021 6:32 PM
9	Highlight attention to invasive species awareness & control. The same for loon protection. I frequently see people too close to nests or birds in the water.	3/30/2021 4:50 PM
10	No major concerns	3/30/2021 4:31 PM
11	access to Pike Lake	3/30/2021 11:20 AM
12	no comment	3/30/2021 10:40 AM
13	none	3/30/2021 10:06 AM
14	Mostly good access	3/30/2021 10:00 AM
15	N/A	3/29/2021 8:44 PM
16	None	3/29/2021 7:44 PM
17	-	3/29/2021 7:00 PM
18	Great access	3/29/2021 4:11 PM
19	None	3/29/2021 4:03 PM
20	Good	3/29/2021 2:48 PM
21	none	3/29/2021 10:49 AM
22	could be more	3/28/2021 7:44 PM
23	N/a	3/27/2021 8:40 AM

25	None	3/24/2021 11:01 PM
26	N/a	3/24/2021 7:03 PM
27	I appreciate the no fee boat launches. Please keep them.	3/24/2021 6:57 PM
28	N/A	3/24/2021 5:40 PM
29	NA NA	3/24/2021 1:45 PM
30	None	3/24/2021 1:23 PM
31	None	3/24/2021 1:03 PM
32	for the most part all is pretty well accessable	3/24/2021 12:50 PM
33	Turtle flambeau ramps are good	3/24/2021 11:57 AM
34	Invasive species	3/24/2021 11:53 AM
35	N/A	3/24/2021 11:53 AM
36	None	3/24/2021 11:35 AM
37	None	3/24/2021 11:35 AM
38	Na	3/24/2021 11:33 AW
39	None	3/24/2021 5:07 AM
40	None	3/23/2021 11:32 PM
41	None.	3/23/2021 4:58 PM
42	None	3/23/2021 4:39 PM
43	Need a larger turn around area at Island Lake for launching pontoons	3/23/2021 4:38 PM
44	Na	3/23/2021 3:37 PM
45	0	3/23/2021 3:07 PM
46	NA NA	3/23/2021 2:57 PM
47	Kayaks do not need to land on the trailer ramps	3/23/2021 2:31 PM
48	There is plenty	3/23/2021 2:22 PM
49	NnA	3/23/2021 1:47 PM
50	I would like the county to support scheduled, controlled dam releases as part of the repermitting process for the Montreal river dams.	3/23/2021 1:38 PM
51	No concern	3/23/2021 1:22 PM
52	We wish there were more public boat landings.	3/23/2021 8:07 AM
53	None	3/22/2021 5:51 PM
54	None at this time.	3/22/2021 12:13 PM
55	Vegetation overgrown	3/22/2021 8:48 AM
56	Clean bathrooms, and additional garbage cans.	3/21/2021 11:16 PM
57	Need additional vehicle parking.	3/21/2021 7:39 PM
58	NONE	3/21/2021 2:43 PM
59	Better boat launches	3/21/2021 1:43 PM
60	I would like to see more landings/parking spaces for kayaks.	3/21/2021 12:58 PM
61	None	3/19/2021 11:19 AM
62	Too many people who dont know the rules	3/18/2021 6:00 PM

63	N/A	3/18/2021 7:31 AM
64	None	3/17/2021 10:56 AM
65	Better markings showing access points would be helpful, pit toilets would be a nice addition	3/16/2021 3:08 PM
66	Better maps would be great, we have awesome resources and a lot are hard to find. Or the trails are so run down they are almost impassible. Even ITV access to these would be spectacular. Opening our trails and stuff to dual sport bikes would make sense.	3/16/2021 1:10 PM
67	None	3/16/2021 12:11 PM
68	Canoe landings are neglected.	3/16/2021 10:55 AM
69		3/16/2021 8:12 AM
70	It would be nice to see more life jacket boxes like the one at lake of the falls campground.	3/16/2021 7:49 AM
71	Litter	3/16/2021 7:44 AM
72	None	3/16/2021 7:44 AM
73	I greatly appreciate how much publicly owned land there is in Iron County. It offers unique experiences of wilderness, especially compared to other communities like Minocqua.	3/12/2021 11:34 AM
74	Better informative signage on AIS and preventative measures.	3/12/2021 8:43 AM
75	none	3/10/2021 12:32 PM
76	None	3/9/2021 7:09 PM
77	overall good	3/8/2021 11:21 AM
78	No concerns, but would love to see more and better access to waterways especially for kayaking and canoeing	3/8/2021 9:14 AM
79	Thank you for providing these access	3/8/2021 9:13 AM
80	Invasive Species	3/8/2021 8:23 AM
81	The more the merrier. Not an issue for us. We go to the Gile and will launch from a leeward shore given the many options.	3/8/2021 7:52 AM
82	None	3/8/2021 7:17 AM
83	See above. It would be nice to have boat landings at more of the lakes.	3/6/2021 4:13 PM
84	Overall ok	3/6/2021 7:55 AM
85	There are 490 lakes in Iron county and about 5-10 maintained launches/ access points on county land	3/5/2021 2:44 PM
86	None	3/4/2021 8:36 PM
87	See above	3/4/2021 6:57 PM
88	Good	3/4/2021 2:21 PM
89	n.a	3/4/2021 1:43 PM
90	none	3/4/2021 12:42 PM
91	None	3/4/2021 6:49 AM
92	None	3/2/2021 10:08 PM
93	none	3/2/2021 10:34 AM
94	N/A	3/2/2021 9:29 AM
95	None	3/2/2021 9:12 AM
96	na	3/2/2021 8:55 AM
97	none	3/1/2021 11:48 AM

98	Water access could be improved at Oxbow Lake, for instance. Otherwise, pretty darn good.	2/28/2021 5:06 PM
99	N/a	2/28/2021 9:53 AM
100	Additiinal landings	2/27/2021 2:26 PM
101	concerns of transfer of plant growth from lake to lake,	2/27/2021 2:00 PM
102	no concerns	2/27/2021 10:24 AM
103	None	2/26/2021 8:06 PM
104	There need to be garbage cans installed at boat landings and popular fishing spots. my family and my kids 4-H club shouldn't have to clean up after the pigs who leave their trash everywhere.	2/26/2021 2:40 PM
105	Ok	2/26/2021 11:47 AM
106	Parking is the biggest issue.	2/26/2021 11:25 AM
107		2/26/2021 8:34 AM
108	No concerns	2/26/2021 6:59 AM
109	None	2/26/2021 5:11 AM
110	None at this time	2/25/2021 8:53 PM
111	No opinion	2/25/2021 7:02 PM
112	none	2/25/2021 6:39 PM
113	Very important. Provided by law	2/25/2021 3:35 PM
114	None	2/25/2021 3:22 PM
115	Na	2/25/2021 3:19 PM
116	Na	2/25/2021 2:29 PM
117	None	2/25/2021 2:17 PM
118	n/a	2/25/2021 1:33 PM
119	Boat docking fees are not being universally collected	2/25/2021 1:23 PM
120	great	2/25/2021 1:15 PM
121	All good	2/25/2021 12:51 PM
122	The towns and county need to maintain, not just have, access to Iron County waters.	2/25/2021 12:23 PM
123	Very accessible on all parts of Flowage	2/25/2021 12:20 PM
124	I feel a lot of smaller lakes could use public landings	2/25/2021 11:46 AM
125	better access to small lakes	2/25/2021 11:42 AM
126	Need more fishing access from shore	2/25/2021 11:41 AM
127	na	2/25/2021 11:36 AM

Q10 Regarding Iron County, WI Campgrounds, do you feel Iron County, WI:



ANSWER CHOICES	RESPONSES	
Has an adequate number of campground facilities.	29.14%	95
Has adequate number of campground facilities, but improvements are needed.	7.06%	23
Needs additional campground facilities.	19.63%	64
No Opinion	44.17%	144
Total Respondents: 326		

Q11 What improvements are needed at Iron County, WI Campgrounds. Be sure to identify location and improvements needed.

Answered: 125 Skipped: 201

#	RESPONSES	DATE
1	NA	4/13/2021 2:51 PM
2	None	4/8/2021 6:31 AM
3	More showers at Lake of the Falls	4/6/2021 5:18 PM
4	Consider adding other small, non-obtrusive, cozy campground facilities, similar to what is at Weber Lake, but at other locations.	4/4/2021 5:02 PM
5	None	4/1/2021 7:39 AM
6	I love Sandy Beach State Park but I like to be spontaneous in my plans. I really wish one did not have to go online to reserve i.e. would prefer to register when you get there.	3/31/2021 11:34 AM
7	50 amp service is becoming standard on campers and should always be considered for improvement	3/31/2021 10:26 AM
8	Signs for & maps of area hiking & bicycle trails are inadequate at all the campgrounds. Finish Saxon Harbor Campground	3/30/2021 4:50 PM
9	No concerns about existing campgrounds except maybe kiosks with hiking information.	3/30/2021 4:31 PM
10	none come to mind	3/30/2021 10:40 AM
11	none	3/30/2021 10:06 AM
12	Could have more remote, boondocking sites	3/30/2021 10:00 AM
13	N/A	3/29/2021 8:44 PM
14	Na	3/29/2021 7:44 PM
15	-	3/29/2021 7:00 PM
16	No opinion	3/29/2021 4:03 PM
17	None	3/29/2021 2:48 PM
18	Finish upgrades at Weber lake	3/29/2021 10:49 AM
19	more and larger camper sites	3/28/2021 7:44 PM
20	Bathrooms with plumbing. Campsites that are private/have trees so it's more camping and less trailer park	3/28/2021 11:59 AM
21	Lighting to bathrooms at night especially at black river harbor	3/27/2021 8:40 AM
22	NA	3/25/2021 4:48 AM
23	None	3/24/2021 11:01 PM
24	N/a	3/24/2021 7:03 PM
25	None	3/24/2021 6:57 PM
26	I don't use them so N/A	3/24/2021 5:40 PM
27	Na	3/24/2021 1:45 PM
28	Na	3/24/2021 1:23 PM
29	None	3/24/2021 1:03 PM

30	The county park at lake of the falls could use more room to lunch a boat, and some kind of a beach and better swimming aera	3/24/2021 12:50 PM
31	Only camp on turtle	3/24/2021 11:57 AM
32	N/A	3/24/2021 11:53 AM
33	No opinion	3/24/2021 11:35 AM
34	None	3/24/2021 11:35 AM
35	access to ATV Trails from there locations	3/24/2021 11:13 AM
36	Na	3/24/2021 11:12 AM
37	I think Iron County needs more ATV/UTV friendly campgrounds.	3/24/2021 10:59 AM
38	None	3/24/2021 5:07 AM
39	Need more places to dump grey water and black water waste.	3/23/2021 11:32 PM
40	None	3/23/2021 4:39 PM
41	N/a	3/23/2021 4:38 PM
42	Na	3/23/2021 3:37 PM
43	Dont use	3/23/2021 3:07 PM
44	NA	3/23/2021 2:57 PM
45	Pavement and on-site help	3/23/2021 2:10 PM
46	None	3/23/2021 1:51 PM
47	NA	3/23/2021 1:47 PM
48	Dispersed camping in the iron county forest would be a value add.	3/23/2021 1:38 PM
49	No concern	3/23/2021 1:22 PM
50	dont know	3/22/2021 5:51 PM
51	None	3/22/2021 12:13 PM
52	Na	3/22/2021 8:48 AM
53	I only stay at lake of the falls for camping and very happy with the bathroom and showers. Just keep them clean and I am good.	3/21/2021 11:16 PM
54	Need more private campgrounds.	3/21/2021 7:39 PM
55	NONE	3/21/2021 2:43 PM
56	None	3/21/2021 1:43 PM
57	More ATV/ UTV friendly campgrounds like Schomberg park	3/21/2021 1:26 PM
58	None	3/19/2021 11:19 AM
59	None	3/17/2021 10:56 AM
60	Development of a camping area near Casey Sag for waterfalls/hunting	3/16/2021 3:08 PM
61	Upgrades to older facilities/additional spaces with electrical hookup	3/16/2021 2:56 PM
62	Just better access to open access in iron county lands. Lots of nice remote spots that could be enjoyed!	3/16/2021 1:10 PM
63	None	3/16/2021 12:11 PM
64	Need more campsites.	3/16/2021 9:06 AM
65		3/16/2021 8:12 AM
66	Quiet space	3/16/2021 8:12 AM

67	Bathrooms	3/16/2021 8:10 AM
68	If ever possible, another shower building at lake of the falls campground would be great. It would also be nice to have a fish cleaning station there.	3/16/2021 7:49 AM
69	Quiet hours	3/16/2021 7:44 AM
70	None	3/16/2021 7:44 AM
71	More sites at current facilities or more campgrounds. Occupancy is 100% during holiday weekends.	3/12/2021 8:43 AM
72	none	3/10/2021 12:32 PM
73	Keep campgrounds for everyone, not just ATV's.	3/8/2021 11:35 AM
74	none	3/8/2021 11:21 AM
75	No comment	3/8/2021 9:24 AM
76	Signage potato river. Regular garbage checks.	3/8/2021 9:17 AM
77	I haven't looked at the new Saxon Harbor campground yet, but it looks promising. I like the marked backcountry campsites near Wren Falls on the NCT. The campground at Weber Lake could be an awesome spot but it has become run down over the years. That little lake is a gem with Whitecap and the Uller Trail right there. I like that there are water accessible sites on the Turtle-Flambeau.	3/8/2021 9:14 AM
78	Remote sites for day camping need to be protected from ATV's . Wren falls is an example	3/8/2021 8:37 AM
79	Reservation system could be more user friendly online	3/8/2021 8:23 AM
80	We don't camp much but certainly shower/restroom facilities are key for "glamming". Expensive though so as a taxpayer perhaps keep them rustic.	3/8/2021 7:52 AM
81	None	3/8/2021 7:17 AM
82	Stop catering to big rv s. Some rustic or back country sites would be great.	3/5/2021 2:44 PM
83	Add more remote camping areas. The campgrounds are too crowded	3/5/2021 1:57 PM
84	Be able to buy firewood at sites	3/4/2021 8:36 PM
85	Don't know	3/4/2021 6:57 PM
86	NA	3/4/2021 2:21 PM
87	no opinion	3/4/2021 1:43 PM
88	just looking for more campgrounds like lake of the falls as that one gets fairly full	3/4/2021 12:42 PM
89	None	3/4/2021 6:49 AM
90	More campgrounds	3/2/2021 10:08 PM
91	restrooms at weber lake, glad to see they are in for this season	3/2/2021 10:34 AM
92	N/A	3/2/2021 9:29 AM
93	None	3/2/2021 9:12 AM
94	na	3/2/2021 8:55 AM
95	none	3/1/2021 11:48 AM
96	Walk-in sites, backpacker sites.	2/28/2021 5:06 PM
97	N/a	2/28/2021 9:53 AM
98	Trees pruned to allow height access for 5th wheel trailers. 13.5' clearance needed.	2/27/2021 2:26 PM
99	Just clean up and trash removal.	2/27/2021 11:23 AM
100	More campsites in turtle flow age	2/27/2021 11:07 AM
101	none	2/27/2021 10:24 AM

102	Please always have at least some tent sites, if possible in a quiet area	2/26/2021 8:08 PM
103	None	2/26/2021 8:06 PM
104		2/26/2021 6:53 PM
105	More tent camping locations. all the public land in this county you would think there could be some hike-in camping available.	2/26/2021 2:40 PM
106	Not used	2/26/2021 11:47 AM
107	Parking at Lake of the falls could be added for boaters.	2/26/2021 11:25 AM
108	No place for winter RV camping. Why not allow this somewhere close to Hurley? We take the motor home over for snowmobiling and skiiing.	2/26/2021 6:59 AM
109	None	2/26/2021 5:11 AM
110	More packing	2/25/2021 8:53 PM
111	none	2/25/2021 6:39 PM
112	All campgrounds need constant maintenance. Budgets must include such work.	2/25/2021 3:35 PM
113	None	2/25/2021 3:22 PM
114	Na	2/25/2021 3:19 PM
115	A	2/25/2021 2:29 PM
116	None	2/25/2021 2:17 PM
117	n/a	2/25/2021 1:33 PM
118	I would like to see more primitive sites throughout the county parks in remote locations for privacy.	2/25/2021 1:23 PM
119	Year round camping	2/25/2021 1:19 PM
120	na	2/25/2021 1:15 PM
121	Nic	2/25/2021 12:51 PM
122	Need more picnic tables on the Flowage campsites, some do not have them	2/25/2021 12:20 PM
123	None	2/25/2021 11:46 AM
124	more campgrounds considering how many lakes	2/25/2021 11:42 AM
125	na	2/25/2021 11:36 AM

Q12 What types of, or locations for Campgrounds or facilities are needed in Iron County, WI?

Answered: 134 Skipped: 192

#	RESPONSES	DATE
1	NA	4/13/2021 2:51 PM
2	No opinion	4/8/2021 6:31 AM
3	One small lakes, rivers, Gile Flowage, possibly.	4/4/2021 5:02 PM
4	Some electric hookups as more campers are using units needing electricity	4/3/2021 9:46 AM
5	Sites with electricity	4/1/2021 10:00 AM
6	None	4/1/2021 7:39 AM
7	Rv with electricity sites, dumping stations	3/31/2021 10:26 AM
8	Improve what's there as suggested.	3/30/2021 4:50 PM
9	Camping with horses near trails	3/30/2021 4:45 PM
10	Expanding camping opportunities within Turtle Flambeau Scenic waterway.	3/30/2021 4:31 PM
11	Rustic with water on site.	3/30/2021 1:29 PM
12	n/a	3/30/2021 11:20 AM
13	more lodging and camping needed during spring/summer/fall months	3/30/2021 10:40 AM
14	na	3/30/2021 10:06 AM
15	More remote, boondocking sites or dispersed camping type areas.	3/30/2021 10:00 AM
16	N/A	3/29/2021 8:44 PM
17	NA	3/29/2021 7:44 PM
18	-	3/29/2021 7:00 PM
19	No opinion	3/29/2021 4:03 PM
20	Tolets at the B47 bomber crash site	3/29/2021 2:48 PM
21	no additional	3/29/2021 10:49 AM
22	larger and more room between sites	3/28/2021 7:44 PM
23	N/a	3/27/2021 8:40 AM
24	NA	3/25/2021 4:48 AM
25	None	3/24/2021 11:01 PM
26	N/a	3/24/2021 7:03 PM
27	RV and camper drain and fill stations	3/24/2021 6:57 PM
28	N/A	3/24/2021 5:40 PM
29	NA	3/24/2021 1:45 PM
30	Na	3/24/2021 1:23 PM
31	Atv/ITV accessible	3/24/2021 1:03 PM
32	more group sites and camper sites, other parts of TFF	3/24/2021 12:50 PM

33	None	3/24/2021 11:57 AM
34	N/A	3/24/2021 11:53 AM
35	No Opinion	3/24/2021 11:35 AM
36	More ATV/UTV accessible campgrounds	3/24/2021 11:35 AM
37	Doesn't need to be fancy, don't need water or sewer hookups, Electric would be nice	3/24/2021 11:13 AM
38	Na	3/24/2021 11:12 AM
39	ATV/UTV friendly and quiet campgrounds so people have a choice.	3/24/2021 10:59 AM
40	Good	3/24/2021 5:07 AM
41	RV accessible, and RV dump sites	3/23/2021 11:32 PM
42	Utv	3/23/2021 4:39 PM
43	N/a	3/23/2021 4:38 PM
44	Na	3/23/2021 3:37 PM
45	0	3/23/2021 3:07 PM
46	IDK	3/23/2021 2:57 PM
47	Mercer	3/23/2021 2:10 PM
48	None	3/23/2021 1:51 PM
49	NA	3/23/2021 1:47 PM
50	Dispersed camping in the iron county forest	3/23/2021 1:38 PM
51	No concern	3/23/2021 1:22 PM
52	Dont know	3/22/2021 5:51 PM
53	None	3/22/2021 12:13 PM
54	Na	3/22/2021 8:48 AM
55	n/a	3/21/2021 11:16 PM
56	Lake Of The Falls	3/21/2021 7:39 PM
57	NONE	3/21/2021 2:43 PM
58	I would like to see some State Forest campgrounds in Iron County.	3/21/2021 12:58 PM
59	Gile flowage campsites	3/19/2021 11:56 AM
60	Need more campgrounds	3/19/2021 11:33 AM
61	None	3/19/2021 11:19 AM
62	Quieter campgrounds with no ATVs	3/17/2021 8:21 PM
63	None	3/17/2021 10:56 AM
64	Frisbee golf course, Casey Sag campground, transient slips on Gile Flowage	3/16/2021 3:08 PM
65	More mountain bike trails!! Contact Rock Solid Trail Contracting out of Copper Harbor, MI	3/16/2021 2:56 PM
66	Just opening up our resources to have better access would be a good start.	3/16/2021 1:10 PM
67	None	3/16/2021 12:11 PM
68	atv utv friendly	3/16/2021 10:54 AM
69	Rv campsites with atv trail access.	3/16/2021 9:06 AM
70		3/16/2021 8:12 AM
71	Pristine walk in camping locations, yerts	3/16/2021 8:12 AM

72	Just need more options. Only a couple and its a long summer	3/16/2021 8:10 AM
73	Near lakes or ATV trails	3/16/2021 7:49 AM
74	Have plenty	3/16/2021 7:44 AM
75	Not sure	3/16/2021 7:44 AM
76	I think campgrounds and cabins like those along the North Country trail/Uller trail are exciting, offering a more wild experience for users.	3/12/2021 11:34 AM
77	Located near some of the many waterfalls and hiking trails.	3/12/2021 8:43 AM
78	none	3/10/2021 12:32 PM
79	HORSE CAMPGROUNDS	3/9/2021 9:28 PM
80	none	3/8/2021 11:21 AM
81	I prefer more rustic sites, and there are a number but would focus on those where you are close to nature. Others near waterfalls would be nice. Maybe a car camping accessible site near Wren/Foster/Rouse falls. Something on the Gile Flowage would be nice too. It's an amazing body of water. I've never used Schomberg Park campground, but it seemed very much geared toward ATV traffic and that's not something I am looking for.	3/8/2021 9:14 AM
82	Remote yurts on the Uller trail.	3/8/2021 8:23 AM
83	Can always add more for the busy weekends	3/8/2021 7:17 AM
84	Dispersed or back country	3/5/2021 2:44 PM
85	Again more remote campsites. Add one to the end of Upson Lake Road.	3/5/2021 1:57 PM
86	More tent sites would be great! More secluded tent sights, walk in sites for more privacy	3/5/2021 12:27 PM
87	They are good	3/4/2021 8:36 PM
88	Don't know	3/4/2021 6:57 PM
89	NA	3/4/2021 2:21 PM
90	n/a	3/4/2021 1:43 PM
91	camper campsites electric is not even needed.	3/4/2021 12:42 PM
92	None	3/4/2021 6:49 AM
93	Lakefront.	3/2/2021 10:08 PM
94	Weber Lake or Upson area small campground like Shaumberg Park	3/2/2021 8:55 PM
95	none	3/2/2021 10:34 AM
96	N/A	3/2/2021 9:29 AM
97	None	3/2/2021 9:12 AM
98	na	3/2/2021 8:55 AM
99	none	3/1/2021 11:48 AM
100	Work with the state to add a trail into state lands at Lake of the Falls campground. Perhaps have a small campground just for hikers.	2/28/2021 5:06 PM
101	Some camping facilities would be appreciated on the Gile flowage	2/28/2021 1:02 PM
102	N/a	2/28/2021 9:53 AM
103	The more, the better.	2/27/2021 2:26 PM
104	I think they are great for how I like to camp, small private no electric. I don't like camping with RVs or big groups	2/27/2021 11:23 AM
105	More paddle in campsites and back pack in sites	2/27/2021 11:07 AM
106	none	2/27/2021 10:24 AM

107	Can't think of any	2/26/2021 8:06 PM
108		2/26/2021 6:53 PM
109	hike in camping, rustic camping	2/26/2021 2:40 PM
110	Not used	2/26/2021 11:47 AM
111	Murray's Landing could stand a large camping property with expanded restroom facilities and with an improved boat launch	2/26/2021 11:25 AM
112	More campgrounds in general, with tent camping available. Electric and water necessary with and dump station a plus.	2/26/2021 10:27 AM
113	Winter time camping for RV	2/26/2021 6:59 AM
114	None	2/26/2021 5:11 AM
115	None	2/25/2021 8:53 PM
116	North Country Trail remote campsites are great and appreciated as a backcountry option	2/25/2021 8:16 PM
117	It would be nice if there were hiking tails associated with the campground. There a lot of county and state land adjacent to some of the campgrounds (Lake of the Falls).	2/25/2021 6:40 PM
118	none	2/25/2021 6:39 PM
119	Maybe another one geared specifically towards atv/utv. Wash bay or showers.	2/25/2021 4:09 PM
120	Tents, small campers, RVs.	2/25/2021 3:35 PM
121	None	2/25/2021 3:22 PM
122	Na	2/25/2021 3:19 PM
123	Na	2/25/2021 2:29 PM
124	None	2/25/2021 2:17 PM
125	n/a	2/25/2021 1:33 PM
126	kayak routes mapped on our rivers and lakes with in and out access points.	2/25/2021 1:23 PM
127	na	2/25/2021 1:15 PM
128	Nic	2/25/2021 12:51 PM
129	Free rustic campgrounds like Shay Dam are GREAT	2/25/2021 12:49 PM
130	More with dump statioms	2/25/2021 12:20 PM
131	None	2/25/2021 11:46 AM
132	bathrooms at sportmans landing	2/25/2021 11:42 AM
133	na	2/25/2021 11:36 AM
134	More campgrounds in or near Mercer and Springstead	2/25/2021 11:22 AM

Q13 Please provide concerns or comments regarding Campgrounds within Iron County, WI.

Answered: 114 Skipped: 212

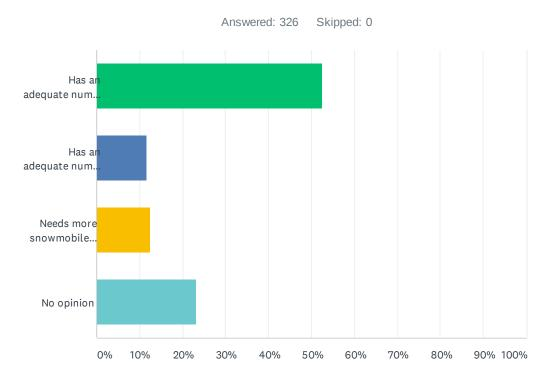
#	RESPONSES	DATE
1	NA	4/13/2021 2:51 PM
2	None	4/8/2021 6:31 AM
3	None	4/4/2021 5:02 PM
4	None	4/1/2021 7:39 AM
5	I would really like to self register at a camp ground vs doing this online. I like to see what the camp site is like not to mention the weather.	3/31/2021 11:34 AM
6	Expanding number of rv sites with electric	3/31/2021 10:26 AM
7	No comment	3/30/2021 4:31 PM
8	n/a	3/30/2021 11:20 AM
9	none come to mind	3/30/2021 10:40 AM
10	NA	3/30/2021 10:06 AM
11	Usually pretty good.	3/30/2021 10:00 AM
12	N/A	3/29/2021 8:44 PM
13	None	3/29/2021 7:44 PM
14	-	3/29/2021 7:00 PM
15	No opinion	3/29/2021 4:03 PM
16	None	3/29/2021 2:48 PM
17	The County has priced Saxon harbor campground the same as higher end campgrounds and Marinas with more ammenities. The camping price is too high.	3/29/2021 12:04 PM
18	none	3/29/2021 10:49 AM
19	none	3/28/2021 7:44 PM
20	N/a	3/27/2021 8:40 AM
21	NA	3/25/2021 4:48 AM
22	None	3/24/2021 11:01 PM
23	N/a	3/24/2021 7:03 PM
24	None	3/24/2021 6:57 PM
25	N/A	3/24/2021 5:40 PM
26	Na	3/24/2021 1:45 PM
27	Na	3/24/2021 1:23 PM
28	Over crowded	3/24/2021 1:03 PM
29	They are well maintained and cleaned	3/24/2021 12:50 PM
30	None	3/24/2021 11:57 AM
31	N/A	3/24/2021 11:53 AM

32	None	3/24/2021 11:35 AM
33	None	3/24/2021 11:35 AM
33 34	Na None	3/24/2021 11:35 AM 3/24/2021 11:12 AM
35	Same above. Choices.	3/24/2021 11:12 AM 3/24/2021 10:59 AM
36	No	3/24/2021 10:39 AW
37	None	3/23/2021 11:32 PM
38	N Nove	3/23/2021 4:39 PM
39	None	3/23/2021 4:38 PM
40	Na	3/23/2021 3:37 PM
41	Dont use	3/23/2021 3:07 PM
42	none	3/23/2021 2:57 PM
43	Most are north	3/23/2021 2:10 PM
44	None	3/23/2021 1:51 PM
45	NA	3/23/2021 1:47 PM
46	Need better stairs to water at Lake of the Falls	3/23/2021 1:46 PM
47	No concern	3/23/2021 1:22 PM
48	None	3/22/2021 5:51 PM
49	None	3/22/2021 12:13 PM
50	Na	3/22/2021 8:48 AM
51	keeping bathrooms clean and bug free, and plenty of garbage cans.	3/21/2021 11:16 PM
52	None	3/21/2021 7:39 PM
53	NONE	3/21/2021 2:43 PM
54	No concerns	3/19/2021 11:19 AM
55	None	3/17/2021 10:56 AM
56	Schomberg Park is a fantastic campground	3/16/2021 3:08 PM
57	Easier access, in small sites limit the amount of seasonal campsites being used by one person. Also having a year round pass that isn't attached to a vehicle would be good, I shouldn't be restricted on what I drive to the sites etc.	3/16/2021 1:10 PM
58	None	3/16/2021 12:11 PM
59	1	3/16/2021 10:29 AM
60	Need another Public campground further north.	3/16/2021 9:06 AM
61		3/16/2021 8:12 AM
62	They're being overran by ATVs. And I understand we need these locations, but camping is meant to get out in the silence of nature	3/16/2021 8:12 AM
63	More people coming up with covid and not enough space	3/16/2021 8:10 AM
64	It's too expensive to stay at Saxon harbor campground.	3/16/2021 7:49 AM
65	Litter	3/16/2021 7:44 AM
66	None	3/16/2021 7:44 AM
67	A facility that offers tent camping with facilities to draw the non-motorized tourist.	3/12/2021 8:43 AM
68	none	3/10/2021 12:32 PM

69	none	3/8/2021 11:21 AM
70	none	3/8/2021 11:21 AM 3/8/2021 9:14 AM
70	ATV's need to be confined to roads, not hiking trails	3/8/2021 9.14 AM 3/8/2021 8:37 AM
72	Unkown site availability	3/8/2021 8:23 AM
73		3/8/2021 8.23 AM 3/8/2021 7:17 AM
	None They were too experted last year	
74	They were too crowded last year	3/6/2021 7:55 AM
75	Additional campgrounds needed	3/6/2021 7:04 AM
76	Provide firewood	3/4/2021 8:36 PM
77	···	3/4/2021 6:57 PM
78	NA	3/4/2021 2:21 PM
79	n/a	3/4/2021 1:43 PM
80	None	3/4/2021 6:49 AM
81	That's all.	3/2/2021 10:08 PM
82	are well taken care of	3/2/2021 10:34 AM
83	N/A	3/2/2021 9:29 AM
84	None	3/2/2021 9:12 AM
85	na	3/2/2021 8:55 AM
86	none	3/1/2021 11:48 AM
87	With the natural beauty of Iron Co., it is a shame that more sites are not available	2/28/2021 1:02 PM
88	N/a	2/28/2021 9:53 AM
89	NA	2/27/2021 2:26 PM
90	Need more of them in wilderness areas	2/27/2021 11:07 AM
91	Too many people don't need any more promotion	2/27/2021 10:24 AM
92	None	2/26/2021 8:06 PM
93		2/26/2021 6:53 PM
94	Not used	2/26/2021 11:47 AM
95	Far too much emphasis on out of state rv campers. That's not camping at all, that's rich people demanding to be pampered with deluxe amenities. Alot of folks getting back to nature or discovering it for the first time, want simple things like being able to shower after hiking all day	2/26/2021 11:25 AM
96	Saxon is great. Need more like that along side by side and along snowmobile route in winter.	2/26/2021 6:59 AM
97	None	2/26/2021 5:11 AM
98	Space	2/25/2021 8:53 PM
99	We need to give visitors access to hiking trails - Saxon Harbor also has a lot of near by public lands that could support trails.	2/25/2021 6:40 PM
100	don't camp	2/25/2021 6:39 PM
101	Noise and over use can be a problem.	2/25/2021 3:35 PM
102	None	2/25/2021 3:22 PM
103	Na	2/25/2021 3:19 PM
104	Na	2/25/2021 2:29 PM
105	None	2/25/2021 2:17 PM

106	n/a	2/25/2021 1:33 PM
107	The Saxon Harbor campground looks amazing	2/25/2021 1:23 PM
108	na	2/25/2021 1:15 PM
109	Nic	2/25/2021 12:51 PM
110	Na	2/25/2021 12:20 PM
111	None	2/25/2021 11:46 AM
112	need more	2/25/2021 11:42 AM
113	na	2/25/2021 11:36 AM
114	My only concern was late night noise at Saxon Harbor. People partying on big boats in the harbor kept us awake until 1am until the police were called.	2/25/2021 11:18 AM

Q14 Regarding Snowmobile Trails, do you feel Iron County, WI:



ANSWER CHOICES		
Has an adequate number of miles of snowmobile trails.	52.45%	171
Has an adequate number of miles of snowmobile trails but improvements are needed.	11.66%	38
Needs more snowmobile trails.	12.58%	41
No opinion	23.31%	76
Total Respondents: 326		

Q15 Please list areas and Snowmobile Trail improvement(s) needed in Iron County, WI. Please identify locations and improvements needed.

Answered: 152 Skipped: 174

#	RESPONSES	DATE
1	Better trails / more trails near Springstead	4/13/2021 2:51 PM
2	Don't snowmobile	4/8/2021 6:31 AM
3	less road use more trails	4/6/2021 5:26 PM
4	Trails out to Island lake	4/5/2021 6:55 PM
5	None	4/4/2021 5:02 PM
6	None	4/1/2021 7:39 AM
7	Better signing on the south end of the flambeau flowage	3/31/2021 10:29 AM
8	No opinion	3/31/2021 10:26 AM
9	Signage to slow down at all ski trail crossings. Snowmobile clubs can pay a larger share through trail fees for improvements to their trails	3/30/2021 4:50 PM
10	need grooming where trail goes along a road. Need alternative routes when roads plowed.	3/30/2021 4:45 PM
11	There appear to be adequate snowmobile trails however we need to keep snowmobiles off of paved bike trails.	3/30/2021 4:31 PM
12	keep them off Co Hwy H Mercer	3/30/2021 11:20 AM
13	Better signage on Iron county trails would really help people that are new to the county trails be able to get around	3/30/2021 10:47 AM
14	no opinion	3/30/2021 10:40 AM
15	More snow next year please. :)	3/30/2021 10:06 AM
16	no opinion	3/30/2021 10:00 AM
17	Island lake area	3/30/2021 9:20 AM
18	N/A	3/29/2021 8:44 PM
19	None	3/29/2021 7:44 PM
20	could always have more	3/29/2021 7:00 PM
21	Snowmobilers should strive to be less dangerous so there are less deaths in Iron County doing that activity.	3/29/2021 4:45 PM
22	road crossing repavements	3/29/2021 4:11 PM
23	None needed	3/29/2021 4:03 PM
24	Bulldozer work on Graveling on 77/6-7/2	3/29/2021 2:48 PM
25	Trail 182 in Springstead	3/29/2021 1:26 PM
26	WE need to relocate routes onto Iron County land for safer snowmobiling. We have enough County forest land to accommodate more trails and eliminate routes - especially the ones that are not safe because of more vehicular traffic.	3/29/2021 12:04 PM
27	Efforts are still needed for safety purposes, to move some sections of trail off the county roads. one area is Obrian Lake rd, Hoyt rd, and Anderson Rd	3/29/2021 10:49 AM
28	?	3/28/2021 7:44 PM

29	Upson Lake Rd, O'Brian Rd, Hoyt Rd, Snack Track, Spring Camp RD	3/28/2021 2:43 PM
30	N/a	3/27/2021 8:40 AM
31	Trails are awesome and maintained and groomed often!	3/26/2021 9:48 AM
32	Trail to Price Co.	3/25/2021 7:23 AM
33	Springstead. Low lying areas with water	3/25/2021 4:48 AM
34	Flambeau Flowage access on the Springstead side. A trail could be put in off of Boot Lake Road going north to Flowage.	3/24/2021 11:01 PM
35	Spring stead area	3/24/2021 7:03 PM
36	None	3/24/2021 6:57 PM
37	I can't think of any improvements needed.	3/24/2021 5:40 PM
38	Na	3/24/2021 1:45 PM
39	Na	3/24/2021 1:23 PM
40	All are fine	3/24/2021 1:03 PM
41	We are having more and more issues with beavers and swamps across the county, they do not seem to be looked ate the same way as with trails within town.	3/24/2021 12:50 PM
42	Only use for utv	3/24/2021 11:57 AM
43	Trail 182 in southern Iron county needs work	3/24/2021 11:53 AM
44	N/A	3/24/2021 11:53 AM
45	More snow	3/24/2021 11:35 AM
46	None	3/24/2021 11:35 AM
47	Less gravel road routes, more woodland trails	3/24/2021 10:42 AM
48	8A is example where bridge is needed so all of trail can be groomed over creek area.	3/24/2021 6:25 AM
49	Good	3/24/2021 5:07 AM
50	Many of the trails south of the gile flowage are not labeled well enough for snow goers or atvers to know where they are in the even of an accident. I think its necessary to start labeling the trails in more areas on the trail so that people are aware of their location. Maybe make trail marker signs bigger.	3/23/2021 11:32 PM
51	Stop opening trails on a specific date, open them like everyone else does, on snow totals only!! When you open on 6" of snow it's tough to ever have good and safe conditions, I believe it's greed by the business owners who could care less about the public safety!!	3/23/2021 7:49 PM
52	None	3/23/2021 4:39 PM
53	None	3/23/2021 4:38 PM
54	Signage everywhere	3/23/2021 4:16 PM
55	Public parking and restrooms along trails	3/23/2021 3:37 PM
56	None	3/23/2021 3:07 PM
57	NA	3/23/2021 2:57 PM
58	Another trail to Saxon and improvements on TRAIL 3 to Saxon harbor	3/23/2021 2:16 PM
59	More trail on county and state land	3/23/2021 2:10 PM
60	Springstead area trail reroutes and swamp issues	3/23/2021 2:04 PM
61	N	3/23/2021 1:47 PM
62	More	3/23/2021 1:46 PM
63	It would be nice to see additional trails in the north central part of the county. Seems trail 2,	3/23/2021 1:22 PM

and 77 are the only option at this time. Additional trail to Ashland county in the western part of Iron would also be beneficial.

	non would also be beneficial.	
64	N/A	3/22/2021 5:51 PM
65	None	3/22/2021 12:13 PM
66	None	3/22/2021 8:48 AM
67	Need work on wetland areas and some widening.	3/22/2021 7:45 AM
68	n/a	3/21/2021 11:16 PM
69	Need additional trails to allow snowmobiles to go to different towns and additional locations especially Mercer area.	3/21/2021 7:39 PM
70	Widening of trails	3/21/2021 6:46 PM
71	Better signs at some intersections	3/21/2021 3:32 PM
72	Need a trail from fisher lake over to Winchester area.	3/21/2021 3:27 PM
73	NONE	3/21/2021 2:43 PM
74	Just need more woods trails than road	3/21/2021 1:43 PM
75	None	3/19/2021 11:19 AM
76	Get snowmobiles off of town roads! Fewer snowmobile trails. More law enforcement on the trails!	3/17/2021 8:21 PM
77	None	3/17/2021 10:56 AM
78	Boomer Creek area, west on Hwy 77 towards Ashland County for trail development, extend Trail 2 towards Ashland County	3/16/2021 3:08 PM
79	Just more would be good! Also opening areas for off trail riding would be nice, like MI has.	3/16/2021 1:10 PM
80	Would like to see the trail go through the rock cut again	3/16/2021 11:13 AM
81	General signage is a continuous improvement, constantly evolving directional signage to help new riders to the area stay on trail and going in the right direction.	3/16/2021 10:55 AM
82	1	3/16/2021 10:29 AM
83		3/16/2021 8:12 AM
84	South of Mercer the trail was moved to the bike trail at the end of the season. To keep good relations with the silent sports crowd, I recommend not doing this again in the future. Better signage to stay off of the trail is needed as well or fencing.	3/16/2021 8:12 AM
85	Springstead area has a section that never gets groomed	3/16/2021 8:10 AM
86	Possibly widen some of the woods trails.	3/16/2021 7:49 AM
87	None	3/16/2021 7:44 AM
88	N/a	3/12/2021 8:43 AM
89	none	3/10/2021 12:32 PM
90	More signage on roads to keep snowmobiles off , where they are not alliwed	3/9/2021 7:09 PM
91	none	3/8/2021 11:21 AM
92	It sounds like several folks died in a similar location. It is heartbreaking	3/8/2021 9:17 AM
93	I don't snowmobile	3/8/2021 9:14 AM
94	Lake Obrien Rd-signs protecting residents from traffic	3/8/2021 8:37 AM
95	A much better sign system is required, universal bar/restraint signs, every intersection signed and more trail map kiosks. Lots of visitors complain about poor signage on trails	3/8/2021 7:17 AM
96	Spring stead/park Falls connector	3/5/2021 2:44 PM

97	None	3/4/2021 8:36 PM
98		3/4/2021 6:57 PM
99	NA	3/4/2021 2:21 PM
100	n/a	3/4/2021 1:43 PM
101	None	3/4/2021 6:49 AM
102	None	3/2/2021 10:08 PM
103	Apple Creek road to Upson trail, not road. Better high-ground trail between Westbranch 15 and trail 8 by Island Lake Road and all the way to Apple Creek road (to stay off plowed roads)	3/2/2021 8:55 PM
104	Wider. Signage	3/2/2021 8:51 PM
105	need to get off roadwaysHoyt Road for example	3/2/2021 8:08 PM
106	none	3/2/2021 10:34 AM
107	N/A	3/2/2021 9:29 AM
108	None	3/2/2021 9:12 AM
109	Upson area	3/1/2021 11:48 AM
110	Some areas that are trails get plowed down too much to allow snowmobile to use. Murrays Landing Rd and Cramer Lake Rd are 2 examples	2/28/2021 7:05 PM
111	More trails in the Saxon area that connects to Hurley	2/28/2021 5:49 PM
112	Road crossings with little visibility to see snowmobiles/cars in advanced	2/28/2021 2:30 PM
113	Enforced slower speed limits, especially through community areas	2/28/2021 10:40 AM
114	None	2/28/2021 9:53 AM
115	NA	2/27/2021 2:26 PM
116	don't know	2/27/2021 10:24 AM
117	Trails could always be wider	2/26/2021 8:14 PM
118	None	2/26/2021 8:06 PM
119	Anywhere possible to have more trails	2/26/2021 7:01 PM
120	None	2/26/2021 6:53 PM
121	Signage can be better. Too bad people don't know what stop signs are and stay on the trail means	2/26/2021 1:16 PM
122	Trails are good. More in the springstead area	2/26/2021 11:47 AM
123	Signage has come a long way but still needs statewide standardization.	2/26/2021 11:25 AM
124	Please consider recommending no ATV/UTV's on snowmobile trails from December thru March.	2/26/2021 11:17 AM
125	More trails	2/26/2021 8:34 AM
126	Ways to bypass the grade when snow is light.	2/26/2021 7:59 AM
127	More	2/26/2021 6:59 AM
128	None	2/26/2021 5:11 AM
129	None, you get to much money for lack of trail conditions	2/25/2021 8:53 PM
130	don't snowmobile	2/25/2021 6:39 PM
131	It would be nice if flowage road had a trail instead of a road route. I see springstead area already improving but more trail and more trail where its not so swampy. Maybe some different routes or a bridge in a certain bad wet spot.	2/25/2021 4:09 PM

132	Improve run-off drainage.	2/25/2021 3:35 PM
133	None. We love riding iron county. It's our favorite place to ride	2/25/2021 3:22 PM
134	Na	2/25/2021 3:19 PM
135	Connector from Saxon/Gurney to Mellen	2/25/2021 3:15 PM
136	Would be nice to move the trails off the plowed roads	2/25/2021 2:42 PM
137	Na	2/25/2021 2:29 PM
138	Just more snow	2/25/2021 2:17 PM
139	n/a	2/25/2021 1:33 PM
140	better signs for closed trails and to encourage them to stay on the trails	2/25/2021 1:23 PM
141	Keep trails off roadways	2/25/2021 1:19 PM
142	do a signage check for direction accuracy	2/25/2021 1:15 PM
143	Better identify road intersections with road name and also trail number on orange diamonds.	2/25/2021 1:03 PM
144	Trails to springstead	2/25/2021 12:51 PM
145	They plow some of the roads too much I know vehicles still need to travel. Do like Springstead does, always keep 4 inches on the road. The maps need some improvements	2/25/2021 12:20 PM
146	Need to fix the swamp that always detours trail 9 onto ff by the turtle flambeu flowage	2/25/2021 11:58 AM
147	Signage is poor and needs to be updated. Easy to get lost because of old and damaged signs	2/25/2021 11:46 AM
148	County plow trucks could cut the road sides with the wing blade to make usable shelf to ride snowmobile	2/25/2021 11:46 AM
149	iron county to the main corrider to ashland county out at the flowage	2/25/2021 11:42 AM
150	The fact that Iron County loses 30-50% of its snowmobile trails year in and year out to logging.	2/25/2021 11:40 AM
151	stop plowing the road routes bare	2/25/2021 11:36 AM
152	Try to get trail off of Flowage Road in Springstead.	2/25/2021 11:31 AM

Q16 Please provide any other concerns or comments regarding Iron County, WI Snowmobile Trails.

Answered: 139 Skipped: 187

#	RESPONSES	DATE
1	NA	4/13/2021 2:51 PM
2	None	4/8/2021 6:31 AM
3	loggers scaping the roads down to bare ground and plowing the roads that are part of the trails down to bare ground	4/6/2021 5:26 PM
4	Too many roads need trails through woods	4/5/2021 6:55 PM
5	None	4/4/2021 5:02 PM
6	None	4/1/2021 7:39 AM
7	No opinion	3/31/2021 10:26 AM
8	Keep them sober & away from homes late at night. The noise & lights are very annoying, wake the whole house. Noisy, rude, smelly, a pain in the posterior, pollute the air, damage the environment	3/30/2021 4:50 PM
9	Very difficult to access trails from roads because no snow shoulder is left for snowmobiles. Our snowmobiling is cut short because we can't access trails when roads are bare.	3/30/2021 4:45 PM
10	Speed of newer snowmobiles seems to increase accidents.	3/30/2021 4:31 PM
11	n/a	3/30/2021 11:20 AM
12	Enjoy riding in Iron county every winter	3/30/2021 10:47 AM
13	no opinion	3/30/2021 10:40 AM
14	Done well	3/30/2021 10:06 AM
15	Good trails	3/30/2021 10:00 AM
16	Some signage is not correct	3/30/2021 9:20 AM
17	N/A	3/29/2021 8:44 PM
18	NA	3/29/2021 7:44 PM
19	-	3/29/2021 7:00 PM
20	See above. It's tragic how deadly snowmobiling is in general, but specifically Iron County. It's a blackmark on that activity to be sure.	3/29/2021 4:45 PM
21	None	3/29/2021 4:03 PM
22	Mostly groomed excellent. 6 and 7 more offen.	3/29/2021 2:48 PM
23	see above Grooming has been great	3/29/2021 10:49 AM
24	?	3/28/2021 7:44 PM
25	Plowing on the town roads that are used for the trails. They should not be plowed or move the trails.	3/28/2021 2:43 PM
26	N/a	3/27/2021 8:40 AM
27	Local clubs do a good job maintaining the trails.	3/26/2021 3:32 AM
28	Get off flowage road and change trail behind Birches and leave snow on the side of Springstead Rd.	3/25/2021 7:23 AM

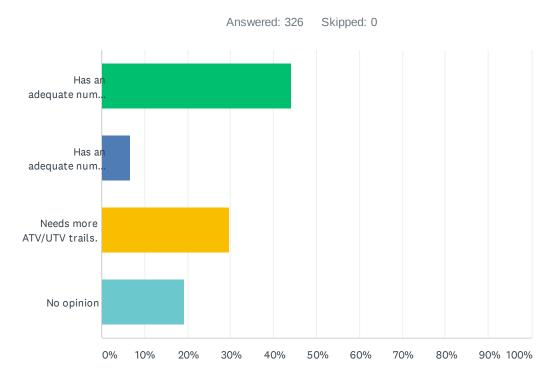
29	NA	3/25/2021 4:48 AM
30	Na	3/24/2021 11:01 PM
31	N/a	3/24/2021 7:03 PM
32	None	3/24/2021 6:57 PM
33	None	3/24/2021 5:40 PM
34	Na	3/24/2021 1:45 PM
35	Na	3/24/2021 1:23 PM
36	None	3/24/2021 1:03 PM
37	Bridges do not seem to be looked into on a timely factor	3/24/2021 12:50 PM
38	Nice to have winter utv access	3/24/2021 11:57 AM
39	It's going to be hard to get the use of private land without some benefit to the landowner (property tax break)	3/24/2021 11:53 AM
40	N/A	3/24/2021 11:53 AM
41	Keeping people on the trail	3/24/2021 11:35 AM
42	None	3/24/2021 11:35 AM
43	better signage and mile charts to things at more intersections.	3/24/2021 10:42 AM
44	Tracking of groomers hours is great. Would like to have county assess traffic on trails and make recommendations of grooming schedules. For example trail counters that could upload and notify clubs as to snowmobile traffic to help keep trails groomed. This will benefit businesses in the county.	3/24/2021 6:25 AM
45	Good	3/24/2021 5:07 AM
46	None	3/23/2021 11:32 PM
47	None	3/23/2021 4:39 PM
48	None	3/23/2021 4:38 PM
49	Need public bathroom facilities and dedicated snowmobile parking areas. Private properties around the bars are bring used as public restrooms when people stop at the bars along the trails.	3/23/2021 3:37 PM
50	No	3/23/2021 3:07 PM
51	NA	3/23/2021 2:57 PM
52	All trails need to be brushed more often	3/23/2021 2:16 PM
53	Always and more trails and better unforced laws on trails	3/23/2021 2:10 PM
54	N	3/23/2021 1:47 PM
55	Additional trail from Fisher lake heading north that connects to 8A would be nice to have. Fisher lake trail is currently a dead end. Something to make a North loop after leaving that area would benefit any businesses out that way as well.	3/23/2021 1:22 PM
56	None	3/22/2021 5:51 PM
57	None	3/22/2021 12:13 PM
58	None	3/22/2021 8:48 AM
59	Signage	3/22/2021 7:45 AM
60	n/a	3/21/2021 11:16 PM
61	Iron Co rocks when the sow is blowng	3/21/2021 7:39 PM
62	Need additional trails.	3/21/2021 7:39 PM

63	Awesome co to ride	3/21/2021 3:32 PM
64	More trails that are not on plowed roads. Cedar lake rd for example	3/21/2021 3:27 PM
65	Clubs do an excellent job	3/21/2021 2:47 PM
66	NONE	3/21/2021 2:43 PM
67	None	3/19/2021 11:19 AM
68	Snowmoiles do not stay on the trais, especially when the railroad grades deteriorate, then they use ditches and the paved bike trail in Mercer. Snowmobiles operate too fast and with disregard to pedestrians on town roads. Snowmobiles operate off the trails on to private property without permission. Snowmobiles do not stop at stop signs especially where they cross town roads causeing many near miss accidents throughout the year. Iron County needs to provide significantly more law enforcement! Need to enforce noise violations!	3/17/2021 8:21 PM
69	There are more than enough motorized trails in Iron County. I don't think you can go anywhere without hearing them.	3/17/2021 8:03 PM
70	None	3/17/2021 10:56 AM
71	Reduce road routes through trail development	3/16/2021 3:08 PM
72	None	3/16/2021 1:10 PM
73	Can Iron Co snowmobile trails be used by cyclists during the summer?	3/16/2021 10:55 AM
74	1	3/16/2021 10:29 AM
75		3/16/2021 8:12 AM
76	I appreciate the trails and like to snowmobile, but we need to be aware of building relations with those who don't and keeping the relationships we have by respecting others.	3/16/2021 8:12 AM
77	It may be beneficial to allow ATV'S on the town roads as usual in the winter, but I believe it would be beneficial for the snowmobile trails to not allow ATV'S on the trails in the winter. This past winter there was a lot of rutting from ATV'S on the snowmobile trails.	3/16/2021 7:49 AM
78	None	3/16/2021 7:44 AM
79	Lots of excellent cooperation around keeping Iron County snowmobile trails at their best!	3/12/2021 11:34 AM
80	Very well maintained trail system.	3/12/2021 8:43 AM
81	none	3/10/2021 12:32 PM
82	No more needed near me. Snowmobiles and ATV's are often on the state highway near Gurney - not safe due to ditch line slopes and hilly terrain, plus it's not legal.	3/8/2021 11:35 AM
83	none	3/8/2021 11:21 AM
84	I wish snowmobiles would stay on trails and not veer off onto private property	3/8/2021 9:24 AM
85	Is there anything we can do to prevent snowmobile deaths?	3/8/2021 9:17 AM
86	n/a	3/8/2021 9:14 AM
87	People who throw trash on trails from either snowmobile or atv's	3/8/2021 7:52 AM
88	Love the joint trail signage that Michigan uses	3/8/2021 7:17 AM
89	I have to pick up their garbage after the snow melts every spring. Hundreds of beer cans.	3/6/2021 7:55 AM
90	We have more than enough, we don't need anymore snowmobile trails.	3/5/2021 12:27 PM
91	None	3/4/2021 8:36 PM
92		3/4/2021 6:57 PM
93	NA	3/4/2021 2:21 PM
94	n/a	3/4/2021 1:43 PM

96	None	3/2/2021 10:08 PM
97	Signs should be unified for Summer and Winter use (both symbols or no symbols on speed signs)	3/2/2021 8:55 PM
98	speed needs to be monitored, off trail riders need to be ticketed, stop overserving at bars	3/2/2021 8:08 PM
99	none	3/2/2021 10:34 AM
100	N/A	3/2/2021 9:29 AM
101	None	3/2/2021 9:12 AM
102	Several trails run on roads that are typically plowed all winter. Finding alternate routes for these trails would take this traffic off those roads and be a safer situation not mixing use.	3/1/2021 11:48 AM
103	More signage at intersections	2/28/2021 7:05 PM
104	Great club that does ALOT for the community in keeping up the trails, encouraging tourism	2/28/2021 2:30 PM
105	Need to keep snowmobileres off xc trails!	2/28/2021 10:40 AM
106	None	2/28/2021 9:53 AM
107	NA	2/27/2021 2:26 PM
108	none	2/27/2021 10:24 AM
109	None	2/26/2021 8:06 PM
110	None	2/26/2021 6:53 PM
111	Atv's and UTV's need to be prohibited on trails between Dec and March.	2/26/2021 11:50 AM
112	Always great trails.	2/26/2021 11:47 AM
113	Please consider recommending no ATV/UTV's on snowmobile trails from December thru March.	2/26/2021 11:17 AM
114	Concerned about the deaths due to drinking and speeding and the disrespect for private landowners property. Going off trail and driving too fast past residences on roads.	2/26/2021 10:27 AM
115	Keep ATV/UTV's off snowmobile trails December thru March!!!	2/26/2021 8:34 AM
116	Couple of the woods trails could use culverts to get rid of the wet holes. Trail 13 is one that comes to mind	2/26/2021 7:59 AM
117	Need more	2/26/2021 6:59 AM
118	Great trails	2/26/2021 5:11 AM
119	Be honest with time out on trails! Don't be pigs with supplemental	2/25/2021 8:53 PM
120	none	2/25/2021 6:39 PM
121	Maybe a trail from upson to mellen Or somewhere else on the western side of iron county.	2/25/2021 4:09 PM
122	More patrol by sheriff and warden during weekends.	2/25/2021 3:35 PM
123	None	2/25/2021 3:22 PM
124	Na	2/25/2021 3:19 PM
125	The signage on the trails could be better.	2/25/2021 2:42 PM
126	Na	2/25/2021 2:29 PM
127	Love iron county trails	2/25/2021 2:17 PM
128	n/a	2/25/2021 1:33 PM
129	I am very concerned when I encounter a snowmobile on a nonmotorized trail, usually with my dog running free.	2/25/2021 1:23 PM
130	allow sponsorship of trail signs (maybe even trail segments) by restaurant/gas station/other owners so that the sigs are correct, updated, and informative	2/25/2021 1:15 PM

131	Mercer snow goers do an amazing job of grooming the trails even with little snow. Very creative to keep the trails around mercer going. Thank you	2/25/2021 1:03 PM
132	To late now, but don't clear cut right up to the logging roads. Leave a little buffer. Prettier and will hold the snow keeping the full sun out.	2/25/2021 12:55 PM
133	Need to get to Midway easier. New bridge, log the swamp	2/25/2021 12:51 PM
134	Trails are great	2/25/2021 12:49 PM
135	Signing on trails have gotten better the last couple years, but need improvement. Can't always go by the bar signs, which alot of people do.	2/25/2021 12:20 PM
136	None	2/25/2021 11:46 AM
137	certain areas are not well grommed ashland trail out by midway	2/25/2021 11:42 AM
138	na	2/25/2021 11:36 AM
139	More trails, so much county land to be used.	2/25/2021 11:22 AM

Q17 Regarding ATV/UTV Trails, do you feel Iron County, WI:



ANSWER CHOICES		
Has an adequate number of miles of ATV/UTV trails.	44.17%	144
Has an adequate number of miles of ATV/UTV trails but improvements are needed.	6.75%	22
Needs more ATV/UTV trails.	29.75%	97
No opinion	19.33%	63
Total Respondents: 326		

Q18 Please identify ATV/UTV Trail improvement(s) needed in Iron County. Please identify locations and improvements needed.

Answered: 153 Skipped: 173

#	RESPONSES	DATE
1	Need trails to connect Price County and Iron County	4/13/2021 2:51 PM
2	The grade needs additional grader work for washboarding	4/8/2021 6:31 AM
3		4/6/2021 5:18 PM
	More trails on county land	
4	More woods trails needed too much road riding	4/5/2021 6:55 PM
5	A lot of the trails are in need of gravel and other improvements. Especially lakehead to Cedar. Also trail east of squeaks needs to be redone with out all the sharp rocks. is terrible on tires. expensive hobby as is we dont need things like that to keep people away.	4/5/2021 2:39 PM
6	Permit Off Highway Motorcycles	4/4/2021 5:02 PM
7	access from Springstead to Mercer	4/1/2021 9:16 PM
8	More trails around mercer	4/1/2021 7:39 AM
9	Need more, some widening will help	3/31/2021 10:26 AM
10	Need to groom trails better	3/30/2021 9:40 PM
11	Signs & enforcement to slow down in towns. Get them off the roads. Get all the kids off the machines	3/30/2021 4:50 PM
12	None	3/30/2021 4:31 PM
13	Stop filling trails with rock and gravel.	3/30/2021 1:29 PM
14	Should not be on County highways	3/30/2021 11:20 AM
15	great area for atv/utv, no improvements come to mind	3/30/2021 10:40 AM
16	STOP UPDATING THE TRAILS. I want to trail ride and now everything is like gravel roads. Gone are the days of fun muddy trails. Now they are mostly super highways.	3/30/2021 10:06 AM
17	Need more trails that are not road routes.	3/30/2021 10:00 AM
18	All	3/30/2021 9:20 AM
19	An organized club	3/29/2021 8:44 PM
20	NA	3/29/2021 7:44 PM
21	into Vilas	3/29/2021 7:00 PM
22	ATV/UTV trails need a heckuva lot more understanding that forestry gets the right-of-way, not them. What they call their playground is our workplace. ATV/UTV use in Iron County needs way more respect of forestry and particularly private lands that trails cross.	3/29/2021 4:45 PM
23	No opinion	3/29/2021 4:03 PM
24	17 and 77 and 2 and 6 need to be graded at least twice a month	3/29/2021 2:48 PM
25	Add a trail in the Springstead area	3/29/2021 1:26 PM
26	None	3/29/2021 10:49 AM
27	off ditch trails	3/28/2021 7:44 PM
28	N/a	3/27/2021 8:40 AM

29	More trails	3/25/2021 6:18 PM
30	Need trails in town of Sherman to be able to access all the other trails in the area	3/25/2021 4:48 AM
31	Na	3/24/2021 11:01 PM
32	Springstead	3/24/2021 7:03 PM
33	More ATV trails and update signs. Some trails are confusing to know if they are open to ATV's and when.	3/24/2021 6:57 PM
34	I don't ride ATV/UTV	3/24/2021 5:40 PM
35	If there could be one way trails and then keep them not so wide this would reduce speeds and give it more of a trail feel instead of everything being gravel roads	3/24/2021 2:47 PM
36	Need a trail along by highway 182 to price county.	3/24/2021 2:27 PM
37	You do your best and don't get paid for it so none.	3/24/2021 1:45 PM
38	Na	3/24/2021 1:23 PM
39	Opening up railroad grade south all the way to Powell rd.	3/24/2021 1:03 PM
40	section of Iron Ashland and Knight need looked into soon, more and more people are gettin stranded on Chippewa Fire lane	3/24/2021 12:50 PM
41	Always good to be able to get to businesses	3/24/2021 11:57 AM
42	Springstead needs trails	3/24/2021 11:53 AM
43	N/A	3/24/2021 11:53 AM
44	No Opinion	3/24/2021 11:35 AM
45	None	3/24/2021 11:35 AM
46	nice when they connect and make a circle so you don't have to come back on the same trail	3/24/2021 11:13 AM
47	More winding aggressive trails	3/24/2021 11:12 AM
48	There needs to be more trails in Mercer, in the woods.	3/24/2021 10:59 AM
49	The railroad tracks to Hurley	3/24/2021 5:07 AM
50	Truly, we need more. A HUGE benefit would be if they would connect to Price and other counties to the south. That would really benefit those businesses too!	3/23/2021 4:58 PM
51	None	3/23/2021 4:39 PM
52	Some trails (trail6) has been changed to make it less challenging than it had been. This was not a positive change.	3/23/2021 4:38 PM
53	Signage	3/23/2021 4:16 PM
54	Catherine/Cedar Lake area could use some additional trails. Trail 10E could use a brushing	3/23/2021 3:48 PM
55	Trails need to be developed to replace town road routes. With thousands of acres of open forest there is no reason ATV traffic should be going so close to homes and cabins. Also we have experienced many close calls with UTV traffic driving too fast down the town road that accesses our lake.	3/23/2021 3:37 PM
56	None	3/23/2021 3:07 PM
57	Iron Horse trail from Hurley to Pence	3/23/2021 2:57 PM
58	With the opening of county highways to ATV/UTV I fear they will stop developing trails. I don't go trail riding to ride on asphalt.	3/23/2021 2:31 PM
59	Needs grading more often. Always rough	3/23/2021 2:16 PM
60	Rough which makes snowmobile trails rough when ground freezes	3/23/2021 2:10 PM

62	N	3/23/2021 1:47 PM
63	Additional trails would be nice, similar to the snowmobile trail system but not as many needed with county road access already in place	3/23/2021 1:22 PM
64	Better Grooming	3/22/2021 5:51 PM
65	North of Yukon51, trail needs better grooming	3/22/2021 12:13 PM
66	More trails	3/22/2021 8:48 AM
67	Signage thru out especially when atv/utv trails are not on the snowmobile trails.	3/22/2021 7:45 AM
68	I think we need to keep some mud trails and not convert all trails to road. I like the balance right now, and the key work that has been done.	3/21/2021 11:16 PM
69	Chippewa Fire lane Needs work	3/21/2021 10:19 PM
70	Connections to lakes are important. As in Long Lake since Luckys closed.	3/21/2021 7:39 PM
71	Need additional trails especially in Mercer. There are very few trails in Mercer. Need to provide a destination to allow ATV's to have some fun.	3/21/2021 7:39 PM
72	Need some hard trails	3/21/2021 3:32 PM
73	More actual trails and less gravel	3/21/2021 3:27 PM
74	More grading during the holiday weekends.	3/21/2021 3:04 PM
75	I LIKE TO SEE BETTER MAINTENACE AND MORE MILES	3/21/2021 2:43 PM
76	More trails need to be added on the southern end of the county, including Springstead area.	3/21/2021 1:26 PM
77	I feel many of the trails are over-improved right now. We need some back to basics missing, and technical trails as well as the smooth ones	3/19/2021 11:19 AM
78	Require them to use trails where they exist from point "A" to point "B" instead of using the Town roads as short cuts or to avoid eating each others dust. If the railroad grade is 50 feet away and operagting parallel to the town road they need to be on the railroad grade.	3/17/2021 8:21 PM
79	None	3/17/2021 10:56 AM
80	Some culverts exposed	3/16/2021 3:08 PM
81	We need more access. More roads open to use and allowing use in the county/state owned lands.	3/16/2021 1:10 PM
82	Need some unimproved trail options	3/16/2021 12:42 PM
83	Need to open up Hwy 122 and county road A to Saxon Harbor	3/16/2021 12:11 PM
84	better signage	3/16/2021 10:54 AM
85	1	3/16/2021 10:29 AM
86	Need more difficult trails	3/16/2021 9:06 AM
87		3/16/2021 8:12 AM
88	Better wetland crossings and fencing to keep ATVs out of wetlands.	3/16/2021 8:12 AM
89	Southern Iron county	3/16/2021 8:10 AM
90	The crown on trail 8 is dangerous when meeting another ATV, just flattening it some would help	3/16/2021 7:49 AM
91	More mud	3/16/2021 7:44 AM
92	More routine grading during summer months.	3/12/2021 8:43 AM
93	Need to have more trails off road	3/10/2021 1:07 PM
94	A trail that some refer to as the "Chippewa" needs improvement.	3/10/2021 12:32 PM
95	More signage to keep ATVs off of roads, where they should not be	3/9/2021 7:09 PM
96	Spend our money on non-motorized opportunities for everyone, birders, hikers, waterfallers,	3/8/2021 11:35 AM

etc.

	cto.	
97	motorcycle only singletrack trails. also motorcycle access to all of the atv trail system	3/8/2021 11:21 AM
98	n/a	3/8/2021 9:14 AM
99	Speed limit/caution signs Lake Obrien rd to protect residents	3/8/2021 8:37 AM
100	Trash cans so people stop throwing their crap all over.	3/8/2021 7:52 AM
101	Signage as well	3/8/2021 7:17 AM
102	They should not be allowed on county and town roads, or they should conform to the same noise regulations that cars do.	3/6/2021 7:55 AM
103	None	3/4/2021 8:36 PM
104		3/4/2021 6:57 PM
105	NA	3/4/2021 2:21 PM
106	Would love to see more trails to more scenic areas	3/4/2021 1:43 PM
107	Bumpy, rough	3/4/2021 6:49 AM
108	None	3/2/2021 10:08 PM
109	Wider	3/2/2021 8:51 PM
110	none	3/2/2021 10:34 AM
111	N/A	3/2/2021 9:29 AM
112	None	3/2/2021 9:12 AM
113	na	3/2/2021 8:55 AM
114	Penokee range	3/1/2021 11:48 AM
115	ATV clubs should be required to do maintenance like snowmobile clubs	2/28/2021 7:05 PM
116	Need an open ridding area for miss and sand ridding. A special use park for ATV and UTV	2/28/2021 5:49 PM
117	Erosion control to keep sediments from getting into nearby streams and wetlands.	2/28/2021 10:45 AM
118	Same as snowmobiles, enforced lower speed limits especially in communities	2/28/2021 10:40 AM
119	N/a	2/28/2021 9:53 AM
120	NA	2/27/2021 2:26 PM
121	sinage on trails	2/27/2021 2:00 PM
122	Less trails, more silent sport opportunities	2/27/2021 11:07 AM
123	don't know	2/27/2021 10:24 AM
124	None	2/26/2021 8:06 PM
125	None	2/26/2021 6:53 PM
126	better signage about speed limit. since the board decided they should have the run of all cty roads there have not been any signs in my area to control the speed or direct them back to trails.	2/26/2021 2:40 PM
127	Signage	2/26/2021 1:16 PM
128	More grading and maintenance in general.	2/26/2021 11:50 AM
129	Need trails in springstead area. Would be nice to get to Mercer from springstead	2/26/2021 11:47 AM
130	More maintenance	2/26/2021 8:34 AM
131	Would like more woods trails. The system as a whole is great but riding roads gets old. Would love to connect with other counties in more areas to allow for longer loops. Would like J in Mercer open to the boat landing so we could use the Utv to launch the jet ski.	2/26/2021 7:59 AM

132	Continue past Saxon to Bessemer	2/26/2021 6:59 AM
133	None	2/26/2021 5:11 AM
134	They need to groom atv trails	2/25/2021 8:53 PM
135	17 needs to be Leveled more often to remove the moguls	2/25/2021 7:45 PM
136	grading	2/25/2021 6:39 PM
137	There are not enough wooded trails	2/25/2021 5:23 PM
138	Could use more trails with more technical riding I'm worried the trails getting to smooth with gravel will increase people riding to fast and make it to dangerous to bring my family on trails	2/25/2021 4:43 PM
139	Trail hardening, surface water protection, drainage	2/25/2021 3:35 PM
140	Like riding iron county but would like to see more technical trails and less gravel roads	2/25/2021 3:22 PM
141	Na	2/25/2021 3:19 PM
142	Na	2/25/2021 2:29 PM
143	None	2/25/2021 2:17 PM
144	n/a	2/25/2021 1:33 PM
145	Symbiotic relationship with nonmotorized trails	2/25/2021 1:23 PM
146	na	2/25/2021 1:15 PM
147	Need to connect Springstead	2/25/2021 12:51 PM
148	More "rough" trails	2/25/2021 12:49 PM
149	More trails all around to help get Atvs/UTV's off of roads where practical.	2/25/2021 12:23 PM
150	Just need more and fix the big hole where a truck went through on trail 14,(Chippewa Fire Lane)totally impassable in spring, summer and fall!	2/25/2021 12:20 PM
151	Better East-West west of iron belt	2/25/2021 11:46 AM
152	none	2/25/2021 11:42 AM
153	na	2/25/2021 11:36 AM

Q19 Please provide any other concerns or comments regarding Iron County ATV/UTV trails.

Answered: 138 Skipped: 188

,,	PEOPONOSO	5.475
#	RESPONSES	DATE
1	NA NA	4/13/2021 2:51 PM
2	Many of the more difficult/ technical trails have been "improved". There can all be used by novice atvers. To find mud etc. many riders go "off trail" which they are not supposed to do. Trails are often littered, especially where they go over private land in Pence and Ironwood. In some cases locals are worse stewards of the trails than visitors. Many culverts are buried too shallow. The old culverts are left in the woods.	4/8/2021 6:31 AM
3	Railroad grade needs much more grading during summer	4/5/2021 6:55 PM
4	Designate some as Off Highway Motorcycling. Iron County has very nice trails that allow for casual cruising or technical riding, and this may be a mecca for motorcycle enthusiasts and particularly adventure/technical riders.	4/4/2021 5:02 PM
5	Too many ATV's not staying on trails	4/1/2021 10:00 AM
6	None	4/1/2021 7:39 AM
7	Trails connected with road access to fuel and restaurants should be continued	3/31/2021 10:26 AM
8	Could use more city street access.	3/30/2021 6:16 PM
9	Keep them sober & away from homes late at night. The noise & lights are very annoying, wake the whole house. Noisy, rude, smelly, a pain in the posterior, pollute the air, damage the environment	3/30/2021 4:50 PM
10	Adequate trails. No need to use the roads.	3/30/2021 4:45 PM
11	None	3/30/2021 4:31 PM
12	Need more technical/challenging trails.	3/30/2021 1:29 PM
13	n/a	3/30/2021 11:20 AM
14	Love the trail system!	3/30/2021 10:40 AM
15	While i appreciate all the work done on the trails can we please stop making them graveled super highways. Its a trail it should be rough and muddy and rocky. Those that dont want to ride that have hundreds of miles of open gravel roads to ride.	3/30/2021 10:06 AM
16	Good trails	3/30/2021 10:00 AM
17	Seems that most trails are being turned into roads from logging. Need more trails that are not logging roads	3/30/2021 9:20 AM
18	None	3/29/2021 8:44 PM
19	None	3/29/2021 7:44 PM
20	-	3/29/2021 7:00 PM
21	See above. ATV/UTV trails are quite obviously the last outpost of booze cruising. This is a problem and plays out in lack of respect of the livlihoods and the land resources these trails traverse.	3/29/2021 4:45 PM
22	more enforcement from county and DNR regarding illegal highway use	3/29/2021 4:11 PM
23	No opinion	3/29/2021 4:03 PM
24	Grade 17 and 2 every two weeks not 3 times a year	3/29/2021 2:48 PM

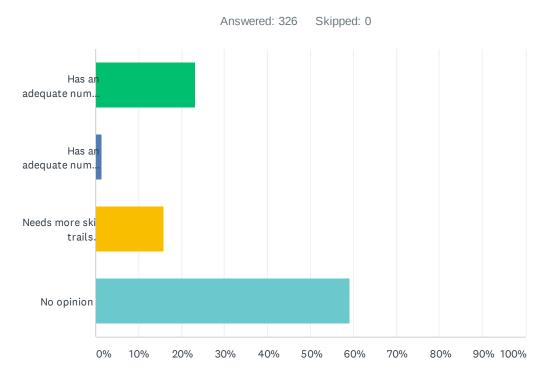
25	None	3/29/2021 10:49 AM
26	none	3/28/2021 7:44 PM
27	Need sections for people to play in the mud. Will help to keep them out of areas they should not be in.	3/28/2021 6:20 PM
28	N/a	3/27/2021 8:40 AM
29	Many of the ATV trails are also snowmobile trails and makes for good riding on either.	3/26/2021 3:32 AM
30	Need trails running thru Town of Sherman	3/25/2021 4:48 AM
31	South iron county has no atv trails. Springstead.	3/24/2021 11:01 PM
32	Seems Springstead area is forgotten about.	3/24/2021 7:03 PM
33	None	3/24/2021 6:57 PM
34	N/A	3/24/2021 5:40 PM
35	If an area could be designed to be a play area that gives ppl. The chance to Play in the mud and then when they get on the trails hopefully they will stay on the trail. And expansion of the memorial day rally because it has been the same for years may be closing down main street for bands and outdoor bars. And a possible late winter ATV rally when the snowmobile trails are no longer in good condition for snow mobiles this would give businesses a last boost in the economy	3/24/2021 2:47 PM
36	Need a trail on the south end of county.	3/24/2021 2:27 PM
37	They are great some of the best in the state	3/24/2021 1:45 PM
38	Na	3/24/2021 1:23 PM
39	None	3/24/2021 1:03 PM
40	could use some trails to make Springstead more easy to get to and out of	3/24/2021 12:50 PM
41	None	3/24/2021 11:57 AM
42	N/A	3/24/2021 11:53 AM
43	No opinion	3/24/2021 11:35 AM
44	Opening up railroad bed south to the county line.	3/24/2021 11:35 AM
45	On trail 9 in Mercer there are some large dangerous holes that should be filled in.	3/24/2021 10:59 AM
46	Trails are great	3/24/2021 10:49 AM
47	I would like more trails that go through the woods instead of just Rhodes open up the snowmobile trails for Atv utv	3/24/2021 5:07 AM
48	If Iron County trails connected to the counties all around us (we have a cabin in Iron County), more people would end up using these trails. It would be GREAT if ATV/UTV trails were more like the snowmobile trails and each county flawlessly ran into the next one. Again, this sport would be and if we had more trails is becoming a better money generator for businesses than the snowmobile trails because we don't depend on the weather. No matter what, we will be on the trails, rain, sleet, sun or clouds.	3/23/2021 4:58 PM
49	None	3/23/2021 4:39 PM
50	None	3/23/2021 4:38 PM
51	Need public bathroom facilities and dedicated atv/utv parking areas. Private properties around the bars are being used as public restrooms when people stop at the bars along the trails. More then once our kids have walked up our driveway and seen guys pissing along our property.	3/23/2021 3:37 PM
52	0	3/23/2021 3:07 PM
53	Very poor condition in that area	3/23/2021 2:57 PM
54	Keep them off snowmobile trails	3/23/2021 2:10 PM

55	More roads open and access along highway 182	3/23/2021 2:04 PM
56	N	3/23/2021 1:47 PM
57	No other concern	3/23/2021 1:22 PM
58	Better grooming	3/22/2021 5:51 PM
59	None	3/22/2021 12:13 PM
60	None	3/22/2021 8:48 AM
61	As adjacent counties add trails we need to be sure that we hook up with their trails.	3/22/2021 7:45 AM
62	Expansion needed as demand increases	3/22/2021 6:54 AM
63	n/a	3/21/2021 11:16 PM
64	Need strategic area where ATV's to have obstacles, water hazards, etc. Especially in Mercer area.	3/21/2021 7:39 PM
65	Great area to ride	3/21/2021 3:32 PM
66	Need more ATV/UTV trails in Mercer area.	3/21/2021 3:04 PM
67	Glad to see roads opened as an option	3/21/2021 2:47 PM
68	NONE	3/21/2021 2:43 PM
69	Other counties are opening up trails and Iron County is losing tourist revenue. Having been on trails in other parts of the country, I feel we need some trails that are more changeling. These could be marked like ski trails are. Beginner to expert. We have seen people enjoying more riding especially since covid so we need to improve what we have to bring and keep them in Iron County!	3/21/2021 1:26 PM
70	More technical and a mud trail or two	3/19/2021 11:19 AM
71	Iron County needs to provide more law enforcement, espcially for noise.	3/17/2021 8:21 PM
72	There are more than enough motorized trails in Iron County. I don't think you can go anywhere without hearing them.	3/17/2021 8:03 PM
73	None	3/17/2021 10:56 AM
74	None	3/16/2021 3:08 PM
75	Allow motorcycles!	3/16/2021 1:10 PM
76	1	3/16/2021 10:29 AM
77	More trails less routes and better signs please.	3/16/2021 9:06 AM
78		3/16/2021 8:12 AM
79	We don't need any more. Hunting is becoming more difficult, silence is getting harder to find. We have plenty of tourists and can keep them with what we have. I do not like that we've opened up all county roads to ATVs. It's dangerous to ATVs (especially on FF) and to bikers who have to go around turns littered with gravel. Who's paying for the destruction of our roads? At the meeting regarding the opening of our roads to ATVs, there were more folks against it than for it and it board didn't listen.	3/16/2021 8:12 AM
80	Southern Iron county has no trails	3/16/2021 8:10 AM
81	A few more trails would be nice throughout the county	3/16/2021 7:49 AM
82	None	3/16/2021 7:44 AM
83	Heavy used trails need grading bi-weekly and before holiday weekends.	3/12/2021 8:43 AM
84	Need more trails	3/10/2021 1:07 PM
85	unknown	3/10/2021 12:32 PM
86	none	3/8/2021 11:21 AM

86 rvia 3/8/2021 9:14 AM 89 Signs needed to protect residents on the trails/roads. Speed of UTV's is endangering the people that have cabins on the roads. 3/8/2021 8:37 AM 90 We don't ide but I support att's as long as they don't litter. We've noticed more trash in recent years so per other comment, placing bear proof trash cash may help and these the forcial services them. If people are willing to groom shownobite trails in the middle of a winter night (closes) them; then creatingly somewas will volutized to empty trash cans in the summertime. It's usually littinoying riders cuz it's a lot of Old Style cans. 3/8/2021 7:15 AM 91 More effort should be made to prevent use on those trails (usually snowmobile) which are wet and therefore prone to rutting. 3/8/2021 7:17 AM 92 None 3/8/2021 7:17 AM 93 They are too loud 3/8/2021 7:17 AM 94 We have more than enough ATV trails, we don't need any more! 3/4/2021 8:36 PM 95 None 3/4/2021 8:36 PM 96 . 3/4/2021 8:36 PM 97 NA 3/4/2021 8:36 PM 98 n'a 3/4/2021 8:36 PM 100 None 3/4/2021 8:36 PM 101 none 3/4/2021 8:36 PM 102 Best trails in the loca	87	I have seen ATVs driving through creeks and into Upson lake to clean the vehicles. I wish they would stay out of streams and lakes	3/8/2021 9:24 AM
people that have cabins on the roads. 90 We don't ride but I support alv's as long as they don't litter. We've noticed more trash in recent years so per other comment, placing bear proof rash cans may help and have the local clubs service them. If people are willing to groon shownbile trails in the middle of a winter right years so per other comment, placing bear proof rash cans may help and have the local clubs service them. If people are willing to groon shownbile trails in the middle of a winter right years so per other comment, placing bear proof rash cans may help and have the local clubs service them. If people are willing to groon shownbile trails in the middle of a winter right years as per proof to rutting. 91 More effort should be made to prevent use on those trails (usually snownbible) which are well and therefore prone to rutting. 92 None 3/4/2021 7.17 AM 93 They are too loud 3/4/2021 1.27 PM 94 We have more than enough ATV trails, we don't need any more! 3/4/2021 1.27 PM 95 None 3/4/2021 1.27 PM 96 None 3/4/2021 1.27 PM 97 NA 3/4/2021 4.37 PM 98 n'a 3/4/2021 4.37 PM 99 None 3/4/2021 1.43 PM 100 None 3/4/2021 1.43 PM 101 none 3/4/2021 1.43 PM 102	88	n/a	3/8/2021 9:14 AM
spears to per other comment, placing bear proof trash cans may help and have the local clubs service them. If people are willing to groom snowmobile trails in the middle of a winter night (eless them) then certainly someone will volunteer to empty trash cans in the summertime. It's usually limonying riders cut it's a for of Old Style class. 91 More effort should be made to prevent use on those trails (usually snowmobile) which are well and therefore prone to rutting. 3/8/2021 7:17 AM 92 None 3/8/2021 7:55 AM 93 They are too loud 3/8/2021 8:36 PM 94 We have more than enough ATV trails, we don't need any more! 3/8/2021 8:36 PM 95 None 3/4/2021 8:36 PM 96 . 3/4/2021 8:36 PM 97 NA 3/4/2021 4:39 PM 98 n/a 3/4/2021 4:49 PM 99 None 3/4/2021 4:49 PM 100 None 3/2/2021 10:08 PM 101 none 3/2/2021 10:08 PM 102 Best trails in the local areal 3/2/2021 10:34 AM 103 None 3/2/2021 9:25 AM 104 na 3/2/2021 10:34 AM 105 Some of the trails in the Penokee Range are so degraded they are almost impa	89		3/8/2021 8:37 AM
92 None 3/8/2021 7:17 AM 93 They are too loud 3/6/2021 7:55 AM 94 We have more than enough ATV trails, we don't need any more! 3/6/2021 12:27 PM 95 None 3/4/2021 6:57 PM 96 - 3/4/2021 6:79 PM 97 NA 3/4/2021 1:43 PM 98 n/a 3/4/2021 1:43 PM 99 None 3/4/2021 1:43 PM 100 None 3/2/2021 10:34 AM 101 none 3/2/2021 10:34 AM 102 Best trails in the local area! 3/2/2021 9:29 AM 103 None 3/2/2021 9:23 AM 104 na 3/2/2021 9:23 AM 105 Best trails in the local area! 3/2/2021 9:23 AM 104 na 3/2/2021 9:23 AM 105 None 3/2/2021 9:23 AM 106 Na 2/2/2/2021 9:23 AM 107 NA 2/2/2/2021 9:23 AM 107 Na 2/2/2/2021 9:23 AM 108 None 2/2/2/2021 9:23 AM	90	years so per other comment, placing bear proof trash cans may help and have the local clubs service them. If people are willing to groom snowmobile trails in the middle of a winter night (bless them) then certainly someone will volunteer to empty trash cans in the summertime. It's	3/8/2021 7:52 AM
93 They are too loud 3/6/2021 7:55 AM 94 We have more than enough ATV trails, we don't need any more! 3/5/2021 12:27 PM 95 None 3/4/2021 8:36 PM 96 . 3/4/2021 6:57 PM 97 NA 3/4/2021 6:57 PM 98 n/a 3/4/2021 1:43 PM 99 None 3/4/2021 6:49 AM 100 None 3/2/2021 10:34 AM 101 none 3/2/2021 10:34 AM 102 Best trails in the local area! 3/2/2021 9:29 AM 103 None 3/2/2021 9:29 AM 104 na 3/2/2021 9:29 AM 105 Best trails in the local area! 3/2/2021 9:29 AM 104 na 3/2/2021 9:29 AM 105 Some of the trails in the Penokee Range are so degraded they are almost impassable. Those grails are also very eroded and rutted they are contributing a lot of sediments to lakes and streams. 3/1/2021 11:48 AM 106 N/a 2/2/2/2021 9:53 AM 2/2/2/2021 9:53 AM 107 Na 2/2/2/2021 9:53 AM 2/2/2/2021 9:53 AM 108 No	91		3/8/2021 7:40 AM
94 We have more than enough ATV trails, we don't need any more! 3/5/2021 12:27 PM 95 None 3/4/2021 8:36 PM 96 . 3/4/2021 6:57 PM 97 NA 3/4/2021 2:21 PM 98 n/a 3/4/2021 1:43 PM 99 None 3/4/2021 6:49 AM 100 None 3/2/2021 10:34 AM 101 none 3/2/2021 10:34 AM 102 Best trails in the local area! 3/2/2021 9:29 AM 103 None 3/2/201 9:35 AM 104 na 3/2/201 9:25 AM 105 some of the trails in the Penokee Range are so degraded they are almost impassable. Those trails are also very eroded and rutted they are contributing a lot of sediments to lakes and strails are also very eroded and rutted they are contributing a lot of sediments to lakes and strails are also very eroded and rutted they are contributing a lot of sediments to lakes and 2/27/2021 11:48 AM 106 N/a 2/28/2021 9:53 AM 107 NA 2/27/2021 1:02 AM 108 None 2/27/2021 1:02 AM 109 none 2/26/2021 6:53 PM 110 None 2/26/2021 6:53 PM	92	None	3/8/2021 7:17 AM
95 None 3/4/201 8:36 PM 96 . 3/4/201 6:57 PM 97 NA 3/4/201 2:21 PM 98 n/a 3/4/201 1:43 PM 99 None 3/4/201 6:49 AM 100 None 3/2/201 10:34 AM 101 none 3/2/201 10:34 AM 102 Best trails in the local areal 3/2/201 9:29 AM 103 None 3/2/201 9:12 AM 104 na 3/2/201 9:12 AM 105 some of the trails in the Penokee Range are so degraded they are almost impassable. Those trails are also very eroded and rutted they are contributing a lot of sediments to lakes and streams. 3/1/2021 19:53 AM 106 N/a 2/28/2021 9:53 AM 107 NA 2/27/2021 1:07 AM 108 None 2/27/2021 1:07 AM 109 none 2/27/2021 1:02 AM 110 None 2/26/201 8:06 PM 111 None 2/26/201 10:24 AM 112 Good trails, but need something in the 182 area 2/26/201 11:17 AM 113 Please consider recommending no ATV	93	They are too loud	3/6/2021 7:55 AM
96 3/4/2021 6:57 PM 97 NA 3/4/2021 2:21 PM 98 n/a 3/4/2021 1:43 PM 99 None 3/4/2021 6:49 AM 100 None 3/2/201 10:08 PM 101 none 3/2/2021 10:34 AM 102 Best trails in the local area! 3/2/2021 9:29 AM 103 None 3/2/2021 9:32 AM 104 na 3/2/2021 9:12 AM 105 Some of the trails in the Penokee Range are so degraded they are almost impassable. Those trails are also very eroded and rutted they are contributing a lot of sediments to lakes and streams. 3/1/2021 1:48 AM 106 N/a 2/28/2021 9:53 AM 107 NA 2/27/2021 1:07 AM 108 None 2/27/2021 1:07 AM 109 none 2/27/2021 1:02 AM 110 None 2/26/201 8:06 PM 111 None 2/26/2021 8:06 PM 112 Good trails, but need something in the 182 area 2/26/2021 1:11 7 AM 113 Please consider recommending no ATV/UTV's on snownobile trails from December thru March! 2/26/2021 8:	94	We have more than enough ATV trails, we don't need any more!	3/5/2021 12:27 PM
97 NA 3/4/2021 2:21 PM 98 n/a 3/4/2021 1:43 PM 99 None 3/4/2021 6:49 AM 100 None 3/2/2021 10:08 PM 101 none 3/2/2021 10:34 AM 102 Best trails in the local areal 3/2/2021 9:29 AM 103 None 3/2/2021 9:29 AM 104 na 3/2/2021 9:12 AM 105 Bome of the trails in the Penokee Range are so degraded they are almost impassable. Those trails are also very eroded and rutted they are contributing a lot of sediments to lakes and streams. 3/1/2021 11:48 AM 106 N/a 2/28/2021 9:53 AM 107 NA 2/28/2021 1:49 FM 108 None 2/27/2021 2:26 PM 109 none 2/27/2021 1:07 AM 110 None 2/26/2021 1:07 AM 111 None 2/26/2021 6:59 PM 112 Good trails, but need something in the 182 area 2/26/2021 11:47 AM 113 Please consider recommending no ATV/UTV's on snowmobile trails from December thru March. 2/26/2021 10:27 AM 115 Keep ATV/UTV's off snowmobil	95	None	3/4/2021 8:36 PM
98 n/a 3/4/2021 1:43 PM 99 None 3/4/2021 6:49 AM 100 None 3/2/2021 10:08 PM 101 none 3/2/2021 10:34 AM 102 Best trails in the local area! 3/2/2021 9:29 AM 103 None 3/2/2021 9:12 AM 104 na 3/2/2021 9:55 AM 105 some of the trails in the Penokee Range are so degraded they are almost impassable. Those trails are also very eroded and rutted they are contributing a lot of sediments to lakes and streams. 3/1/2021 11:48 AM 106 N/a 2/28/2021 9:53 AM 107 NA 2/27/2021 2:26 PM 108 None 2/27/2021 1:07 AM 109 none 2/27/2021 1:07 AM 110 None 2/26/2021 8:06 PM 111 None 2/26/2021 6:53 PM 112 Good trails, but need something in the 182 area 2/26/2021 11:47 AM 113 Please consider recommending no ATV/UTV's on snowmobile trails from December thru March! 2/26/2021 10:27 AM 114 Driving to fast past residences. 2/26/2021 10:27 AM 115	96		3/4/2021 6:57 PM
99 None 3/4/2021 6.49 AM 100 None 3/2/2021 10:08 PM 101 none 3/2/2021 10:34 AM 102 Best trails in the local areal 3/2/2021 9:29 AM 103 None 3/2/2021 8:29 AM 104 na 3/2/2021 8:55 AM 105 some of the trails in the Penokee Range are so degraded they are almost impassable. Those trails are also very eroded and rutted they are contributing a lot of sediments to lakes and streams. 3/1/2021 11:48 AM 106 N/a 2/28/2021 9:53 AM 107 NA 2/27/2021 2:26 PM 108 None 2/27/2021 10:24 AM 109 none 2/27/2021 10:24 AM 110 None 2/26/2021 8:06 PM 111 None 2/26/2021 6:53 PM 112 Good trails, but need something in the 182 area 2/26/2021 11:47 AM 113 Please consider recommending no ATV/UTV's on snowmobile trails from December thru March. 2/26/2021 10:27 AM 114 Driving to fast past residences. 2/26/2021 8:34 AM 115 Keep ATV/UTV's off snowmobile trails December thru March!! 2/26/2021 6:	97	NA	3/4/2021 2:21 PM
100 None 3/2/2021 10:08 PM 101 none 3/2/2021 10:34 AM 102 Best trails in the local areal 3/2/2021 9:29 AM 103 None 3/2/2021 9:12 AM 104 na 3/2/2021 8:55 AM 105 Some of the trails in the Penokee Range are so degraded they are almost impassable. Those trails are also very eroded and rutted they are contributing a lot of sediments to lakes and streams. 2/28/2021 9:53 AM 106 N/a 2/28/2021 9:53 AM 107 NA 2/27/2021 2:26 PM 108 None 2/27/2021 10:24 AM 109 none 2/27/2021 10:24 AM 110 None 2/26/2021 8:66 PM 111 None 2/26/2021 8:65 PM 112 Good trails, but need something in the 182 area 2/26/2021 11:47 AM 113 Please consider recommending no ATV/UTV's on snowmobile trails from December thru 2/26/2021 10:27 AM 114 Driving to fast past residences. 2/26/2021 8:34 AM 115 Keep ATV/UTV's off snowmobile trails December thru March! 2/26/2021 8:34 AM 116 Over all good. 2/26/202	98	n/a	3/4/2021 1:43 PM
101 none 3/2/2021 10:34 AM 102 Best trails in the local area! 3/2/2021 9:29 AM 103 None 3/2/2021 9:12 AM 104 na 3/2/2021 8:55 AM 105 brails are also very eroded and rutted they are contributing a lot of sediments to lakes and streams. 3/1/2021 11:48 AM 106 N/a 2/28/2021 9:53 AM 107 NA 2/27/2021 2:26 PM 108 None 2/27/2021 10:24 AM 109 none 2/27/2021 10:24 AM 110 None 2/26/2021 8:06 PM 111 None 2/26/2021 6:53 PM 112 Good trails, but need something in the 182 area 2/26/2021 11:27 AM 113 Please consider recommending no ATV/UTV's on snowmobile trails from December thru March. 2/26/2021 10:27 AM 114 Driving to fast past residences. 2/26/2021 10:27 AM 115 Keep ATV/UTV's off snowmobile trails December thru March!! 2/26/2021 7:59 AM 117 More 2/26/2021 6:59 AM 118 None 2/26/2021 5:11 AM	99	None	3/4/2021 6:49 AM
102 Best trails in the local areal 3/2/2021 9:29 AM 103 None 3/2/2021 9:12 AM 104 na 3/2/2021 8:55 AM 105 brails are also very eroded and rutted they are contributing a lot of sediments to lakes and streams. 3/1/2021 11:48 AM 106 N/a 2/28/2021 9:53 AM 107 NA 2/27/2021 2:26 PM 108 None 2/27/2021 11:07 AM 109 none 2/27/2021 10:24 AM 110 None 2/26/2021 8:06 PM 111 None 2/26/2021 6:53 PM 112 Good trails, but need something in the 182 area 2/26/2021 11:47 AM 113 Please consider recommending no ATV/UTV's on snowmobile trails from December thru 2/26/2021 11:27 AM 114 Diving to fast past residences. 2/26/2021 10:27 AM 115 Keep ATV/UTV's off snowmobile trails December thru March! 2/26/2021 7:59 AM 117 More 2/26/2021 6:59 PM 118 None 2/26/2021 6:59 AM	100	None	3/2/2021 10:08 PM
103 None 3/2/2021 9:12 AM 104 na 3/2/2021 8:55 AM 105 sone of the trails in the Penokee Range are so degraded they are almost impassable. Those trails are also very eroded and rutted they are contributing a lot of sediments to lakes and streams. 3/1/2021 11:48 AM 106 N/a 2/28/2021 9:53 AM 107 NA 2/27/2021 2:26 PM 108 None 2/27/2021 11:07 AM 109 none 2/27/2021 10:24 AM 110 None 2/26/2021 8:06 PM 111 None 2/26/2021 6:53 PM 112 Good trails, but need something in the 182 area 2/26/2021 11:47 AM 113 Please consider recommending no ATV/UTV's on snowmobile trails from December thru March. 2/26/2021 11:17 AM 114 Driving to fast past residences. 2/26/2021 10:27 AM 115 Keep ATV/UTV's off snowmobile trails December thru March!! 2/26/2021 8:34 AM 116 Over all good. 2/26/2021 6:59 AM 117 More 2/26/2021 5:11 AM	101	none	3/2/2021 10:34 AM
104 na 3/2/2021 8:55 AM 105 some of the trails in the Penokee Range are so degraded they are almost impassable. Those trails are also very eroded and rutted they are contributing a lot of sediments to lakes and streams. 3/1/2021 11:48 AM 106 N/a 2/28/2021 9:53 AM 107 NA 2/27/2021 2:26 PM 108 None 2/27/2021 11:07 AM 109 none 2/27/2021 10:24 AM 110 None 2/26/2021 8:06 PM 111 None 2/26/2021 6:53 PM 112 Good trails, but need something in the 182 area 2/26/2021 11:47 AM 113 Please consider recommending no ATV/UTV's on snowmobile trails from December thru March. 2/26/2021 11:17 AM 114 Driving to fast past residences. 2/26/2021 10:27 AM 115 Keep ATV/UTV's off snowmobile trails December thru March!! 2/26/2021 8:34 AM 116 Over all good. 2/26/2021 6:59 AM 117 More 2/26/2021 6:59 AM 118 None 2/26/2021 5:11 AM	102	Best trails in the local area!	3/2/2021 9:29 AM
105 some of the trails in the Penokee Range are so degraded they are almost impassable. Those trails are also very eroded and rutted they are contributing a lot of sediments to lakes and streams. 3/1/2021 11:48 AM 106 N/a 2/28/2021 9:53 AM 107 NA 2/27/2021 2:26 PM 108 None 2/27/2021 11:07 AM 109 none 2/27/2021 10:24 AM 110 None 2/26/2021 8:06 PM 111 None 2/26/2021 6:53 PM 112 Good trails, but need something in the 182 area 2/26/2021 11:47 AM 113 Please consider recommending no ATV/UTV's on snowmobile trails from December thru March. 2/26/2021 11:17 AM 114 Driving to fast past residences. 2/26/2021 10:27 AM 115 Keep ATV/UTV's off snowmobile trails December thru March! 2/26/2021 8:34 AM 116 Over all good. 2/26/2021 7:59 AM 117 More 2/26/2021 5:11 AM	103	None	3/2/2021 9:12 AM
trails are also very eroded and rutted they are contributing a lot of sediments to lakes and streams. 106 N/a 2/28/2021 9:53 AM 107 NA 2/27/2021 2:26 PM 108 None 2/27/2021 11:07 AM 109 none 2/27/2021 10:24 AM 110 None 2/26/2021 8:06 PM 111 None 2/26/2021 6:53 PM 112 Good trails, but need something in the 182 area 2/26/2021 6:53 PM 113 Please consider recommending no ATV/UTV's on snowmobile trails from December thru March. 114 Driving to fast past residences. 2/26/2021 8:04 AM 115 Keep ATV/UTV's off snowmobile trails December thru March! 2/26/2021 7:59 AM 116 Over all good. 2/26/2021 6:59 AM 117 More 2/26/2021 5:11 AM	104	na	3/2/2021 8:55 AM
107 NA 2/27/2021 2:26 PM 108 None 2/27/2021 11:07 AM 109 none 2/27/2021 10:24 AM 110 None 2/26/2021 8:06 PM 111 None 2/26/2021 6:53 PM 112 Good trails, but need something in the 182 area 2/26/2021 11:47 AM 113 Please consider recommending no ATV/UTV's on snowmobile trails from December thru March. 2/26/2021 11:17 AM 114 Driving to fast past residences. 2/26/2021 10:27 AM 115 Keep ATV/UTV's off snowmobile trails December thru March!! 2/26/2021 8:34 AM 116 Over all good. 2/26/2021 7:59 AM 117 More 2/26/2021 5:11 AM 118 None 2/26/2021 5:11 AM	105	trails are also very eroded and rutted they are contributing a lot of sediments to lakes and	3/1/2021 11:48 AM
108 None 2/27/2021 11:07 AM 109 none 2/27/2021 10:24 AM 110 None 2/26/2021 8:06 PM 111 None 2/26/2021 6:53 PM 112 Good trails, but need something in the 182 area 2/26/2021 11:47 AM 113 Please consider recommending no ATV/UTV's on snowmobile trails from December thru March. 2/26/2021 11:17 AM 114 Driving to fast past residences. 2/26/2021 10:27 AM 115 Keep ATV/UTV's off snowmobile trails December thru March!! 2/26/2021 8:34 AM 116 Over all good. 2/26/2021 7:59 AM 117 More 2/26/2021 5:11 AM 118 None 2/26/2021 5:11 AM	106	N/a	2/28/2021 9:53 AM
109 none 2/27/2021 10:24 AM 110 None 2/26/2021 8:06 PM 111 None 2/26/2021 6:53 PM 112 Good trails, but need something in the 182 area 2/26/2021 11:47 AM 113 Please consider recommending no ATV/UTV's on snowmobile trails from December thru March. 2/26/2021 11:17 AM 114 Driving to fast past residences. 2/26/2021 10:27 AM 115 Keep ATV/UTV's off snowmobile trails December thru March!! 2/26/2021 8:34 AM 116 Over all good. 2/26/2021 7:59 AM 117 More 2/26/2021 5:11 AM 118 None 2/26/2021 5:11 AM	107	NA	2/27/2021 2:26 PM
110 None 2/26/2021 8:06 PM 111 None 2/26/2021 6:53 PM 112 Good trails, but need something in the 182 area 2/26/2021 11:47 AM 113 Please consider recommending no ATV/UTV's on snowmobile trails from December thru March. 2/26/2021 11:17 AM 114 Driving to fast past residences. 2/26/2021 10:27 AM 115 Keep ATV/UTV's off snowmobile trails December thru March!! 2/26/2021 8:34 AM 116 Over all good. 2/26/2021 7:59 AM 117 More 2/26/2021 6:59 AM 118 None 2/26/2021 5:11 AM	108	None	2/27/2021 11:07 AM
111 None 2/26/2021 6:53 PM 112 Good trails, but need something in the 182 area 2/26/2021 11:47 AM 113 Please consider recommending no ATV/UTV's on snowmobile trails from December thru March. 2/26/2021 11:17 AM 114 Driving to fast past residences. 2/26/2021 10:27 AM 115 Keep ATV/UTV's off snowmobile trails December thru March!! 2/26/2021 8:34 AM 116 Over all good. 2/26/2021 7:59 AM 117 More 2/26/2021 5:11 AM 118 None 2/26/2021 5:11 AM	109	none	2/27/2021 10:24 AM
Good trails, but need something in the 182 area 2/26/2021 11:47 AM Please consider recommending no ATV/UTV's on snowmobile trails from December thru March. Driving to fast past residences. 2/26/2021 10:27 AM Keep ATV/UTV's off snowmobile trails December thru March!! 2/26/2021 8:34 AM Over all good. 2/26/2021 7:59 AM More 2/26/2021 5:11 AM	110	None	2/26/2021 8:06 PM
Please consider recommending no ATV/UTV's on snowmobile trails from December thru March. Driving to fast past residences. 2/26/2021 10:27 AM Keep ATV/UTV's off snowmobile trails December thru March! 2/26/2021 8:34 AM Over all good. 2/26/2021 7:59 AM More 2/26/2021 6:59 AM None 2/26/2021 5:11 AM	111	None	2/26/2021 6:53 PM
March. 114 Driving to fast past residences. 2/26/2021 10:27 AM 115 Keep ATV/UTV's off snowmobile trails December thru March!! 2/26/2021 8:34 AM 116 Over all good. 2/26/2021 7:59 AM 117 More 2/26/2021 6:59 AM 118 None 2/26/2021 5:11 AM	112	Good trails, but need something in the 182 area	2/26/2021 11:47 AM
115 Keep ATV/UTV's off snowmobile trails December thru March!! 2/26/2021 8:34 AM 116 Over all good. 2/26/2021 7:59 AM 117 More 2/26/2021 6:59 AM 118 None 2/26/2021 5:11 AM	113	· · · · · · · · · · · · · · · · · · ·	2/26/2021 11:17 AM
116 Over all good. 2/26/2021 7:59 AM 117 More 2/26/2021 6:59 AM 118 None 2/26/2021 5:11 AM	114	Driving to fast past residences.	2/26/2021 10:27 AM
117 More 118 None 2/26/2021 6:59 AM 2/26/2021 5:11 AM	115	Keep ATV/UTV's off snowmobile trails December thru March!!	2/26/2021 8:34 AM
118 None 2/26/2021 5:11 AM	116	Over all good.	2/26/2021 7:59 AM
	117	More	2/26/2021 6:59 AM
119 None 2/25/2021 8:53 PM	118	None	2/26/2021 5:11 AM
	119	None	2/25/2021 8:53 PM

Iron county has a great number of motorized trails, more than any other county in the state. I have heard that they are not maintained as well as they should be. Maybe the clubs and the county could concentrate on improving what is present.	2/25/2021 6:40 PM
no concerns	2/25/2021 6:39 PM
Bumpy rough trails slow down riders and reduce speed related accidents	2/25/2021 4:43 PM
More sheriff and warden patrol.	2/25/2021 3:35 PM
None	2/25/2021 3:22 PM
Na	2/25/2021 3:19 PM
Na	2/25/2021 2:29 PM
None	2/25/2021 2:17 PM
n/a	2/25/2021 1:33 PM
Sharing the trails	2/25/2021 1:23 PM
na	2/25/2021 1:15 PM
No	2/25/2021 12:51 PM
More rough/muddy/challenging trails would be great	2/25/2021 12:49 PM
More money needs to be allocated to the trails. Either through a DNR Trail Pass(like snowmobiling) or \$\$ from county funds	2/25/2021 12:23 PM
Na	2/25/2021 12:20 PM
None	2/25/2021 11:46 AM
none	2/25/2021 11:42 AM
na	2/25/2021 11:36 AM
Keep ATV trails and routes out of the Turtle Flambeau Scenic Waters Area.	2/25/2021 11:31 AM
	have heard that they are not maintained as well as they should be. Maybe the clubs and the county could concentrate on improving what is present. no concerns Bumpy rough trails slow down riders and reduce speed related accidents More sheriff and warden patrol. None Na Na None n/a Sharing the trails na No More rough/muddy/challenging trails would be great More money needs to be allocated to the trails. Either through a DNR Trail Pass(like snowmobiling) or \$\$ from county funds Na None none none

Q20 Regarding Cross-country Ski Trails, do you feel Iron County, WI:



ANSWER CHOICES		RESPONSES	
Has an adequate number of kilometers of ski trails.	23.31%	76	
Has an adequate number of kilometers of ski trails, but improvements are needed.	1.53%	5	
Needs more ski trails.	15.95%	52	
No opinion	59.20%	193	
Total Respondents: 326			

Q21 Please identify Cross-country Ski Trail improvement(s) needed in Iron County, WI. Please identify locations and improvements needed.

Answered: 110 Skipped: 216

#	RESPONSES	DATE
1	NA	4/13/2021 2:51 PM
2	None	4/8/2021 6:31 AM
3	Iron County would surely benefit from a more spread out, well maintained area closer to municipalities similar to ABR in Gogebic County (which is getting more and more crowded).	4/4/2021 5:02 PM
4	New trails developed	4/1/2021 10:00 AM
5	None	4/1/2021 7:39 AM
6	No opinion	3/31/2021 10:26 AM
7	More frequent grooming at MECCA. Fix the classic track groomer, it skips & jogs or is it the operator?	3/30/2021 4:50 PM
8	Signage improvements	3/30/2021 4:31 PM
9	n/a	3/30/2021 11:20 AM
10	No opinion	3/30/2021 10:40 AM
11	NA	3/30/2021 10:06 AM
12	0	3/30/2021 10:00 AM
13	Ongoing trail maintenance is always needed.	3/30/2021 8:22 AM
14	none needed	3/30/2021 8:05 AM
15	N/A	3/29/2021 8:44 PM
16	Montreal Ski Trails seem like a local secret and it's hard to find the trails heads.	3/29/2021 7:46 PM
17	NA	3/29/2021 7:44 PM
18	Snowmobiles on Fierek Road at Mecca trailhead is a safety concern. they are driving too fast.	3/29/2021 4:11 PM
19	Good trails	3/29/2021 4:03 PM
20	none	3/29/2021 10:49 AM
21	add to meca	3/28/2021 7:44 PM
22	N/a	3/27/2021 8:40 AM
23	NA	3/25/2021 4:48 AM
24	Na	3/24/2021 11:01 PM
25	N/a	3/24/2021 7:03 PM
26	None	3/24/2021 6:57 PM
27	N/A	3/24/2021 5:40 PM
28	It's for loosers lol	3/24/2021 1:45 PM
29	Na	3/24/2021 1:23 PM
30	N/a	3/24/2021 1:03 PM
31	Do not use them	3/24/2021 12:50 PM

32	None	3/24/2021 11:57 AM
33	N/A	3/24/2021 11:53 AM
34	None	3/24/2021 11:35 AM
35	Done	3/24/2021 5:07 AM
36	None	3/23/2021 4:39 PM
37	None	3/23/2021 4:38 PM
38	Na	3/23/2021 3:37 PM
39	0	3/23/2021 3:07 PM
40	NA	3/23/2021 2:57 PM
41	N	3/23/2021 1:47 PM
42	None	3/23/2021 1:22 PM
43	None	3/22/2021 5:51 PM
44	Na	3/22/2021 8:48 AM
45	n/a	3/21/2021 11:16 PM
46	None	3/21/2021 7:39 PM
47	NONE	3/21/2021 2:43 PM
48	I would like to see the bike trail groomed for cross country skiing.	3/21/2021 12:58 PM
49	None	3/19/2021 11:19 AM
50	Maybe help the clubs with funding for improved equipment to maintain the trails	3/17/2021 8:21 PM
51	None	3/17/2021 10:56 AM
52	Gated access to prevent snowmobiles entering trails	3/16/2021 3:08 PM
53	MECCA Trails is fantastic, and needs support to continue to develop. Utilize state trail systems for XC and fat bike, allowing grooming.	3/16/2021 10:55 AM
54	1	3/16/2021 10:29 AM
55		3/16/2021 8:12 AM
56	Warning shacks at Montreal and Uller. Increase awareness of the amazing Uller Trail.	3/16/2021 8:12 AM
57	No opinion	3/16/2021 7:49 AM
58	None	3/16/2021 7:44 AM
59	The Penokee Rangers have created intrigue with the Pence connectormake for a much larger adventure involving the Uller Trails, and could be a helpful connector to downtown for the North Country Trail in the summer.	3/12/2021 11:34 AM
60	N/a	3/12/2021 8:43 AM
61	unknown	3/10/2021 12:32 PM
62	lots of room for more trails!	3/8/2021 11:21 AM
63	More trails needed in the northern part of the county	3/8/2021 9:24 AM
64	Uller sounds progressive. I am novice to intermediate and still too nervous to ski it as it sounds like falling is guaranteed. We could groom short segments along the walking path in Montreal/Hurley. It'd be awesome if the Hurley school ones were open to public also.	3/8/2021 9:17 AM
65	The Uller Trail and the Montreal Trails are awesome! I love that there is now a connection between them. I would build off this connection and try to continue into Hurley and connect with the Iron Belle Trail for both skiing and hiking.	3/8/2021 9:14 AM
66	Regular grooming. Brushing along the edges of the trails. Improved promotion of trails to	3/8/2021 8:23 AM

people outside the area.

	people outside the area.	
67	None	3/8/2021 7:17 AM
68	It would be good to have additional trails with both skate and classic skiing available in the western and southern parts of the county.	3/7/2021 12:32 PM
69	More and better maps at MECCA showing "you are here"	3/6/2021 4:13 PM
70	MECCA needs a new warming shack in the middle of the trail system.	3/5/2021 1:57 PM
71	They are great	3/4/2021 8:36 PM
72		3/4/2021 6:57 PM
73	More variety	3/4/2021 2:21 PM
74	n/a	3/4/2021 1:43 PM
75	None	3/4/2021 6:49 AM
76	None	3/2/2021 10:08 PM
77	More grooming Tracking	3/2/2021 8:51 PM
78	none	3/2/2021 10:34 AM
79	N/A	3/2/2021 9:29 AM
80	na	3/2/2021 8:55 AM
81	Volunteer groups doing a great job with maintenance and grooming	3/1/2021 11:48 AM
82	I'd like to see Iron County work more with the Penokee Rangers, if possible.	2/28/2021 5:06 PM
83	Family friendly infrastructure to trailheads. Addition on shorter flatter loops where possible for beginners and little kids.	2/28/2021 10:45 AM
84	Develop xc and bike trail between Mercer and Hurley, that can link with Mercer to Manitowish trails	2/28/2021 10:40 AM
85	N/a	2/28/2021 9:53 AM
86	More locations please	2/27/2021 2:26 PM
87	Add trails on new forest legacy land in western iron county	2/27/2021 11:07 AM
88	none	2/27/2021 10:24 AM
89	None	2/26/2021 8:06 PM
90	None	2/26/2021 6:53 PM
91	just need more trails	2/26/2021 2:40 PM
92	Not used	2/26/2021 11:47 AM
93	Groom Uller	2/26/2021 6:59 AM
94	None	2/26/2021 5:11 AM
95	They are good just need more	2/25/2021 8:53 PM
96	Connect Montreal Trails to the Iron Belle, for an unrivaled network!	2/25/2021 8:32 PM
97	don't ski	2/25/2021 6:39 PM
98	Drainage, grade improvement and signage needed.	2/25/2021 3:35 PM
99	None	2/25/2021 3:22 PM
100	Na	2/25/2021 3:19 PM
101	Na	2/25/2021 2:29 PM
102	None	2/25/2021 2:17 PM

103	n/a	2/25/2021 1:33 PM
104	We have great trails, but it would be nice to connect them to the Iron Belle in Hurley	2/25/2021 1:23 PM
105	na	2/25/2021 1:15 PM
106	N	2/25/2021 12:51 PM
107	Na	2/25/2021 12:20 PM
108	None	2/25/2021 11:46 AM
109	none	2/25/2021 11:42 AM
110	na	2/25/2021 11:36 AM

Q22 Please provide any other concerns or comments regarding Iron County Cross-country Ski Trails.

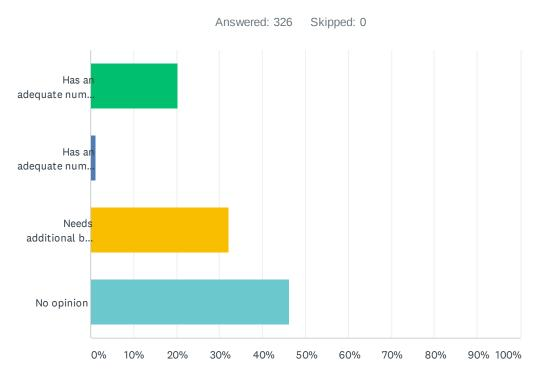
Answered: 104 Skipped: 222

#	RESPONSES	DATE
1	NA	4/13/2021 2:51 PM
2	None	4/8/2021 6:31 AM
3	None	4/4/2021 5:02 PM
4	None	4/1/2021 7:39 AM
5	No opinion	3/31/2021 10:26 AM
6	Warning signs & reduced speeds for snowmobilers at trail crossings	3/30/2021 4:50 PM
7	No othet	3/30/2021 4:31 PM
8	n/a	3/30/2021 11:20 AM
9	No opinion	3/30/2021 10:40 AM
10	NA	3/30/2021 10:06 AM
11	0	3/30/2021 10:00 AM
12	Iron county has beautiful cross country ski trails. Many volunteer hours are spent maintaining the trails. Any assistance from the county with maintenance is always appreciated.	3/30/2021 8:22 AM
13	N/A	3/29/2021 8:44 PM
14	None	3/29/2021 7:44 PM
15	it is a carbon friendly activity.	3/29/2021 4:11 PM
16	None	3/29/2021 4:03 PM
17	None	3/29/2021 2:48 PM
18	none	3/29/2021 10:49 AM
19	?	3/28/2021 7:44 PM
20	N_a	3/27/2021 8:40 AM
21	None	3/25/2021 4:48 AM
22	Na	3/24/2021 11:01 PM
23	N/a	3/24/2021 7:03 PM
24	None	3/24/2021 6:57 PM
25	N/A	3/24/2021 5:40 PM
26	Na	3/24/2021 1:45 PM
27	Na	3/24/2021 1:23 PM
28	N/a	3/24/2021 1:03 PM
29	Will leave that for those who have more information	3/24/2021 12:50 PM
30	Nine	3/24/2021 11:57 AM
31	N/A	3/24/2021 11:53 AM

32	None	3/24/2021 11:35 AM
33	Done	3/24/2021 5:07 AM
34	None	3/23/2021 4:39 PM
35	None	3/23/2021 4:38 PM
36	Na	3/23/2021 3:37 PM
37	0	3/23/2021 3:07 PM
38	NA	3/23/2021 2:57 PM
39	Already more than enough	3/23/2021 2:22 PM
40	N	3/23/2021 1:47 PM
41	The new uller to Pence connector was a welcome addition.	3/23/2021 1:38 PM
42	None	3/23/2021 1:22 PM
43	None	3/22/2021 5:51 PM
44	Na	3/22/2021 8:48 AM
45	n/a	3/21/2021 11:16 PM
46	None	3/21/2021 7:39 PM
47	NONE	3/21/2021 2:43 PM
48	I would like to see the Mercer bike trail groomed for cross country skiing.	3/21/2021 12:58 PM
49	None	3/19/2021 11:19 AM
50	Need more skate skiing trails - both Montreal and Uller are only classic.	3/17/2021 8:21 PM
51	Needs ski trails that aren't crossed a dozen times by snowmobile trails.	3/17/2021 8:03 PM
52	None	3/17/2021 10:56 AM
53	Map kiosks would be nice	3/16/2021 3:08 PM
54	1	3/16/2021 10:29 AM
55		3/16/2021 8:12 AM
56	Thank you for assisting MECCA with the expansion of their trail system!!	3/16/2021 8:12 AM
57	No opinion	3/16/2021 7:49 AM
58	None	3/16/2021 7:44 AM
59	Excellent work on the Uller and its amenities!	3/12/2021 11:34 AM
60	N/a	3/12/2021 8:43 AM
61	unknown	3/10/2021 12:32 PM
62	MORE CROSS COUNTRY SKI TRAILS WHICH CAN ALSO SERVE AS HIKING/HORSEBACK RIDING TRAILS OFF SEASON	3/9/2021 9:28 PM
63	the existing ones could use better and more consistent grooming	3/8/2021 11:21 AM
64	Uller Trail can get rough, but with the makeup of that trail, that's probalby something you have to deal with. It's awesome that it's groomed as it is and maybe the conditions add to it.	3/8/2021 9:14 AM
65	None	3/8/2021 7:17 AM
66	Great trailsKeep supporting the clubs they bring new people to the area.	3/5/2021 1:57 PM
67	We could use more trails, greater miles of trails.	3/5/2021 12:27 PM
68	They are great	3/4/2021 8:36 PM
69		3/4/2021 6:57 PM

70	Good	3/4/2021 2:21 PM
71	n/a	3/4/2021 1:43 PM
72	Nj one	3/4/2021 6:49 AM
73	None	3/2/2021 10:08 PM
74	none	3/2/2021 10:34 AM
75	N/A	3/2/2021 9:29 AM
76	na	3/2/2021 8:55 AM
77	none	3/1/2021 11:48 AM
78	More County support for Penokee Rangers. This year's support was appreciated and should be increased	2/28/2021 10:40 AM
79	N/a	2/28/2021 9:53 AM
80	Grooming has been wonderful. Thank you.	2/27/2021 2:26 PM
81	Need to groomed regularly	2/27/2021 11:07 AM
82	none	2/27/2021 10:24 AM
83	None. Great trails!	2/26/2021 8:06 PM
84	None	2/26/2021 6:53 PM
85	keep the snowmobiles off the xc ski trails	2/26/2021 2:40 PM
86	Not used	2/26/2021 11:47 AM
87	Great opportunities for more trails	2/26/2021 6:59 AM
88	None	2/26/2021 5:11 AM
89	None	2/25/2021 8:53 PM
90	Love the new online updates on the Montreal and Uller Trails and the new Pence-Uller connection, and new signage. Thank you!	2/25/2021 8:32 PM
91	don't ski	2/25/2021 6:39 PM
92	Improve parking at Hoyt Rd. Summer dirt work from Hoyt to.Pence.	2/25/2021 3:35 PM
93	None	2/25/2021 3:22 PM
94	Na	2/25/2021 3:19 PM
95	Na	2/25/2021 2:29 PM
96	None	2/25/2021 2:17 PM
97	n/a	2/25/2021 1:33 PM
98	I absolutely love the Penokee rangers trails from Montreal to Iron Belt, however there are times when motorized snowmobiles and ATVs use them and come up fast on walkers and skiers.	2/25/2021 1:23 PM
99	na	2/25/2021 1:15 PM
100	N	2/25/2021 12:51 PM
101	Na	2/25/2021 12:20 PM
102	None	2/25/2021 11:46 AM
103	none	2/25/2021 11:42 AM
104	na	2/25/2021 11:36 AM

Q23 Regarding Bike Trails, do you feel Iron County, WI:



ANSWER CHOICES	RESPONSES	
Has an adequate number of miles of bike trails.	20.25%	66
Has an adequate number of miles of bike trails but improvements are needed.	1.23%	4
Needs additional bike trails.	32.21%	105
No opinion	46.32%	151
Total Respondents: 326		

Q24 Please identify Bike Trail improvement(s) needed in Iron County, WI. Please identify location and trail improvements needed.

Answered: 142 Skipped: 184

#	RESPONSES	DATE
1	NA	4/13/2021 2:51 PM
2	Charge user fees	4/8/2021 6:31 AM
3	This is a huge opportunity to have more and attract people. Look at Bentonville, AR.	4/4/2021 5:02 PM
4	None	4/1/2021 7:39 AM
5	Would like to see a trail along J to meet up with Existing trail. Would be nice to also see a trail to go further north from Mercer. There is nothing between the Iron Bell and Mercer.	3/31/2021 1:08 PM
6	No opinion	3/31/2021 10:26 AM
7	connections to other trails in neighboring towns	3/30/2021 6:32 PM
8	Finish the Mercer loop back to Manitowish Waters on County J. Bicycle traffic will increase bringing shoppers, diners & other business to Mercer. Extend trails out to Popko Circle & up to Pine Lake Park looping through the Spider Lake area. Then on to Hurley. Extend the Hurley Trail out to Upson & Weber Lake. Then down to Mercer.	3/30/2021 4:50 PM
9	Connecting existing bike trails between Hurley and Mercer would a huge improvement	3/30/2021 4:31 PM
10	provide bike lane on Hwy J Mercer, sweep roads more often	3/30/2021 11:20 AM
11	No opinion	3/30/2021 10:40 AM
12	NA	3/30/2021 10:06 AM
13	0	3/30/2021 10:00 AM
14	It would be great to have a bike trail from Carow Park to County Road W. It would be a great way to connect to WinMan trails and the paved bike trail along W.	3/30/2021 8:22 AM
15	N/A	3/29/2021 8:44 PM
16	Going out Hwy J	3/29/2021 7:44 PM
17	Bike washing stations to minimize invasive species translocation.	3/29/2021 4:45 PM
18	Could use more routes where one does not have to ride on busy roadways.	3/29/2021 4:11 PM
19	Trails to other towns would be nice	3/29/2021 4:03 PM
20	More trails	3/29/2021 2:48 PM
21	More bike trails need to be added to keep them off the motorized trail systems we have. This is a severe safety issue. Also, they do not belong on trails that were developed and paid for by motorized user groups which pay annually to use them.	3/29/2021 12:04 PM
22	Ensure bike trails do not conflict with motor trails	3/29/2021 10:49 AM
23	popko circle could use bike and walking lane	3/28/2021 7:44 PM
24	Need a loop from Mercer back to Winchester	3/28/2021 5:28 PM
25	N/a	3/27/2021 8:40 AM
26	Newly retired and would love to spend time biking your area	3/26/2021 9:48 AM
27	Would like to see a trail thru Town of Sherman area. The highway is NOT A SAFE place to try and bike	3/25/2021 4:48 AM

28 29 30 31 32 33 34 35 36 37	Springstead has none N/a None N/A YUPPIES Na N/a Know comment None	3/24/2021 11:01 PM 3/24/2021 7:03 PM 3/24/2021 6:57 PM 3/24/2021 5:40 PM 3/24/2021 1:45 PM 3/24/2021 1:23 PM 3/24/2021 1:03 PM 3/24/2021 12:50 PM
30 31 32 33 34 35 36	None N/A YUPPIES Na N/a Know comment None	3/24/2021 6:57 PM 3/24/2021 5:40 PM 3/24/2021 1:45 PM 3/24/2021 1:23 PM 3/24/2021 1:03 PM 3/24/2021 12:50 PM
31 32 33 34 35 36	N/A YUPPIES Na N/a Know comment None	3/24/2021 5:40 PM 3/24/2021 1:45 PM 3/24/2021 1:23 PM 3/24/2021 1:03 PM 3/24/2021 12:50 PM
32 33 34 35 36	YUPPIES Na N/a Know comment None	3/24/2021 1:45 PM 3/24/2021 1:23 PM 3/24/2021 1:03 PM 3/24/2021 12:50 PM
33 34 35 36	Na N/a Know comment None	3/24/2021 1:23 PM 3/24/2021 1:03 PM 3/24/2021 12:50 PM
34 35 36	N/a Know comment None	3/24/2021 1:03 PM 3/24/2021 12:50 PM
35 36	Know comment None	3/24/2021 12:50 PM
36	None	
27	A L / A	3/24/2021 11:57 AM
	N/A	3/24/2021 11:53 AM
38	None	3/24/2021 11:35 AM
39	None	3/24/2021 11:35 AM
40	More trail north	3/24/2021 10:49 AM
41	Done	3/24/2021 5:07 AM
42	Charge the bikers a user fee like every other recreation sport, the funds could help maintain the trails.	3/23/2021 7:49 PM
43	None	3/23/2021 4:39 PM
44	None	3/23/2021 4:38 PM
45	Na	3/23/2021 3:37 PM
46	0	3/23/2021 3:07 PM
47	NA	3/23/2021 2:57 PM
48	N	3/23/2021 1:47 PM
49	There are currently no real mountain biking trails in the county, despite a booming mountain bike tourism industry and plentiful underutilized land. And no, trying to call your snowmobile/atv trails bike trails again isn't going to do it.	3/23/2021 1:38 PM
50	None	3/23/2021 1:22 PM
51	None	3/22/2021 5:51 PM
52	Those people that use them need to be monitored.	3/22/2021 12:13 PM
53	Na	3/22/2021 8:48 AM
54	I love the paved trail in Mercer.	3/21/2021 11:16 PM
55	Don't need to improve trails. They are brand new. Bicyclists do not spend money, nor do they pay for their trail systems like snowmobile or ATV owners do. Need to implement a trail pass system for bicycling.	3/21/2021 7:39 PM
56	More trails in the mercer area	3/21/2021 3:27 PM
57	NO	3/21/2021 2:43 PM
58	None	3/19/2021 11:19 AM
59	Bike trail from Mercer to othwr areas wirhin Iron County besides just Manitowish Waters	3/18/2021 6:00 PM
60	It would be nice to have a trail connecting Mercer and Hurley. Creating more mountain biking opportunities.	3/17/2021 8:21 PM
61	It would be nice if a bike trail from the Iron Belle trailhead could connect to the Mercer bike trail along Hwy 51.	3/17/2021 10:56 AM
62	NA	3/16/2021 3:08 PM

63	More flow style single track trails to compete with Minnesota and UP (Copper Harbor/Marquette MI)	3/16/2021 2:56 PM
54	Mercer: Need development of bike trail along HWY J to connect to HWY W section of Heart of Vilas trail. Need development of bike trail along HWY 47 to connect to Powell Rd. Need winter grooming of all paved trails for fat bikes. Need support for additional groomed fat bike/MTB trail systems developed in the Mercer area. Fat biking has become a significant economic driver for tourism in the area. Need expansion or access to forest road network as a mapped gravel road riding opportunity to drive additional tourism.	3/16/2021 10:55 AM
65	1	3/16/2021 10:29 AM
66		3/16/2021 8:12 AM
67	Change trailhead location in Mercer to Portage Lake park. Improve bike trail to get them off the less developed roads south of Mercer on old 51 and Plunkett Rd. I often drive down to Manitowish Waters to avoid this portion.	3/16/2021 8:12 AM
68	No opinion	3/16/2021 7:49 AM
69	Trails that would go into Gile along the Montreal River/ Gile Flowage.	3/16/2021 7:48 AM
70	None	3/16/2021 7:44 AM
71	N/c	3/12/2021 8:43 AM
72	Would like to see mountain bike trails. Win-Man trails are close to us and great, but not familiar with any in Iron.	3/11/2021 8:46 PM
73	unknown	3/10/2021 12:32 PM
74	lots of room for more singletrack mtb trails	3/8/2021 11:21 AM
75	There are no bike trails in the Hurley - Montreal area. This is something that we are completely lacking in our area. It is sad that every other area around the country is making this a priority but Iron County is so far behind the times. At least we are fortunate to be able to access the Iron Belle Trail. We should have trails all the way to Mercer so they can connect with all of the beautiful trails in the Manitowish area. There should also be trails going to Upson from Hurley. With the mental and physical needs of children these days, we need to provide opportunities for them to get outdoor exercise in a safe environment. This needs to be a priority for Iron County.	3/8/2021 11:08 AM
76	Wider shoulders or bike lanes on some of the lesser (i.e., other than HWY 2 & 51) traveled roads. 169, 122, and B would be great biking with wider shoulders.	3/8/2021 9:24 AM
77	We donated to get Iron Belle into Hurley. It'd be great to see safe areas for kids to bike near the school and elsewhere.	3/8/2021 9:17 AM
78	There is so much potential for bike trails in the area. There needs to be an extension from the Iron Belle trail into Montreal. The Montreal Trails and Uller Trail could be used for Mountain Biking and there is so much awesome terrain in the area to build mountain bike trails. Whitecap has looked into building bike trails and you could connect all of that pretty easily. First, get a paved trail into Montreal or further then branch off of that with dirt or gravel trails to different areas. Build the backbone and grow from there.	3/8/2021 9:14 AM
79	I would like to see more bike trails that lead to places of business/restaurants but I wonder if there is a sufficient number of people using the trails to justify creating more. So while I say the number of trails is adequate, I'd always like to promote more if it makes sense financially.	3/8/2021 9:01 AM
30	Improved signage. Connector from Hurley though Montreal along railroad grade from existing ironbelle trail	3/8/2021 8:23 AM
31	The new Mercer segment of the paved trail is awesome. We ride all over in Iron County as traffic is light and drivers are for the most part respectful of bikers.	3/8/2021 7:52 AM
	Need to connect hurley to Mercer, need to identify and market gravel road system. Need to	3/8/2021 7:17 AM
32	connect Mercer to Winchester Win Man with trail or extended shoulder.	
32	Connect Mercer to Winchester Win Man with trail or extended shoulder. Trails needed in northern Iron County.	3/6/2021 7:00 PM

85	Ff needs a bike trail adjacent to it. All fed, state Andy county Highways should have adjacent trails	3/5/2021 2:44 PM
86	This is a huge opportunity to attract young people to the area. Very popular recreation activity.	3/5/2021 1:57 PM
87	It would be great to hook up a paved system from Mercer to Hurley, the Mercer bike path gets a lot of use, it would be great to have more available.	3/5/2021 12:27 PM
88	Designated bike trail to connect with Winchester/ Winman trails	3/4/2021 11:22 PM
89	Need trails in Hurley	3/4/2021 8:51 PM
90	Montreal to hurley	3/4/2021 8:36 PM
91	need off the road bike trails from Mercer to the Turtle Flambeau Flowage and then around the flowage. These trails should be connected to the Heart of Vilas County bike trail	3/4/2021 5:39 PM
92	All paved and biking or foot travel only. Out to Lake of the Falls, Hurley, other spots.	3/4/2021 2:21 PM
93	N/a	3/4/2021 1:43 PM
94	None	3/4/2021 6:49 AM
95	None	3/2/2021 10:08 PM
96	Paving	3/2/2021 8:51 PM
97	expand the bike trail east from Hurley	3/2/2021 8:08 PM
98	extend trail from hurley to montreal	3/2/2021 10:34 AM
99	N/A	3/2/2021 9:29 AM
100	na	3/2/2021 8:55 AM
101	Connector south to Mercer and west to local communities would be great.	3/1/2021 11:48 AM
102	Expanding the bike trail system would be great.	2/28/2021 7:05 PM
103	The Mercer bike trail just dies at Snow's grocery. Could it be extended through Mercer, and down J to connect to the existing trail that ends at the intersection of J and W?	2/28/2021 5:06 PM
104	Connecting to Mercer would be awesome	2/28/2021 2:58 PM
105	A connection to the Iron Belle trail thru Hurley and at least up into Montreal would be helpful to reduce exposure to heavy traffic on 77 and Silver St.	2/28/2021 1:02 PM
106	Mercer to Hurley?	2/28/2021 11:18 AM
107	Need Bike trails. Great safe riding spaces for those of us that don't enjoy road riding. Rails to trails make nice riding experience. I realize it takes money and planning but hwy 77 along those old RR grades would be nice riding.	2/28/2021 10:45 AM
108	Finish bike trail connection between Iron Belle Hurley trailhead and Gile Flowage	2/28/2021 10:40 AM
109	N/a	2/28/2021 9:53 AM
110	More	2/27/2021 2:26 PM
111	would like to see bike trails from Mercer to hwy J by Winman trails, to complete a circle for riders	2/27/2021 2:00 PM
112	Expand Mercer trail to connect to Iron Belle in Hurley	2/27/2021 12:04 PM
113	More trails that are located further away from Main roads	2/27/2021 11:07 AM
114	none	2/27/2021 10:24 AM
115	Would like to see more.	2/26/2021 8:06 PM
116	None	2/26/2021 6:53 PM
117	More "Share the Road" signs on all county highways. A route between Hurley and Mercer would be great	2/26/2021 5:32 PM

118	help work with local groups to get a paved trail to extend the Iron Belle into WI. county leadership seems to work against this, saying one thing and then doing nothing to help make it happen. they seem fine bringing drunk atv/utv riders and drunk snowmobilers here and do nothing to provide options that will actually add a new economic stream. non motorized enthusiasts are an untapped (and seemingly unwanted) revenue stream.	2/26/2021 2:40 PM
119	Don't use	2/26/2021 11:47 AM
120	Though paved trails are great, they all don't have to be. Trails geared toward mountain biking and fat bikes would be a plus.	2/26/2021 10:27 AM
121	Mountain biking near Saxon would be great.	2/26/2021 6:59 AM
122	None	2/26/2021 5:11 AM
123	More advertising	2/25/2021 8:53 PM
124	Connect Iron Belle to Montreal.	2/25/2021 8:32 PM
125	Montreal to Ironwood bike trail is needed.	2/25/2021 8:16 PM
126	There is only one trail in southern Iron county (Mercer bike trail). I would like to be able to ride my bike to Mercer from my house 7 miles from Mercer on county Hwy FF. I realize this is a very long term project or goal. Popko Circle is a very nice road to ride bike on but it runs into FF on both ends (FF is dangerous). So I ride the entire length and then turn around and return the same way I came. I see campers from the Lake of the Falls riding bike all the time. Trails in that area would be used and bring tourist here.	2/25/2021 6:40 PM
127	don't bike	2/25/2021 6:39 PM
128	Bike trail needed from Upson to Hurley. Good drainage, needn't be paved.	2/25/2021 3:35 PM
129	None	2/25/2021 3:22 PM
130	Na	2/25/2021 3:19 PM
131	Connection from Hurley to Mercer and the trailhead to Carey Park.	2/25/2021 3:15 PM
132	Na	2/25/2021 2:29 PM
133	None	2/25/2021 2:17 PM
134	n/a	2/25/2021 1:33 PM
135	Connect the Iron Belle trail to the Montreal trails	2/25/2021 1:23 PM
136	na	2/25/2021 1:15 PM
137	N	2/25/2021 12:51 PM
138	Na	2/25/2021 12:20 PM
139	Iron Belle needs to expand west	2/25/2021 11:46 AM
140	expanding both the Iron Belle trail to Montreal and in Mercer. The Mercer trail could expand to Hurley or out County J and connect to the trail that ends at J&W	2/25/2021 11:46 AM
141	waste of money, not used or very little	2/25/2021 11:42 AM
142	ns	2/25/2021 11:36 AM

Q25 Please provide any other concerns or comments regarding Iron County Bike Trails.

Answered: 117 Skipped: 209

#	RESPONSES	DATE
1	NA	4/13/2021 2:51 PM
2	None	4/8/2021 6:31 AM
3	None	4/4/2021 5:02 PM
4	Silent sports, particularly biking, have grown in popularity and draw families to the Northwoods contributing to tourism.	4/1/2021 10:00 AM
5	None	4/1/2021 7:39 AM
6	No opinion	3/31/2021 10:26 AM
7	They are an important attraction for families and other tourists	3/30/2021 6:32 PM
8	What we have is only a tease. Give us more!	3/30/2021 4:50 PM
9	Keeping motorized vehicles off of bike trails	3/30/2021 4:31 PM
10	n/a	3/30/2021 11:20 AM
11	No opinion	3/30/2021 10:40 AM
12	NA	3/30/2021 10:06 AM
13	0	3/30/2021 10:00 AM
14	N/A	3/29/2021 8:44 PM
15	NA	3/29/2021 7:44 PM
16	silent sports are better for the environment	3/29/2021 4:11 PM
17	None	3/29/2021 4:03 PM
18	They should be funded by users	3/29/2021 2:48 PM
19	Add more trails - keep the non motorized traffic off the motorized trails - this is a safety issue	3/29/2021 12:04 PM
20	None	3/29/2021 10:49 AM
21	safety	3/28/2021 7:44 PM
22	N/a	3/27/2021 8:40 AM
23	NA	3/25/2021 4:48 AM
24	Springstead has none	3/24/2021 11:01 PM
25	N/a	3/24/2021 7:03 PM
26	None	3/24/2021 6:57 PM
27	N/A	3/24/2021 5:40 PM
28	YUPPIES	3/24/2021 1:45 PM
29	Na	3/24/2021 1:23 PM
30	Bike people need to buy trail passes just like atv/ITV or snowmobile folks	3/24/2021 1:03 PM
31	No comment	3/24/2021 12:50 PM

32	None	3/24/2021 11:57 AM
33	N/A	3/24/2021 11:53 AM
34	None	3/24/2021 11:35 AM
35	None	3/24/2021 11:35 AM
36	None	3/24/2021 10:49 AM
37	Done	3/24/2021 5:07 AM
38	No e	3/23/2021 4:39 PM
39	None	3/23/2021 4:38 PM
40	Na	3/23/2021 3:37 PM
41	0	3/23/2021 3:07 PM
42	NA	3/23/2021 2:57 PM
43	There's plenty	3/23/2021 2:22 PM
44	Bikers need to fund their trail systems	3/23/2021 2:04 PM
45	N	3/23/2021 1:47 PM
46	Improved Maps	3/23/2021 1:45 PM
47	None	3/23/2021 1:22 PM
48	None	3/22/2021 5:51 PM
49	It would be great to see some paved walking and bike paths in and around the Hurley area connecting the communities to the Iron Belle Trail. It would be great to see the Iron Belle extended into Montreal area as well. It would also be great to see some mountain bike trails professionally designed and built in Iron County.	3/22/2021 11:08 AM
50	Na	3/22/2021 8:48 AM
51	n/a	3/21/2021 11:16 PM
52	Need a system of self funding like ATV and snowmobiles have.	3/21/2021 7:39 PM
53	NO	3/21/2021 2:43 PM
54	I'd like to see a bike trail from Mercer to Hurley. Also along FF to the flow age.	3/21/2021 12:58 PM
55	None	3/19/2021 11:19 AM
56	More - maybe connect to the Iron Bell	3/18/2021 6:00 PM
57	There really aren't any except the one from Mercer to Manitiowish Waters.	3/17/2021 8:21 PM
58	Needs ski trails that aren't also ATV trails.	3/17/2021 8:03 PM
59	None	3/17/2021 10:56 AM
60	NA	3/16/2021 3:08 PM
61	Out of date, modern trails will attract greater tourism! Rock Solid Trail Contracting out of Copper Harbor does amazing work!	3/16/2021 2:56 PM
62	1	3/16/2021 10:29 AM
63		3/16/2021 8:12 AM
64	No opinion	3/16/2021 7:49 AM
65	None	3/16/2021 7:44 AM
66	Bike trails serve residents and visitors. They are long term and heavy lift efforts, but Iron County is well versed in such with the accomplishments of motorized trails.	3/12/2021 11:34 AM
67	Non-motorized tourism is growing and trails are needed to draw those interested. Critical any	3/12/2021 8:43 AM

new trails be located away from current motorized trails to avoid future conflicts (noise, dust, etc).

	etc).	
68	unknown	3/10/2021 12:32 PM
69	none	3/8/2021 11:21 AM
70	Needs to be a priority.	3/8/2021 11:08 AM
71	It doesn't feel safe to ride a bike on most county roads.	3/8/2021 9:17 AM
72	The county focuses too much on motorized recreation and should put more effort into biking, hiking, skiing.	3/8/2021 9:14 AM
73	Connecting the Mercer and Hurley areas with a safe bike route or trail would be a great improvement	3/8/2021 8:23 AM
74	None	3/8/2021 7:17 AM
75	The Mercer trails are wonderful. Often times we drive to Manitowish to ride and the Merced trailhead offers us the opportunity to ride and spend locally.	3/6/2021 7:00 PM
76	Provide a way to keep snowmobiles off	3/6/2021 4:13 PM
77	Build a fat tire trail	3/5/2021 1:57 PM
78	We need to keep the snowmobiles and ATV's OFF the paved bike paths. It's very frustrating that with all the trails they have, they can't stay off the bike path.	3/5/2021 12:27 PM
79	Need a loop between Manotwish, Winchester, and Mercer. Also extend North of Mercer	3/4/2021 11:22 PM
80	Needs more from iron belt to Hurley safer for children to ride	3/4/2021 8:36 PM
81	off the road but paved bike trails are needed throughout Iron County much like the heart of vilas county bike trail	3/4/2021 5:39 PM
82	Love what we have	3/4/2021 2:21 PM
83	They're beautiful.	3/4/2021 1:43 PM
84	None	3/4/2021 6:49 AM
85	None	3/2/2021 10:08 PM
86	none	3/2/2021 10:34 AM
87	N/A	3/2/2021 9:29 AM
88	na	3/2/2021 8:55 AM
89	New trails can not be at the expense of our historic and established motorized uses.	3/1/2021 11:48 AM
90	Any way that Iron County can work with ICORE to help create the bike trail from Hurley to Montreal would be great. It's a ton of work and money to do it.	2/28/2021 5:06 PM
91	In some distant future, I'm sure not in my lifetime, a connection to the Mercer trail from Hurley would be an awesome goal.	2/28/2021 1:02 PM
92	Iron County needs to realize the economic potential of bike trails to bring visitors here, but also the health and safety benefits for local residents. We have fought thus fight for years, but now this the time to realign priorities to shift an equitable levels of resources to non-motorized recreation. Establish the Mellen to Hurley to Ashland bike trail using the WI Central grade via rails to trails. We almost had this established years ago, but naysayers stopped it. Ashland Recreation (Sarah Hudson) is interested in cooperating on this. It will take much work, but is doable.	2/28/2021 10:40 AM
93	N/a	2/28/2021 9:53 AM
94	NA	2/27/2021 2:26 PM
95	Mountain biking trails would be great	2/27/2021 11:07 AM
96	none	2/27/2021 10:24 AM
97	More paved bike /walk trails.	2/26/2021 8:06 PM

98	None	2/26/2021 6:53 PM
99	Don't use	2/26/2021 11:47 AM
100	Mountain biking	2/26/2021 6:59 AM
101	None	2/26/2021 5:11 AM
102	More well marked trails	2/25/2021 8:53 PM
103	There needs to be more opportunity to ride bikes safely in Iron county. We need to provide health activities for our residents and visitors. I see people hauling there bikes to Vilas county all the time.	2/25/2021 6:40 PM
104	don't bike	2/25/2021 6:39 PM
105	Ensure adequate room on sides of 77, 51 and 2.	2/25/2021 3:35 PM
106	None	2/25/2021 3:22 PM
107	Na	2/25/2021 3:19 PM
108	Na	2/25/2021 2:29 PM
109	None	2/25/2021 2:17 PM
110	n/a	2/25/2021 1:33 PM
111	More trails would be welcome	2/25/2021 1:23 PM
112	na	2/25/2021 1:15 PM
113	N	2/25/2021 12:51 PM
114	Na	2/25/2021 12:20 PM
115	None	2/25/2021 11:46 AM
116	waste of money	2/25/2021 11:42 AM
117	na	2/25/2021 11:36 AM

Q26 Iron County, WI should explore/investigate the possibility for the following outdoor recreation opportunities. Please list up to 3 and include locations.

Answered: 143 Skipped: 183

ANSWER CHOICES	RESPONSES	
Opportunity 1	100.00%	143
Opportunity 2	57.34%	82
Opportunity 3	39.86%	57

ш	ODDODTI INITY 4	DATE
#	OPPORTUNITY 1	DATE
1	ATV trails near Springstead	4/13/2021 2:51 PM
2	more access to trail 6 areas	4/6/2021 7:49 AM
3	Off Highway Motorcycles (all or portions of existing trail system)	4/4/2021 5:02 PM
4	None	4/1/2021 7:39 AM
5	more silent sports opportunities in general	3/31/2021 11:34 AM
6	Improved shooting ranges. Consider dedicated handgun range and longer distance targets	3/31/2021 10:29 AM
7	Expanding camping	3/31/2021 10:26 AM
8	Use Gile Park for children events	3/31/2021 8:28 AM
9	Walking/bike trails	3/30/2021 7:15 PM
10	Bike trail to Hurley	3/30/2021 6:32 PM
11	Bicycle trails in Hurley area	3/30/2021 4:50 PM
12	Kayaking routes with hiking opportunities in the Turtle Flambeau Scenic Waterway	3/30/2021 4:31 PM
13		3/30/2021 10:06 AM
14	A new bike trail along county road J	3/30/2021 8:22 AM
15	ATV/UTV Park	3/29/2021 8:44 PM
16	Na	3/29/2021 7:44 PM
17	public outdoor winter skating rink	3/29/2021 7:00 PM
18	Snowshoe trail off of Little Turtle parking lot. Mecca trail	3/29/2021 4:11 PM
19	Bike trail to minocqua	3/29/2021 4:03 PM
20	none	3/29/2021 10:49 AM
21	?	3/28/2021 7:44 PM
22	More camping	3/27/2021 8:40 AM
23	At trails. Town of Sherman	3/25/2021 4:48 AM
24	Springstead trail to the flowage	3/24/2021 11:01 PM
25	At trails	3/24/2021 7:03 PM
26	More ATV trails	3/24/2021 6:57 PM

28 The Island lake area to Highway 77 appears to have a lot of open area that may be used for outdoor activities 3/24/2021 2:27 PM 29 More abt. Trails 3/24/2021 2:27 PM 30 More abt. Trails 3/24/2021 1:25 PM 31 Helicopter Rides over lake superior 3/24/2021 1:35 PM 32 N 3/24/2021 1:35 PM 33 At vacessable camping 3/24/2021 1:05 PM 34 At V 3/24/2021 1:05 PM 35 More Art/ Use trails 3/24/2021 1:05 PM 36 Arciuty 3/24/2021 1:05 PM 37 Better shooting range 3/24/2021 1:04 PM 38 Create snownobile trails to waterfalls in county. 3/24/2021 6:25 AM 39 1 vould just like more trails for the UTV 3/24/2021 6:25 AM 40 2/2 pline somewhere would be cool! Maybe near eagle bluff or lake lavina 3/23/2021 6:25 AM 41 None 3/23/2021 6:25 AM 42 More ATV trails to replace routes on town roads 3/23/2021 1:33 PM 43 More ATV drails or replace routes on town roads 3/23/2021 3:37 PM 44 Sleidting hill	27	None	3/24/2021 5:40 PM
30 More art trails 3/24/2021 2:12 PM 31 Helicopter Rides over lake superior 3/24/2021 1:45 PM 32 N 3/24/2021 1:23 PM 33 Atv acessable camping 3/24/2021 1:37 PM 34 Atv acessable camping 3/24/2021 1:35 FM 35 More Atv/ Uv trails 3/24/2021 1:35 FM 36 Arc/uitv 3/24/2021 1:02 FM 37 Better shooting range 3/24/2021 1:02 FM 38 Create snownobile trails to waterfalls in county 3/24/2021 1:02 FM 49 I yould just like more trails for the UTV 3/24/2021 6:25 AM 40 Zip line somewhere would be cool! Maybe near eagle bluff or lake lavina 3/23/2021 75 PM 41 None 3/23/2021 3:37 PM 42 More ATV trails to replace routes on town roads 3/23/2021 3:37 PM 43 More analleye 3/23/2021 3:37 PM 44 Stedding hill 3/23/2021 3:37 PM 45 Stedding hill 3/23/2021 3:32 PM 46 Dirt bike trails 3/23/2021 3:32 PM 47 N 3/23/2021 3:32	28		3/24/2021 2:47 PM
31 Helicopter Rides over lake superior 3724/2021 1:45 PM 32 N 3724/2021 1:23 PM 33 Atv acessable camping 3724/2021 1:157 AM 34 Atv 3724/2021 1:157 AM 35 More Atv/ Utv trails 3724/2021 1:153 AM 36 Arc/utv 3724/2021 1:12 AM 37 Better shooting range 3724/2021 1:049 AM 38 Create snowmobile trails to waterfalls in county. 3724/2021 1:049 AM 39 I would just like more trails for the UTV 3724/2021 1:052 AM 40 Zip lines somewhere would be cool! Maybe near eagle bluff or lake lavina 3723/2021 1:32 PM 41 None 3723/2021 3:37 PM 42 More ATV trails to replace routes on town roads 3723/2021 3:37 PM 43 More walleye 3723/2021 3:57 PM 44 Sledding hill 3723/2021 3:57 PM 45 more atv utv trails and access 3723/2021 1:51 PM 47 N 3723/2021 1:51 PM 48 More ATV trails and access 3723/2021 1:45 PM 49 Designated Bike Routes with to	29	More atv. Trails	3/24/2021 2:27 PM
32 N 3724/2021 1:23 PM 33 Atv acessable camping 3724/2021 1:03 PM 34 Atv 3724/2021 11:57 AM 35 More Atv/ Utv trails 3724/2021 11:13 AM 36 Arc/utv 3724/2021 11:12 AM 37 Better shooting range 3724/2021 10:49 AM 38 Create snowmboile trails to waterfalls in county. 3724/2021 5:07 AM 40 I would just like more trails for the UTV 3724/2021 5:07 AM 41 None 3723/2021 3:37 PM 42 More ATV trails to replace routes on town roads 3723/2021 3:37 PM 43 More walleye 3723/2021 3:07 PM 44 Sledding hill 3723/2021 3:07 PM 45 more atv utv trails and access 3723/2021 3:07 PM 46 Dirt bike trails 3723/2021 3:07 PM 47 N 3723/2021 3:07 PM 48 More ampgrounds 3723/2021 3:07 PM 49 Designated Bike Routes with topo maps (Columbia County, WI) 3723/2021 1:46 PM 50 Mountain biking - penokee range, iron county forest 3723/2	30	More atv trails	3/24/2021 2:12 PM
33 Atv acessable camping 3724/2021 1:03 PM 34 Atv 3724/2021 1:157 AM 35 More Atv/ Utv trails 3724/2021 1:35 AM 36 Arc/utv 3724/2021 1:02 AM 37 Better shooting range 3724/2021 1:02 AM 38 Create snownobile trails to waterfalls in county. 3724/2021 6:25 AM 39 I would just like more trails for the UTV 3724/2021 5:07 AM 40 Zip line somewhere would be cool! Maybe near eagle bluff or lake lavina 3723/2021 3:37 PM 41 None 3723/2021 3:37 PM 42 More ATV trails to replace routes on town roads 3723/2021 3:37 PM 43 More walleye 3723/2021 3:37 PM 44 Sledding hil 3723/2021 3:37 PM 45 Dirt bike trails 3723/2021 3:37 PM 46 Dirt bike trails 3723/2021 3:37 PM 47 N 3723/2021 3:37 PM 48 More campgrounds 3723/2021 3:37 PM 49 Designated Bike Routes with topo maps (Columbia County, W1) 3723/2021 3:45 PM 50 Mountain biking - peno	31	Helicopter Rides over lake superior	3/24/2021 1:45 PM
34 Arv 3/24/2021 11:57 AM 35 More Att/ Utv trails 3/24/2021 11:35 AM 36 Arc/utv 3/24/2021 11:24 AM 37 Better shooting range 3/24/2021 6:25 AM 38 Create snowmobile trails to waterfalls in county. 3/24/2021 6:25 AM 39 I would just like more trails for the UTV 3/24/2021 5:07 AM 40 Zip line somewhere would be coolf Maybe near eagle bluff or lake lavina 3/23/2021 1:33 PM 41 None 3/23/2021 3:37 PM 42 More ATV trails to replace routes on fown roads 3/23/2021 3:37 PM 43 More walleye 3/23/2021 3:07 PM 44 Sledding hill 3/23/2021 2:04 PM 45 more atv utv trails and access 3/23/2021 2:04 PM 46 Dirt bike trails 3/23/2021 1:47 PM 47 N 3/23/2021 1:45 PM 48 More campgrounds 3/23/2021 1:45 PM 49 Designated Bike Routes with topo maps (Columbia County, WI) 3/23/2021 1:45 PM 50 Mountain biking - penokee range, iron county forest 3/23/2021 1:45 PM	32	N	3/24/2021 1:23 PM
35 More Att/ Utv trails 3/24/2021 11:35 AM 36 Arc/utv 3/24/2021 11:12 AM 37 Better shooting range 3/24/2021 10:49 AM 38 Create snowmobile trails to waterfalls in county. 3/24/2021 6:25 AM 39 I would just like more trails for the UTV 3/24/2021 5:07 AM 40 Zip line somewhere would be cooll Maybe near eagle bluff or lake lavina 3/23/2021 1:32 PM 41 None 3/23/2021 3:37 PM 42 More ATV trails to replace routes on town roads 3/23/2021 3:37 PM 43 More walleye 3/23/2021 2:57 PM 44 Sledding hill 3/23/2021 2:57 PM 45 more atv utv trails and access 3/23/2021 2:57 PM 46 Dirt bike trails 3/23/2021 1:47 PM 47 N 3/23/2021 1:47 PM 48 More campgrounds 3/23/2021 1:45 PM 49 Designated Bike Routes with topo maps (Columbia County, WI) 3/23/2021 1:38 PM 50 Mountain biking - penokee range, iron county forest 3/23/2021 1:46 PM 51 Additional snowmobile trails 3/23/2021 1:50 PM	33	Atv acessable camping	3/24/2021 1:03 PM
36 Arc/utv 3/24/201 11:12 AM 37 Better shooting range 3/24/201 10:49 AM 38 Create snownobile trails to waterfalls in county. 3/24/201 6:25 AM 39 I would just like more trails for the UTV 3/24/201 5:07 AM 40 Zip line somewhere would be cool! Maybe near eagle bluff or lake lavina 3/23/2021 11:32 PM 41 None 3/23/2021 3:37 PM 42 More ATV trails to replace routes on town roads 3/23/2021 3:37 PM 43 More walleye 3/23/2021 3:07 PM 44 Sledding hill 3/23/2021 2:04 PM 45 more atv utv trails and access 3/23/2021 2:04 PM 46 Dirt bike trails 3/23/2021 1:47 PM 48 More campgrounds 3/23/2021 1:47 PM 49 Designated Bike Routes with topo maps (Columbia County, WI) 3/23/2021 1:45 PM 50 Mountain biking - penokee range, iron county forest 3/23/2021 1:45 PM 51 Additional snowmobile trails 3/23/2021 1:45 PM 52 More ATV UTV Trails 3/22/2021 5:51 PM 53 Pickleball, Mercer area 3/22/20	34	Atv	3/24/2021 11:57 AM
37 Better shooting range 3/24/2021 10.49 AM 38 Create snowmobile trails to waterfalls in county. 3/24/2021 6.25 AM 39 I would just like more trails for the UTV 3/24/2021 5.07 AM 40 Zip line somewhere would be cool! Maybe near eagle bluff or lake lavina 3/23/2021 11.32 PM 41 None 3/23/2021 3.37 PM 42 More ATV trails to replace routes on town roads 3/23/2021 3.37 PM 43 More walleye 3/23/2021 3.07 PM 44 Sledding hill 3/23/2021 3.07 PM 45 more atv utv trails and access 3/23/2021 2.57 PM 46 Dirt bike trails 3/23/2021 1.47 PM 47 N 3/23/2021 1.47 PM 48 More campgrounds 3/23/2021 1.45 PM 49 Designated Bike Routes with topo maps (Columbia County, WI) 3/23/2021 1.45 PM 50 Mountain biking - penokee range, iron county forest 3/23/2021 1.45 PM 51 Additional snownobile trails 3/23/2021 1.22 PM 52 More ATV UTV Trails 3/22/2021 5.51 PM 53 Mountain Bike trails on public land <t< td=""><td>35</td><td>More Atv/ Utv trails</td><td>3/24/2021 11:35 AM</td></t<>	35	More Atv/ Utv trails	3/24/2021 11:35 AM
38 Create snowmobile trails to waterfalls in county. 3/24/2021 6.25 AM 39 I would just like more trails for the UTV 3/24/2021 5.07 AM 40 Zip line somewhere would be cool! Maybe near eagle bluff or lake lavina 3/23/2021 11:32 PM 41 None 3/23/2021 4:38 PM 42 More ATV trails to replace routes on town roads 3/23/2021 3:07 PM 43 More walleye 3/23/2021 2:57 PM 44 Sledding hill 3/23/2021 2:57 PM 45 more atv utv trails and access 3/23/2021 1:45 PM 46 Dirt bike trails 3/23/2021 1:47 PM 48 More campgrounds 3/23/2021 1:47 PM 49 Designated Bike Routes with topo maps (Columbia County, WI) 3/23/2021 1:45 PM 50 Mountain biking - penokee range, iron county forest 3/23/2021 1:29 PM 51 Additional snowmobile trails 3/23/2021 1:29 PM 52 More ATV UTV Trails 3/22/2021 1:08 AM 53 Mountain Bike trails on public land 3/22/2021 1:08 AM 55 Pickleball, Mercer area 3/22/2021 1:16 PM 56 n/a	36	Arc/utv	3/24/2021 11:12 AM
39 I would just like more trails for the UTV 3/24/2021 5:07 AM 40 Zip line somewhere would be cool! Maybe near eagle bluff or lake lavina 3/23/2021 11:32 PM 41 None 3/23/2021 4:38 PM 42 More ATV trails to replace routes on town roads 3/23/2021 3:07 PM 43 More walleye 3/23/2021 2:07 PM 44 Sledding hill 3/23/2021 2:04 PM 45 more atv utv trails and access 3/23/2021 1:51 PM 46 Dirt bike trails 3/23/2021 1:47 PM 48 More campgrounds 3/23/2021 1:46 PM 49 Designated Bike Routes with topo maps (Columbia County, WI) 3/23/2021 1:45 PM 50 Mountain biking - penokee range, iron county forest 3/23/2021 1:45 PM 51 Additional snowmobile trails 3/23/2021 1:29 PM 52 More ATV UTV Trails 3/22/2021 5:51 PM 53 Mountain Bike trails on public land 3/22/2021 1:08 AM 54 Na 3/22/2021 1:26 PM 55 Pickleball, Mercer area 3/22/2021 1:39 PM 56 n/a 3/21/2021 1:25 PM	37	Better shooting range	3/24/2021 10:49 AM
40 Zip line somewhere would be coell Maybe near eagle bluff or lake lavina 3/23/2021 1:32 PM 41 None 3/23/2021 4:38 PM 42 More ATV trails to replace routes on town roads 3/23/2021 3:37 PM 43 More walleye 3/23/2021 2:07 PM 44 Sledding hill 3/23/2021 2:04 PM 45 more atv utv trails and access 3/23/2021 1:04 PM 46 Dirt bike trails 3/23/2021 1:47 PM 47 N 3/23/2021 1:47 PM 48 More campgrounds 3/23/2021 1:46 PM 49 Designated Bike Routes with topo maps (Columbia County, WI) 3/23/2021 1:45 PM 50 Mountain biking - penokee range, iron county forest 3/23/2021 1:25 PM 51 Additional snowmobile trails 3/23/2021 1:29 PM 52 More ATV UTV Trails 3/22/2021 5:51 PM 53 Mountain Bike trails on public land 3/22/2021 5:51 PM 54 Na 3/22/2021 7:45 AM 55 Pickleball, Mercer area 3/22/2021 7:45 AM 56 n/a 3/21/2021 7:39 PM 58 ATV desti	38	Create snowmobile trails to waterfalls in county.	3/24/2021 6:25 AM
41 None 3/23/2021 4:38 PM 42 More ATV trails to replace routes on town roads 3/23/2021 3:37 PM 43 More walleye 3/23/2021 3:07 PM 44 Sledding hill 3/23/2021 2:04 PM 45 more alv ulv trails and access 3/23/2021 1:04 PM 46 Dirt bike trails 3/23/2021 1:45 PM 47 N 3/23/2021 1:46 PM 48 More campgrounds 3/23/2021 1:46 PM 49 Designated Bike Routes with topo maps (Columbia County, WI) 3/23/2021 1:45 PM 50 Mountain biking - penokee range, iron county forest 3/23/2021 1:38 PM 51 Additional snownobile trails 3/23/2021 1:22 PM 52 More ATV UTV Trails 3/22/2021 5:51 PM 53 Mountain Bike trails on public land 3/22/2021 1:08 AM 55 Pickleball, Mercer area 3/22/2021 7:45 AM 56 n/a 3/21/2021 7:39 PM 57 Canoe and kayak access!!! 3/21/2021 7:39 PM 58 ATV destination with areas to test skills of the operators. 3/21/2021 3:27 PM 59 <t< td=""><td>39</td><td>I would just like more trails for the UTV</td><td>3/24/2021 5:07 AM</td></t<>	39	I would just like more trails for the UTV	3/24/2021 5:07 AM
42 More ATV trails to replace routes on town roads 3/23/2021 3:37 PM 43 More walleye 3/23/2021 3:07 PM 44 Sledding hill 3/23/2021 2:57 PM 45 more atv utv trails and access 3/23/2021 2:04 PM 46 Dirt bike trails 3/23/2021 1:51 PM 47 N 3/23/2021 1:47 PM 48 More campgrounds 3/23/2021 1:46 PM 49 Designated Bike Routes with topo maps (Columbia County, WI) 3/23/2021 1:45 PM 50 Mountain biking - penokee range, iron county forest 3/23/2021 1:22 PM 51 Additional snowmobile trails 3/22/2021 1:22 PM 52 More ATV UTV Trails 3/22/2021 5:51 PM 53 Mountain Bike trails on public land 3/22/2021 1:08 AM 54 Na 3/22/2021 1:45 AM 55 Pickleball, Mercer area 3/22/2021 7:45 AM 56 n/a 3/21/2021 7:39 PM 57 Canoe and kayak access!!! 3/21/2021 7:39 PM 58 ATV destination with areas to test skills of the operators. 3/21/2021 3:27 PM 59	40	Zip line somewhere would be cool! Maybe near eagle bluff or lake lavina	3/23/2021 11:32 PM
43 More walleye 3/23/2021 3:07 PM 44 Sledding hill 3/23/2021 2:57 PM 45 more atv utv trails and access 3/23/2021 2:04 PM 46 Dirt bike trails 3/23/2021 1:51 PM 47 N 3/23/2021 1:47 PM 48 More campgrounds 3/23/2021 1:46 PM 49 Designated Bike Routes with topo maps (Columbia County, WI) 3/23/2021 1:38 PM 50 Mountain biking - penokee range, iron county forest 3/23/2021 1:22 PM 51 Additional snowmobile trails 3/23/2021 1:22 PM 52 More ATV UTV Trails 3/22/2021 5:51 PM 53 Mountain Bike trails on public land 3/22/2021 1:08 AM 54 Na 3/22/2021 1:45 AM 55 Pickleball, Mercer area 3/22/2021 7:45 AM 56 n/a 3/21/2021 7:39 PM 58 ATV destination with areas to test skills of the operators. 3/21/2021 7:39 PM 59 Atv/snowmobile trail from fisher lake to winchester. 3/21/2021 3:27 PM 60 More ATV/UTV trails in Mercer area 3/21/2021 3:24 PM 61 <td>41</td> <td>None</td> <td>3/23/2021 4:38 PM</td>	41	None	3/23/2021 4:38 PM
44 Sledding hill 3/23/2021 2:57 PM 45 more atv utv trails and access 3/23/2021 2:04 PM 46 Dirt bike trails 3/23/2021 1:51 PM 47 N 3/23/2021 1:47 PM 48 More campgrounds 3/23/2021 1:46 PM 49 Designated Bike Routes with topo maps (Columbia County, WI) 3/23/2021 1:45 PM 50 Mountain biking - penokee range, iron county forest 3/23/2021 1:22 PM 51 Additional snowmobile trails 3/23/2021 1:22 PM 52 More ATV UTV Trails 3/22/2021 5:51 PM 53 Mountain Bike trails on public land 3/22/2021 1:08 AM 54 Na 3/22/2021 8:48 AM 55 Pickleball, Mercer area 3/22/2021 7:45 AM 56 n/a 3/21/2021 7:39 PM 57 Cance and kayak access!!! 3/21/2021 7:39 PM 58 ATV destination with areas to test skills of the operators. 3/21/2021 7:39 PM 59 Atv/snownobile trail from fisher lake to winchester. 3/21/2021 3:04 PM 60 More ATV/UTV trails in Mercer area 3/21/2021 2:43 PM	42	More ATV trails to replace routes on town roads	3/23/2021 3:37 PM
45 more atv utv trails and access 3/23/2021 2:04 PM 46 Dirt bike trails 3/23/2021 1:51 PM 47 N 3/23/2021 1:47 PM 48 More campgrounds 3/23/2021 1:46 PM 49 Designated Bike Routes with topo maps (Columbia County, WI) 3/23/2021 1:45 PM 50 Mountain biking - penokee range, iron county forest 3/23/2021 1:22 PM 51 Additional snowmobile trails 3/23/2021 1:22 PM 52 More ATV UTV Trails 3/22/2021 5:51 PM 53 Mountain Bike trails on public land 3/22/2021 1:08 AM 54 Na 3/22/2021 8:48 AM 55 Pickleball, Mercer area 3/22/2021 7:45 AM 56 n/a 3/21/2021 7:39 PM 57 Cance and kayak access!!! 3/21/2021 7:39 PM 58 ATV destination with areas to test skills of the operators. 3/21/2021 7:39 PM 59 Atv/snownobile trail from fisher lake to winchester. 3/21/2021 3:04 PM 60 More ATV/UTV trails in Mercer area 3/21/2021 2:43 PM 61 0 3/21/2021 2:43 PM 62 <td>43</td> <td>More walleye</td> <td>3/23/2021 3:07 PM</td>	43	More walleye	3/23/2021 3:07 PM
46 Dirt bike trails 3/23/2021 1:51 PM 47 N 3/23/2021 1:47 PM 48 More campgrounds 3/23/2021 1:46 PM 49 Designated Bike Routes with topo maps (Columbia County, WI) 3/23/2021 1:45 PM 50 Mountain biking - penokee range, iron county forest 3/23/2021 1:38 PM 51 Additional snowmobile trails 3/22/2021 1:22 PM 52 More ATV UTV Trails 3/22/2021 5:51 PM 53 Mountain Bike trails on public land 3/22/2021 1:08 AM 54 Na 3/22/2021 8:48 AM 55 Pickleball, Mercer area 3/22/2021 7:45 AM 56 n/a 3/21/2021 7:39 PM 57 Canoe and kayak access!! 3/21/2021 7:39 PM 58 ATV destination with areas to test skills of the operators. 3/21/2021 7:39 PM 59 Atv/snowmobile trail from fisher lake to winchester. 3/21/2021 3:47 PM 60 More ATV/UTV trails in Mercer area 3/21/2021 2:43 PM 61 0 3/21/2021 2:43 PM 62 Hiking trails along the Turtle Flambeau Flowage. 3/21/2021 12:58 PM	44	Sledding hill	3/23/2021 2:57 PM
47 N 3/23/2021 1:47 PM 48 More campgrounds 3/23/2021 1:46 PM 49 Designated Bike Routes with topo maps (Columbia County, WI) 3/23/2021 1:45 PM 50 Mountain biking - penokee range, iron county forest 3/23/2021 1:38 PM 51 Additional snowmobile trails 3/23/2021 1:22 PM 52 More ATV UTV Trails 3/22/2021 5:51 PM 53 Mountain Bike trails on public land 3/22/2021 1:08 AM 54 Na 3/22/2021 8:48 AM 55 Pickleball, Mercer area 3/22/2021 7:45 AM 56 n/a 3/21/2021 1:10 PM 57 Canoe and kayak access!!! 3/21/2021 7:39 PM 58 ATV destination with areas to test skills of the operators. 3/21/2021 7:39 PM 59 Atv/snowmobile trail from fisher lake to winchester. 3/21/2021 3:27 PM 60 More ATV/UTV trails in Mercer area 3/21/2021 3:04 PM 61 0 3/21/2021 2:43 PM 62 Hiking trails along the Turtle Flambeau Flowage. 3/21/2021 1:258 PM 63 More hiking and snow showing trails with parking 3/18/202	45	more atv utv trails and access	3/23/2021 2:04 PM
48 More campgrounds 3/23/2021 1:46 PM 49 Designated Bike Routes with topo maps (Columbia County, WI) 3/23/2021 1:45 PM 50 Mountain biking - penokee range, iron county forest 3/23/2021 1:38 PM 51 Additional snowmobile trails 3/23/2021 1:22 PM 52 More ATV UTV Trails 3/22/2021 5:51 PM 53 Mountain Bike trails on public land 3/22/2021 11:08 AM 54 Na 3/22/2021 8:48 AM 55 Pickleball, Mercer area 3/21/2021 7:45 AM 56 n/a 3/21/2021 11:16 PM 57 Canoe and kayak access!!! 3/21/2021 7:39 PM 58 ATV destination with areas to test skills of the operators. 3/21/2021 7:39 PM 59 Atv/snowmobile trail from fisher lake to winchester. 3/21/2021 3:27 PM 60 More ATV/UTV trails in Mercer area 3/21/2021 3:04 PM 61 0 3/21/2021 2:43 PM 62 Hiking trails along the Turtle Flambeau Flowage. 3/21/2021 12:58 PM 63 More hiking and snow showing trails with parking 3/18/2021 6:00 PM	46	Dirt bike trails	3/23/2021 1:51 PM
49 Designated Bike Routes with topo maps (Columbia County, WI) 3/23/2021 1:45 PM 50 Mountain biking - penokee range, iron county forest 3/23/2021 1:38 PM 51 Additional snowmobile trails 3/23/2021 1:22 PM 52 More ATV UTV Trails 3/22/2021 5:51 PM 53 Mountain Bike trails on public land 3/22/2021 1:08 AM 54 Na 3/22/2021 8:48 AM 55 Pickleball, Mercer area 3/22/2021 7:45 AM 56 n/a 3/21/2021 1:16 PM 57 Canoe and kayak access!!! 3/21/2021 7:39 PM 58 ATV destination with areas to test skills of the operators. 3/21/2021 7:39 PM 59 Atv/snowmobile trail from fisher lake to winchester. 3/21/2021 3:27 PM 60 More ATV/UTV trails in Mercer area 3/21/2021 3:04 PM 61 0 3/21/2021 1:258 PM 62 Hiking trails along the Turtle Flambeau Flowage. 3/21/2021 12:58 PM 63 More hiking and snow showing trails with parking 3/18/2021 6:00 PM	47	N	3/23/2021 1:47 PM
50 Mountain biking - penokee range, iron county forest 3/23/2021 1:38 PM 51 Additional snowmobile trails 3/23/2021 1:22 PM 52 More ATV UTV Trails 3/22/2021 5:51 PM 53 Mountain Bike trails on public land 3/22/2021 11:08 AM 54 Na 3/22/2021 8:48 AM 55 Pickleball, Mercer area 3/22/2021 7:45 AM 56 n/a 3/21/2021 11:16 PM 57 Canoe and kayak access!!! 3/21/2021 7:39 PM 58 ATV destination with areas to test skills of the operators. 3/21/2021 7:39 PM 59 Atv/snowmobile trail from fisher lake to winchester. 3/21/2021 3:27 PM 60 More ATV/UTV trails in Mercer area 3/21/2021 3:04 PM 61 0 3/21/2021 2:43 PM 62 Hiking trails along the Turtle Flambeau Flowage. 3/21/2021 12:58 PM 63 More hiking and snow showing trails with parking 3/18/2021 6:00 PM	48	More campgrounds	3/23/2021 1:46 PM
51 Additional snowmobile trails 3/23/2021 1:22 PM 52 More ATV UTV Trails 3/22/2021 5:51 PM 53 Mountain Bike trails on public land 3/22/2021 1:08 AM 54 Na 3/22/2021 8:48 AM 55 Pickleball, Mercer area 3/22/2021 7:45 AM 56 n/a 3/21/2021 1:1:16 PM 57 Canoe and kayak access!!! 3/21/2021 7:39 PM 58 ATV destination with areas to test skills of the operators. 3/21/2021 7:39 PM 59 Atv/snowmobile trail from fisher lake to winchester. 3/21/2021 3:27 PM 60 More ATV/UTV trails in Mercer area 3/21/2021 3:04 PM 61 0 3/21/2021 2:43 PM 62 Hiking trails along the Turtle Flambeau Flowage. 3/21/2021 12:58 PM 63 More hiking and snow showing trails with parking 3/18/2021 6:00 PM	49	Designated Bike Routes with topo maps (Columbia County, WI)	3/23/2021 1:45 PM
52 More ATV UTV Trails 3/22/2021 5:51 PM 53 Mountain Bike trails on public land 3/22/2021 11:08 AM 54 Na 3/22/2021 8:48 AM 55 Pickleball, Mercer area 3/22/2021 7:45 AM 56 n/a 3/21/2021 11:16 PM 57 Canoe and kayak access!!! 3/21/2021 7:39 PM 58 ATV destination with areas to test skills of the operators. 3/21/2021 7:39 PM 59 Atv/snowmobile trail from fisher lake to winchester. 3/21/2021 3:27 PM 60 More ATV/UTV trails in Mercer area 3/21/2021 3:04 PM 61 0 3/21/2021 2:43 PM 62 Hiking trails along the Turtle Flambeau Flowage. 3/21/2021 12:58 PM 63 More hiking and snow showing trails with parking 3/18/2021 6:00 PM	50	Mountain biking - penokee range, iron county forest	3/23/2021 1:38 PM
53 Mountain Bike trails on public land 3/22/2021 11:08 AM 54 Na 3/22/2021 8:48 AM 55 Pickleball, Mercer area 3/22/2021 7:45 AM 56 n/a 3/21/2021 11:16 PM 57 Canoe and kayak access!!! 3/21/2021 7:39 PM 58 ATV destination with areas to test skills of the operators. 3/21/2021 7:39 PM 59 Atv/snowmobile trail from fisher lake to winchester. 3/21/2021 3:27 PM 60 More ATV/UTV trails in Mercer area 3/21/2021 3:04 PM 61 0 3/21/2021 2:43 PM 62 Hiking trails along the Turtle Flambeau Flowage. 3/21/2021 12:58 PM 63 More hiking and snow showing trails with parking 3/18/2021 6:00 PM	51	Additional snowmobile trails	3/23/2021 1:22 PM
54 Na 3/22/2021 8:48 AM 55 Pickleball, Mercer area 3/22/2021 7:45 AM 56 n/a 3/21/2021 11:16 PM 57 Canoe and kayak access!!! 3/21/2021 7:39 PM 58 ATV destination with areas to test skills of the operators. 3/21/2021 7:39 PM 59 Atv/snowmobile trail from fisher lake to winchester. 3/21/2021 3:27 PM 60 More ATV/UTV trails in Mercer area 3/21/2021 3:04 PM 61 0 3/21/2021 2:43 PM 62 Hiking trails along the Turtle Flambeau Flowage. 3/21/2021 12:58 PM 63 More hiking and snow showing trails with parking 3/18/2021 6:00 PM	52	More ATV UTV Trails	3/22/2021 5:51 PM
55 Pickleball, Mercer area 3/22/2021 7:45 AM 56 n/a 3/21/2021 11:16 PM 57 Canoe and kayak access!!! 3/21/2021 7:39 PM 58 ATV destination with areas to test skills of the operators. 3/21/2021 7:39 PM 59 Atv/snowmobile trail from fisher lake to winchester. 3/21/2021 3:27 PM 60 More ATV/UTV trails in Mercer area 3/21/2021 3:04 PM 61 0 3/21/2021 2:43 PM 62 Hiking trails along the Turtle Flambeau Flowage. 3/21/2021 12:58 PM 63 More hiking and snow showing trails with parking 3/18/2021 6:00 PM	53	Mountain Bike trails on public land	3/22/2021 11:08 AM
56 n/a 3/21/2021 11:16 PM 57 Canoe and kayak access!!! 3/21/2021 7:39 PM 58 ATV destination with areas to test skills of the operators. 3/21/2021 7:39 PM 59 Atv/snowmobile trail from fisher lake to winchester. 3/21/2021 3:27 PM 60 More ATV/UTV trails in Mercer area 3/21/2021 3:04 PM 61 0 3/21/2021 2:43 PM 62 Hiking trails along the Turtle Flambeau Flowage. 3/21/2021 12:58 PM 63 More hiking and snow showing trails with parking 3/18/2021 6:00 PM	54	Na	3/22/2021 8:48 AM
Canoe and kayak access!!! ATV destination with areas to test skills of the operators. Atv/snowmobile trail from fisher lake to winchester. Atv/snowmobile trail from fisher lake to winchester. More ATV/UTV trails in Mercer area Atv/snowmobile trail from fisher lake to winchester. Atv/snowmobile trail from fisher	55	Pickleball, Mercer area	3/22/2021 7:45 AM
ATV destination with areas to test skills of the operators. 3/21/2021 7:39 PM Atv/snowmobile trail from fisher lake to winchester. 3/21/2021 3:27 PM More ATV/UTV trails in Mercer area 3/21/2021 3:04 PM 10 Hiking trails along the Turtle Flambeau Flowage. More hiking and snow showing trails with parking 3/21/2021 6:00 PM	56	n/a	3/21/2021 11:16 PM
Atv/snowmobile trail from fisher lake to winchester. 3/21/2021 3:27 PM More ATV/UTV trails in Mercer area 3/21/2021 3:04 PM 0 3/21/2021 2:43 PM Hiking trails along the Turtle Flambeau Flowage. 3/21/2021 12:58 PM More hiking and snow showing trails with parking 3/18/2021 6:00 PM	57	Canoe and kayak access!!!	3/21/2021 7:39 PM
60 More ATV/UTV trails in Mercer area 3/21/2021 3:04 PM 61 0 3/21/2021 2:43 PM 62 Hiking trails along the Turtle Flambeau Flowage. 3/21/2021 12:58 PM 63 More hiking and snow showing trails with parking 3/18/2021 6:00 PM	58	ATV destination with areas to test skills of the operators.	3/21/2021 7:39 PM
61 0 3/21/2021 2:43 PM 62 Hiking trails along the Turtle Flambeau Flowage. 3/21/2021 12:58 PM 63 More hiking and snow showing trails with parking 3/18/2021 6:00 PM	59	Atv/snowmobile trail from fisher lake to winchester.	3/21/2021 3:27 PM
62 Hiking trails along the Turtle Flambeau Flowage. 3/21/2021 12:58 PM 63 More hiking and snow showing trails with parking 3/18/2021 6:00 PM	60	More ATV/UTV trails in Mercer area	3/21/2021 3:04 PM
63 More hiking and snow showing trails with parking 3/18/2021 6:00 PM	61	0	3/21/2021 2:43 PM
	62	Hiking trails along the Turtle Flambeau Flowage.	3/21/2021 12:58 PM
64 Foster Falls better parking 3/17/2021 10:56 AM	63	More hiking and snow showing trails with parking	3/18/2021 6:00 PM
• • • • • • • • • • • • • • • • • • • •	64	Foster Falls better parking	3/17/2021 10:56 AM

65	Foot paths connecting communities	3/16/2021 3:08 PM
66	Mountain Biking - Mercer area	3/16/2021 2:56 PM
67	Ymca in Hurley or kimball	3/16/2021 2:50 PM
68	Off trail riding and camping	3/16/2021 1:10 PM
69	Fat bike trails, Mercer	3/16/2021 10:55 AM
70	less hiking Trails	3/16/2021 10:54 AM
71	1	3/16/2021 10:29 AM
72	Outdoor kickball and softball leagues	3/16/2021 9:07 AM
73	Another atv access campground further north	3/16/2021 9:06 AM
74		3/16/2021 8:12 AM
75	No expansion of ATV trails	3/16/2021 8:12 AM
76	Some type of playground or activity center for kids	3/16/2021 8:10 AM
77	Mountain Bike Trails	3/16/2021 7:48 AM
78	Atv park/campground for mudding opportunities. Many located around the country. Jacksonville, TX for example.	3/16/2021 7:44 AM
79	Hiking trails	3/11/2021 8:46 PM
80	ATV/UTV near Mercer and Flowage	3/10/2021 1:07 PM
81	HORSE BACK TRAILS AND CAMPGROUNDS	3/9/2021 9:28 PM
82	Connect the non-motorized trail from Mercer to Hurley.	3/9/2021 7:09 PM
83	Make a birding highlight map or trail	3/8/2021 11:35 AM
84	Singletrack motorcycle only trails in county forest areas	3/8/2021 11:21 AM
85	Ski, snowshoe, hiking trail at Corrigan's Bluff	3/8/2021 9:24 AM
86	Mountain biking maybe Saxon harbor or other areas/uller/whitecap	3/8/2021 9:17 AM
87	Non-motorized trail from Iron Belle to Montreal and further	3/8/2021 9:14 AM
88	Pickleball courts in Mercer area	3/8/2021 9:01 AM
89	North Country Trail from Saxon Harbor to Copper Falls	3/8/2021 8:37 AM
90	More bike trails Hurley to Montreal and Hurley to Merver	3/8/2021 8:23 AM
91	A silent sport race with swimming, kayaking, running, biking being the legs of the race. Like swim part of the gile, kayak another part, bike some and then finish with a run.	3/8/2021 7:52 AM
92	improve signage	3/8/2021 7:51 AM
93	More bike trails	3/8/2021 7:17 AM
94	A hiking trail along the Penokees, to connect with the North Country and Iron Belle trails, extending and improving the Uller Trail	3/7/2021 12:32 PM
95	Bike trails	3/6/2021 7:00 PM
96	Dog Sledding trail	3/5/2021 1:57 PM
97	Dogsledding trails - connect logging roads anywhere and create loops. There's a whole community	3/5/2021 12:27 PM
98	Bike trails	3/4/2021 8:51 PM
99	Bike path iron belt to hurley	3/4/2021 8:36 PM
100	More bike trails	3/4/2021 5:39 PM

101	River routes for canoe/kayak with Portage opportunities.	3/4/2021 2:21 PM
102	more hiking	3/4/2021 1:43 PM
103	skating trails like riveroak	3/4/2021 12:42 PM
104	None	3/2/2021 10:08 PM
105	Winter snowmobile hauler parking area for day use	3/2/2021 8:55 PM
106	bike trail to mercer	3/2/2021 10:34 AM
107	N/A	3/2/2021 9:29 AM
108	na	3/2/2021 8:55 AM
109	Partner with DNR for more hiking trails around Mercer	2/28/2021 5:06 PM
110	Better access to lakes	2/28/2021 2:58 PM
111	Another campground in the Gile flowage location	2/28/2021 1:02 PM
112	Acquire Gile Flowage islands and Xcel owned Flowage uplands using Knowles Nelson funding. This is a once in a life time opportunity!	2/28/2021 10:40 AM
113	N/a	2/28/2021 9:53 AM
114	More kayak landings all rivers and lakes	2/27/2021 2:26 PM
115	Cross country ski trails in forest legacy land in western iron county	2/27/2021 11:07 AM
116	none	2/27/2021 10:24 AM
117	Expanding the walking /biking trails west from hurley to Montreal.	2/26/2021 8:06 PM
118		2/26/2021 6:53 PM
119	better swimming hole somewhere (improve weber lake maybe)	2/26/2021 2:40 PM
120	Utv trails in springstead	2/26/2021 11:47 AM
121	Sledding park with tow rope system (Mercer)	2/26/2021 11:25 AM
122	Outdoor Ice skating rink somewhere in/near Hurley	2/26/2021 10:27 AM
123	Increase the hours jet skis can run on the lakes. We use ours to fish off of in addition to play	2/26/2021 7:59 AM
124	Mountain biking from Saxon harbour	2/26/2021 6:59 AM
125	None	2/26/2021 5:11 AM
126	Police snowmobiles	2/25/2021 8:53 PM
127	Connect Montreal ski trails to iron belle	2/25/2021 7:02 PM
128	Bike and hiking trails in northern and southern Iron county	2/25/2021 6:40 PM
129	camping	2/25/2021 6:39 PM
130	Frisbee golf	2/25/2021 4:09 PM
131	Ski Race. Weber Lk to Montreal (Hurley?)	2/25/2021 3:35 PM
132	Na	2/25/2021 3:19 PM
133	Additional paved bike trails	2/25/2021 3:15 PM
134	Na	2/25/2021 2:29 PM
135	None	2/25/2021 2:17 PM
136	Connecting the Iron Belle to the Montreal trails	2/25/2021 1:23 PM
137	w	2/25/2021 12:51 PM
138	Better playgrounds and equipment(Mercer area)	2/25/2021 12:23 PM

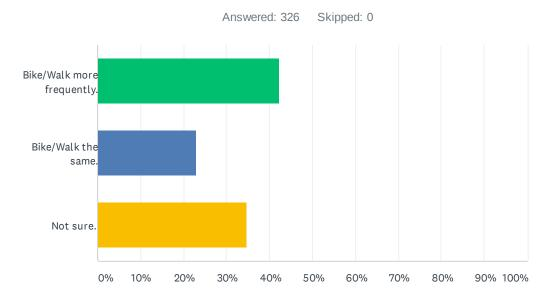
100	Allow Off Highway madayayala	2/25/2021 11.46 AM
139	Allow Off Highway motorcycle	2/25/2021 11:46 AM
140	fat bike trails	2/25/2021 11:46 AM
141	fisher lake	2/25/2021 11:42 AM
142	Frisbee park	2/25/2021 11:41 AM
143	Hiking trail on WDNR property near Springstead landing.	2/25/2021 11:31 AM
#	OPPORTUNITY 2	DATE
1	Mountain Bike Trail Systems for technical/challenging riding and causing (make more)	4/4/2021 5:02 PM
2	Atv/Utv playground	3/31/2021 10:26 AM
3	Music in Gile Park weekly	3/31/2021 8:28 AM
4	Bike trail to WinMan trails	3/30/2021 6:32 PM
5	Bicycle trails in Mercer area	3/30/2021 4:50 PM
6	Mountain Biking within the Turtle Flambeau Scenic Waterway	3/30/2021 4:31 PM
7	More walking trails	3/30/2021 8:22 AM
8	Bike trails heading north	3/29/2021 4:03 PM
9	Mork playground	3/27/2021 8:40 AM
10	Bike trails. Town of Sherman	3/25/2021 4:48 AM
11	Safe bike trail in Springstead area	3/24/2021 11:01 PM
12	Camper and RV drain and fill station	3/24/2021 6:57 PM
13	None	3/24/2021 5:40 PM
14	If possible connecting some of the old logging trails to each other to make loops off of gravel roads.	3/24/2021 2:47 PM
15	Hiking trails for the south end	3/24/2021 2:27 PM
16	More challenging trails	3/24/2021 2:12 PM
17	N	3/24/2021 1:23 PM
18	Bike	3/24/2021 11:57 AM
19	North bound bike trails	3/24/2021 10:49 AM
20	Ensure ATV trails to waterfalls and Saxon Harbor in county.	3/24/2021 6:25 AM
21	Done	3/24/2021 5:07 AM
22	An outdoor band shell, near or on silver street next to silver st pub (formerly the krash) would be handy for use during Heritage festival.	3/23/2021 11:32 PM
23	None	3/23/2021 4:38 PM
24	improve snowmobile trails	3/23/2021 2:04 PM
25	Montreal river whitewater access - gile dam and saxon falls	3/23/2021 1:38 PM
26	Additional ATV trails	3/23/2021 1:22 PM
27	More boat landings	3/22/2021 5:51 PM
28	Improve and expand the Montreal and MECCA ski trails	3/22/2021 11:08 AM
29	Need additional trails. Maybe a trail that can be used by both snowmobiles and ATV's. Have it cross Turtle River between Donner's Bay and Iron County line. This would allow access to Springstead area for everyone.	3/21/2021 7:39 PM
30	More trails, less gravel	3/21/2021 3:27 PM
31	More ATV/UTV grading/grooming in Mercer area for trail 17	3/21/2021 3:04 PM

32	0	3/21/2021 2:43 PM
33	Hiking trails in the area around Pine lake	3/21/2021 12:58 PM
34	Kayak trail and camping along Turtle river	3/18/2021 6:00 PM
35	Access to Gile Falls along the Montreal River from the dam	3/17/2021 10:56 AM
36	Dog park	3/16/2021 3:08 PM
37	ATV	3/16/2021 2:56 PM
38	Public pool in kimball	3/16/2021 2:50 PM
39	Motorcycles allowed on trails.	3/16/2021 1:10 PM
40	MTB trails, Mercer	3/16/2021 10:55 AM
41	Outdoor volleyball league	3/16/2021 9:07 AM
42		3/16/2021 8:12 AM
43	No expansion of snowmobile trails	3/16/2021 8:12 AM
44	Connecting the trail in Gile along the Falls/ Flowage	3/16/2021 7:48 AM
45	Improve the North Country Trail	3/9/2021 7:09 PM
46	Keep up waterfall focus, but that's a slippery slope.	3/8/2021 11:35 AM
47	Re-establish ski trail between Saxon harbor and the Frontier	3/8/2021 9:24 AM
48	Cross country skiing promote Montreal. Make parts of uller safer	3/8/2021 9:17 AM
49	Mountain bike trails	3/8/2021 9:14 AM
50	Ski trail connector Whitecap to Montreal to Ironbelle	3/8/2021 8:23 AM
51	Frisbee golf near Mercer	3/8/2021 7:52 AM
52	advertise to bring people to the area	3/8/2021 7:51 AM
53	UTV trail with a difficult rating-black diamond	3/8/2021 7:17 AM
54	Mountain bike trails on snowmobile trails	3/6/2021 7:00 PM
55	Non-motorized Canoe route, lake to lake with portages	3/5/2021 1:57 PM
56	Kayak gile away from boat landing	3/4/2021 8:36 PM
57	kayak launches	3/4/2021 1:43 PM
58	None	3/2/2021 10:08 PM
59	more campsites at weber lake	3/2/2021 10:34 AM
60	Partner with DNR to explore ways to gain access to SNAs	2/28/2021 5:06 PM
61	More snowshoe events	2/28/2021 2:58 PM
62	A bike trail interconnect with the MI. Iron Belle trail system from Montreal to MI.	2/28/2021 1:02 PM
63	Find ways to link natural & heritage attractions with non-motorized trails	2/28/2021 10:40 AM
64	More cross country ski trails	2/27/2021 2:26 PM
65	Mountain biking trails	2/27/2021 11:07 AM
66		2/26/2021 6:53 PM
67	xc sking in Oma or Carey	2/26/2021 2:40 PM
68	Outdoor park complex with showers for sports (Mercer)	2/26/2021 11:25 AM
69	Horseback riding trails void of motorized vehicles	2/26/2021 10:27 AM

70	Allow tracks on the atvs n utv's in winter to limit the damage to snowmobile trails.	2/26/2021 7:59 AM
71	ATV and snowmobile trails Saxon harbour to Bessemer	2/26/2021 6:59 AM
72	None	2/26/2021 5:11 AM
73	Promote quite out door recommendations	2/25/2021 8:53 PM
74	Expand Xc ski trail grooming	2/25/2021 7:02 PM
75	Kiosks at tourist stops that give information about other nearby points of interest.	2/25/2021 6:40 PM
76	fishing	2/25/2021 6:39 PM
77	Advanced mountain bike course	2/25/2021 3:35 PM
78	Improve the boat landings on Gile Flowage	2/25/2021 1:23 PM
79	An actual Sandy beach on grand Portage lake(Mercer)	2/25/2021 12:23 PM
80	ATV terrain park	2/25/2021 11:46 AM
81	long lake	2/25/2021 11:42 AM
82	Dog park	2/25/2021 11:41 AM
#	OPPORTUNITY 3	DATE
1	Cross County Ski Trails (closer to town or more developed facilities at trailheads)	4/4/2021 5:02 PM
2	Music night weekly in summer in town	3/31/2021 8:28 AM
3	Improve our XC ski and hiking trails	3/30/2021 4:50 PM
4	Designated Hikes throughout the Turtle Flambeau Scenic Waterway	3/30/2021 4:31 PM
5	More public hunting area	3/24/2021 6:57 PM
6	None	3/24/2021 5:40 PM
7	A connector trail from Saxon harbor to superior Falls	3/24/2021 2:47 PM
8	Fixing of current trails	3/24/2021 2:12 PM
9	N	3/24/2021 1:23 PM
10	Hike	3/24/2021 11:57 AM
11	Done	3/24/2021 5:07 AM
12	County scavenger hunt during the summer months to get people motivated to visit our parks and trails!	3/23/2021 11:32 PM
13	None	3/23/2021 4:38 PM
14	towns need to recognize the need to cooperate with clubs	3/23/2021 2:04 PM
15	Rock climbing - corrigan's lookout and other locations in the penokee range	3/23/2021 1:38 PM
16	Additional bike trails	3/23/2021 1:22 PM
17	Improvement of the North Country Trail through Iron County	3/22/2021 11:08 AM
18	Add additional trails for ATV's in Mercer. Nearly all ATV riding is done on routes, roads or logging roads.	3/21/2021 7:39 PM
19	Atv mud bog area	3/21/2021 3:27 PM
20	0	3/21/2021 2:43 PM
21	Hiking trails in the Sandy Beach area.	3/21/2021 12:58 PM
22	More care towards invasive species in ourwaterways	3/18/2021 6:00 PM
23	Spring Camp Falls better parking	3/17/2021 10:56 AM
20		

25	Better maps and use age of the existing iron county/state lands	3/16/2021 1:10 PM
26	Expansion of paved bike paths north to Hurley from Mercer, and from Mercer to Presque Isle/Winchester.	3/16/2021 10:55 AM
27		3/16/2021 8:12 AM
28	Yurt camping	3/16/2021 8:12 AM
29	Cater equally to motorized and nonmotorized audiences/citizens.	3/8/2021 11:35 AM
30	Keep ski/snowshoe trails away from snowmobile trails	3/8/2021 9:24 AM
31	Safer snowmobiling	3/8/2021 9:17 AM
32	Work with the North Country Trail to decrease the road walk and maybe bring the trail across Whitecap and onto the Uller Trail and Montreal Trails before heading up to Lake Superior	3/8/2021 9:14 AM
33	Improved signage to waterfalls in the region from highways and towns	3/8/2021 8:23 AM
34	Kayak race with a portage involved to recreate and connect with local history. Use the portage in Mercer.	3/8/2021 7:52 AM
35	Hut to Hut skiing and hiking. Keep adding to the Uller Trail	3/5/2021 1:57 PM
36	kids exploration center	3/4/2021 1:43 PM
37	None	3/2/2021 10:08 PM
38	More campsites	2/28/2021 2:58 PM
39	A bike lane or trail system to Lake Superior	2/28/2021 1:02 PM
40	Increase County funding for recreation management to the Iron County Forestry. Create an Iron County Recreation Committee on the County Board.to coordinate all County recreation.	2/28/2021 10:40 AM
41	More campgrounds	2/27/2021 2:26 PM
42	Backpacking trails	2/27/2021 11:07 AM
43		2/26/2021 6:53 PM
44	back packing and hike in campsites out near a waterfall (spring Camp falls)	2/26/2021 2:40 PM
45	Park for picnicking including pavilions, restrooms, tables and grilling stations (Mercer)	2/26/2021 11:25 AM
46	Winter camping by trails for RVs	2/26/2021 6:59 AM
47	None	2/26/2021 5:11 AM
48	Advertise quite sports	2/25/2021 8:53 PM
49	Increase paved off road bike trails	2/25/2021 7:02 PM
50	A bike trail that connects Hurley to Mercer	2/25/2021 6:40 PM
51	atving	2/25/2021 6:39 PM
52	??	2/25/2021 3:35 PM
53	Protect and map the Montreal river to identify kayak routes	2/25/2021 1:23 PM
54	A skate park(summer) and ice skating rink (winter)	2/25/2021 12:23 PM
55	Additional swimming space and dock to allow better swimming at Weber lake	2/25/2021 11:46 AM
56	pine lake	2/25/2021 11:42 AM
57	Skate park	2/25/2021 11:41 AM

Q27 If there were more biking/walking trails in Iron County, WI, would you:



ANSWER CHOICES	RESPONSES	
Bike/Walk more frequently.	42.33%	138
Bike/Walk the same.	23.01%	75
Not sure.	34.66%	113
Total Respondents: 326		

Q28 Please provide any other comments to help us improve Outdoor Recreation opportunities in Iron County, WI.

Answered: 125 Skipped: 201

Generally iron county does a pretty good job More work needed on signage and upkeep clubs get paid for this the money needs to be spent on them With the most recent season's snowmobile deaths in Iron County, the county should consider causes and address them-particularly promoting safe riding. Safety should not be more concern for allowing another mode of off road riding-motorcycles (which is more popular and permitted in Upper Michigan and Lower Wisconsin), Often certain segments of trails are designated OHM and allow for challenging, technical riding and point to point cruising that does not interfere with ATVIDTV. None I know you are going to log, but I would recommend looking at this from more of an aesthetic point of view. Remember your tourism money too. Dumping stations are always a welcome addition for campers Appreciate all the work the Volunteers are establishing with the NICER group. Looks so good for from County Public image!!! Hooray More utv friendly Extend/add to area snowshoe trails Silent Sports are growing and Iron County would be wise to provide more opportunities for silent sports. In A seep expanding and allowing use of atv and utv activities. Jiange Appreciate all work and allowing use of atv and utv activities. Jiange Jia	#	RESPONSES	DATE
More work needed on signage and upkeep clubs get paid for this the money needs to be spent on them With the most recent season's snowmobile deaths in Iron County, the county should consider causes and address them-particularly promoting safe riding. Safety should not be more concern for allowing another mode of off road riding-motorcycles (which is more popular and permitted in Upper Michigan and Lower Wisconsin). Otten certain segments of trails are designated OHM and allow for challenging, technical riding and point to point cruising that does not interfere with ATV/UTV. None 4/1/2021 7:39 AM 1 know you are going to log, but I would recommend looking at this from more of an aesthetic point of view. Remember your tourism money too. Dumping stations are always a welcome addition for campers 3/31/2021 10:26 AM Appreciate all the work the Volunteers are establishing with the NICER group. Looks so good for Iron County Public image!! Hooray More utv friendly 3/30/2021 6:26 PM More utv friendly 3/30/2021 6:16 PM Silent Sports are growing and Iron County would be wise to provide more opportunities for silent sports. 12 n/a 3/30/2021 11:20 AM 3/30/2021 11:20 AM 3/30/2021 10:40 AM 3/30/2021 10:40 AM 3/30/2021 10:00 AM 4/29/2021 7:46 PM 15 There is never enough 16 NA 17 Signage 3/29/2021 7:46 PM 3/29/2021 7:44 PM 3/29/2021 7:44 PM 3/29/2021 7:44 PM 3/29/2021 10:49 AM	1	NA	4/13/2021 2:51 PM
with the most recent season's snowmobile deaths in Iron County, the county should consider causes and address them-particularly promoting safe riding. Safety should not be more concern for allowing another mode of off road riding-motorcycles (which is more popular and permitted in Upper Michigan and Lower Misconsin). Often certain segments of trails are designated OHM and allow for challenging, technical riding and point to point cruising that does not interfere with ATV/UTV. None 4/1/2021 7:39 AM 1 know you are going to log, but I would recommend looking at this from more of an aesthetic point of view. Remember your tourism money too. Dumping stations are gloways a welcome addition for campers Appreciate all the work the Volunteers are establishing with the NICER group. Looks so good for incompany to for iron County Public image!! Hooray More utv friendly Silent Sports are growing and Iron County would be wise to provide more opportunities for silent sports. In /a Against Silent Sports are growing and Iron County would be wise to provide more opportunities for silent sports. Against Silent Sports are growing and Iron County would be wise to provide more opportunities for silent sports. Against Silent Sports are growing and Iron County would be wise to provide more opportunities for silent sports. Against Silent Sports are growing and Iron County would be wise to provide more opportunities for silent sports. Against Silent Sports are growing and Iron County would be wise to provide more opportunities for silent sports. Against Silent Sports are growing and Iron County would be wise to provide more opportunities for silent sports. Against Silent Sports are growing and Iron County would be wise to provide more opportunities for silent sports. Against Sports Silent Sports Against Sports Again	2	Generally iron county does a pretty good job	4/8/2021 6:31 AM
causes and address them-particularly promoting safe riding. Safety should not be more concern for allowing another mode of off road dingin-motorcycles (which is more popular and permitted in Upper Michigan and Lower Wisconsin). Often certain segments of trails are designated OHM and allow for challenging, technical riding and point to point cruising that does in the trails are designated OHM and allow for challenging, technical riding and point to point cruising that does in the trails are designated OHM and allow for challenging, technical riding and point to point cruising that does in the trails are designated OHM and allow for challenging, technical riding and point to point cruising that does in the trails are designated OHM and allow for the challenging to the provide of an aesthetic point of view. Remember your tourism money too. 7 Dumping stations are always a welcome addition for campers 3/31/2021 10:26 AM Appreciate all the work the Volunteers are establishing with the NICER group. Looks so good 3/31/2021 8:28 AM for Iron County Public image!! Hooray 3/30/2021 6:16 PM Appreciate all the work the Volunteers are establishing with the NICER group. Looks so good 3/31/2021 8:28 AM for Iron County Public image!! Hooray 3/30/2021 6:16 PM 3/30/2021	3		4/5/2021 6:55 PM
1 know you are going to log, but I would recommend looking at this from more of an aesthetic point of view. Remember your tourism money too. 3/31/2021 11:34 AM point of view. Remember your tourism money too. 3/31/2021 10:26 AM	4	causes and address themparticularly promoting safe riding. Safety should not be more concern for allowing another mode of off road ridingmotorcycles (which is more popular and permitted in Upper Michigan and Lower Wisconsin). Often certain segments of trails are designated OHM and allow for challenging, technical riding and point to point cruising that does	4/4/2021 5:02 PM
point of view. Remember your tourism money too. 7 Dumping stations are always a welcome addition for campers 3/31/2021 10:26 AM 8 Appreciate all the work the Volunteers are establishing with the NICER group. Looks so good for Iron County Public image!!! Hooray 9 More utv friendly 3/30/2021 6:16 PM 10 Extend/add to area snowshoe trails 3/30/2021 4:50 PM 11 Silent Sports are growing and Iron County would be wise to provide more opportunities for silent sports. 3/30/2021 4:31 PM 12 n/a 3/30/2021 11:20 AM 13 keep expanding and allowing use of atv and utv activities. 3/30/2021 10:06 AM 14	5	None	4/1/2021 7:39 AM
Appreciate all the work the Volunteers are establishing with the NICER group. Looks so good for Iron County Public image!!! Hooray More utv friendly Extend/add to area snowshoe trails Silent Sports are growing and Iron County would be wise to provide more opportunities for silent sports. In/a Again and allowing use of atv and utv activities. Again and allowing use of atv and utv activities. There is never enough N/A Signage Again and allower trails Love Mercer Area! More bike trails None Iron County pretty much does it better than anyone. None Add a shower at black river harbor campground NA Add a shower at black river harbor campground NA NA Na Na Again and Again and Syd/2021 4:48 AM Na Na Na Again and Again and Again and Syd/2021 4:48 AM Na Na Na Na Again and Aga	6		3/31/2021 11:34 AM
for Iron County Public image!!! Hooray More utv friendly Silent Sports are growing and Iron County would be wise to provide more opportunities for silent sports. In/a Na Reep expanding and allowing use of atv and utv activities. There is never enough N/A Signage Love Mercer Area! More bike trails Love Mercer Area! More bike trails Iron County pretty much does it better than anyone. None None NA Add a shower at black river harbor campground NA May 3/20/201 1:01 PM 3/30/2021 1:01 PM 3/30/2021 1:00 PM 3/29/2021 7:44 PM 3/29/2021 7:44 PM 3/29/2021 7:00 PM 3/29/2021 4:45 PM 3/29/2021 7:44 PM	7	Dumping stations are always a welcome addition for campers	3/31/2021 10:26 AM
Extend/add to area snowshoe trails Silent Sports are growing and Iron County would be wise to provide more opportunities for silent sports. 12	8		3/31/2021 8:28 AM
Silent Sports are growing and Iron County would be wise to provide more opportunities for silent sports. 12	9	More utv friendly	3/30/2021 6:16 PM
silent sports. 12 n/a 3/30/2021 11:20 AM 13 keep expanding and allowing use of atv and utv activities. 3/30/2021 10:40 AM 14 . 3/30/2021 10:06 AM 15 There is never enough 3/30/2021 10:00 AM 16 N/A 3/29/2021 8:44 PM 17 Signage 3/29/2021 7:46 PM 18 Love Mercer Area! More bike trails 3/29/2021 7:44 PM 19 - 3/29/2021 7:00 PM 20 Iron County pretty much does it better than anyone. 3/29/2021 4:45 PM 21 None 3/29/2021 4:45 PM 22 none 3/29/2021 10:49 AM 23 ? 3/28/2021 7:44 PM 24 Add a shower at black river harbor campground 3/27/2021 8:40 AM 25 NA Na 3/25/2021 4:48 AM 26 Na 3/24/2021 11:01 PM	10	Extend/add to area snowshoe trails	3/30/2021 4:50 PM
keep expanding and allowing use of atv and utv activities. 3/30/2021 10:40 AM There is never enough N/A Signage 3/29/2021 8:44 PM Love Mercer Area! More bike trails 3/29/2021 7:46 PM Love Mercer Area! More bike trails 3/29/2021 7:00 PM Iron County pretty much does it better than anyone. 3/29/2021 4:45 PM None 3/29/2021 4:45 PM 20 Inone 3/29/2021 10:40 AM 3/29/2021 7:00 PM 21 None 3/29/2021 4:03 PM 22 23 24 Add a shower at black river harbor campground 3/29/2021 4:48 AM 25 NA 3/24/2021 11:01 PM	11		3/30/2021 4:31 PM
14	12	n/a	3/30/2021 11:20 AM
There is never enough N/A 3/30/2021 10:00 AM 3/29/2021 8:44 PM 3/29/2021 7:46 PM Love Mercer Area! More bike trails 3/29/2021 7:44 PM 19 - 3/29/2021 7:00 PM 20 Iron County pretty much does it better than anyone. 3/29/2021 4:45 PM 21 None 3/29/2021 4:03 PM 22 none 3/29/2021 10:49 AM 23 ? 3/28/2021 7:04 PM 24 Add a shower at black river harbor campground 3/27/2021 8:40 AM 25 NA 3/25/2021 4:48 AM 26 Na 3/24/2021 11:01 PM	13	keep expanding and allowing use of atv and utv activities.	3/30/2021 10:40 AM
16 N/A 3/29/2021 8:44 PM 17 Signage 3/29/2021 7:46 PM 18 Love Mercer Area! More bike trails 3/29/2021 7:44 PM 19 - 3/29/2021 7:00 PM 20 Iron County pretty much does it better than anyone. 3/29/2021 4:45 PM 21 None 3/29/2021 4:03 PM 22 none 3/29/2021 10:49 AM 23 ? 3/28/2021 7:44 PM 24 Add a shower at black river harbor campground 3/27/2021 8:40 AM 25 NA 3/25/2021 4:48 AM 26 Na 3/24/2021 11:01 PM	14		3/30/2021 10:06 AM
17 Signage 3/29/2021 7:46 PM 18 Love Mercer Area! More bike trails 3/29/2021 7:44 PM 19 - 3/29/2021 7:00 PM 20 Iron County pretty much does it better than anyone. 3/29/2021 4:45 PM 21 None 3/29/2021 4:03 PM 22 none 3/29/2021 10:49 AM 23 ? 3/28/2021 7:44 PM 24 Add a shower at black river harbor campground 3/27/2021 8:40 AM 25 NA 3/25/2021 4:48 AM 26 Na 3/24/2021 11:01 PM	15	There is never enough	3/30/2021 10:00 AM
Love Mercer Area! More bike trails 3/29/2021 7:44 PM 3/29/2021 7:00 PM 20 Iron County pretty much does it better than anyone. 3/29/2021 4:45 PM 21 None 22 none 3/29/2021 10:49 AM 23 ? 24 Add a shower at black river harbor campground 3/29/2021 8:40 AM 25 NA 3/24/2021 11:01 PM	16	N/A	3/29/2021 8:44 PM
19 - 3/29/2021 7:00 PM 20 Iron County pretty much does it better than anyone. 3/29/2021 4:45 PM 21 None 3/29/2021 4:03 PM 22 none 3/29/2021 10:49 AM 23 ? 3/28/2021 7:44 PM 24 Add a shower at black river harbor campground 3/27/2021 8:40 AM 25 NA 3/25/2021 4:48 AM 26 Na 3/24/2021 11:01 PM	17	Signage	3/29/2021 7:46 PM
Iron County pretty much does it better than anyone. 3/29/2021 4:45 PM	18	Love Mercer Area! More bike trails	3/29/2021 7:44 PM
21 None 3/29/2021 4:03 PM 22 none 3/29/2021 10:49 AM 23 ? 3/28/2021 7:44 PM 24 Add a shower at black river harbor campground 3/27/2021 8:40 AM 25 NA 3/25/2021 4:48 AM 26 Na 3/24/2021 11:01 PM	19	-	3/29/2021 7:00 PM
22 none 3/29/2021 10:49 AM 23 ? 3/28/2021 7:44 PM 24 Add a shower at black river harbor campground 3/27/2021 8:40 AM 25 NA 3/25/2021 4:48 AM 26 Na 3/24/2021 11:01 PM	20	Iron County pretty much does it better than anyone.	3/29/2021 4:45 PM
23 ? 24 Add a shower at black river harbor campground 3/27/2021 8:40 AM 25 NA 3/25/2021 4:48 AM 26 Na 3/24/2021 11:01 PM	21	None	3/29/2021 4:03 PM
24 Add a shower at black river harbor campground 3/27/2021 8:40 AM 25 NA 3/25/2021 4:48 AM 26 Na 3/24/2021 11:01 PM	22	none	3/29/2021 10:49 AM
25 NA 3/25/2021 4:48 AM 26 Na 3/24/2021 11:01 PM	23	?	3/28/2021 7:44 PM
26 Na 3/24/2021 11:01 PM	24	Add a shower at black river harbor campground	3/27/2021 8:40 AM
	25	NA	3/25/2021 4:48 AM
27 N/a 3/24/2021 7:03 PM	26	Na	3/24/2021 11:01 PM
	27	N/a	3/24/2021 7:03 PM

28	None	3/24/2021 6:57 PM
29	None	3/24/2021 5:40 PM
30	If you turn Iron County into Bike And Hiking village those YUPPIES will run the atv/utv riders out of town.	3/24/2021 1:45 PM
31	Na	3/24/2021 1:23 PM
32	N/a	3/24/2021 1:03 PM
33	Keep working to connect more towns to the trail systems.	3/24/2021 11:57 AM
34	None	3/24/2021 11:35 AM
35	More Atv/Utv trails would benefit people with disabilities to enjoy nature in the woods, not everyone is able to hike and bike! Thank you	3/24/2021 11:35 AM
36	More ATV trails in the woods.	3/24/2021 10:59 AM
37	Review and work with-in County roads that are currently utilized as snowmobile trails to not scrape down to no snow or if possible move to side easements if possible.	3/24/2021 6:25 AM
38	Done	3/24/2021 5:07 AM
39	None	3/23/2021 4:38 PM
40	It seems that outdoor recreation for ATVers means drinking at the bars, partying and driving intoxicated. Thats fine. But please try to separate them from the road traffic, lake property, and those wanting to enjoy the other outdoor benefits in Iron County.	3/23/2021 3:37 PM
41	0	3/23/2021 3:07 PM
42	NA	3/23/2021 2:57 PM
43	ATV/UTV and snowmobile trails should be a priority. They bring in the tourist revenue to the economy. Enough about cross country skiing and biking. Boating and fishing should also be a priority, not kayaking.	3/23/2021 2:22 PM
44	Snowmobiling is the money maker	3/23/2021 2:10 PM
45	most recreation in Iron co is very imprtant for our small buisnesses to survive.	3/23/2021 2:04 PM
46	You and the clubs do a great job on the snowmobile trails	3/23/2021 1:47 PM
47	No other comments, iron county is already a great place for my family to vacation and spend time enjoying the recreational activities	3/23/2021 1:22 PM
48	None	3/22/2021 5:51 PM
49	Na	3/22/2021 8:48 AM
50	Keep up the good work	3/21/2021 11:16 PM
51	Canoe and kayak access is precious.	3/21/2021 7:39 PM
52	Pay less attention to silent sport that don't add to the economy. Add additional trails and destinations for ATV's and snowmobiles as they provide 95% of the business revenue in Mercer.	3/21/2021 7:39 PM
53	Great area to ride	3/21/2021 3:32 PM
54	More trails and better signage on trails	3/21/2021 3:27 PM
55	NO	3/21/2021 2:43 PM
56	I'd like to see hiking trails that are accessible from the town of Mercer.	3/21/2021 12:58 PM
57	Many of your questions only provide answers for more, improve, or stay the same. You should have options for fewer or none. Also should have the option for zero as far as using trails, etc.	3/17/2021 8:21 PM
	Question 36 does not allow you to select more than one of the options.	

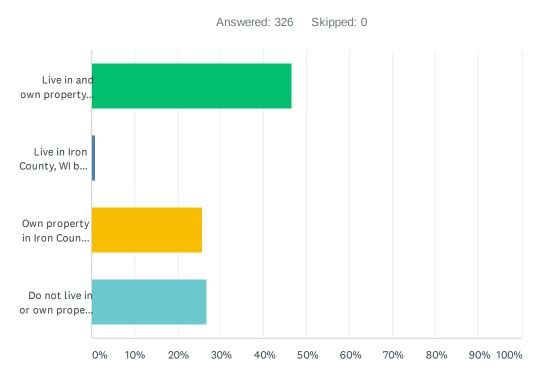
59	None	3/17/2021 10:56 AM
60	Iron County Forestry does an amazing job providing rec opportunities. Thank you!	3/16/2021 3:08 PM
61	Really need to focus on the teen to 20 yr olds who need a well lit area til midnight ,town of Kimball along the hwy is great access, wide open	3/16/2021 2:50 PM
62	Just make things more accessible, and maps that show what we have to offer! The current maps are outdated/low quality and are missing lots of things.	3/16/2021 1:10 PM
63	1	3/16/2021 10:29 AM
64	Advertise locations	3/16/2021 9:07 AM
65		3/16/2021 8:12 AM
66	Please use the last survey data as well when making these decisions. As a resident, it's frustrating when tourists get to make our decisions for us, yet they wouldn't want loud engines or habitat destruction in their backyard.	3/16/2021 8:12 AM
67	Not alot of things for younger kids	3/16/2021 8:10 AM
68	None	3/16/2021 7:44 AM
69	Recreational opportunities are only as good as the landscapes they utilize, I applaud and encourage the stewardship efforts Forestry engages in to maintain the natural resources!	3/12/2021 11:34 AM
70	Thanks for all you do. We hope that Saxon Harbor doesn't become increasingly busy and detract from the natural beauty of the area. Same can be said for the waterfall parks and single sites for camping. Examples like Wren Falls may become too occupied to allow visitors an enjoyable experience during peak season.	3/8/2021 11:35 AM
71	so many cool things in iron county, should focus a little less on the utv crowd in the summer	3/8/2021 11:21 AM
72	Keep surveys short. I have small kids at home and this one was very time consuming.	3/8/2021 9:17 AM
73	I live in Gogebic County and spend most of my recreation time here or other parts of the UP or find my way to Vilas County for outdoor activity. I do get across the Montreal more and see that there is a lot of potential and love what is there and would love to see it grow more and be able to use it more.	3/8/2021 9:14 AM
74	More emphasis on non motorized sports/rec	3/8/2021 8:37 AM
75	Bring back Woodsy owl for some "give a hoot, don't pollute" training. The northwoods should be pristine but it seems some people don't care and selfishly throw trash anywhere they please.	3/8/2021 7:52 AM
76	None	3/8/2021 7:17 AM
77	The North Country National Scenic Trail continues to expand toward completion in the county. It should play a larger role in your future plans.	3/7/2021 12:32 PM
78	Thanks for the opportunity to provide input!	3/6/2021 7:00 PM
79	Generally very good but the noise from ATVs has gotten much worse recently and is a big problem for us.	3/6/2021 7:55 AM
80	Manage the county forest with recreation in mind as well as forestry. Buffer waterfalls and scenic areas. Keep the ATV's out of the waterfalls. Spring Camp Falls is a mess. Also, work in the vista's they are amazing. No ATVs up to the vistas.	3/5/2021 1:57 PM
81	If you can build trails with large parking areas and have them groomed, with routes varying in lengths you could attract the dogsledding community. Currently their races are in central WI and are often cancelled due to lack of snow, Iron County could be a destination for races and also training, attracting a whole new recreation group to our area.	3/5/2021 12:27 PM
82	More bike path	3/4/2021 8:36 PM
83	Love what we have so far	3/4/2021 2:21 PM
84	would like more for kids	3/4/2021 1:43 PM
85	i just keep looking for a place in wisconsin that has skating trails. My kids and I love to skate	3/4/2021 12:42 PM

and its a nice change of pace to leave regular rinks to explore while having our skates on.

	and its a nice change of pace to leave regular rinks to explore while having our skates on.	
86	Make a better survey.	3/2/2021 10:08 PM
87	Obtain more grant funding	3/2/2021 8:51 PM
88	keep on doing as you are. getting better each year	3/2/2021 10:34 AM
89	N/A	3/2/2021 9:29 AM
90	na	3/2/2021 8:55 AM
91	none	3/1/2021 11:48 AM
92	Need tails to have destination points the support the local business	2/28/2021 5:49 PM
93	Would love to see festivals last more than one day. Better for commercein my humble opinion	2/28/2021 2:30 PM
94	My wife and I could have chosen anywhere to live and we chose this areanatural beauty, varied recreational opportunities and a sense of community support for outdoor recreation and self-reliance.	2/28/2021 1:02 PM
95	Thank you for this survey	2/28/2021 10:45 AM
96	The opportunity to purchase the Gile Flowage islands and non build able uplands from Xcel as they are liquidating these properties. This is a once in a lifetime opportunity that will manage it to preserve this unique waterbody in a natural state, and stay open to the public and visitors. We need to make this happen!	2/28/2021 10:40 AM
97	None	2/28/2021 9:53 AM
98	Thank you for what you do.	2/27/2021 2:26 PM
99	I enjoy getting away to iron county and appreciate its rustic outdoor opportunities. I know you are probably looking for ways to bring \$\$ into the area. I would say people should smile more there. It's not especially friendly. But I also understand not everyone loves outsiders. More beach access for just walking, but realize Mother Nature needs to cooperate. Would love to relocate here.	2/27/2021 11:23 AM
100	Develop water trails for canoeing/kayaking. More mountain biking trails. Backpacking trails. Backcountry campsites. Less snowmobile trails.	2/27/2021 11:07 AM
101	This county is getting too crowded	2/27/2021 10:24 AM
102	Can't think of any	2/26/2021 8:06 PM
103		2/26/2021 6:53 PM
104	Kudos to the Forestry/Rec folks. Tough job and you guys always seem to do well overall.	2/26/2021 1:16 PM
105	Overall, all trails are great	2/26/2021 11:47 AM
106	Look to see what works in other communities.	2/26/2021 11:25 AM
107	Please consider recommending no ATV/UTV's on snowmobile trails from December thru March.	2/26/2021 11:17 AM
108	More RV camping and more trails. Allow overnight self contained parking at trail heads like they do out West.	2/26/2021 6:59 AM
109	None	2/26/2021 5:11 AM
110	Police more trails/ hours	2/25/2021 8:53 PM
111	Please consider the location of trails - avoid noise pollution from motorized vehicles. There is also a safety issue when it comes to placement of non-motorized trails being too close to motorized trails.	2/25/2021 6:40 PM
112	Your doing a fine job	2/25/2021 6:39 PM
113	It would be a nice improvement to provide access from saxon harbor to the state line for atv use to access the trails in the powers road area in Michigan	2/25/2021 4:43 PM

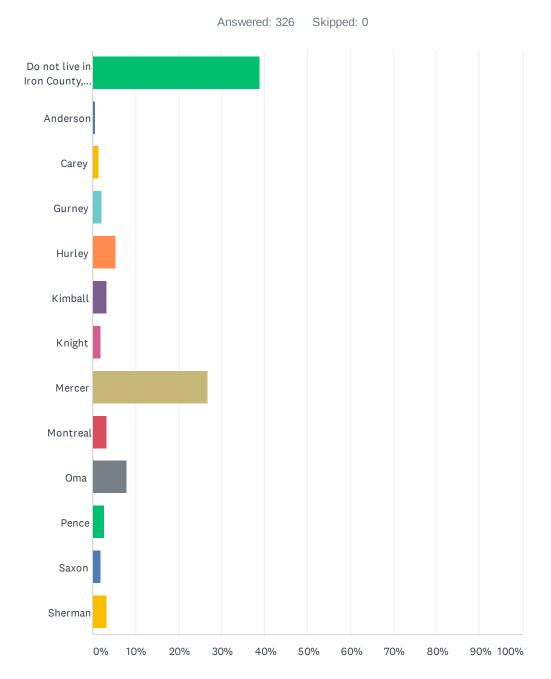
114	Have a warming shack like luggerville does down in price county for snowmobilers.	2/25/2021 4:09 PM
115	Embrace winter. Protect soil and water. Patrol crowded activities.	2/25/2021 3:35 PM
116	Have all roads open to ATV Utv besides major roads	2/25/2021 3:19 PM
117	na	2/25/2021 3:15 PM
118	Na	2/25/2021 2:29 PM
119	None	2/25/2021 2:17 PM
120	Increase local support of the volunteers and groups maintaining these trails	2/25/2021 1:23 PM
121	Spend more on SnoMo/ATV trail marking, maps, and maintenance- they bring so much revenue to the county. Signage and marking for most waterfalls needs investment.	2/25/2021 1:15 PM
122	N	2/25/2021 12:51 PM
123	I would like to see more county rec dollars spent in the Southern part of Iron County.	2/25/2021 12:23 PM
124	Weber lake park could benefit from better swimming area. Install longer dock to allow a jumping area into water	2/25/2021 11:46 AM
125	need better access	2/25/2021 11:42 AM

Q29 Do you live in or own property in Iron County, WI?



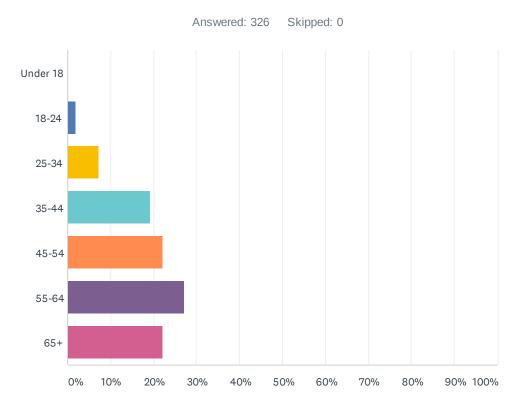
ANSWER CHOICES	RESPONSES	
Live in and own property in Iron County, WI.	46.63%	152
Live in Iron County, WI but do not own property.	0.92%	3
Own property in Iron County, WI but do not live in.	25.77%	84
Do not live in or own property in Iron County, WI.	26.69%	87
Total Respondents: 326		

Q30 If you live in Iron County, WI, what municipality do you live in?



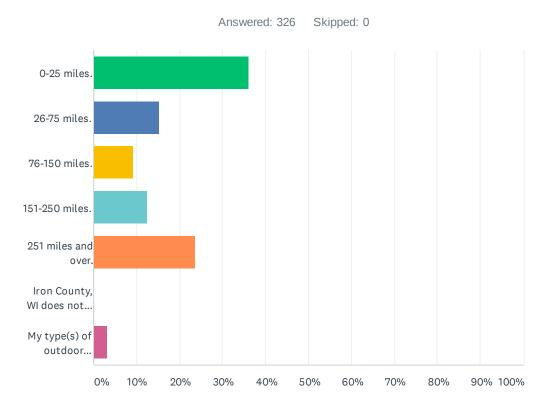
NSWER CHOICES	RESPONSES	
Do not live in Iron County, WI.	38.96%	127
Anderson	0.61%	2
Carey	1.53%	5
Gurney	2.15%	7
Hurley	5.52%	18
Kimball	3.37%	11
Knight	1.84%	6
Mercer	26.69%	87
Montreal	3.37%	11
Oma	7.98%	26
Pence	2.76%	9
Saxon	1.84%	6
Sherman	3.37%	11
tal Respondents: 326		

Q31 What is your age?



ANSWER CHOICES	RESPONSES	
Under 18	0.00%	0
18-24	1.84%	6
25-34	7.36%	24
35-44	19.33%	63
45-54	22.09%	72
55-64	27.30%	89
65+	22.09%	72
Total Respondents: 326		

Q32 How far do you travel to enjoy Outdoor Recreation in Iron County, WI.

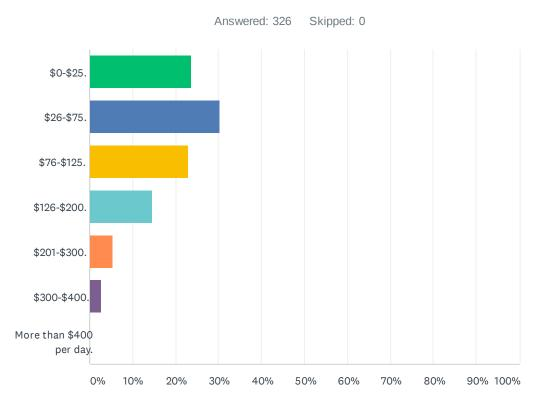


ANSWER CHOICES	RESPONSES	
0-25 miles.	36.20%	118
26-75 miles.	15.34%	50
76-150 miles.	9.20%	30
151-250 miles.	12.58%	41
251 miles and over.	23.62%	77
Iron County, WI does not offer my type of outdoor recreation.	0.00%	0
My type(s) of outdoor recreation is:	3.07%	10
Total Respondents: 326		

#	MY TYPE(S) OF OUTDOOR RECREATION IS:	DATE
1	Work in Iron County in private forestry. Anything outdoors besides trail riding snowmobiles or ATVs.	3/29/2021 4:45 PM
2	ATV/UTV, snowmobiles, boating	3/23/2021 2:22 PM
3	boating, UTV and snowmobiling	3/23/2021 2:04 PM
4	Rock crawling	3/21/2021 3:27 PM
5	Mountain biking	3/16/2021 2:56 PM
6	CROSS COUNTRY SKIING, HIKING, HORSEBACK RIDING	3/9/2021 9:28 PM
7	Hiking, Biking, Snowshoeing, Cross Country Skiing, Downhill Skiing	3/8/2021 11:08 AM

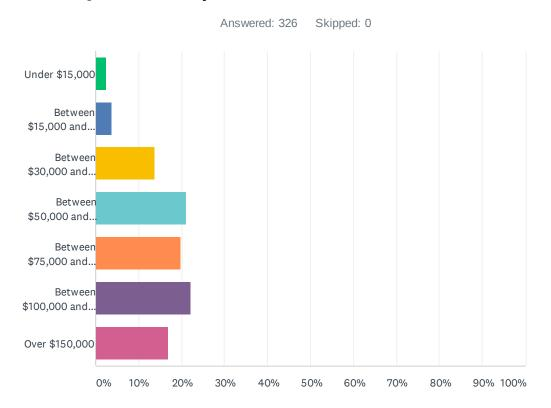
8	hiking/snowshoeing/x-country skiing	3/8/2021 8:37 AM
9	Biking running kayaking	2/26/2021 8:06 PM
10	hiking, swimming, xc skiing, biking, fishing hunting	2/26/2021 2:40 PM

Q33 Approximately, how much do you spend per day while enjoying Outdoor Recreation in Iron County, WI?



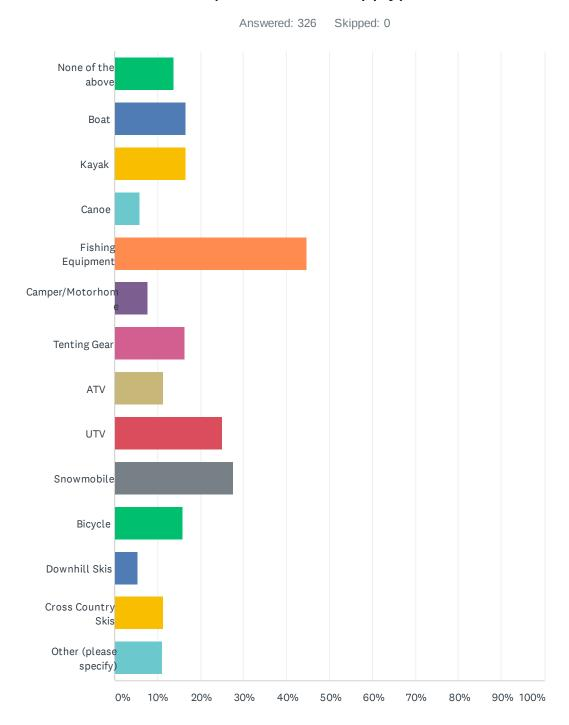
ANSWER CHOICES	RESPONSES	
\$0-\$25.	23.62%	77
\$26-\$75.	30.37%	99
\$76-\$125.	23.01%	75
\$126-\$200.	14.72%	48
\$201-\$300.	5.52%	18
\$300-\$400.	2.76%	9
More than \$400 per day.	0.00%	0
Total Respondents: 326		

Q34 What is your annual household income?



ANSWER CHOICES	RESPONSES	
Under \$15,000	2.45%	8
Between \$15,000 and \$29,999	3.68%	12
Between \$30,000 and \$49,999	13.80%	45
Between \$50,000 and \$74,999	21.17%	69
Between \$75,000 and \$99,999	19.94%	65
Between \$100,000 and \$150,000	22.09%	72
Over \$150,000	16.87%	55
Total Respondents: 326		

Q35 In the past 12 months, have you purchased any of the following? (check all that apply)

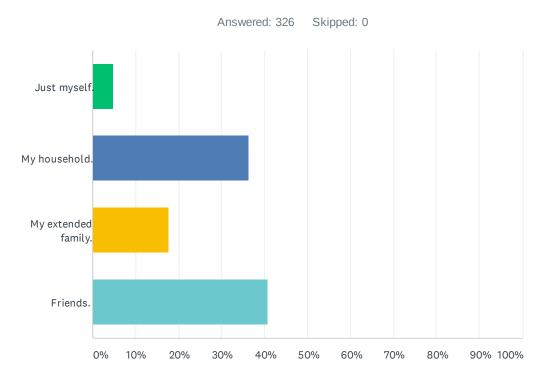


ANSWER CHOICES	RESPONSES	
None of the above	13.80%	45
Boat	16.56%	54
Kayak	16.56%	54
Canoe	5.83%	19
Fishing Equipment	44.79%	146
Camper/Motorhome	7.67%	25
Tenting Gear	16.26%	53
ATV	11.35%	37
UTV	25.15%	82
Snowmobile	27.61%	90
Bicycle	15.95%	52
Downhill Skis	5.52%	18
Cross Country Skis	11.35%	37
Other (please specify)	11.04%	36
Total Respondents: 326		

#	OTHER (PLEASE SPECIFY)	DATE
1	Hunting	4/8/2021 6:31 AM
2	Motorcycle	4/4/2021 5:02 PM
3	Snow shoes also would check all four on the following question but was not able to do so.	4/1/2021 9:10 AM
4	paddle board	3/31/2021 11:34 AM
5	clothing & accessories for my activities	3/30/2021 4:50 PM
6	Snowshoes	3/30/2021 4:31 PM
7	bicycle car rack	3/30/2021 11:20 AM
8	Snow shoes	3/29/2021 7:44 PM
9	as much ammo as I can whenever I can. And ski wax I guess.	3/29/2021 4:45 PM
10	Snowshoes	3/28/2021 11:59 AM
11	Tritoon	3/26/2021 9:48 AM
12	Snow shoes	3/25/2021 4:48 AM
13	Trail passes	3/24/2021 1:03 PM
14	Ebike	3/24/2021 6:25 AM
15	Snowshoes	3/23/2021 4:38 PM
16	PWC (thanks for being prejudiced against us like half of the population)	3/22/2021 2:19 PM
17	Snow shoes and hiking boots	3/18/2021 6:00 PM
18	snow shoes	3/18/2021 7:31 AM
19	Dual sport motorcycle	3/16/2021 1:10 PM

20	Ice fishing gear	3/16/2021 9:07 AM
21	accessory gear for camping and skiing	3/12/2021 11:34 AM
22	Why are you asking me this? My spending should not enter into my opinions on Iron County rec. Same thoughts for the past 2 questions!	3/8/2021 11:35 AM
23	motorcycles	3/8/2021 11:21 AM
24	Kite for kite skiing on the Gile	3/8/2021 8:23 AM
25	snowshoes	3/2/2021 8:08 PM
26	already own kayaks, skis, etc.	2/28/2021 5:06 PM
27	Pontoon boat	2/28/2021 10:40 AM
28	have them all	2/27/2021 2:00 PM
29	Snowshoes	2/27/2021 12:54 PM
30	Backpacking gear	2/27/2021 11:23 AM
31	Snowshoes	2/26/2021 8:08 PM
32	W	2/26/2021 11:17 AM
33	Jet ski	2/26/2021 7:59 AM
34	Ice fishing gear	2/25/2021 3:15 PM
35	Snow shoes	2/25/2021 12:23 PM
36	snowshoes	2/25/2021 11:36 AM

Q36 When Outdoor Recreating in Iron County, WI, who is with you? (check all that apply)



ANSWER CHOICES	RESPONSES	
Just myself.	4.91%	16
My household.	36.50%	119
My extended family.	17.79%	58
Friends.	40.80%	133
TOTAL		326

Q37 If you would like more information about Iron County, WI Outdoor Recreation, please provide your name and email or mailing address.

Answered: 107 Skipped: 219

ANSWER CHOICES	RESPONSES	
Name	93.46%	100
Company	0.00%	0
Address	83.18%	89
Address 2	0.00%	0
City/Town	85.05%	91
State/Province	87.85%	94
ZIP/Postal Code	85.05%	91
Country	0.00%	0
Email Address	92.52%	99
Phone Number	0.00%	0

#	NAME	DATE
1	NA	4/13/2021 2:51 PM
2	Gregory Loeser	4/8/2021 6:31 AM
3	Gary HOLEHOUSE	4/6/2021 5:26 PM
4	Scott	4/6/2021 5:18 PM
5	Robert Jackson	4/4/2021 5:02 PM
6	Betsy Wulff	4/1/2021 9:10 AM
7	Jeff Turchi	3/31/2021 5:08 PM
8	Chris Weber	3/31/2021 10:26 AM
9	David zuleger	3/30/2021 6:16 PM
10	Gail Ondresky	3/30/2021 4:31 PM
11	John Salomone	3/30/2021 10:40 AM
12	dean horbach	3/30/2021 10:00 AM
13	Chris Shaw	3/30/2021 9:20 AM
14	Neil Zevitz	3/30/2021 8:05 AM
15	Dan Nelson	3/29/2021 8:44 PM
16	Rosalie Richter	3/29/2021 4:11 PM
17	Paul Liss	3/29/2021 4:03 PM
18	Robert J Alexander	3/29/2021 10:49 AM
19	David Schmidt	3/28/2021 7:44 PM

21 Brianna Blucher 3/27/2021 8:40 AM 22 kalihleen simon 3/26/2021 9:48 AM 23 EARL HERMAN 3/25/2021 7:23 AM 24 Ken 3/24/2021 1:19 PM 25 Brad Schwarz 3/24/2021 6:67 PM 26 Chris Palmer 3/24/2021 1:40 PM 27 Dan Eger 3/24/2021 1:57 PM 28 Shane Kerneth 3/24/2021 1:57 AM 30 John Gauss 3/24/2021 1:57 AM 31 Emily Canelakes 3/24/2021 1:57 AM 31 Emily Canelakes 3/24/2021 1:53 AM 32 Kim Milner 3/24/2021 1:53 AM 33 Mark Munson 3/24/2021 1:35 AM 34 Kurt Gresser 3/24/2021 1:39 AM 35 David Uric 3/23/2021 3:37 PM 36 Tim Forcier 3/23/2021 3:37 PM 37 No 3/23/2021 3:37 PM 39 Bryan Swartz 3/23/2021 3:37 PM 40 Kim Koch 3/23/2021 3:49 PM 41 Les Bergoulst 3/23/2021 3:49 PM </th <th>20</th> <th>Randy Abramson</th> <th>3/28/2021 6:20 PM</th>	20	Randy Abramson	3/28/2021 6:20 PM
23 EARL HERMAN 3/25/2021 7.29 AM 24 Ken 3/24/2021 11:01 PM 25 Brad Schwarz 3/24/2021 5.40 PM 26 Chris Palmer 3/24/2021 5.40 PM 27 Dan Eger 3/24/2021 1.45 PM 28 Shane Kenneth 3/24/2021 1.157 AM 29 John Gauss 3/24/2021 1.153 AM 30 Keith Godfrey 3/24/2021 1.153 AM 31 Emily Centelakes 3/24/2021 1.153 AM 32 Kim Milner 3/24/2021 1.153 AM 34 Kim Kimer 3/24/2021 1.049 AM 34 Kim Kimer 3/24/2021 1.049 AM 34 Kim Kuri Gresser 3/24/2021 1.049 AM 35 David Urile 3/23/2021 6.32 PM 36 Tim Forcier 3/23/2021 6.32 PM 37 No 3/23/2021 6.32 PM 39 Bryan Swartz 3/23/2021 6.32 PM 40 Kim Koch 3/23/2021 6.32 PM 41 Les Bergquist 3/23/2021 6.32 PM 42 Danny Gardner 3/23/2021 1.12 P	21	Brianna Blucher	3/27/2021 8:40 AM
24 Ken 324/2021 1:01 PM 25 Brad Schwarz 324/2021 6:57 PM 26 Chris Patter 324/2021 1:40 PM 27 Dan Eger 324/2021 1:25 PM 28 Shane Kenneth 324/2021 1:25 PM 29 John Gauss 324/2021 1:25 AM 30 Keith Godfrey 324/2021 1:25 AM 31 Emily Canelakes 324/2021 1:25 AM 32 Kim Milner 324/2021 1:25 AM 33 Mark Munson 324/2021 1:25 AM 34 Kurd Gresser 324/2021 1:25 AM 34 Kurd Gresser 324/2021 1:25 AM 35 David Utrie 323/2021 6:32 PM 36 Tim Forcler 323/2021 2:37 PM 37 No 323/2021 2:37 PM 38 d 323/2021 2:37 PM 39 Bryan Swartz 323/2021 2:19 FM 40 Kim Koch 323/2021 2:19 FM 41 Les Bergquist 323/2021 2:19 FM 42 Danny Gardner 323/2021 2:19 FM 4	22	kathleen simon	3/26/2021 9:48 AM
25 Brad Schwarz 3/24/2021 5.40 PM 26 Chris Palmer 3/24/2021 1.40 PM 27 Dan Eger 3/24/2021 1.25 PM 28 Shane Kenneth 3/24/2021 1.15 PM 29 John Gauss 3/24/2021 1.15 AM 30 Keith Godfrey 3/24/2021 1.15 AM 31 Emily Canelakes 3/24/2021 1.15 AM 32 Kim Milner 3/24/2021 1.04 AM 33 Mark Munson 3/24/2021 1.04 AM 34 Kurt Gresser 3/24/2021 1.04 AM 36 David Utrie 3/23/2021 4.38 PM 36 Tim Forcier 3/23/2021 4.38 PM 37 No 3/23/2021 3.37 PM 38 d 3/23/2021 3.37 PM 39 Bryan Swartz 3/23/2021 3.27 PM 40 Kim Koch 3/23/2021 1.29 PM 41 Les Bergquist 3/23/2021 1.29 PM 42 Danny Garcher 3/23/2021 1.29 PM 43 Joshua Pfohl 3/23/2021 1.29 PM 45 Greg O'Connell 3/22/2021 6.54 AM	23	EARL HERMAN	3/25/2021 7:23 AM
26 Chris Palmer 3/24/2021 x45 PM 27 Dan Eger 3/24/2021 1x45 PM 28 Shane Kenneth 3/24/2021 1x50 PM 29 John Gauss 3/24/2021 1x50 AM 31 Emily Canelakes 3/24/2021 1x53 AM 31 Emily Canelakes 3/24/2021 1x53 AM 32 Kim Milner 3/24/2021 1x55 AM 33 Mark Munson 3/24/2021 1x57 AM 34 Kurt Gresser 3/24/2021 5x07 AM 35 David Urrie 3/23/2012 6x32 PM 36 Tim Forcier 3/23/2021 6x32 PM 37 No 3/23/2021 4x38 PM 38 d 3/23/2021 4x38 PM 39 Bryan Swartz 3/23/2021 2x19 PM 40 Kim Koch 3/23/2021 2x19 PM 41 Les Berguist 3/23/2021 2x19 PM 42 Danny Gardner 3/23/2021 1x32 PM 43 Joshua Pfohl 3/23/2021 1x32 PM 44 Joshua Pfohl 3/23/2021 2x34 PM 47 James Storck 3/22/2021 x33 PM	24	Ken	3/24/2021 11:01 PM
27 Dan Eger 3/24/2021 1:45 PM 28 Shane Kenneth 3/24/2021 1:50 PM 29 John Gauss 3/24/2021 1:57 AM 30 Keith Godfrey 3/24/2021 1:53 AM 31 Emily Canelakes 3/24/2021 1:35 AM 32 Kim Milner 3/24/2021 1:35 AM 33 Mark Munson 3/24/2021 1:04 9A AM 34 Kurt Gresser 3/24/2021 5:07 AM 35 David Utrie 3/23/2021 4:38 PM 36 Tim Forcier 3/23/2021 4:38 PM 37 No 3/23/2021 4:38 PM 38 d 3/23/2021 4:38 PM 39 Bryan Swartz 3/23/2021 2:10 PM 40 Kim Koch 3/23/2021 3:37 PM 41 Les Bergquist 3/23/2021 1:42 PM 42 Danny Gardner 3/23/2021 1:42 PM 43 Joshua Pfolh 3/23/2021 1:42 PM 44 Jacki cisewski 3/23/2021 1:42 PM 45 Greg O'Connell 3/22/2021 1:49 PM 46 James Storck 3/22/2021 1:49 PM </td <td>25</td> <td>Brad Schwarz</td> <td>3/24/2021 6:57 PM</td>	25	Brad Schwarz	3/24/2021 6:57 PM
28 Shane Kenneth 3/24/2021 12:50 PM 29 John Gauss 3/24/2021 11:57 AM 30 Keith Godfrey 3/24/2021 11:53 AM 31 Emily Canelakes 3/24/2021 11:53 AM 32 Kirn Milner 3/24/2021 11:35 AM 33 Mark Munson 3/24/2021 10:49 AM 34 Kurt Gresser 3/24/2021 5:07 AM 35 David Utrie 3/23/2021 6:32 PM 36 Tim Forcier 3/23/2021 4:38 PM 37 No 3/23/2021 3:37 PM 38 d 3/23/2021 2:16 PM 40 Kim Koch 3/23/2021 2:16 PM 41 Les Bergquist 3/23/2021 1:42 PM 42 Danny Gardner 3/23/2021 1:42 PM 43 Jacki cisewski 3/23/2021 1:42 PM 44 Jacki cisewski 3/23/2021 1:42 PM 45 Greg O'Connell 3/22/2021 8:04 AM 47 James Storck 3/22/2021 8:04 AM 48 Scott O'Sullivan 3/22/2021 6:54 AM 49 Mark Zietlow 3/22/	26	Chris Palmer	3/24/2021 5:40 PM
29 John Gauss 3/24/2021 11:57 AM 30 Keith Godfrey 3/24/2021 11:53 AM 31 Emily Canelakes 3/24/2021 11:53 AM 32 Kim Milner 3/24/2021 11:35 AM 33 Mark Munson 3/24/2021 10:49 AM 34 Kurt Gresser 3/24/2021 5:07 AM 35 David Utrie 3/23/2021 6:32 PM 36 Tim Forcier 3/23/2021 3:37 PM 37 No 3/23/2021 3:37 PM 38 d 3/23/2021 3:37 PM 39 Bryan Swartz 3/23/2021 2:10 PM 40 Kim Koch 3/23/2021 2:10 PM 41 Les Bergnuist 3/23/2021 1:42 PM 42 Danny Gardner 3/23/2021 1:32 PM 43 Joshua Pfohl 3/23/2021 1:32 PM 44 Jacki cisewski 3/23/2021 1:32 PM 45 Greg O'Connell 3/22/2021 6:34 AM 47 James Storck 3/22/2021 6:34 PM 49 Mark Ziellow 3/21/2021 3:27 PM 50 Rich Grady 3/21/2021 3:24 P	27	Dan Eger	3/24/2021 1:45 PM
30 Keith Godfrey 3/24/2021 11:53 AM 31 Emily Canelakes 3/24/2021 11:53 AM 32 Kim Miliner 3/24/2021 10:49 AM 33 Mark Munson 3/24/2021 5:07 AM 34 Kurt Gresser 3/24/2021 5:07 AM 35 David Utrie 3/23/2021 4:38 PM 36 Tim Forcier 3/23/2021 4:38 PM 37 No 3/23/2021 2:57 PM 38 d 3/23/2021 2:57 PM 39 Bryan Swartz 3/23/2021 2:10 PM 40 Kim Koch 3/23/2021 2:10 PM 41 Les Bergquist 3/23/2021 1:42 PM 42 Danny Gardner 3/23/2021 1:38 PM 43 Joshua Pfoli 3/23/2021 1:22 PM 44 jacki cisewski 3/23/2021 1:32 PM 45 Greg O'Connell 3/22/2021 2:19 PM 46 Jon Rill 3/22/2021 2:19 PM 47 James Storck 3/22/2021 6:4 AM 49 Mark Zietlow 3/22/2021 6:5 AM 49 Mark Zietlow 3/21/2021 3:2 PM <td>28</td> <td>Shane Kenneth</td> <td>3/24/2021 12:50 PM</td>	28	Shane Kenneth	3/24/2021 12:50 PM
31 Emily Canelakes 3/24/2021 11:53 AM 32 Kim Milner 3/24/2021 10:49 AM 33 Mark Munson 3/24/2021 10:49 AM 34 Kurt Gresser 3/24/2021 5:07 AM 35 David Utrie 3/23/2021 6:32 PM 36 Tim Forcier 3/23/2021 3:37 PM 37 No 3/23/2021 3:37 PM 38 d 3/23/2021 2:16 PM 39 Bryan Swartz 3/23/2021 2:10 PM 40 Kim Koch 3/23/2021 2:10 PM 41 Les Bergulist 3/23/2021 1:42 PM 42 Danny Gardner 3/23/2021 1:42 PM 43 Joshua Pfoli 3/23/2021 1:22 PM 44 jacki cisewski 3/23/2021 1:29 PM 45 Greg O'Connell 3/22/2021 2:19 PM 46 Jon Rill 3/22/2021 2:19 PM 47 James Storck 3/22/2021 2:49 PM 48 Scott Osullivan 3/22/2021 6:44 AM 49 Mark Zietlow 3/21/2021 3:27 PM 50 Rich Grady 3/21/2021 3:27 PM<	29	John Gauss	3/24/2021 11:57 AM
32 Kim Milner 3/24/2021 11:35 AM 33 Mark Munson 3/24/2021 10:49 AM 34 Kurt Gresser 3/24/2021 5:07 AM 35 David Utrie 3/23/2021 6:32 PM 36 Tim Forcier 3/23/2021 4:38 PM 37 No 3/23/2021 3:37 PM 38 d 3/23/2021 2:57 PM 39 Bryan Swartz 3/23/2021 2:16 PM 40 Kim Koch 3/23/2021 2:10 PM 41 Les Berguist 3/23/2021 1:42 PM 42 Danny Gardner 3/23/2021 1:38 PM 43 Joshua Pfohl 3/23/2021 1:22 PM 44 jacki cisewski 3/23/2021 1:22 PM 45 Greg O'Connell 3/22/2021 7:45 AM 46 James Storck 3/22/2021 7:45 AM 49 Mark Zietlow 3/22/2021 7:45 AM 49 Mark Zietlow 3/21/2021 7:39 PM 50 Rich Grady 3/21/2021 3:27 PM 51 Alexander Barnes 3/21/2021 1:43 PM 52 TONY LEWKOWSKI 3/21/2021 1:43 P	30	Keith Godfrey	3/24/2021 11:53 AM
33 Mark Munson 3/24/2021 10:49 AM 34 Kurt Gresser 3/24/2015:07 AM 35 David Urrie 3/23/2016:32 PM 36 Tim Forcier 3/23/2011:38 PM 37 No 3/23/2021:3:7 PM 38 d 3/23/2021:2:5 PM 39 Bryan Swartz 3/23/2021:1:6 PM 40 Kim Koch 3/23/2021:1:0 PM 41 Les Bergquist 3/23/2021:1:38 PM 42 Danny Gardner 3/23/2021:1:38 PM 43 Joshua Pfohl 3/23/2021:1:22 PM 44 jacki cisewski 3/23/2021:1:22 PM 45 Greg O'Connell 3/22/2021:1:39 PM 46 Jon Rill 3/22/2021:1:45 PM 47 James Stock 3/22/2021:7:45 AM 49 Mark Zietlow 3/21/2021:3:3 PM 50 Rich Grady 3/21/2021:3:2 PM 51 Alexander Barnes 3/21/2021:3:2 PM 52 TONY LEWKOWSKI 3/21/2021:43 PM 54 Robin Schoenbeck 3/21/2021:2:43 PM <td>31</td> <td>Emily Canelakes</td> <td>3/24/2021 11:53 AM</td>	31	Emily Canelakes	3/24/2021 11:53 AM
34 Kurt Gresser 3/24/2021 5:07 AM 35 David Utrie 3/23/2021 6:32 PM 36 Tim Forcier 3/23/2021 4:38 PM 37 No 3/23/2021 2:57 PM 38 d 3/23/2021 2:57 PM 39 Bryan Swartz 3/23/2021 2:10 PM 40 Kim Koch 3/23/2021 2:10 PM 41 Les Bergquist 3/23/2021 1:32 PM 42 Danny Gardner 3/23/2021 1:32 PM 43 Joshua Pfohl 3/23/2021 1:22 PM 44 jacki cisewski 3/22/2021 2:19 PM 45 Greg O'Connell 3/22/2021 2:19 PM 46 Jon Rill 3/22/2021 8:48 AM 47 James Storck 3/22/2021 7:45 AM 48 Scott OSullivan 3/22/2021 7:39 PM 50 Rich Grady 3/21/2021 3:32 PM 51 Alexander Barnes 3/21/2021 3:32 PM 52 TONY LEWKOWSKI 3/21/2021 1:43 PM 53 Tim schwab 3/21/2021 1:25 PM 54 Robin Schoenbeck 3/21/2021 1:2	32	Kim Milner	3/24/2021 11:35 AM
35 David Utrie 3/23/2021 6:32 PM 36 Tim Forcier 3/23/2021 4:38 PM 37 No 3/23/2021 3:37 PM 38 d 3/23/2021 2:57 PM 39 Bryan Swartz 3/23/2021 2:10 PM 40 Kim Koch 3/23/2021 1:42 PM 41 Les Bergquist 3/23/2021 1:38 PM 42 Danny Gardner 3/23/2021 1:38 PM 43 Joshua Pfohl 3/23/2021 1:22 PM 44 jacki cisewski 3/23/2021 1:22 PM 45 Greg O'Connell 3/22/2021 2:19 PM 46 Jon Rill 3/22/2021 2:19 PM 48 Scott OSullivan 3/22/2021 7:45 AM 49 Mark Zietlow 3/22/2021 6:54 AM 49 Mark Zietlow 3/21/2021 3:32 PM 50 Rich Grady 3/21/2021 3:32 PM 51 Alexander Barnes 3/21/2021 2:43 PM 52 TONY LEWKOWSKI 3/21/2021 1:43 PM 53 Tim schwab 3/21/2021 1:25 PM 54 Robin Schoenbeck 3/21/2021 1:2	33	Mark Munson	3/24/2021 10:49 AM
36 Tim Forcier 3/23/2021 4:38 PM 37 No 3/23/2021 3:37 PM 38 d 3/23/2021 2:57 PM 39 Bryan Swartz 3/23/2021 2:16 PM 40 Kim Koch 3/23/2021 2:10 PM 41 Les Berguist 3/23/2021 1:42 PM 42 Danny Gardner 3/23/2021 1:38 PM 43 Joshua Pfohl 3/23/2021 1:22 PM 44 Jacki cisewski 3/23/2021 2:19 PM 45 Greg O'Connell 3/22/2021 2:19 PM 46 Jonnel Storck 3/22/2021 7:45 AM 47 James Storck 3/22/2021 7:45 AM 49 Mark Zietlow 3/21/2021 7:39 PM 50 Rich Grady 3/21/2021 3:32 PM 51 Alexander Barnes 3/21/2021 3:32 PM 52 TONY LEWKOWSKI 3/21/2021 1:43 PM 53 Tim schwab 3/21/2021 1:43 PM 54 Robin Schoenbeck 3/21/2021 1:33 AM 55 Martha Pierpont 3/21/2021 1:33 AM 56 Eric Hallen 3/19/2021	34	Kurt Gresser	3/24/2021 5:07 AM
37 No 3/23/2021 3:37 PM 38 d 3/23/2021 2:57 PM 39 Bryan Swartz 3/23/2021 2:10 PM 40 Kim Koch 3/23/2021 2:10 PM 41 Les Bergquist 3/23/2021 1:42 PM 42 Danny Gardner 3/23/2021 1:22 PM 43 Joshua Pfohl 3/23/2021 1:22 PM 44 jacki cisewski 3/23/2021 2:19 PM 45 Greg O'Connell 3/22/2021 2:19 PM 46 Jon Rill 3/22/2021 3:48 AM 47 James Storck 3/22/2021 7:45 AM 48 Scott OSullivan 3/22/2021 7:45 AM 49 Mark Zietlow 3/21/2021 7:39 PM 50 Rich Grady 3/21/2021 3:32 PM 51 Alexander Barnes 3/21/2021 3:27 PM 52 TONY LEWKOWSKI 3/21/2021 1:43 PM 53 Tim schwab 3/21/2021 1:26 PM 54 Robin Schoenbeck 3/21/2021 1:25 PM 55 Martha Pierport 3/21/2021 1:33 AM 56 Eric Hallen 3/19/2021	35	David Utrie	3/23/2021 6:32 PM
38 d 3/23/2021 2:57 PM 39 Bryan Swartz 3/23/2021 2:16 PM 40 Kim Koch 3/23/2021 2:10 PM 41 Les Bergquist 3/23/2021 1:42 PM 42 Danny Gardner 3/23/2021 1:38 PM 43 Joshua Pfohl 3/23/2021 1:22 PM 44 jacki cisewski 3/23/2021 8:07 AM 45 Greg O'Connell 3/22/2021 2:19 PM 46 Jon Rill 3/22/2021 8:48 AM 47 James Storck 3/22/2021 7:45 AM 48 Scott OSullivan 3/22/2021 7:45 AM 49 Mark Zietlow 3/21/2021 7:39 PM 50 Rich Grady 3/21/2021 7:39 PM 51 Alexander Barnes 3/21/2021 3:27 PM 52 TONY LEWKOWSKI 3/21/2021 1:43 PM 53 Tim schwab 3/21/2021 1:26 PM 54 Robin Schoenbeck 3/21/2021 1:25 PM 55 Martha Pierport 3/21/2021 1:33 AM 56 Eric Hallen 3/19/2021 6:00 PM	36	Tim Forcier	3/23/2021 4:38 PM
39 Bryan Swartz 3/23/2021 2:16 PM 40 Kim Koch 3/23/2021 2:10 PM 41 Les Bergquist 3/23/2021 1:42 PM 42 Danny Gardner 3/23/2021 1:38 PM 43 Joshua Pfohl 3/23/2021 1:22 PM 44 jacki cisewski 3/23/2021 2:19 PM 45 Greg O'Connell 3/22/2021 2:19 PM 46 Jon Rill 3/22/2021 8:48 AM 47 James Storck 3/22/2021 7:45 AM 48 Scott O'Sullivan 3/22/2021 6:54 AM 49 Mark Zietlow 3/21/2021 7:39 PM 50 Rich Grady 3/21/2021 3:32 PM 51 Alexander Barnes 3/21/2021 3:27 PM 52 TONY LEWKOWSKI 3/21/2021 1:43 PM 53 Tim schwab 3/21/2021 1:43 PM 54 Robin Schoenbeck 3/21/2021 1:25 PM 55 Martha Pierpont 3/21/2021 1:23 AM 56 Eric Hallen 3/19/201 1:33 AM 57 Brenda Nelson 3/19/201 6:00 PM	37	No	3/23/2021 3:37 PM
40 Kim Koch 3/23/2021 2:10 PM 41 Les Bergquist 3/23/2021 1:42 PM 42 Danny Gardner 3/23/2021 1:38 PM 43 Joshua Pfohl 3/23/2021 1:22 PM 44 jacki cisewski 3/23/2021 8:07 AM 45 Greg O'Connell 3/22/2021 2:19 PM 46 Jon Rill 3/22/2021 8:48 AM 47 James Storck 3/22/2021 6:54 AM 48 Scott OSullivan 3/22/2021 7:45 AM 49 Mark Zietlow 3/21/2021 7:39 PM 50 Rich Grady 3/21/2021 3:32 PM 51 Alexander Barnes 3/21/2021 3:27 PM 52 TONY LEWKOWSKI 3/21/2021 2:43 PM 53 Tim schwab 3/21/2021 1:43 PM 54 Robin Schoenbeck 3/21/2021 1:25 PM 55 Martha Pierpont 3/21/2021 1:25 PM 56 Eric Hallen 3/18/2021 6:00 PM	38	d	3/23/2021 2:57 PM
41 Les Bergquist 3/23/2021 1:42 PM 42 Danny Gardner 3/23/2021 1:38 PM 43 Joshua Pfohl 3/23/2021 1:22 PM 44 jacki cisewski 3/23/2021 8:07 AM 45 Greg O'Connell 3/22/2021 2:19 PM 46 Jon Rill 3/22/2021 8:48 AM 47 James Storck 3/22/2021 7:45 AM 48 Scott OSullivan 3/22/2021 6:54 AM 49 Mark Zietlow 3/21/2021 7:39 PM 50 Rich Grady 3/21/2021 3:32 PM 51 Alexander Barnes 3/21/2021 3:27 PM 52 TONY LEWKOWSKI 3/21/2021 2:43 PM 53 Tim schwab 3/21/2021 1:43 PM 54 Robin Schoenbeck 3/21/2021 1:258 PM 55 Martha Pierpont 3/21/2021 1:258 PM 56 Eric Hallen 3/19/2021 1:33 AM 57 Brenda Nelson 3/18/2021 6:00 PM	39	Bryan Swartz	3/23/2021 2:16 PM
42 Danny Gardner 3/23/2021 1:38 PM 43 Joshua Pfohl 3/23/2021 1:22 PM 44 jacki cisewski 3/23/2021 8:07 AM 45 Greg O'Connell 3/22/2021 2:19 PM 46 Jon Rill 3/22/2021 8:48 AM 47 James Storck 3/22/2021 6:54 AM 48 Scott OSullivan 3/21/2021 7:45 AM 49 Mark Zietlow 3/21/2021 7:39 PM 50 Rich Grady 3/21/2021 3:32 PM 51 Alexander Barnes 3/21/2021 3:27 PM 52 TONY LEWKOWSKI 3/21/2021 2:43 PM 53 Tim schwab 3/21/2021 1:43 PM 54 Robin Schoenbeck 3/21/2021 1:26 PM 55 Martha Pierpont 3/21/2021 1:33 AM 56 Eric Hallen 3/19/2021 11:33 AM 57 Brenda Nelson 3/18/2021 6:00 PM	40	Kim Koch	3/23/2021 2:10 PM
43 Joshua Pfohl 3/23/2021 1:22 PM 44 jacki cisewski 3/23/2021 8:07 AM 45 Greg O'Connell 3/22/2021 2:19 PM 46 Jon Rill 3/22/2021 8:48 AM 47 James Storck 3/22/2021 7:45 AM 48 Scott OSullivan 3/22/2021 6:54 AM 49 Mark Zietlow 3/21/2021 7:39 PM 50 Rich Grady 3/21/2021 3:32 PM 51 Alexander Barnes 3/21/2021 3:27 PM 52 TONY LEWKOWSKI 3/21/2021 2:43 PM 53 Tim schwab 3/21/2021 1:43 PM 54 Robin Schoenbeck 3/21/2021 1:26 PM 55 Martha Pierpont 3/21/2021 1:33 AM 56 Eric Hallen 3/19/2021 11:33 AM 57 Brenda Nelson 3/18/2021 6:00 PM	41	Les Bergquist	3/23/2021 1:42 PM
44 jacki cisewski 3/23/2021 8:07 AM 45 Greg O'Connell 3/22/2021 2:19 PM 46 Jon Rill 3/22/2021 8:48 AM 47 James Storck 3/22/2021 7:45 AM 48 Scott OSullivan 3/22/2021 6:54 AM 49 Mark Zietlow 3/21/2021 7:39 PM 50 Rich Grady 3/21/2021 3:32 PM 51 Alexander Barnes 3/21/2021 3:27 PM 52 TONY LEWKOWSKI 3/21/2021 2:43 PM 53 Tim schwab 3/21/2021 1:43 PM 54 Robin Schoenbeck 3/21/2021 1:26 PM 55 Martha Pierpont 3/21/2021 1:258 PM 56 Eric Hallen 3/19/2021 11:33 AM 57 Brenda Nelson 3/18/2021 6:00 PM	42	Danny Gardner	3/23/2021 1:38 PM
45 Greg O'Connell 3/22/2021 2:19 PM 46 Jon Rill 3/22/2021 8:48 AM 47 James Storck 3/22/2021 7:45 AM 48 Scott OSullivan 3/22/2021 6:54 AM 49 Mark Zietlow 3/21/2021 7:39 PM 50 Rich Grady 3/21/2021 3:32 PM 51 Alexander Barnes 3/21/2021 3:27 PM 52 TONY LEWKOWSKI 3/21/2021 2:43 PM 53 Tim schwab 3/21/2021 1:43 PM 54 Robin Schoenbeck 3/21/2021 1:258 PM 55 Martha Pierpont 3/21/2021 12:58 PM 56 Eric Hallen 3/19/2021 11:33 AM 57 Brenda Nelson 3/18/2021 6:00 PM	43	Joshua Pfohl	3/23/2021 1:22 PM
46 Jon Rill 3/22/2021 8:48 AM 47 James Storck 3/22/2021 7:45 AM 48 Scott OSullivan 3/22/2021 6:54 AM 49 Mark Zietlow 3/21/2021 7:39 PM 50 Rich Grady 3/21/2021 3:32 PM 51 Alexander Barnes 3/21/2021 3:27 PM 52 TONY LEWKOWSKI 3/21/2021 2:43 PM 53 Tim schwab 3/21/2021 1:43 PM 54 Robin Schoenbeck 3/21/2021 1:26 PM 55 Martha Pierpont 3/21/2021 1:258 PM 56 Eric Hallen 3/19/2021 11:33 AM 57 Brenda Nelson 3/18/2021 6:00 PM	44	jacki cisewski	3/23/2021 8:07 AM
47 James Storck 3/22/2021 7:45 AM 48 Scott OSullivan 3/22/2021 6:54 AM 49 Mark Zietlow 3/21/2021 7:39 PM 50 Rich Grady 3/21/2021 3:32 PM 51 Alexander Barnes 3/21/2021 3:27 PM 52 TONY LEWKOWSKI 3/21/2021 2:43 PM 53 Tim schwab 3/21/2021 1:43 PM 54 Robin Schoenbeck 3/21/2021 1:26 PM 55 Martha Pierpont 3/21/2021 12:58 PM 56 Eric Hallen 3/19/2021 11:33 AM 57 Brenda Nelson 3/18/2021 6:00 PM	45	Greg O'Connell	3/22/2021 2:19 PM
48 Scott OSullivan 3/22/2021 6:54 AM 49 Mark Zietlow 3/21/2021 7:39 PM 50 Rich Grady 3/21/2021 3:32 PM 51 Alexander Barnes 3/21/2021 3:27 PM 52 TONY LEWKOWSKI 3/21/2021 2:43 PM 53 Tim schwab 3/21/2021 1:43 PM 54 Robin Schoenbeck 3/21/2021 1:26 PM 55 Martha Pierpont 3/21/2021 12:58 PM 56 Eric Hallen 3/19/2021 11:33 AM 57 Brenda Nelson 3/18/2021 6:00 PM	46	Jon Rill	3/22/2021 8:48 AM
49 Mark Zietlow 3/21/2021 7:39 PM 50 Rich Grady 3/21/2021 3:32 PM 51 Alexander Barnes 3/21/2021 3:27 PM 52 TONY LEWKOWSKI 3/21/2021 2:43 PM 53 Tim schwab 3/21/2021 1:43 PM 54 Robin Schoenbeck 3/21/2021 1:26 PM 55 Martha Pierpont 3/21/2021 12:58 PM 56 Eric Hallen 3/19/2021 11:33 AM 57 Brenda Nelson 3/18/2021 6:00 PM	47	James Storck	3/22/2021 7:45 AM
50 Rich Grady 3/21/2021 3:32 PM 51 Alexander Barnes 3/21/2021 3:27 PM 52 TONY LEWKOWSKI 3/21/2021 2:43 PM 53 Tim schwab 3/21/2021 1:43 PM 54 Robin Schoenbeck 3/21/2021 1:26 PM 55 Martha Pierpont 3/21/2021 12:58 PM 56 Eric Hallen 3/19/2021 11:33 AM 57 Brenda Nelson 3/18/2021 6:00 PM	48	Scott OSullivan	3/22/2021 6:54 AM
51 Alexander Barnes 3/21/2021 3:27 PM 52 TONY LEWKOWSKI 3/21/2021 2:43 PM 53 Tim schwab 3/21/2021 1:43 PM 54 Robin Schoenbeck 3/21/2021 1:26 PM 55 Martha Pierpont 3/21/2021 12:58 PM 56 Eric Hallen 3/19/2021 11:33 AM 57 Brenda Nelson 3/18/2021 6:00 PM	49	Mark Zietlow	3/21/2021 7:39 PM
52 TONY LEWKOWSKI 3/21/2021 2:43 PM 53 Tim schwab 3/21/2021 1:43 PM 54 Robin Schoenbeck 3/21/2021 1:26 PM 55 Martha Pierpont 3/21/2021 12:58 PM 56 Eric Hallen 3/19/2021 11:33 AM 57 Brenda Nelson 3/18/2021 6:00 PM	50	Rich Grady	3/21/2021 3:32 PM
53 Tim schwab 3/21/2021 1:43 PM 54 Robin Schoenbeck 3/21/2021 1:26 PM 55 Martha Pierpont 3/21/2021 12:58 PM 56 Eric Hallen 3/19/2021 11:33 AM 57 Brenda Nelson 3/18/2021 6:00 PM	51	Alexander Barnes	3/21/2021 3:27 PM
54 Robin Schoenbeck 3/21/2021 1:26 PM 55 Martha Pierpont 3/21/2021 12:58 PM 56 Eric Hallen 3/19/2021 11:33 AM 57 Brenda Nelson 3/18/2021 6:00 PM	52	TONY LEWKOWSKI	3/21/2021 2:43 PM
55 Martha Pierpont 3/21/2021 12:58 PM 56 Eric Hallen 3/19/2021 11:33 AM 57 Brenda Nelson 3/18/2021 6:00 PM	53	Tim schwab	3/21/2021 1:43 PM
56 Eric Hallen 3/19/2021 11:33 AM 57 Brenda Nelson 3/18/2021 6:00 PM	54	Robin Schoenbeck	3/21/2021 1:26 PM
57 Brenda Nelson 3/18/2021 6:00 PM	55	Martha Pierpont	3/21/2021 12:58 PM
	56	Eric Hallen	3/19/2021 11:33 AM
58 Scott Yahle 3/18/2021 7:31 AM	57	Brenda Nelson	3/18/2021 6:00 PM
	58	Scott Yahle	3/18/2021 7:31 AM

59	Kelly Martinko	3/17/2021 8:21 PM
60	Chris McMurray	3/16/2021 10:55 AM
61	Steve Woloszyk	3/16/2021 10:54 AM
62	Rick Stanley	3/16/2021 8:12 AM
63	joanne wagge	3/13/2021 7:47 AM
64	Melissa S. Barnhart	3/9/2021 7:09 PM
65	Diane Daulton	3/8/2021 11:35 AM
66	Mae Moderson	3/8/2021 11:08 AM
67	Brianne Lehrkamp	3/8/2021 9:17 AM
68	Pat Kangas	3/8/2021 9:13 AM
69	Jonathon Rulseh	3/8/2021 8:23 AM
70	Jeff Wiley	3/8/2021 7:52 AM
71	Peter Nordgren	3/7/2021 12:32 PM
72	Steven Kopf	3/6/2021 7:04 AM
73	Dave Mathson	3/4/2021 2:21 PM
74	Nick MacDonald	3/4/2021 12:42 PM
75	Denise Schmitz-Enking	3/2/2021 8:08 PM
76	joseph pinardi	3/2/2021 10:34 AM
77	Peter Johnson	3/2/2021 8:55 AM
78	Britt Tucker	2/28/2021 2:58 PM
79	Cathy Techtmann	2/28/2021 10:40 AM
80	Darin Hauswirth	2/28/2021 9:57 AM
81	Shellie Graden	2/28/2021 9:53 AM
82	Randall K Payne	2/27/2021 3:22 PM
83	Steven Elmore	2/27/2021 11:07 AM
84	Philip Lutgen	2/27/2021 10:24 AM
85	Emily Stoddard	2/26/2021 8:08 PM
86	Q	2/26/2021 11:50 AM
87	James S Guild	2/26/2021 11:25 AM
88	Gaetano Salvo	2/26/2021 11:17 AM
89	Borg isaksen	2/26/2021 6:59 AM
90	Sue Schroeder	2/25/2021 8:32 PM
91	Dan Funk	2/25/2021 7:45 PM
92	Diane OKrongly	2/25/2021 6:40 PM
93	Joseph R Hora	2/25/2021 6:39 PM
94	Dave Schank	2/25/2021 5:23 PM
95	Robert kurth	2/25/2021 4:43 PM
96	CHRISTINE HUCKER	2/25/2021 3:15 PM
97	SEAN M FARNEY	2/25/2021 1:15 PM

98	Joel Talarcz	2/25/2021 12:55 PM
99	Kelly Klein	2/25/2021 11:46 AM
100	Robert	2/25/2021 11:40 AM
#	COMPANY	DATE
	There are no responses.	
#	ADDRESS	DATE
1	NA	4/13/2021 2:51 PM
2	N7982 County Road J	4/8/2021 6:31 AM
3	S38W22275 Arlo Dr.	4/6/2021 5:26 PM
4	Santini	4/6/2021 5:18 PM
5	509 2nd Ave N	4/4/2021 5:02 PM
6	926 25th st	3/31/2021 5:08 PM
7	1713 n 5th street	3/31/2021 10:26 AM
8	N 4574 Mall Lane	3/30/2021 6:16 PM
9	4792W Camp Nokomis Rd	3/30/2021 4:31 PM
10	4440 Lilly Rd	3/30/2021 10:40 AM
11	619 shady lane ne	3/30/2021 10:00 AM
12	6657 winding way	3/30/2021 9:20 AM
13	P.O. Box 582	3/30/2021 8:05 AM
14	408 6th Ave N	3/29/2021 8:44 PM
15	PO box 371	3/29/2021 4:11 PM
16	8510 E Bues Point Rd	3/29/2021 4:03 PM
17	11808N Alpine Dr	3/29/2021 10:49 AM
18	Po Box 97	3/28/2021 7:44 PM
19	N9047 S Davis Rd	3/28/2021 6:20 PM
20	5322 n Lakeview Rd Apt a8	3/27/2021 8:40 AM
21	1100 Dover Court	3/26/2021 9:48 AM
22	320 Reed St	3/25/2021 7:23 AM
23	509 Walworth St	3/24/2021 6:57 PM
24	2304 MI-KEVINCE TRAIL	3/24/2021 5:40 PM
25	W3810 County Rd J	3/24/2021 1:45 PM
26	89281 County Rd F	3/24/2021 12:50 PM
27	4709 Grand View Dr	3/24/2021 11:57 AM
28	1727N Boot Lake Rd	3/24/2021 11:53 AM
29	26700 W Woodland Ave	3/24/2021 11:53 AM
30	W367N5646 Mohawk Ridge	3/24/2021 11:35 AM
31	N117 w15550 Williams dr	3/24/2021 10:49 AM
32	6040 Kristof Rd	3/24/2021 5:07 AM
33	319 Farwell	3/23/2021 6:32 PM

34	2558 Tournament Players Court S	3/23/2021 4:38 PM
35	6113w Center Dr	3/23/2021 2:16 PM
36	4240 N Northbrook Ct	3/23/2021 2:10 PM
37	6506 Deerwood Drive	3/23/2021 1:42 PM
38	1401 fox ridge rd	3/23/2021 1:22 PM
39	5244 pioneer road	3/23/2021 8:07 AM
40	20770 W. Cleveland Ave	3/22/2021 2:19 PM
41	250 Buckingham dr	3/22/2021 8:48 AM
42	2046W Beaver Rd	3/22/2021 7:45 AM
43	329 S Stone Ridge Dr	3/22/2021 6:54 AM
44	W8122 creek rd	3/21/2021 3:32 PM
45	720 w fisher lake rd	3/21/2021 3:27 PM
46	P.O. BOX 233`	3/21/2021 2:43 PM
47	11545 n maki rd	3/21/2021 1:43 PM
48	5548N Arrowhead Dr	3/21/2021 1:26 PM
49	5216N Lake Tahoe Dr	3/21/2021 12:58 PM
50	605 218th st	3/19/2021 11:33 AM
51	761 W Lori Ann Lane	3/18/2021 6:00 PM
52	6719 Whiteside St	3/18/2021 7:31 AM
53	PO Box 204	3/17/2021 8:21 PM
54	PO225	3/16/2021 10:55 AM
55	1916 Kingston Lane	3/16/2021 8:12 AM
56	134 winding trl	3/13/2021 7:47 AM
57	408 W. Ridge Street	3/9/2021 7:09 PM
58	14353N STATE HWY 169	3/8/2021 11:35 AM
59	5905W Range View Dr.	3/8/2021 11:08 AM
60	13624N STATE HIGHWAY 169, Apt, suite, floor, etc.	3/8/2021 9:17 AM
61	127 Iron Lane	3/8/2021 9:13 AM
62	145 East Coolidge Ave	3/8/2021 8:23 AM
63	407 Woodruff Crossing	3/8/2021 7:52 AM
64	22140 Old Highway 13	3/7/2021 12:32 PM
65	224 E Coolidge Ave	3/6/2021 7:04 AM
66	1583 Chadwick Dr	3/4/2021 12:42 PM
67	11336N Center Drive	3/2/2021 8:08 PM
68	406 MAPLE ST 406 Maple St	3/2/2021 10:34 AM
69	108 Acacia Lane	3/2/2021 8:55 AM
70	13740 North County Road D	2/28/2021 2:58 PM
71	629 Whiteside St	2/28/2021 10:40 AM
72	10690 q98th St	2/28/2021 9:57 AM

73	205 Potter Street	2/27/2021 11:07 AM
74	2119W Carls Park Rd	2/27/2021 10:24 AM
75	8327W HENDRICKSON RD	2/26/2021 8:08 PM
76	5768N County Road H	2/26/2021 11:25 AM
77	2138 Carlas Way	2/26/2021 11:17 AM
78	P.O. Box 129	2/26/2021 6:59 AM
79	1005 Margaret St	2/25/2021 8:32 PM
80	286 n fairview	2/25/2021 7:45 PM
81	4522N JOHN DUL RD	2/25/2021 6:40 PM
82	19247 Puritan Dr	2/25/2021 6:39 PM
83	692 t ave	2/25/2021 5:23 PM
84	4400 markgraff	2/25/2021 4:43 PM
85	30114 52nd Street	2/25/2021 3:15 PM
86	W328S8845 S Oak Tree Dr	2/25/2021 1:15 PM
87	6289 Green Valley Rd	2/25/2021 12:55 PM
88	8032 N Flandrena Rd	2/25/2021 11:46 AM
89	Stuhr	2/25/2021 11:40 AM
#	ADDRESS 2	DATE
	There are no responses.	
#	CITY/TOWN	DATE
1	NA	4/13/2021 2:51 PM
2	Iola	4/8/2021 6:31 AM
3	Waukesha	4/6/2021 5:26 PM
4	Hurley	4/6/2021 5:18 PM
5	Hurley	4/4/2021 5:02 PM
6	Peru	3/31/2021 5:08 PM
7	Sheboygan	3/31/2021 10:26 AM
8	Medford	3/30/2021 6:16 PM
9	Mercer	3/30/2021 4:31 PM
10	Brookfield	3/30/2021 10:40 AM
11	outing	3/30/2021 10:00 AM
12	Deforest	3/30/2021 9:20 AM
13	Mercer	3/30/2021 8:05 AM
14	Hurley	3/29/2021 8:44 PM
15	Mercer	3/29/2021 4:11 PM
16	Baileys Harbor	3/29/2021 4:03 PM
10		
17	Upson	3/29/2021 10:49 AM
	Upson SHAWANO	3/29/2021 10:49 AM 3/28/2021 7:44 PM

20	Mercer	3/27/2021 8:40 AM
21	waunakee	3/26/2021 9:48 AM
22	Pecatonica	3/25/2021 7:23 AM
23	Genoa City	3/24/2021 6:57 PM
24	BELVIDERE	3/24/2021 5:40 PM
25	Montello	3/24/2021 1:45 PM
26	Butternut	3/24/2021 12:50 PM
27	Eagle River	3/24/2021 11:57 AM
28	Springstead	3/24/2021 11:53 AM
29	Antioch	3/24/2021 11:53 AM
30	Oconomowoc	3/24/2021 11:35 AM
31	Germantown	3/24/2021 10:49 AM
32	Hatley	3/24/2021 5:07 AM
33	Beaver Dam	3/23/2021 6:32 PM
34	Blaine	3/23/2021 4:38 PM
35	Hurley	3/23/2021 2:16 PM
36	Peoria	3/23/2021 2:10 PM
37	Crystal Lake	3/23/2021 1:42 PM
38	Eldridge	3/23/2021 1:22 PM
39	stevens point	3/23/2021 8:07 AM
40	New Berlin	3/22/2021 2:19 PM
41	Grayslake	3/22/2021 8:48 AM
42	Mercer	3/22/2021 7:45 AM
43	Lake Geneva	3/22/2021 6:54 AM
44	Delavan	3/21/2021 3:32 PM
45	Mercer	3/21/2021 3:27 PM
46	MERCER	3/21/2021 2:43 PM
47	Hurley	3/21/2021 1:43 PM
48	MERCER	3/21/2021 1:26 PM
49	Mercer	3/21/2021 12:58 PM
50	Osceola	3/19/2021 11:33 AM
51	Mercer	3/18/2021 6:00 PM
52	Pence	3/18/2021 7:31 AM
53	Mercer	3/17/2021 8:21 PM
54	Manitowish Waters	3/16/2021 10:55 AM
55	Montello	3/16/2021 10:54 AM
56	Schaumburg	3/16/2021 8:12 AM
57	diamond	3/13/2021 7:47 AM
58	Yorkville	3/9/2021 7:09 PM

59	SAXON	3/8/2021 11:35 AM
60	Hurley	3/8/2021 11:08 AM
61	SAXON	3/8/2021 9:17 AM
62	Montreal	3/8/2021 9:13 AM
63	IRONWOOD	3/8/2021 8:23 AM
64	Woodstock	3/8/2021 7:52 AM
65	Cornucopia	3/7/2021 12:32 PM
66	Ironwood	3/6/2021 7:04 AM
67	Arbor Vitae	3/4/2021 12:42 PM
68	Hurley	3/2/2021 8:08 PM
69	Hurley	3/2/2021 10:34 AM
70	Monona	3/2/2021 8:55 AM
71	Hurley	2/28/2021 2:58 PM
72	Pence	2/28/2021 10:40 AM
73	Sperry	2/28/2021 9:57 AM
74	Mercer	2/27/2021 2:00 PM
75	Madison	2/27/2021 11:07 AM
76	Mercer	2/27/2021 10:24 AM
77	SAXON	2/26/2021 8:08 PM
78	MERCER	2/26/2021 11:25 AM
79	Mount pleasant	2/26/2021 11:17 AM
80	Brule	2/26/2021 6:59 AM
81	Ironwood	2/25/2021 8:32 PM
82	North Prairie	2/25/2021 7:45 PM
83	MERCER	2/25/2021 6:40 PM
84	Mokena	2/25/2021 6:39 PM
85	Boone	2/25/2021 5:23 PM
86	Fall creek	2/25/2021 4:43 PM
87	Salem	2/25/2021 3:15 PM
88	MUKWONAGO	2/25/2021 1:15 PM
89	Neenah	2/25/2021 12:55 PM
90	Hurley	2/25/2021 11:46 AM
91	Ashland	2/25/2021 11:40 AM
#	STATE/PROVINCE	DATE
1	WI	4/13/2021 2:51 PM
2	WI	4/8/2021 6:31 AM
3	WI	4/6/2021 5:26 PM
4	WI	4/6/2021 5:18 PM
5	WI	4/4/2021 5:02 PM

6	IL .	3/31/2021 5:08 PM
7	WI	3/31/2021 10:26 AM
3	WI	3/31/2021 8:28 AM
9	WI	3/30/2021 6:16 PM
10	WI	3/30/2021 4:31 PM
11	WI	3/30/2021 10:40 AM
12	MN	3/30/2021 10:00 AM
13	WI	3/30/2021 9:20 AM
14	WI	3/30/2021 8:05 AM
15	WI	3/29/2021 8:44 PM
16	WI	3/29/2021 4:11 PM
17	WI	3/29/2021 4:03 PM
18	WI	3/29/2021 10:49 AM
19	WI	3/28/2021 7:44 PM
20	MI	3/28/2021 6:20 PM
21	WI	3/27/2021 8:40 AM
22	WI	3/26/2021 9:48 AM
23	IL	3/25/2021 7:23 AM
24	WI	3/24/2021 6:57 PM
25	IL	3/24/2021 5:40 PM
26	WI	3/24/2021 1:45 PM
27	WI	3/24/2021 12:50 PM
28	WI	3/24/2021 11:57 AM
29	WI	3/24/2021 11:53 AM
30	IL	3/24/2021 11:53 AM
31	WI	3/24/2021 11:35 AM
32	WI	3/24/2021 10:49 AM
33	WI	3/24/2021 5:07 AM
34	WI	3/23/2021 6:32 PM
35	MN	3/23/2021 4:38 PM
36	WI	3/23/2021 2:16 PM
37	IL	3/23/2021 2:10 PM
38	IL	3/23/2021 1:42 PM
39	IA	3/23/2021 1:22 PM
40	WI	3/23/2021 8:07 AM
41	WI	3/22/2021 2:19 PM
42	IL	3/22/2021 8:48 AM
43	WI	3/22/2021 7:45 AM

4.6	MA.	0/00/0004 6:54 444
44	WI	3/22/2021 6:54 AM
45	WI	3/21/2021 3:32 PM
46	WI	3/21/2021 3:27 PM
47	WI	3/21/2021 2:43 PM
48	WI	3/21/2021 1:43 PM
49	WI	3/21/2021 1:26 PM
50	WI	3/21/2021 12:58 PM
51	WI	3/19/2021 11:33 AM
52	WI	3/18/2021 6:00 PM
53	WI	3/18/2021 7:31 AM
54	WI	3/17/2021 8:21 PM
55	WI	3/16/2021 10:55 AM
56	WI	3/16/2021 10:54 AM
57	IL	3/16/2021 8:12 AM
58	IL	3/13/2021 7:47 AM
59	IL	3/9/2021 7:09 PM
60	WI	3/8/2021 11:35 AM
61	WI	3/8/2021 11:08 AM
62	WI	3/8/2021 9:17 AM
63	WI	3/8/2021 9:13 AM
64	MI	3/8/2021 8:23 AM
65	GA	3/8/2021 7:52 AM
66	WI	3/7/2021 12:32 PM
67	MI	3/6/2021 7:04 AM
68	WI	3/4/2021 12:42 PM
69	WI	3/2/2021 8:08 PM
70	WI	3/2/2021 10:34 AM
71	WI	3/2/2021 8:55 AM
72	WI	2/28/2021 2:58 PM
73	WI	2/28/2021 10:40 AM
74	IA	2/28/2021 9:57 AM
75	WI	2/27/2021 3:22 PM
76	WI	2/27/2021 2:00 PM
77	WI	2/27/2021 11:07 AM
78	WI	2/27/2021 10:24 AM
79	WI	2/26/2021 8:08 PM
80	WI	2/26/2021 2:40 PM
81	WI	2/26/2021 11:25 AM
82	WI	2/26/2021 11:17 AM

83	WI	2/26/2021 6:59 AM
84	MI	2/25/2021 8:32 PM
85	WI	2/25/2021 7:45 PM
86	WI	2/25/2021 6:40 PM
87	IL	2/25/2021 6:39 PM
88	IA	2/25/2021 5:23 PM
89	WI	2/25/2021 4:43 PM
90	WI	2/25/2021 3:15 PM
91	WI	2/25/2021 1:15 PM
92	WI	2/25/2021 12:55 PM
93	WI	2/25/2021 11:46 AM
94	WI	2/25/2021 11:40 AM
#	ZIP/POSTAL CODE	DATE
1	NA	4/13/2021 2:51 PM
2	54945	4/8/2021 6:31 AM
3	53189	4/6/2021 5:26 PM
4	54533	4/6/2021 5:18 PM
5	54534	4/4/2021 5:02 PM
6	61354	3/31/2021 5:08 PM
7	53081	3/31/2021 10:26 AM
8	54451	3/30/2021 6:16 PM
9	54547	3/30/2021 4:31 PM
10	53005	3/30/2021 10:40 AM
11	56662	3/30/2021 10:00 AM
12	53532	3/30/2021 9:20 AM
13	54547	3/30/2021 8:05 AM
14	54534	3/29/2021 8:44 PM
15	54547	3/29/2021 4:11 PM
16	54202	3/29/2021 4:03 PM
17	54565-9226	3/29/2021 10:49 AM
18	54166	3/28/2021 7:44 PM
19	49938	3/28/2021 6:20 PM
20	54547	3/27/2021 8:40 AM
21	53597	3/26/2021 9:48 AM
22	61063	3/25/2021 7:23 AM
23	53128	3/24/2021 6:57 PM
24	61008	3/24/2021 5:40 PM
25	53949	3/24/2021 1:45 PM
26	54514	3/24/2021 12:50 PM

0.7	E4504	0/04/0004 44 55
27	54521	3/24/2021 11:57 AM
28	54552	3/24/2021 11:53 AM
29	60002	3/24/2021 11:53 AM
30	53066	3/24/2021 11:35 AM
31	53022	3/24/2021 10:49 AM
32	54440	3/24/2021 5:07 AM
33	53916	3/23/2021 6:32 PM
34	55449	3/23/2021 4:38 PM
35	54534	3/23/2021 2:16 PM
36	61614	3/23/2021 2:10 PM
37	60012 1724	3/23/2021 1:42 PM
38	52748	3/23/2021 1:22 PM
39	54482	3/23/2021 8:07 AM
40	53146	3/22/2021 2:19 PM
41	60030	3/22/2021 8:48 AM
42	54547	3/22/2021 7:45 AM
43	53147	3/22/2021 6:54 AM
44	53114	3/21/2021 3:32 PM
45	54547	3/21/2021 3:27 PM
46	54547	3/21/2021 2:43 PM
47	54534	3/21/2021 1:43 PM
48	54547	3/21/2021 1:26 PM
49	54547	3/21/2021 12:58 PM
50	54020	3/19/2021 11:33 AM
51	54547	3/18/2021 6:00 PM
52	54550	3/18/2021 7:31 AM
53	54547	3/17/2021 8:21 PM
54	54545	3/16/2021 10:55 AM
55	53949	3/16/2021 10:54 AM
56	60193	3/16/2021 8:12 AM
57	60416	3/13/2021 7:47 AM
58	60560	3/9/2021 7:09 PM
59	54559	3/8/2021 11:35 AM
60	54534	3/8/2021 11:08 AM
61	54559	3/8/2021 9:17 AM
62	54550	3/8/2021 9:13 AM
63	49938	3/8/2021 8:23 AM
64	30189	3/8/2021 7:52 AM
65	54827	3/7/2021 12:32 PM

66	49938	3/6/2021 7:04 AM
67	54531	3/4/2021 12:42 PM
68	54534	3/2/2021 8:08 PM
69	54534	3/2/2021 10:34 AM
70	53716	3/2/2021 8:55 AM
71	54534	2/28/2021 2:58 PM
72	54550	2/28/2021 10:40 AM
73	52650	2/28/2021 9:57 AM
74	54547	2/27/2021 2:00 PM
75	53715	2/27/2021 11:07 AM
76	54547	2/27/2021 10:24 AM
77	54559	2/26/2021 8:08 PM
78	54547	2/26/2021 11:25 AM
79	53406	2/26/2021 11:17 AM
80	54820	2/26/2021 6:59 AM
81	49938	2/25/2021 8:32 PM
82	53153	2/25/2021 7:45 PM
83	54547	2/25/2021 6:40 PM
84	60448	2/25/2021 6:39 PM
85	50036	2/25/2021 5:23 PM
86	54742	2/25/2021 4:43 PM
87	53168	2/25/2021 3:15 PM
88	53149	2/25/2021 1:15 PM
89	54956	2/25/2021 12:55 PM
90	54534	2/25/2021 11:46 AM
91	54806	2/25/2021 11:40 AM
#	COUNTRY	DATE
	There are no responses.	
#	EMAIL ADDRESS	DATE
1	nA	4/13/2021 2:51 PM
2	gregl_54945@yahoo.com	4/8/2021 6:31 AM
3	hh@wi.rr.com	4/6/2021 5:26 PM
4	titoshel@gmail.com	4/6/2021 5:18 PM
5	donivano@yahoo.com	4/4/2021 5:02 PM
6	betsywulff@yahoo.com	4/1/2021 9:10 AM
7	turchi80@sbcglobal.net	3/31/2021 5:08 PM
8	Mtwmilkman@gmail.com	3/31/2021 10:26 AM
9	zulegers@live.com	3/30/2021 6:16 PM
10	ondreskyge@gmail.com	3/30/2021 4:31 PM

11	john.salomone@outlook.com	3/30/2021 10:40 AM
12	jnj@brainerd.net	3/30/2021 10:00 AM
13	wisupra@gmail.com	3/30/2021 9:20 AM
14	nhzviazra@aol.com	3/30/2021 8:05 AM
15	daniel.nelson09@gmail.com	3/29/2021 8:44 PM
16	Rosalie.Richter@wisconsin.gov	3/29/2021 4:11 PM
17	lisspl1024@gmail.com	3/29/2021 4:03 PM
18	rockersbmw@gmail.com	3/29/2021 10:49 AM
19	davidschmidt2014@gmail.com	3/28/2021 7:44 PM
20	abesmail@gogebicrange.net	3/28/2021 6:20 PM
21	briannablucher@gmail.com	3/27/2021 8:40 AM
22	kjsimon1100@gmail.com	3/26/2021 9:48 AM
23	skinnersautobody@yahoo.com	3/25/2021 7:23 AM
24	kenmg31@hotmail.com	3/24/2021 11:01 PM
25	bsbiker12@yahoo.com	3/24/2021 6:57 PM
26	chrispalmer513@gmail.com	3/24/2021 5:40 PM
27	eger59@gmail.com	3/24/2021 1:45 PM
28	shanemollysmidway@gmail.com	3/24/2021 12:50 PM
29	mke59jrg@gmail.com	3/24/2021 11:57 AM
30	kg3425@yahoo.com	3/24/2021 11:53 AM
31	ermcdonald4@gmail.com	3/24/2021 11:53 AM
32	sandybeach3226@yahoo.com	3/24/2021 11:35 AM
33	cbrrider247.aol.com	3/24/2021 10:49 AM
34	kgresser71@icloud.com	3/24/2021 5:07 AM
35	bsdrowe1966@gmail.com	3/23/2021 7:49 PM
36	dutrie@charter.net	3/23/2021 6:32 PM
37	timothy426@comcast.net	3/23/2021 4:38 PM
38	mkraft@millspec.com	3/23/2021 2:31 PM
39	bryanswartz@live.com	3/23/2021 2:16 PM
40	kim.koch@outlook.com	3/23/2021 2:10 PM
41	bergquistzimmerman@comcast.net	3/23/2021 1:42 PM
42	gardnerdd@gmail.com	3/23/2021 1:38 PM
43	Harleyboy6@hotmail.com	3/23/2021 1:22 PM
44	ccjc1974@gmail.com	3/23/2021 8:07 AM
45	goconnell@kingwireinc.com	3/22/2021 2:19 PM
46	jfish606@aol.com	3/22/2021 8:48 AM
47	jamkat24@gmail.com	3/22/2021 7:45 AM
48	sosullivan67@hotmail.com	3/22/2021 6:54 AM
49	weaponjr@icloud.com	3/21/2021 3:32 PM

50	redneck22ms@yahoo.com	3/21/2021 3:27 PM
51	AJLEWK5554@GMAIL.COM	3/21/2021 3:27 PM 3/21/2021 2:43 PM
52	tjshollie2@yahoo.com	3/21/2021 1:43 PM
53	lazyacesaloon@gmail.com	3/21/2021 1:45 F M
54	pierponm@hotmail.com	3/21/2021 1:25 PM
55	eric.hallen@oneok.com	3/19/2021 11:33 AM
56	brendaloon761@gmail.com	3/18/2021 11:35 AW
57	sryscooter@gmail.com	3/18/2021 7:31 AM
		3/16/2021 7:S1 AW 3/16/2021 10:55 AM
58	chris.mcmurray@riversedgemw.com	
59	stwatv12@aol.com	3/16/2021 10:54 AM
60	imagerek1313@gmail.com	3/16/2021 8:12 AM
61	buyerk4@gmail.com	3/13/2021 7:47 AM
62	barnhartski@gmail.com	3/9/2021 7:09 PM
63	ddaulton@centurytel.net	3/8/2021 11:35 AM
64	maemoderson@gmail.com	3/8/2021 11:08 AM
65	rowe_ba@yahoo.com	3/8/2021 9:17 AM
66	kangaspat@hotmail.comfourso	3/8/2021 9:13 AM
67	jrulseh@yahoo.com	3/8/2021 8:23 AM
68	trrulseh@me.com	3/8/2021 8:12 AM
69	atlbadger@yahoo.com	3/8/2021 7:52 AM
70	pnordgre@yahoo.com	3/7/2021 12:32 PM
71	kopfs1122@gmail.com	3/6/2021 7:04 AM
72	Browewake32@gmail.com	3/4/2021 6:57 PM
73	dave.mathson@gmail.com	3/4/2021 2:21 PM
74	nmacd1984@gmail.com	3/4/2021 12:42 PM
75	dsenking@gmail.com	3/2/2021 8:08 PM
76	josephpinardi@yahoo.com	3/2/2021 10:34 AM
77	pete.johnson10801@gmail.com	3/2/2021 8:55 AM
78	tuckerbritt91@gmail.com	2/28/2021 2:58 PM
79	cathyt220@hotmail.com	2/28/2021 10:40 AM
80	djhaus96@gmail.com	2/28/2021 9:57 AM
81	missh224@yahoo.com	2/28/2021 9:53 AM
82	rpayne3868@charter.net	2/27/2021 3:22 PM
83	sselmore@sbcglobal.net	2/27/2021 11:07 AM
84	northlover@centurytel.net	2/27/2021 10:24 AM
85	eclairewilliams@gmail.com	2/26/2021 8:08 PM
86	jguild45@yahoo.com	2/26/2021 11:25 AM
87	gsalvo787@gmail.com	2/26/2021 11:17 AM

88	borg@northbaytrading.com	2/26/2021 6:59 AM
89	sas@umn.edu	2/25/2021 8:32 PM
90	dfunk4727@yahoo.com	2/25/2021 7:45 PM
91	jeffokrongly@gmail.com	2/25/2021 6:40 PM
92	joshora@sbcglobal.net	2/25/2021 6:39 PM
93	dschank@msn.com	2/25/2021 5:23 PM
94	ro_kurt@live.com	2/25/2021 4:43 PM
95	chucker@krauseelectric.com	2/25/2021 3:15 PM
96	seanfarney@outlook.com	2/25/2021 1:15 PM
97	jtalarczyk@hotmail.com	2/25/2021 12:55 PM
98	kelly@ironcountywi.com	2/25/2021 11:46 AM
99	stuey_1990@yahoo.com	2/25/2021 11:40 AM
#	PHONE NUMBER	DATE
	There are no responses.	