## FORTRESS PYRAMIDS OF LUNA

The purpose of this illustration is to touch-upon the notion that there could be genuine pyramids on the Moon, it has been researched that the last lunar landing program, at least publically was Apollo 17. It was back in 1972 that the 3-member crew was declared to be the 'last manned Moon landing'. What is very unique about this last mission was that in the public imageries that were available, some researchers did come across an apparent 'pyramid' structure anomaly. The specific frame was AS17-135-20680HR. The picture was rather washed-out but with the modern enhancement tools now readily available with such software as

Photoshop, the contrasts and brightness levels can be enhanced to see what is 'behind' such canvas. What emerged was an apparent pyramid like structure. Of course the 3 NASA Astronauts are sworn to secrecy and such cannot publically affirm nor deny what they were taking a picture of, especially if it was a pyramid structure.

**PYRAMID** 

**STRUCTURES** 

**Apollo 17** AS17-135-20680HR

In modern times, there have been new theories about such anomalies that have challenged the conventional paradigm of the various world religions and accepted scientific models. Many believe that when the Earth and the Moon were created, the Universe was already in place. Or as others would point out, there appears to be a 'gap' between the Biblical accounts of Genesis 1:1 and 1:2 as the wording in Hebrew denote a revamping.

© Composition & Some Graphics by Luis B. Vega FOR ILLUSTRATION PURPOSES ONLY

**Some Sources** NASA Archives http://www.hg.nasa.gov/alsj/a17/AS17-135-20680HR.jpg MARE HUMORUM

MARE SERENITATIS **OCEANUS IMBRIUM Lunar Cities?** ~2520 km long strip of pictoral tapestry MARE CRISIUM MARE VAPORUM MOON MARE TRANQUILLITATIS **OCEANUS PROCELLARUM** MARE FECUNDITATIS ~2160 miles

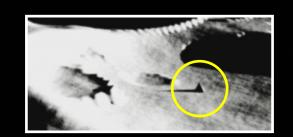
> body that orbits planet Eart being Earth's only permanent

**MARE NUBIUM** 

Radius: 1.079 mi Distance to Earth: 238,900 mi **MARE NECTARIS** 

**TYCHO** 

Imago NASA / USGS / JAXA / SELENE





27°31'54.50"N 27°50'41.21"W



The point being is that there could have been some sort of life and civilization before the creation of Humanity on Earth. Such 'pyramid' anomalies that are not becoming more common and 'discovered' by such advanced software as GoogleMoon, could be the ancient remnants of a prior 'Age'.







Google Earth

# A LUNAR ROAD ANOMOLY

What this study has uncovered is that in the scanning of the various structure anomalies at the edge of the photographic strip across the face of the Moon, one did come across what appears to be a road. It is rather long over several mins in the general direction of north to south directions. It protrudes from the fuzzy gray overlay and onto the tapestry of the photo strip where it is clearly noticeable. Some may argue that this 'line' is just that, made by either the splicing of the photographs but no clear and

#### **Mining Lines?**

**Ancient Evidence of** Mining Operations?



**~2160 miles** 

Imago NASA/USOS/JAXA/SELLENE

27°09′09.83″N 6°37′53.03″E

WORDER



#### **ARTISTIC RENDITION OF LUNCAR MINING 'LINES'**

Could such a 'line' be a road that the forms prior to what the Moon has become were used for travel of some sort or of the transportation of materials, etc.? The line is too 'straight' to have been made naturally. It is reminiscent the Nazca Lines of Peru. The following coordinate is where the 'Lunar Road' can be located on GoogleMoon and hereby deemed 'The Way of Vega'. Or plainly the Vega Line as it does not

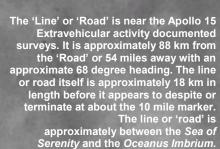


Image NASA / ASU

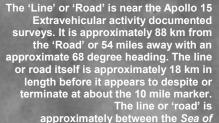
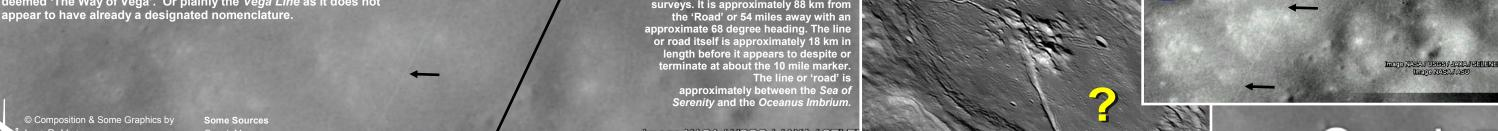


Image NASA / USGS / JAXA / SELEI



Google Earth

### LUNAR FORTRESS CITIES COVERUPS I

The purpose of this study is to ascertain the evidence presented by YouTube channel researcher named MisteroTotal out of Spain concerning supposed covered-up city grid layouts on the Moon. The title of the video is call in Spanish, Edificio Encontrado en la Luna Revela una Enorme Ciudad, which translates into English as 'Structures Found on the Moon Reveal an Enormous City.' The video was posted online on June 20, 2015 and has over 1 million views so far. The researcher used GoogleMoon to study the various divagations of the satellite tapestry of photographs that make up the 'strip' that is put together to render the current depiction, photographic of the Moon by Google.



These are also said to be such anomalies on Mars as well. Presently using GoogleMoon, what is most apparent is the strip of a tapestry of photographs that stretches across the face of the Moon that in in line with the view of Earth.

Gray Areas

Covered-over Areas

Lunar Strip

Although it is a powerful tool, many of the photographs are aged and are sourced from even back in the 1960s. In total up to day, there have been over 113 public launches of various Moon orbiters, rovers and probes that have visited the Moon.

22°43′51.29″N 27°16′22.98″

~1.5 miles long

Recognize that the Moon is a captured orbital body or satellite in a true sense and thus does not rotate. This is why the 'Dark Side of the Moon' is never facing the Earth. Many that study the ancient civilizations and dab into the Ancient Alien Astronaut theory suggest that Alien bases do exist on the Far Side of the Moon.

© Composition & Some Graphics by LUIS B. VEGA vegapost@hotmail.com www.PostScripts.org FOR ILLUSTRATION PURPOSES ONLY The Moon is an astronomical body that orbits planet Earth, being Earth's only permanent natural satellite. Wikipedia

Radius: 1,079 mi
Distance to Earth: 238,900 mi
Age: 4.53 billion years
Orbital period: 27 days
Gravity: 1.622 m/s²
Orbits: Earth

Some Sources GoogleMoon MisteroTotal Channel Wikipedia.com Towers?

This does not include the acknowledged. As the te imager of celestial objective anomalies that have various government age domes, bases, tunnels, a

#UFO #moon zond 3 captures 21 mile high tower on the moon



This does not include the Black Ops operations that are not publicized nor acknowledged. As the technology is becoming more sophisticated in taking imagery of celestial objects and surfaces of such places like the Moon, so too have the anomalies that have transpired and are thus far, not officially explained by the various government agencies. Such anomalies consist of monoliths, towers, domes, bases, tunnels, and pyramids.

22°51'18.95" N 26°45'35.03" O elev. -1428 m alt. ojo 246 m C

Edificio Lunar

22°51′18.95″N 26°

**Hidden Structures?** 

#### LUNAR FORTRESS CITIES COVERUPS II

Then there are all those decade-long accounts of remote viewing, astro-projection and dreams that people have had to corroborate the notion that Aliens are working with humans to some capacity on the Dark Side of the Moon. Dr. Eric Norton is one such brave soul that decided to risk his own safety and reveal some information about the things has seen while working for over 10 years in a government project monitoring the alien moon base. According to him, there's an alien base located on the dark side of the moon. The secrets and the conspiracies of the Moon involve the whole spectrum of notions from 21 mile high towers to the Moon being a digital hologram. It is believed by many that at one time in the far distant past, the Moon, as was Mars in particular there were mining operations where various elements were extracted.

Image NASA / USGS / JAXA / SELENE

Image NASA LASU

#### 22°39'08.29"N 27°14'35.09"



Apparent geometric configuration of structures. It could be an effect of pixilation.

22°51′18.95″N 26°45′35.03″



Lunar Cities?

~2520 km long strip of pictoral tapestry.

~2160 miles


Perhaps it was to make their galactic ships or shining vehicles or the instrumentation needed for navigation and propulsion, etc. Concerning this study, the researcher MisteroTotal specifically honed in to the edges of the long strip of the tapestry of images construed by NASA/GoogleMoon. Amazing, the researcher found that on numerous segments of the edges, there appear to be overlapping 'structures' or buildings that stick-out of the delineated photo overlays.

There appears to have been a general 'fuzzy' layer of the topography of the Moon scanned and imaged but certain strips are enhanced and such detail is more revealing, especially as it meshes-up against these said respective border lines. What is anomalous is that there appears to be an attempt to 'cover-up' certain sections that appear to be buildings as they are ether square or rectangular in shape with either a black or white-out feature.

Gray Areas Lunar Strip

**Cover-Ups?** 

22°39'36,01" N 27°14'35.09" O elev. -1398 m alt. ojo 38.62 km



73°24′12.11″S 143°43′22.24″W

Google earth

© Composition & Some Graphics by

LUIS B. VEGA

vegapost@hotmail.com

www.PostScripts.org

FOR ILLUSTRATION PURPOSES ONLY

Some Sources
GoogleMoon
MisteroTotal Channel
Wikipedia.com

#### LUNAR FORTRESS CITIES COVERUPS III

In other cases, certain strips are blurred-out instead. The question comes-up, is this deliberate? Why? Why such a spotty workmanship in covering-up such structures? Did NASA not anticipate that perhaps one day the common mana and woman could 'zoom-in' on the lunar surface as one now is accustomed to zoom-in on a Google Street view? Is it the case that as there are too many objects to 'cover-up' by NASA, the work has just been left as it is presently and with no explanations given or to be? It does appear that the areas for example just north of the strip of the tapestry of clearer topography has been intentionally 'blurred-out'. Even in the 1960s, cameras from space or even those orbiting the Moon could pick-up contrasts and shapes. NASA does doctor images as many individual witnesses have come out publically to testify that certain images have been altered to exclude such anomalies as flying UFOs, bases, structures such as pyramids.



NASA Employee Leaves Top Secret Photos Of Base On Moon On Desk While Press Takes Photo 2012, UFO Sighting News.

**Lunar Cities?** 

22°46′38.06″N 27°50′52.05″

**Gray Areas** 

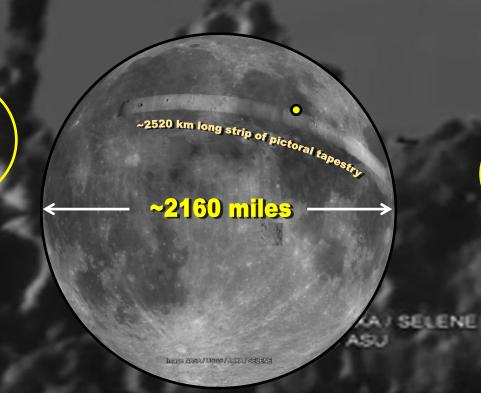
**Lunar Strip** 


#### **Cover-Ups?**

The main thereat of such revelation would be to the organized religions and institutions that have a vested interest in keeping the 'Sheeple' dumped-down and in a trance to control them. If life, of some sort existed or even does to this day on the Moon and Mars for example, this put the whole Darwinian 'evolutionary' paradigm in disrepute and of a grave fallacy.

© Composition & Some Graphics by
LUIS B. VEGA
vegapost@hotmail.com
www.PostScripts.org
FOR ILLUSTRATION PURPOSES ONLY

Some Sources
GoogleMoon
MisteroTotal Channel
Wikipedia.com





22°46'38.06" N 27°50'52'05" O elev. -1383 m alt. ojo 6.41 km C

Many believe the governments are not divulging such information to the public because it would cause mass panic or hysteria.

Google earth

## LUNAR FORTRESS CITIES COVERUPS IV

The highlighted strip on the face of the Moon is over 1000 miles across. What is unique about this tapestry of composite photographs of the Moon's surface is that not all of the 'grayed-out' areas contain the blacked-out or whiteout cover-ups or smudges.

Now it could be a matter of optical illusions as layers are placed upon each other in photographic segments that could produce such edges that appear to stick out. However some anomalies of said structures are so profound that the black-outs are beyond the reasonable doubt of a cover-up. There are instances where the black-outs extend for several miles and appear to cover-up as it were vital imagery that is not meant to be seen.


Image NASA / USGS / JAXA / SELENE
Image NASA / ASU

This of course provides more intrigue for researchers to find out what is behind such grayed-out surfaces. This is what MisteroTotal did using *Photoshop*. He took various screenshots of the areas just adjacent the various black and white-outs. Using the brightness/contract function with filters, he was able to decipher geometric square and rectangle patterns underneath the gray layer of the Moon's surface.

27°39′58.40″N 2°16′17.27″3E



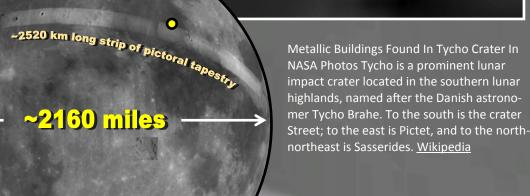
Image NASA / USGS / JAXA / SELENE Image NASA / ASU



**TYCHO** 

Imago NASA/USGS/JAXA/SELENE

**Lunar Towers?** 



Google Earth



Some Sources
GoogleMoon
MisteroTotal Channel
Wikipedia.com

Image NASA / USGS / JAXA / SELENE