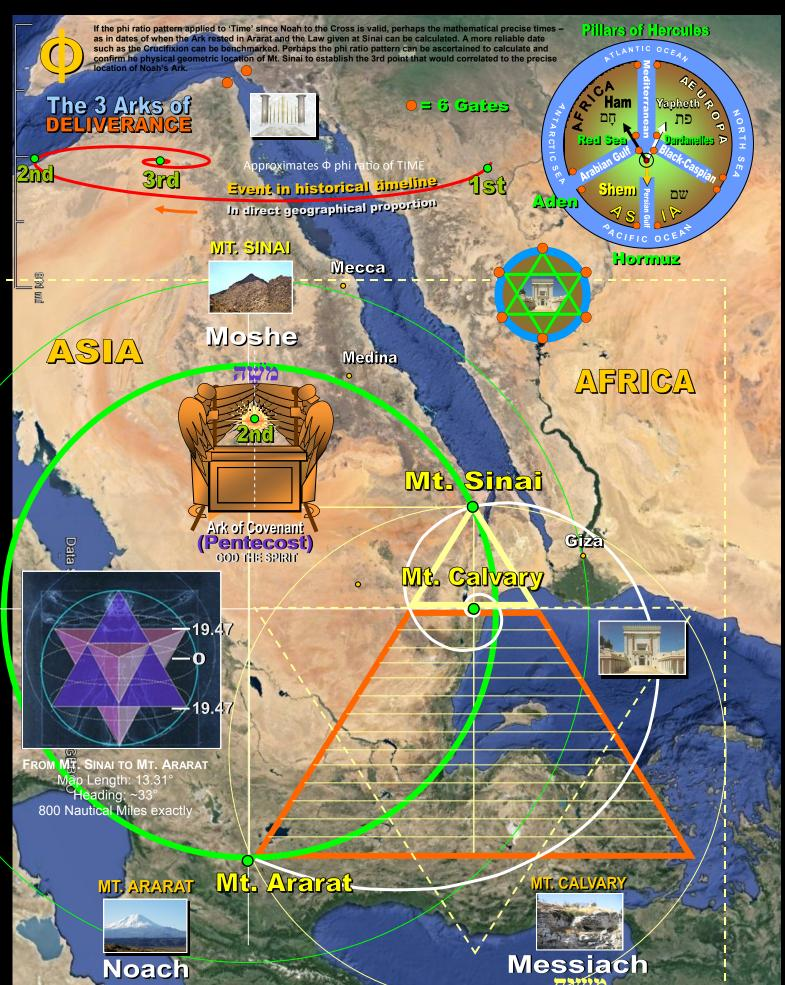
The illustration below is an approximate depiction of the geometry directly corresponding to the geography o the Holy Land with the 3 main 'Arks' highlighted in this study. The 3 'Arks' that correlate to the 3 geographic points are Mt. Ararat, the Temple Mount and the purported real site of Mt. Sinai. Of these 3 locations, 2 of the are without dispute. Nonetheless, the correlation of the 3 are in approximate phi ratio proportions in terms of distance, geography and geometry to each other and perhaps 'prophetic time'. The following will attempt to explain the construct of the sacred ley-lines. The map will be 'upside-down' or at a 180° rotation for perspective given the illustration to show that Mt. Calvary precisely in association with the House of YHVH and Mt. Sinai compose a 'Capstone' of a geometric 'pyramid'. The configuration starts with a diagonal line that spans the circumference of the 2 sites, Mt. Ararat and Mt. Sinai as it opens up over the Arabian Peninsula. The circumference of the circle is then composed over the Holy Land as a 2nd circle is overlaid with the same nodes of Mt. Ararat and Mt. Sinai. These 2 interlocking circles produce a Vesica Pisces. Perhaps this area within the Vesica could have been the true location of the Garden of Eden where the Tree of Life and the Tree of the Knowledge of Good and Evil was situated 'in the midst'. These 2 points within the circle produce a 'triangle'. An exact mirror to this triangle produces a square that depicts the phi ratio association of the 'yramid' with Mt Ararat at the base longitude. The span from Mt. Sinai to the Temple Mount-Mt. Calvary configures the 'Capstone'. This geographic and geometric depiction of the 'pyramid' is in approximate phi ratio proportions as the 3 geographic locations of he 'Arks' are also. The 2nd circle approximates the circumference of the 'pyramid'. If the 'pyramid' triangle is inverted and the base is set to the phi ratio dimension corresponding to the Temple Mount, the outcome will be a 'Star of David' or Seal of Solomon



## עני נוק

st

The circumference of the bigger circle in union with the smaller adjacent circle's circumference approximate the surface area of the New Jerusalem that the Bible states in Revelation that will one day come down from Heaven as YHVH will establish His Throne on Earth.

### The Ark of Deliverance (Sukkot) GOD THE FATHER

AEUROPA

Another very interesting observation about all these configurations is that the time sequence of YHVH's 3 'Arks' that appears to be clocked in phi ratio proportions since Noah, are in reverse order of the Feasts of YHVH. According to the Bible, the LORD prescribed Passover to be the head of the Religious Year, then Pentecost and ended with Sukkot. These are the 3 main Feasts or appointments the rest of the Feast hinged on. Perhaps this order will repeat itself in the End of Days. It could start with the Temple that will be rebuilt, then the Ark of the Covenant perhaps will be secured, then as in the Days of Noah, the Messiah will come the 2nd time to execute a divine judgment. In terms of 'prophetic time', the 1<sup>st</sup> Ark starts with possibly being on Sukkot as the 2 other locations and Arks of Mt. Sinai correspond to Pentecost when the Law was given to Israel and to Mt. Calvary where Jesus as the Lamb of YHVH was crucified on Passover.



**GA** you too

Google earth

> © Composition & Some Graphics by LUIS B. VEGA vegapost@hotmail.com

FOR ILLUSTRATION PURPOSES ONLY

Some Sources GoogleEarth.com NASA.gov NGS.com This series of studies and illustration suggests that the property of the phi ratio is the divine 'key' that unlocks various geographic and geometric configurations from where certain locations where sacred sites are associated with are found in the Holy Land. If YHVH had a hand in creating and/or rehashing the Earth after the Flood, His divine presence would have resonated His creative properties even upon the very topography of the Earth to the degree that phi ratio proportions would be factored. These series of illustration are but 1 attempt in ascertaining them as they pertain the geography of the 3 'Arks of Deliverance' in the Holy Land.

The Lamb of YHVH (Passover) GOD THE SON

N





/ou

© Composition & Some Graphics by LUIS B. VEGA vegapost@hotmail.com

FOR ILLUSTRATION PURPOSES ONLY

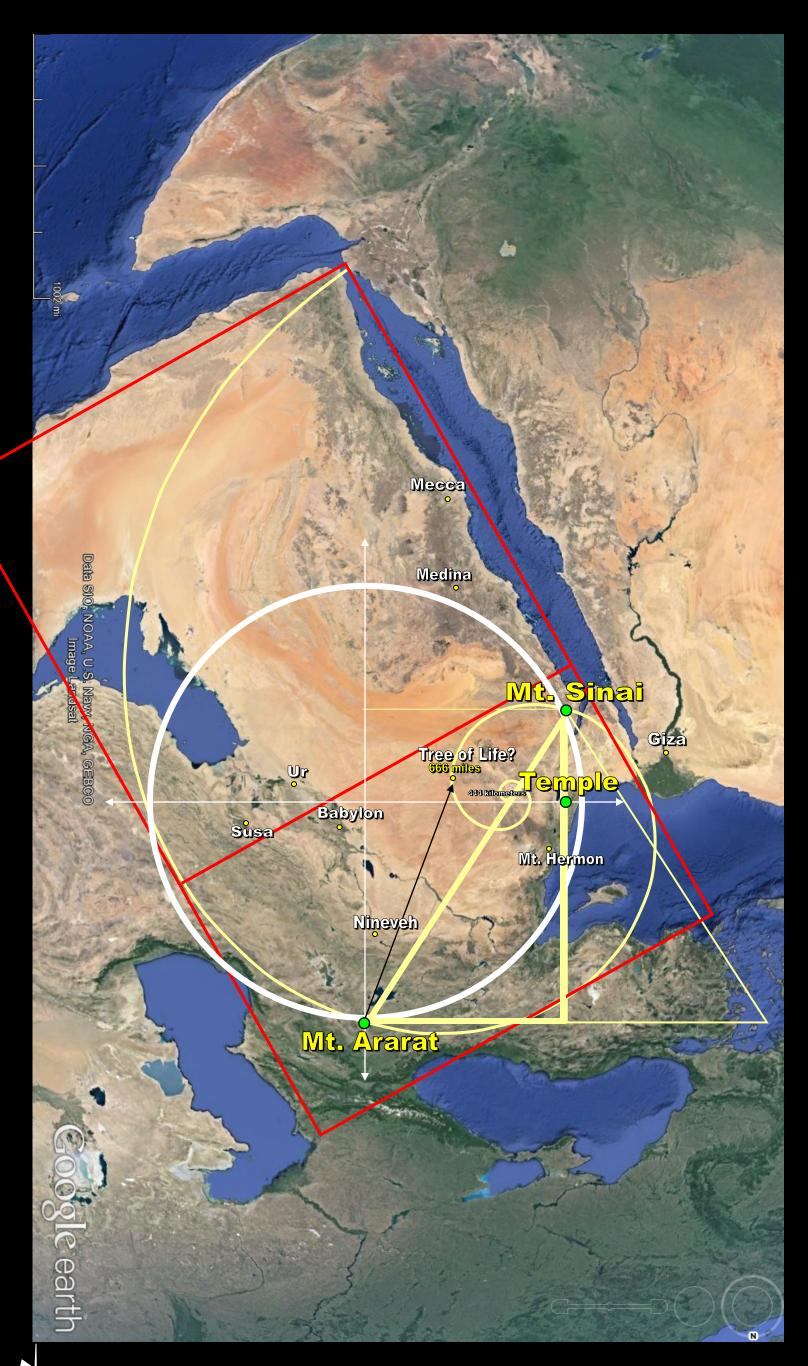




s you too

© Composition & Some Graphics by LUIS B. VEGA vegapost@hotmail.com

FOR ILLUSTRATION PURPOSES ONLY



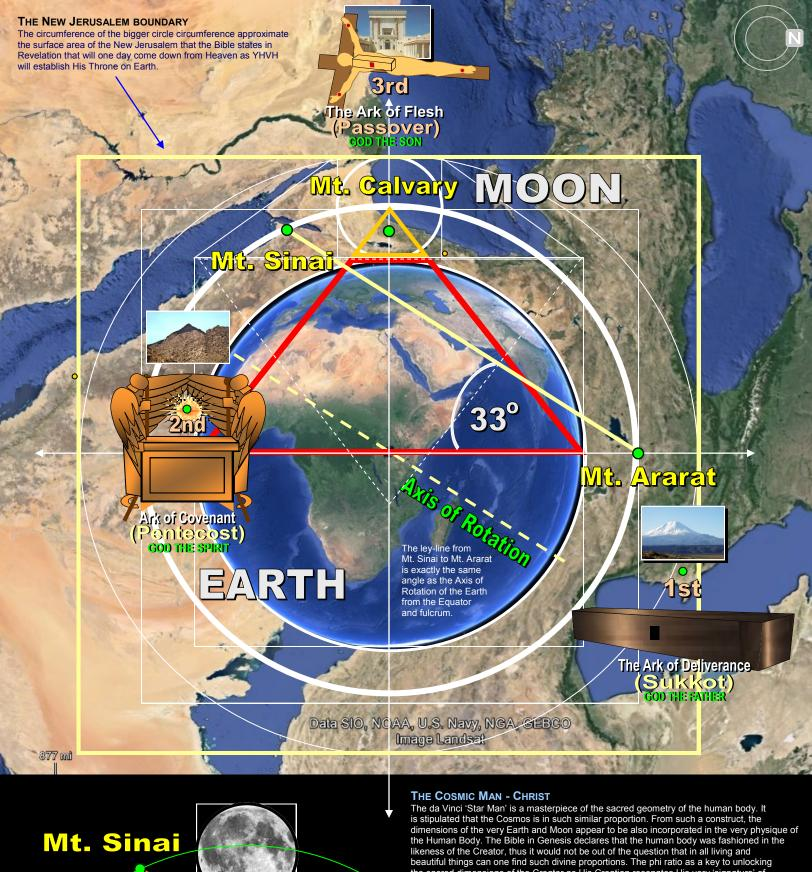


© Composition & Some Graphics by LUIS B. VEGA vegapost@hotmail.com

FOR ILLUSTRATION PURPOSES ONLY

This illustration shows the geometric angle of both the purported site of Mt. Sinai in Arabia and Mt. Ararat in Armenia are in direct geometric association with the Temple Mount's sacred geometry and ley-lines. The 3 sacred sites all have in common an 'Ark' of a Covenant with the Creator YHVH. Each Ark signifies a Promise made to Humanity by YHVH. The specific geometry of this layout incorporates the dimensions of the Earth to Moon ratios. The circumference of the distance from Mt. Sinai to Mt. Ararat denote this dimension that also marks the radius of the Earth's circumference. The smaller circle on top of the 'pyramid' denotes the radius of the Moon's circumference. From this circle a pyramid can be construed that bisects the Temple Mount as if it is the 'Capstone' of the geometric pyramid with the Temple at the center of the apex. The radius of the circle demarks the beginning of the Capstone. In turn the radius of the Moon's dimensions encompasses the whole of the Sinai Peninsula. The ley-line from Mt. Sinai to Mt. Ararat is directly in line at a 33° angle and in phi ratio to the Dome of the Capstone's the Tablets, in turn is also at the center radius line that intersects the center radius line to Mt. Ararat.

According to the Bible, all of creation and its geometry and mathematics is the work of the Great Architect of the Universe, Jesus Christ as GOD the SON. All symbols originate from the divine angles of the true and divine blueprint of the dimensions of YHVH's House in Heaven. Just because Lucifer and those humans following him and his false promises and covenants use the same or similar geometric symbols does not mean the People of Jesus Christ should relinquish the spiritual power given over them to subdue and take back by Christ's authority.



beautiful things can one find such divine proportions. The phi ratio as a key to unlocking the sacred dimensions of the Creator as His Creation resonates His very 'signature' of life and being; geometry, topography and perhaps even Prophetic Time itself. Even at this human scale of a model, the dimensions overplayed upon the whole of the Holy Land approximate the borders of the New Jerusalem.



#### TROPIC OF CANCER

¢

TROPIC OF CAPRICORN

2<u>3.5</u>°

23.5°

## Mt. Ararat

#### A MODEL OF THE SACRED

The illustration shows the relationship between the circumference of the Earth and the Tropics. The Tropics are the limit of the Earth's rotation as it wobbles up and down around the Sun for 1 year. This is where the seasons come from. The Sun will not pass beyond the Tropic of Cancer to the north and not pass beyond the Tropic of Capricorn to the south.

19,47

19.47

O

This illustration also shows that there is a direct correlation of distance at the center point from Mt. Sinai to Mt. Ararat. This same distance appears to be approximately the same distance from the center of the circle that encompasses the whole of the Earth. Most prominently at this precise spot is Lake Victoria in Africa. The distance from that enter point to the Tropics equals that of the center line distance to the circumference from Mt. Sinai to Mt. Ararat.

Some additional observations are as follows. The diameter of the Moon nearly approximates the area of the 'capstones' to the north and south of the 'hexagram' configuration that incorporate the dimensions of the 2 Tropics of Earth. Another observation is that the Temple Mount is in approximate phi ratio to Giza and Lake Victoria where it demarks the center point of the circumference of the Earth at this precise longitude.

© Composition & Some Graphics by LUIS B. VEGA vegapost@hotmail.com FOR ILLUSTRATION PURPOSES ONLY

EQUATOR

56.7

0

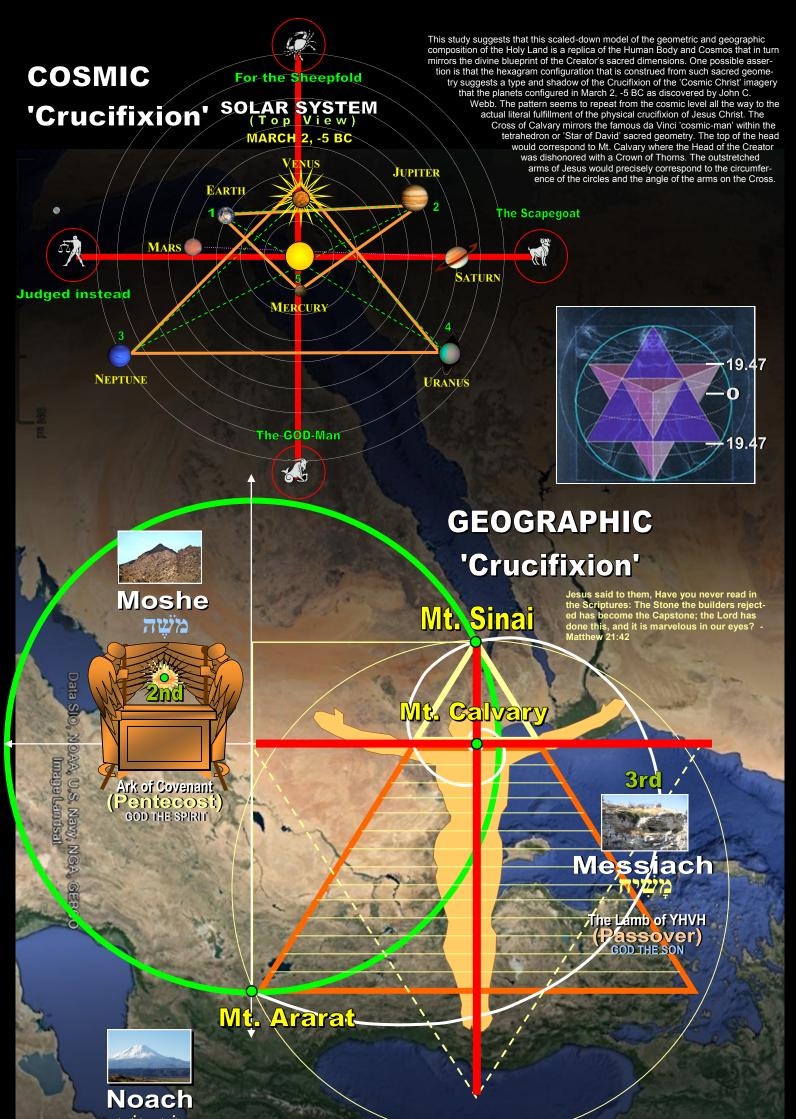
In this illustration several points are presented based on the sacred geometry and ley-lines corresponding to the 3 Mountains of GOD from where Arks were provided for a deliverance. One striking assertion to this association is that given the 2 known precise points based on GPS of the purported Mt. Sinai in Arabia (Media) and the Temple Mount's Dome of the Tablets, the 3rd point that corresponds to Noah's Ark could thus be precisely mathematically triangulated. Although many have claimed to have discovered the actual location of the Noah's Ark, no precise geographical measurements have been presented thus far. What is very unique and striking is that in rendition of the ley-lines from Mt. Sinai to Mt. Ararat is that the distance from Mt. Sinai to the Temple Mount is in perfect proportions to the Earth-Moon dimensions. When a secondary or smaller circle is superimposed at the base of the 'Capstone' that consists of the distance from Mt. Sinai to Mt. Calvary, the depiction is that of da Vinci's Cosmic Man.

It would appear that this scaled-down model is a replica of the human body and Cosmos that in turn mirrors the divine blueprint of the Creator's sacred dimensions. One possible assertion is that the hexagram configuration that is construed from such sacred geometry suggests a type and shadow of the Crucifixion of the 'Cosmic Christ' imagery, as in Jesus Christ on the Cross of Calvary being the da Vinci 'cosmic-man' within the tetrahedron or 'Star of David' sacred geometry. The outstretched arms would precisely correspond the circum-ference of the outer circle and the angle of the arms on the Cross. The top of the head would correspond to Mt. Calvary where the Head of the Creator was dishonored with a Crown of Thorns. It was at the Cross of Calvary also that Christ's heart was broken, literally pierced through as water and blood poured out from His side, as a 'door' of the Ark of Noah. The Bible states that whosoever will to come in the 'New and Living way through the Flesh of Jesus Christ' will be saved or covered from the coming Divine Wrath of YHVH due to sin.



## Behold The Hand Behold the Nail





# PROPHETIC-TIME 'Crucifixion'

#### The Ark of Deliverance (Sukkot) GOD THE FATHER

בת, ברת

1st

It was at the Cross also that Christ's heart was broken, literally pierced through as water and blood poured out from His side, as a 'door' of Jesus' body, i.e. the Ark. It was made like in the fashion of the door of the Ark of Noah that whosever would have entered that door would have been spared of the global Flood. With Christ, the final Ark of Deliverance provided a door of escape from the eternal Judgment of the Righteous Creator –as will the Rapture of the Church also be. The Bible calls this provision of coming into Christ the 'New and Living way, through Jesus' flesh'. It is the body of Messiah that was given as a type of the Passover Lamb slaughtered to take away the sin of the World. Thus those humans that avail themselves now of this blood will be saved from the coming Divine Wrath of YHVH –as in a covering that the Ark of Noah and the Mercy Seat of the Ark of the Covenant provided.



© Composition & Some Graphics by LUIS B. VEGA vegapost@hotmail.com

FOR ILLUSTRATION PURPOSES ONLY