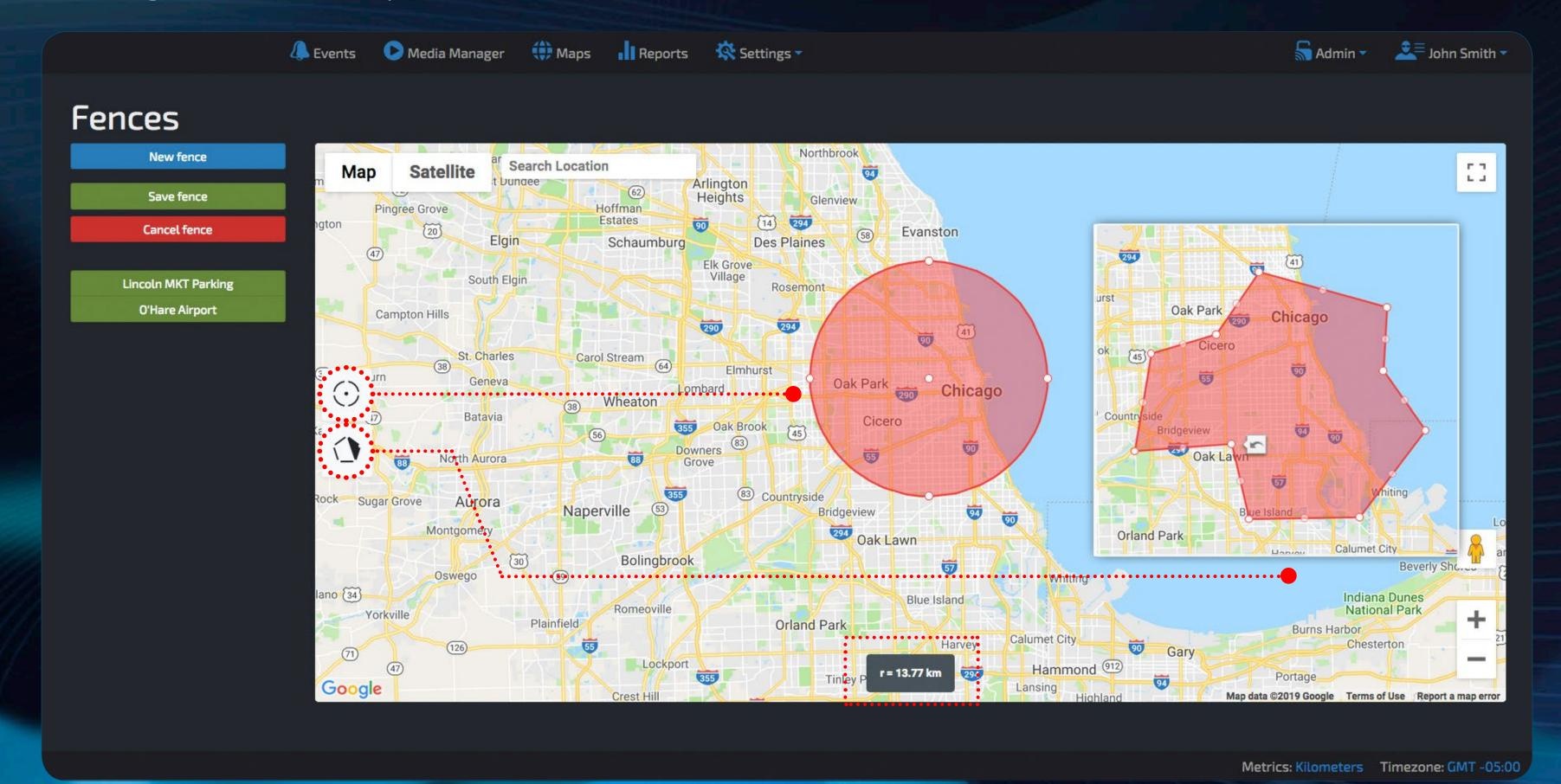
CGS Fleet Video Event Release June 2019





Upgraded Geo Fence creation

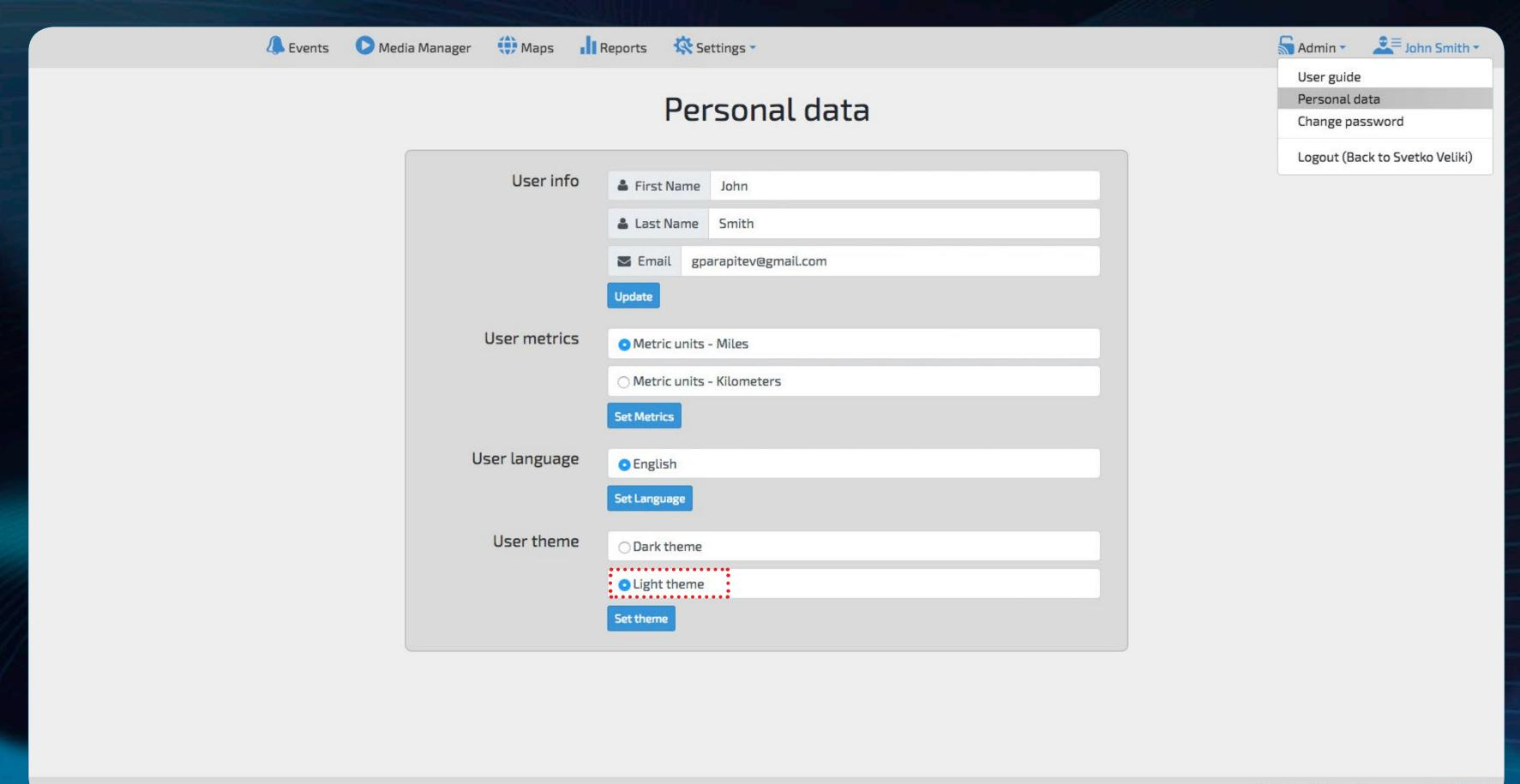
- Options for circular or polygon Geo Fence types.
- Allows assignment for vehicles to multiple Geo Fences.





New Theme selection

User preffernce for theme - Dark or Light theme.



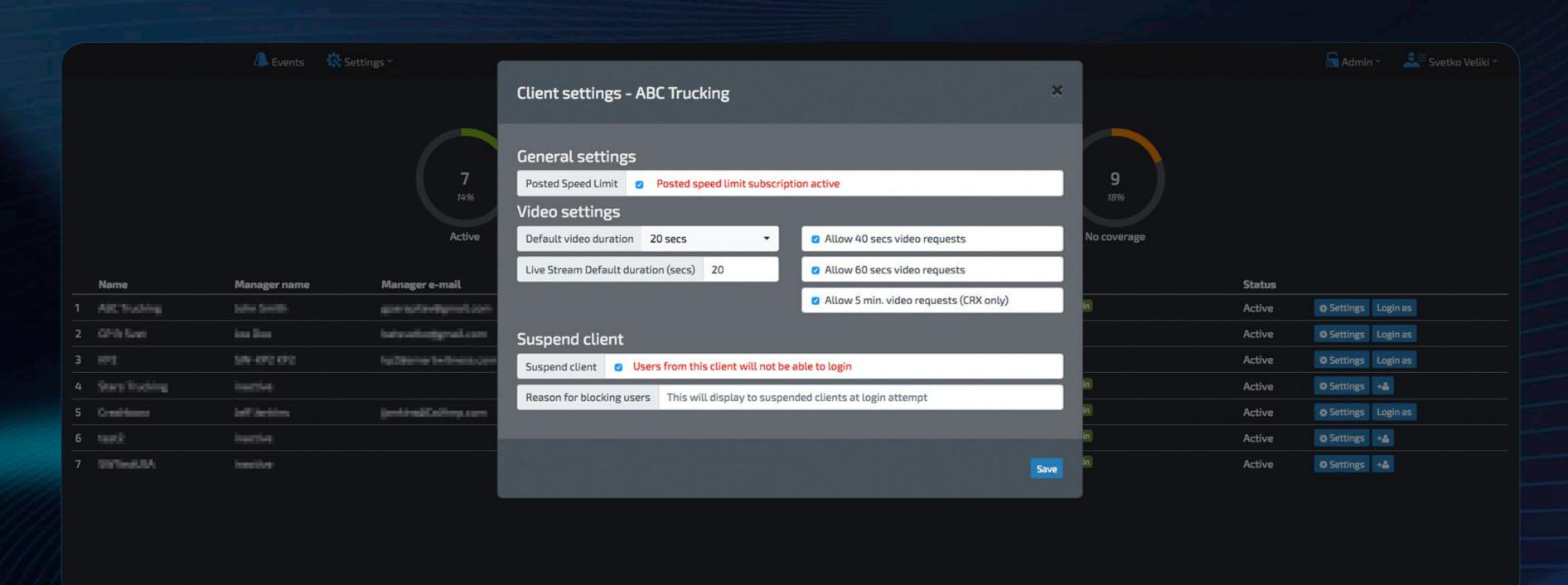
Metrics: Miles Timezone: GMT-05:00

Light theme colors for better user experince



User profile UI redesign

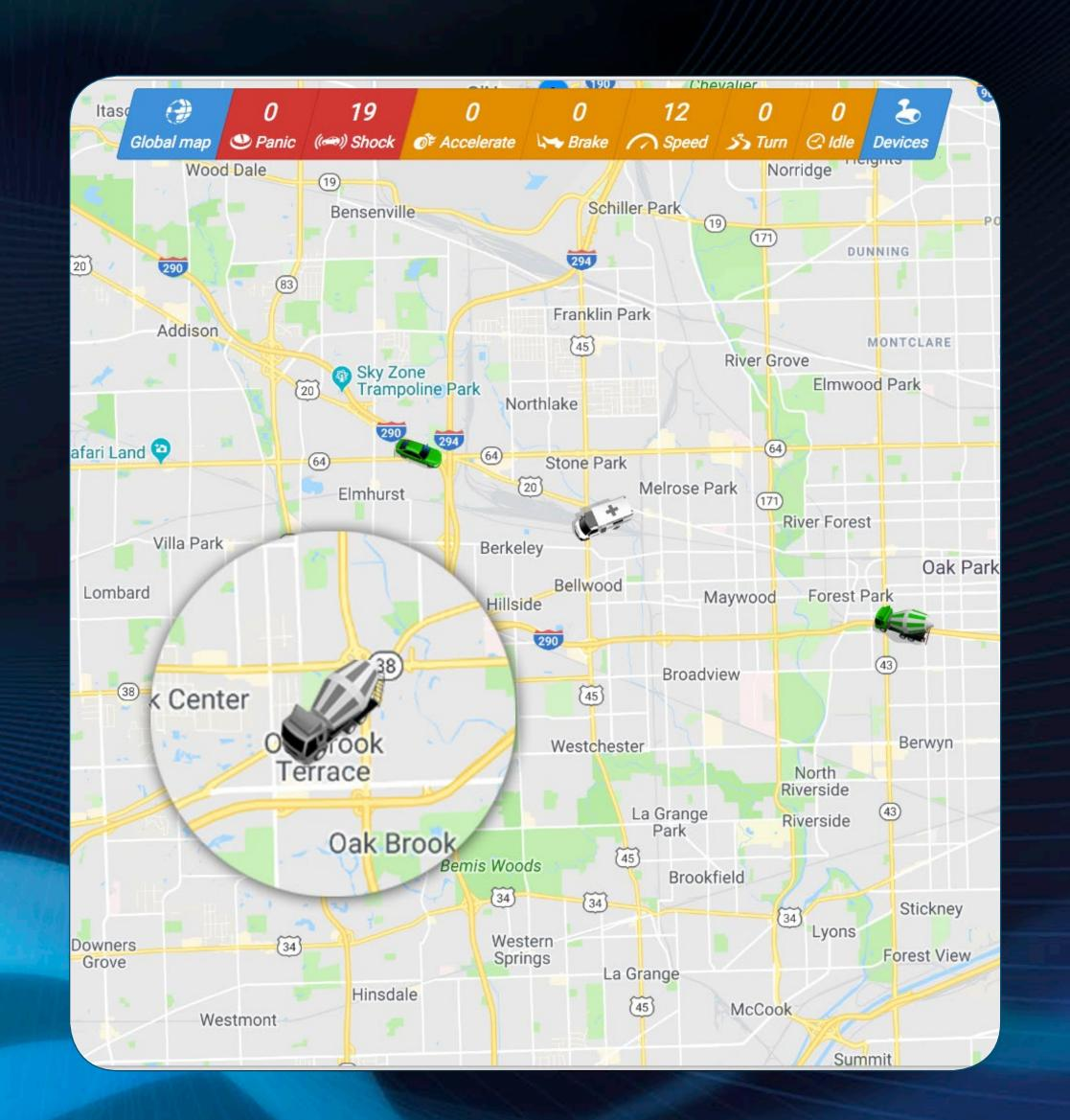
- General settings
- Video settings
- Suspend client



New color for vehicles in "Lost connection" status

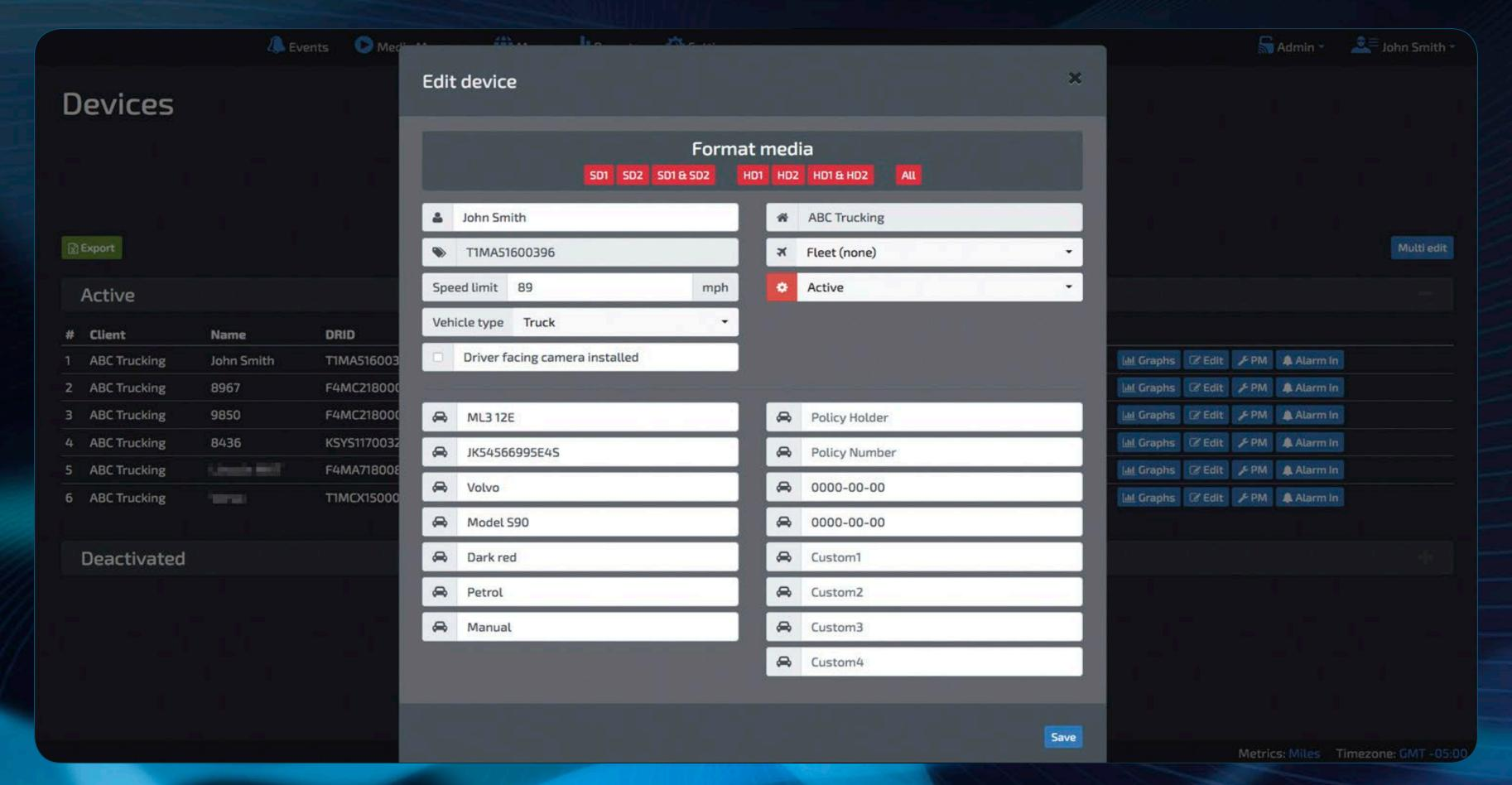


Vehicles that stopped reporting to the platform, without "Ignition Off" would appear as "greyed out"



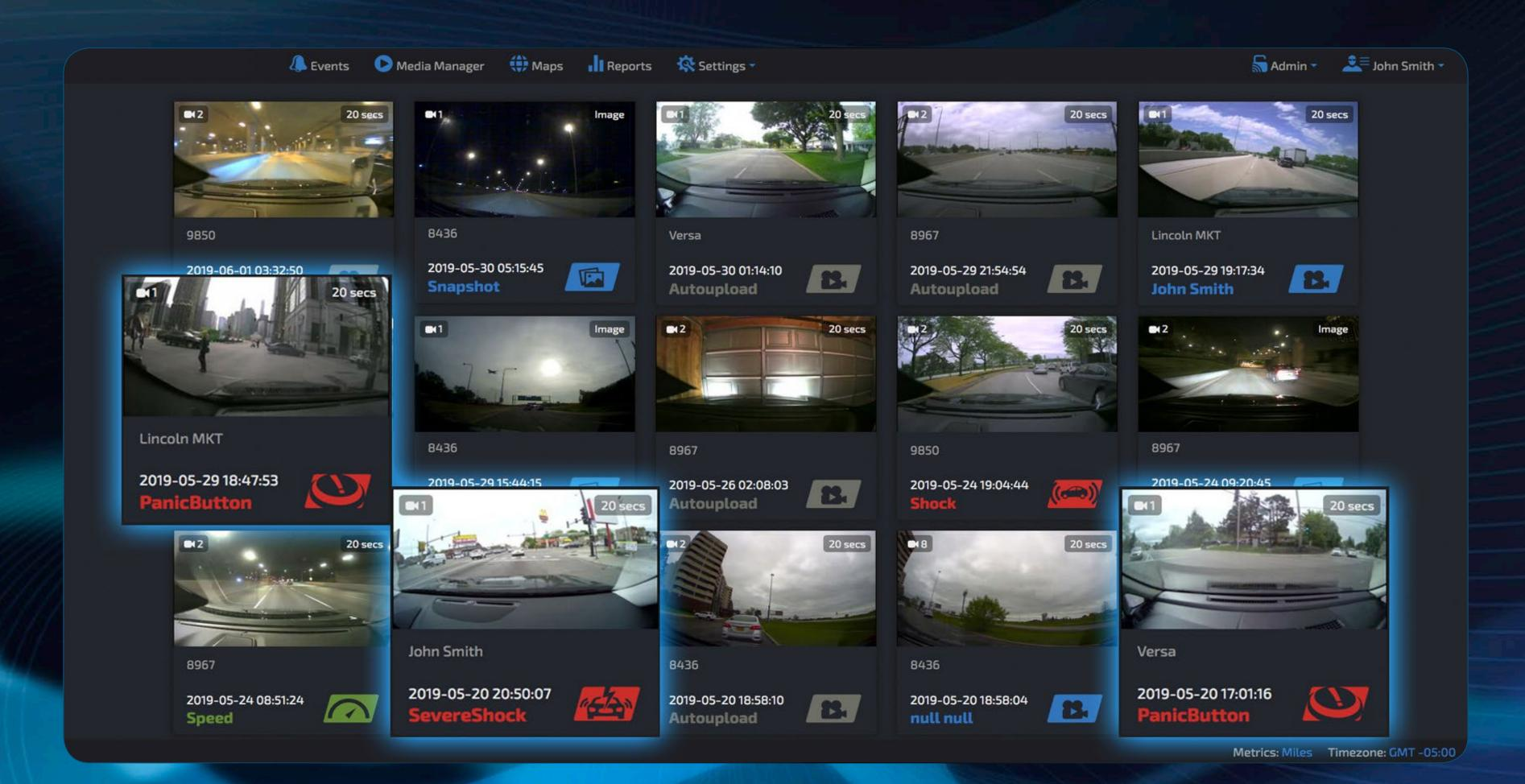
Manual SD/HDD format

Added option under device properties to format device local storage on demand.



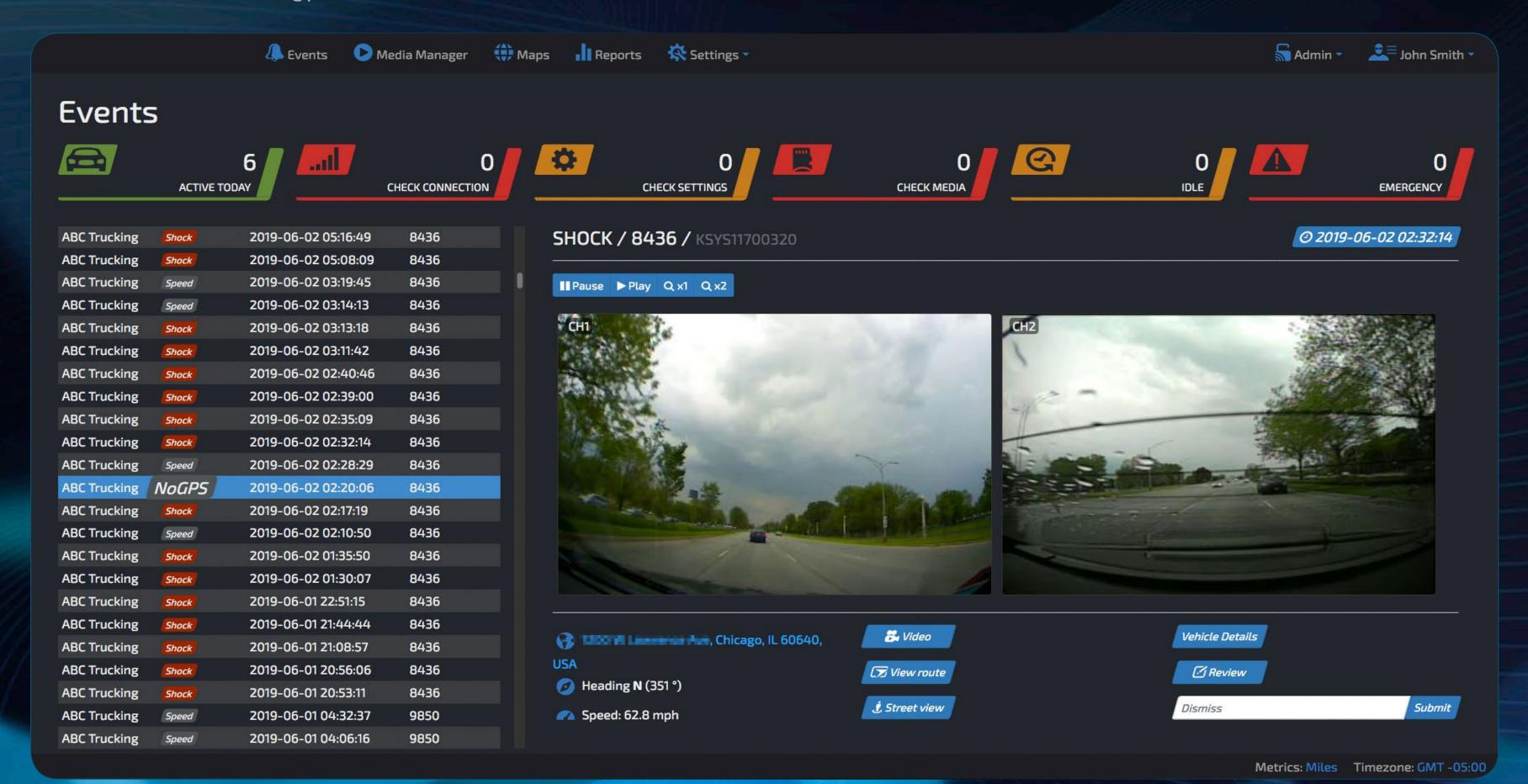
Updated Video event mapping

Auto uploaded videos for "Panic" and "SevereShock" labeled accordingly under Media Manager.



Track poor or lost GPS connection

New event "NoGPS" indicating poor GPS service.



Added vehicles icons

- Car
- Van
- School bus
- Bus
- Ambulance
- Concrete mixer
- Truck
- Dump Truck
- Haul Truck



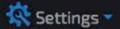


- Stops: Lists the location, duration, and start time of any non-movement event.
- State Mileage: Shows total miles driven per state and state entry and exit times.
- Updated Summary, Detailed and GEO Fence reports.















Event History

Aggregated event history report per vehicle for selected time period.



Summary

vehicles or fleets for selected time period.



Detailed



Location History

Detailed report for vehicle location history



Inactivity Report

Track vehicle activity - inactive vehicles for



GEO Fence



Graphs

Visual graphs representing top 5 offenders



Overdue Mainten...

Track defined maintenance schedules for



Time Card

Trip/Time report for selected vehicles



Trip Report

Trip reporting for vehicles with start/stop



Driver report

Allows tracking driver performance where driver has been assigned to a vehicle.



User Activity

Track user activity - login, logoff, operations performed while logged in.



Stops



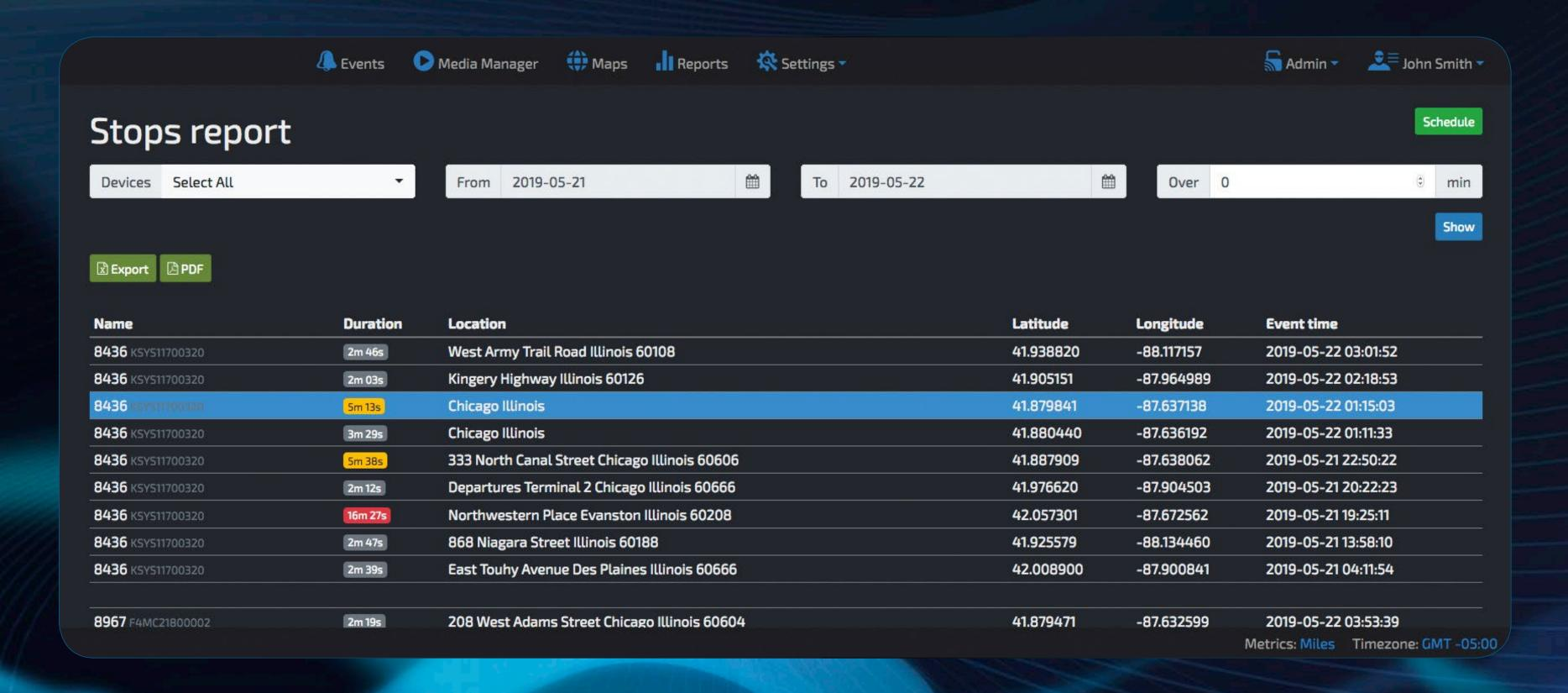
State Mileage

Shows total miles driven per state and state

Metrics: Kilometers Timezone: GMT -05:00

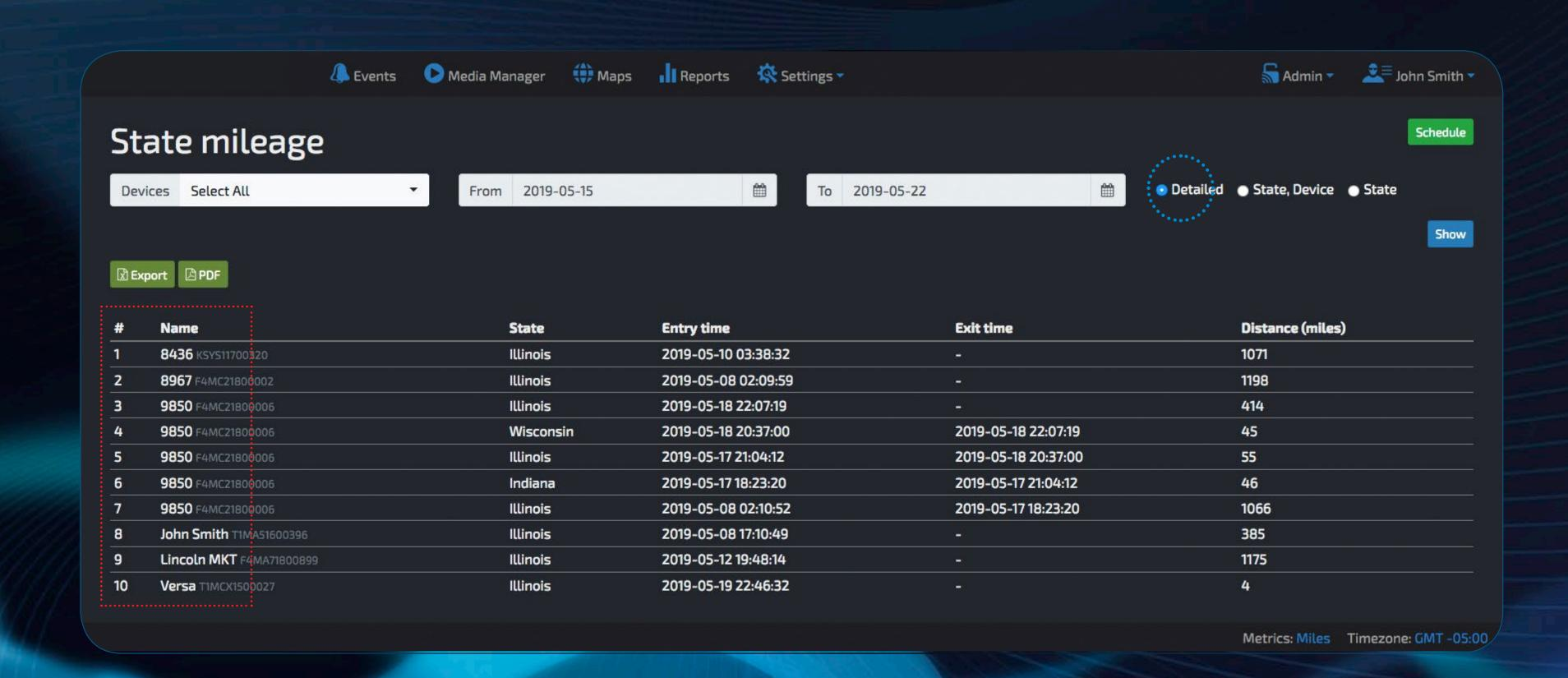
Stops - Report

- Added "Stops" report- Allows to report on number, duration and location for stops/idle time.
- Advanced filtering on Stops per defined duration.



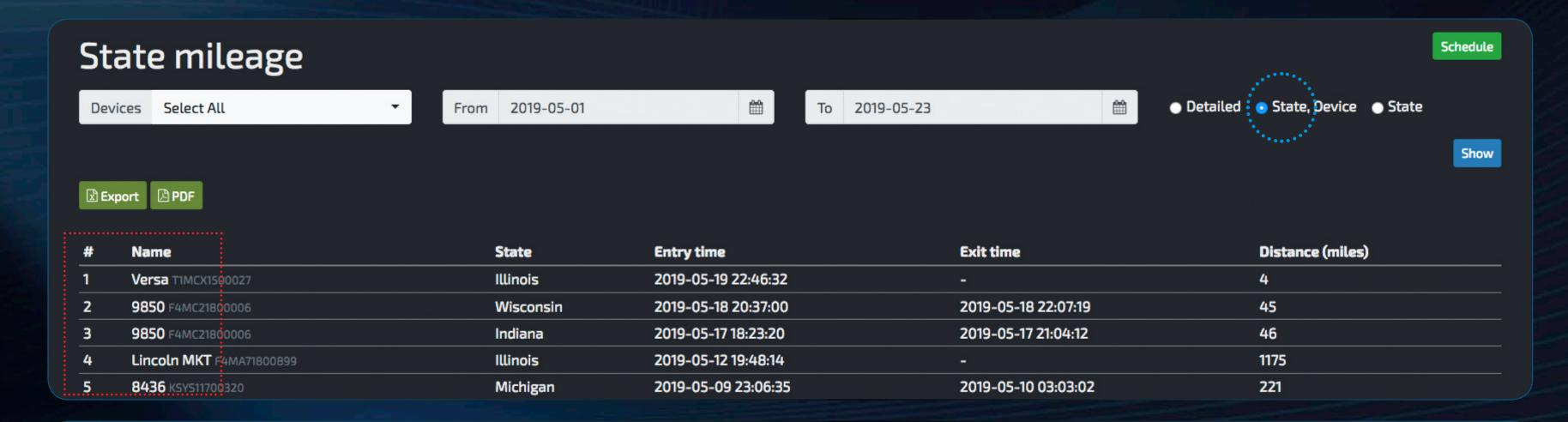
State Mileage - Report

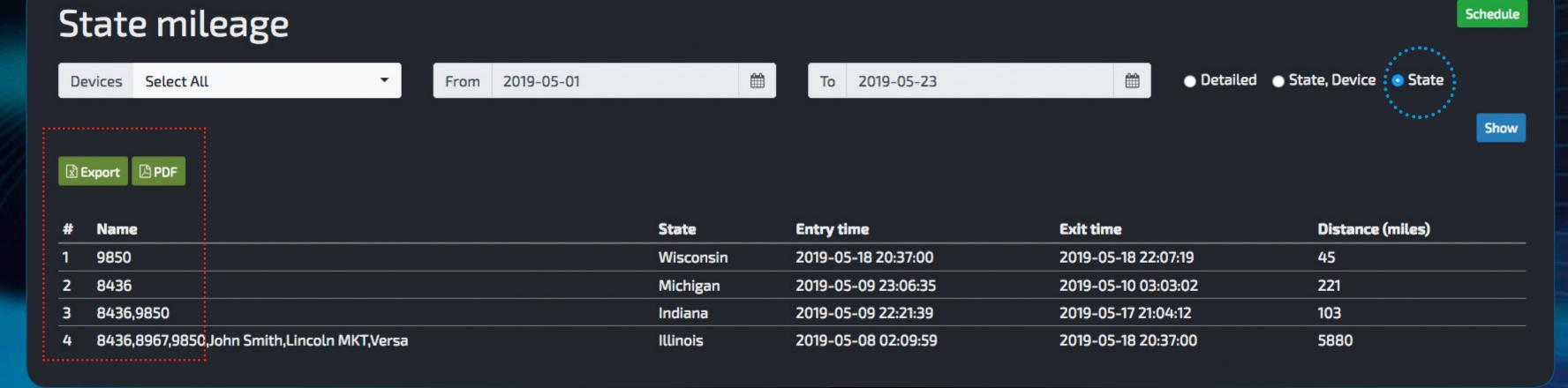
Added "State mileage" report- Shows distance driven per state, shows state enter and exit time.



State Mileage - Report

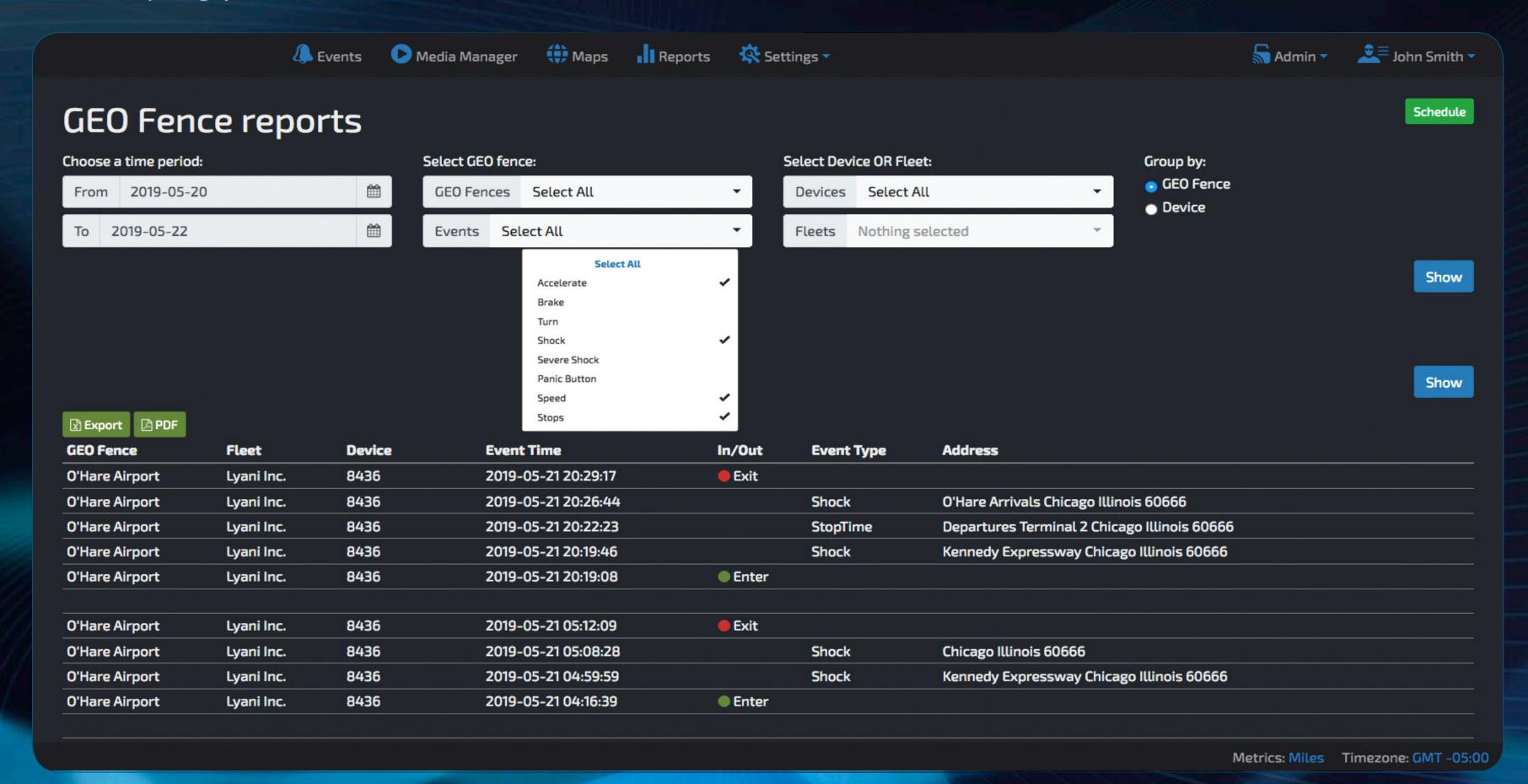
Advanced option to filter per state or device



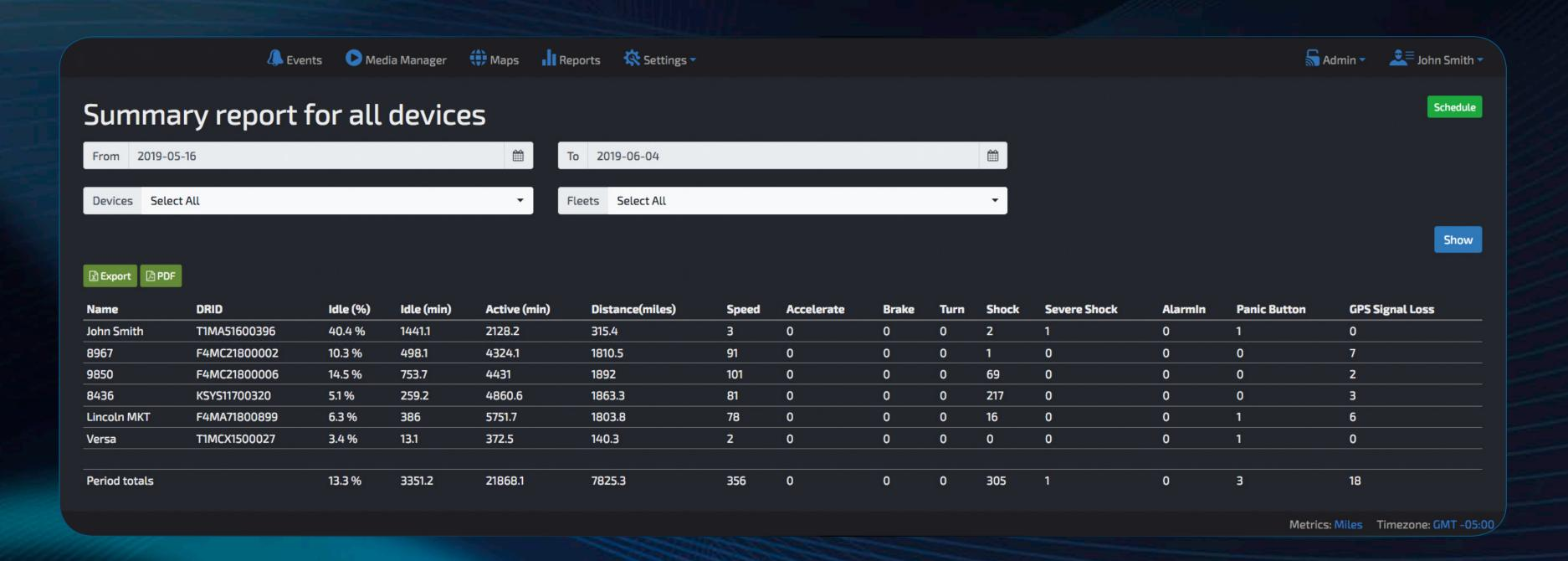


Geo Fence reports

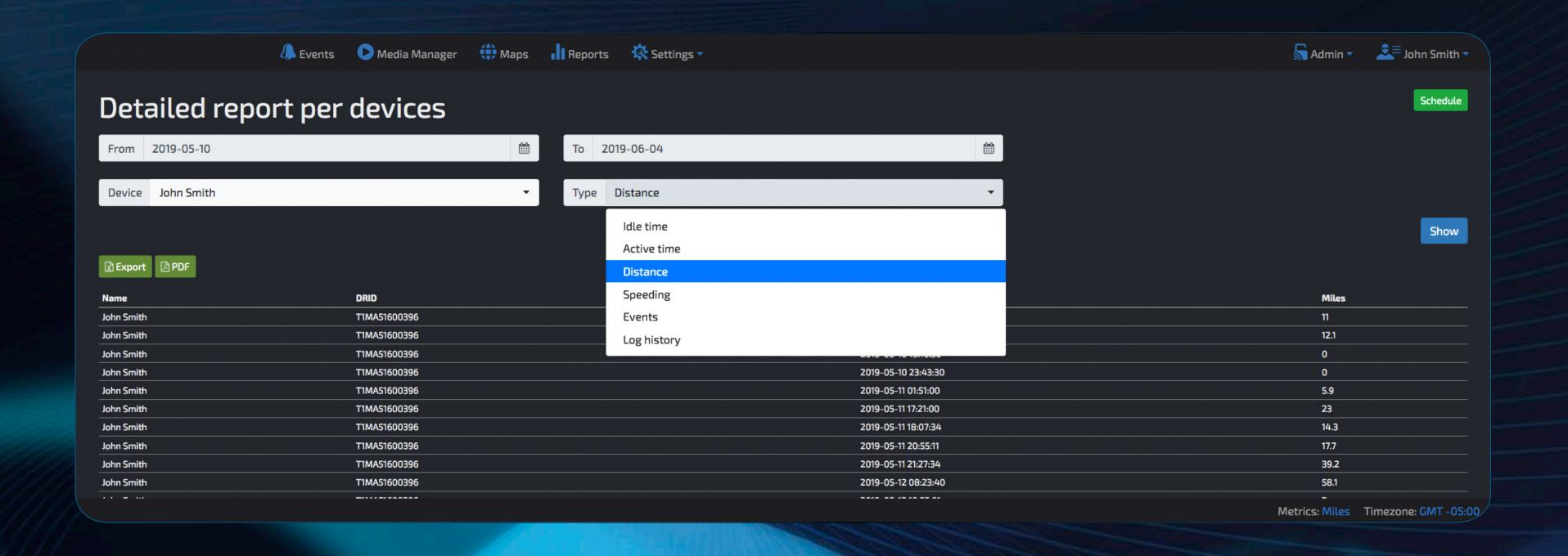
Detailed reporting by vehicle, Geo Fence, Events occurred within a Geo-Fence.



Updated Summary and Detailed Reports



Updated Summary and Detailed Reports





- Enhanced routing and trips logic- added logic to populate routes from multiple sources.
- Updated e-mail notification mechanism for quicker notification.
- Overall performance optimizations and bug fixes.