# Spatial Data Classification of Satellite Images Using Genetic Algorithm

K Manikyamma<sup>1</sup>, M Venkata Dasu<sup>3</sup>

<sup>1</sup>PG Scholar, Dept of ECE, Annamacharya Institute of Technology& science, Rajampet

<sup>2</sup>Assistant Professor, Dept of ECE, Annamacharya institute of technology & science, Rajampet

Abstract-Neural network (NN) is originally developed for linear two-class classification via constructing associate degree optimum separating hyper plane, wherever the margin is maximal, just in case of not linearly divisible coaching information, NN is by means that of kernel trick to map the initial input house into a high dimensional feature house to reinforce the classifier generalization ability. Genetic formula (GA) may be a random and heuristic looking formula that's impressed by natural evolution. within the evolution, the candidate solutions are encoded to a bunch of strings (called chromosomes) by some quite secret writing methodology. supported Darwin"s principle of "survival of the fittest", the optimum candidate resolution is obtained once a series of reiterative GA computations. In every method of iteration (called generation), the GA consists of the elementary operation of choice. Crossover and Mutation. In a GA, the fitness perform is employed to guage the standard of every individual comes out of the chromosomes. people with high fitness are easier to be genetic to subsequent generation. By victorisation GA together with NN here we have a tendency to are attempting to form classification of the objects specified it'll be nearer to the initial image. this can be straightforward effort to form identification easier.

Keywords- Neural network (nn), genetic algorithm (ga), *discrete wavelet transformation (dwt)* 

I.

## **INTRODUCTION**

AUTOMATIC building modification detection supported satellite representational process is turning into more and more vital for town watching, disaster assessment, and map info change. As manual image interpretation and vectorization are time intense and overpriced, automatic and semi-automatic modification detection procedures are of high interest. With recently developed dense stereo matching methodologies, it's attainable to extract improved height info from satellite stereo pictures, that is useful for building modification detection. The work given during this article focuses on building modification detection supported satellite stereo information and digital surface models (DSMs) generated from these information. rather than extracting buildings for each dates, we have a tendency to directly target the surface modification info and mix the modification detected from multispectral

pictures and from DSMs to come up with a final building modification map.

Traditional satellite or mobile image-based automatic building modification detection ways are chiefly supported radiometric info analysis. the pictures non inheritable at 2 dates are compared pixel by pixel supported the initial spectral info. during this case, once the satellite pictures are non inheritable at totally different seasons, with {different |totally totally different| completely different} weather or from different sensors, the radiometric info between the pictures is quite totally different, which regularly results in false alarms. Previous modification detection ways developed for medium resolution satellite pictures for large-scale land cowl changes, don't seem to be economical for high-resolution pictures once the \$64000 land cowl changes are mixed with unsuitable changes. In specific, if specific objects are of interest, as in our case buildings, it'll be terribly troublesome to extract those while not height info. several unsuitable changes are mixed with building changes, significantly once the information are non inheritable from {different |totally totally different| completely different} sensors or non inheritable below different imaging geometries (e.g., viewing directions). Previous DSM-assisted building modification detection ways is classified into 3 classes. the primary is object-based comparison, that is often used for map change, during this kind, DSMs ar wont to improve the classification accuracy. The extracted building category will then be compared with associate degree existing building map. the prevailing building maps may also be used as coaching information within the classification procedure.

The second variety of approach employs feature-based ways. Height info from DSMs is generally used as modification or no-change options to explain building changes. With prime quality DSMs from optical device scanning, building changes is extracted through DSM subtraction. The modification detection accuracy is improved if different options also are used. A region-based methodology was projected in , roughness and size of the segments from 2 measuring system information sets were wont to separate trees from building changes. The third approach is to produce "change candidates" victimisation the peak info. DSM subtraction is computationally less costly to induce the initial modification map which may be improved to a additional precise building modification map once further info from the initial image is utilized. Most of the literature in DSM-assisted modification

# IJRECE VOL. 6 ISSUE 3 (JULY - SEPTEMBER 2018)

detection use DSMs generated from mobile optical device Scanning (ALS) or mobile stereo information, and solely only a few articles use optical stereo satellite information (since they exhibit lower resolution than mobile data). However, since the abstraction resolution of satellite stereo information [now up to fifty cm ground sampling distance (GSD)] and therefore the convenience of stereo information from house (Worldview-1/-2, GeoEye-1) ar increasing, these information also are currently fitted to DSM-assisted modification detection. thanks to the comparatively calibre of the DSMs from satellite information, a strong methodology must be developed to induce higher accuracy modification detection results. As additional and additional satellite information suppliers acquire stereo information with a worldwide convenience, we expect that satellite-based modification detection together with the peak element are of additional importance within the future, significantly for urban areas and just in case of disasters.

#### II. EXISTING METHOD ANALYSIS Practical swarm optimization(PSO)

In engineering science, atom army improvement (PSO) may be a machine adjustment that optimizes a botheration by iteratively exasperating to advance a somebody band-aid attentively to a accustomed add measurement of quality. It solves a botheration by acceptive a group of somebody solutions, existence dubbed particles, and affectional these particles regarding within the search-space in keeping with straightforward pure mathematics formulae over the particle's position and speed. Anniversary particle's movement is afflicted by its finite best accepted position, however is as well target-hunting against the simplest accepted positions within the search-space, that are tailored as larger positions are begin by superimposed particles. this can be accepted to maneuver the military against the simplest solutions. PSO is originally attributed to Kennedy, Eberhart and Shi[1][2] and was aboriginal suggested for assumptive amusing behaviour,[3] as a august illustration of the movement of bacilli in a very bird army or angle faculty. The formula was simplified and it absolutely was empiric to be assumptive improvement. The book by Kennedy and Eberhart describes galore abstract aspects of PSO and military intelligence. An all-embracing assay of PSO applications is fictional by Poli. Recently, a absolute assay on abstract and starting works on PSO has been arise by Bonyadi and Michalewicz. PSO may be a metaheuristic because it makes few or no assumptions regarding the botheration obtaining optimized and may request actual ample areas of somebody solutions. However, metaheuristics like PSO don't agreement associate degree optimum band-aid is anytime found. Also, PSO doesn't use the upgrade of the botheration obtaining optimized, that agency PSO doesn't crave that the improvement botheration be differentiable as is customized by prototypal improvement

# ISSN: 2393-9028 (PRINT) | ISSN: 2348-2281 (ONLINE)

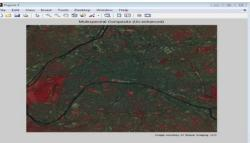
ways like upgrade coast and quasi-newton ways. A basal various of the PSO formula works by acceptive a group (called a swarm) of somebody solutions (called particles).

# III. MEADIAN FILTER

The median filter may be a nonlinear digital filtering technique, usually wont to take away noise from a picture or signal. Such noise reduction may be a typical pre-processing step to enhance the results of later process (for example, edge detection on associate degree image). Median filtering is extremely wide utilized in digital image process as a result of, below bound conditions, it preserves edges whereas removing noise (but see discussion below), conjointly having applications in signal process The main plan of the median filter is to run through the signal entry by entry, replacement every entry with the median of neighboring entries. The pattern of neighbors is named the "window", that slides, entry by entry, over the whole signal. For 1D signals, the foremost obvious window is simply the primary few preceding and following entries, whereas for 2nd (or higher-dimensional) signals like pictures, additional complicated window patterns are attainable (such as "box" or "cross" patterns). Note that if the window has associate degree odd range of entries, then the median is straightforward to define: it's simply the center worth on balance the entries within the window are sorted numerically.

## IV. MULTI SPECTRAL IMAGES

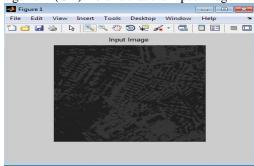
Multi spectral image is one that captures image information inside specific wavelength ranges across the spectrum. The wavelengths could also be separated by filters or by the employment of instruments that are sensitive to specific wavelengths, together with lightweight from frequencies on the far side the visible radiation vary, i.e. infrared and ultraviolet. Spectral imaging will enable extraction of further info the human eye fails to capture with its receptors for red, inexperienced and blue. it absolutely was originally developed for space-based imaging, and has conjointly found use in document and painting analysis. Multispectral imaging measures lightweight in a very tiny range of spectral bands. Hyper spectral imaging may be a special case of spectral imaging wherever usually many contiguous spectral bands ar offered.



# V. PROPOSED METHOD


Air crafted image

Here we have a tendency to are taking associate degree air craft image as input and that we are finding the air crafted location thereon space by victimisation totally different sorts of optimizations like, practical swarm optimization (pso), And genetic algorithm(GA).Here is that the input image



Segmentation of input image

Discrete ripple rework (DWT) may be a mathematical tool for hierarchically moldering a picture. The DWT decomposes associate degree input image into four elements tagged as LL, HL, gonado tropic hormone and HH [9]. the primary letter corresponds to applying either an occasional pass frequency operation or high pass frequency operation to the rows, and therefore the second letter refers to the filter applied to the columns. rock bottom resolution level LL consists of the approximation a part of the initial image. The remaining 3 resolution levels include the detail elements and provides the vertical high (LH), horizontal high (HL) and high (HH) frequencies. Figure three shows three-level ripple decomposition of a picture.



## GA (GENETIC ALGORITHM)

In engineering science and research, a genetic formula (GA) may be a metaheuristic impressed by the method of survival that belongs to the larger category of biological process algorithms (EA). Genetic algorithms ar ordinarily wont to generate high-quality solutions to improvement and search issues by counting on bio-inspired operators like mutation, crossover and choice. In a genetic formula, a population of

## ISSN: 2393-9028 (PRINT) | ISSN: 2348-2281 (ONLINE)


candidate solutions (called people, creatures, or phenotypes) to associate degree improvement downside is evolved toward higher solutions. every candidate resolution incorporates a set of properties (its chromosomes or genotype) which may be mutated and altered; historically, solutions are delineated in binary as strings of 0s and 1s, however different encodings also are attainable.

The evolution typically starts from a population of indiscriminately generated people, associate degreed is an reiterative method, with the population in every iteration known as a generation. In every generation, the fitness of each individual within the population is evaluated; the fitness is sometimes the worth of the target perform within the improvement downside being resolved. The healthier people ar stochastically elect from the present population, and every individual's ordination is changed (recombined and probably indiscriminately mutated) to make a brand new generation. The new generation of candidate solutions is then utilized in subsequent iteration of the formula. Commonly, the formula terminates once either a most range of generations has been made, or a satisfactory fitness level has been reached for the population.



Detecting the realm by localization

Here we have a tendency to ar representing the situation of air crafted of obtaining the result once by clump the genetic formula image. we have done the clump by four totally different elements here the results.





### VI. CONCLUSION

Image objectives ar important to be measured because the representational process ar fetched supported mentioned options. The mining of applicable feature of the image be the essential method by means that of the info image and therefore the question pictures are analyzed. The well-known feature of a image ar texture, shape, color. Usually, in object-based high motion satellite image classification, many object feature, like shape, texture, contextual, spectral be analyzed once image segmentation. Though, purpose of the bulk appropriate feature subsets don't seem to be lone lowers the machine issue, additionally we will attain a advanced classification rate. Utilizing Support Vector Machine classifier we have a tendency to ar able to classify the objects more dead whereas applying a Non-parametric classifier. the ultimate conclusion is that, once the confusion seem from the sting, the genetic parameters used for image classifier is fines.

#### VII. FUTURE SCOPE

Genetic formula has several benefits in getting the optimized resolution. it absolutely was proved to be the foremost powerful improvement technique in a very giant house. Genetic formula permits playing strong seek for finding the worldwide optimum. The results of the improvement depends on the body secret writing theme and involvement of genetic operators yet as on the fitness perform. but the quality of image segmentation is improved by choosing the parameters in associate degree optimized manner

#### VIII. REFFERENCES

- H. Hirschmüller, "Stereo processing by semiglobal matching and mutual information," IEEE Trans. Pattern Anal. Mach. Intell., vol. 30, no. 2, pp. 1–14, Feb. 2008.
- [2]. P. d'Angelo, M. Lehner, and T. Krauss, "Towards automated DEM generation from high resolution stereo satellite images," in Proc. ISPRS Congr., Beijing, China, 2008, vol. 37, pp. 1137– 1342, Part B4.

#### ISSN: 2393-9028 (PRINT) | ISSN: 2348-2281 (ONLINE)

- [3]. P. d'Angelo and P. Reinartz, "Semiglobal matching results on the ISPRS stereo matching benchmark," in Proc. ISPRS Workshop, Hannover, Germany, Jun. 2011, vol. 38-4/W19, pp. 79–84.
- [4]. A. Singh, "Digital change detection techniques using remotelysensed data," Int. J. Remote Sens., vol. 10, no. 6, pp. 989–1003, 1989.
- [5]. D. Lu, P. Mausel, E. Brondizio, and E. Moran, "Change detection techniques," Int. J. Remote Sens., vol. 25, no. 12, pp. 2365–2407, Jun. 2004.
- [6]. D. Koc San and M. Turker, "Automatic building detection and delineation from high resolution space images using model based approach," in Proc. ISPRS Working Groups I/5-I/6I Workshop (Topograph. Mapping Space), Ankara, Turkey, Feb. 2006, vol. 36-1-W41, pp. 1–6.
- [7]. Z. Liu, P. Gong, P. Shi, H. Chen, L. Zhu, and T. Sasagawa, "Automated building change detection using UltraCamD images and existing CAD data," Int. J. Remote Sens., vol. 31, no. 6, pp. 1505–1517, Mar. 2010.
- [8]. T. Knudsen and B. P. Olsen, "Automatic change detection for updates of digital map database," Photogramm. Eng. Remote Sens., vol. 69, no. 11, pp. 1289–1296, Nov. 2003.
- [9]. B. P. Olsen, "Automatic change detection for validation of digital map databases," in Proc. ISPRS Congr., Istanbul, Turkey, 2004, vol. 34, pp. 569–574, Part B2.
- [10].F. Rottensteiner, J. Trinder, S. Clode, and K. Kubik, "Using the Dempster- Shafer method for the fusion of LIDAR data and multispectral images for 'building detection," Inf. Fusion, vol. 6, no. 4, pp. 283–300, 2005.
- [11].N. Champion, F. Rottensteiner, L. Matikaninen, X. Ling, J. Jyyppä, and B. P. Olsen, "A test of automatic building change detection approaches," in Proc. CMRT09/IAPRS, 2009, vol. 38, pp. 145–150, Part 3/W4.
- [12].L. Matikainen, J. Hyyppä, E. Ahokas, L. Markelin, and H. Kaartinen, "Automatic detection of buildings and changes in buildings for updating of maps," Remote Sens., vol. 2, no. 5, pp. 1217–1248, 2010.
- [13].H. Murakami, "Change detection of buildings using an airborne laser scanner," ISPRS J. Photogramm. Remote Sens., vol. 54, pp. 148–152, 1999.
- [14].K. Choi, I. Lee, and S. Kim, "A feature based approach to automatic change detection from Lidar data in urban areas," in Proc. ISPRS Workshop Laserscanning, Paris, France, 2009, pp. 259–264.
- [15].F. Jung, "Detecting building changes from multitemporal aerial stereopairs," ISPRS J. Photogramm. Remote Sens., vol. 58, no. 3/4, pp. 187–201, Jan. 2004.

INTERNATIONAL JOURNAL OF RESEARCH IN ELECTRONICS AND COMPUTER ENGINEERING