


THE TRAILS COUNTRY REPORTER & PRODUCTIONS

Notice: This document was obtained directly from a city official And not through open records; it is not currently vetted as to it's accuracy, but THIS document was present at the Winnsboro Planning and Zoning Meeting on 8/20/2020 and not provided To the public in meeting materials nor is discoverable on the City website as of 9/13/2020.


37 Included Properties



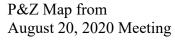
the ground survey and represents only the approximate relative location of boundaries.

OpenStreetMap (and) contributors, CC-BY-SA, Esri, HERE, Garmin, (c) Wood County Appraisal District, BIS Consulting - www.bisconsulting.com

0.1 km



Wood CAD Web Map





THE TRAILS COUNTRY REPORTER & PRODUCTIONS

Notice: This document was obtained directly from a city official And not through open records; it is not currently vetted as to it's accuracy, but THIS document was present at the Winnsboro Planning and Zoning Meeting on 8/20/2020 and not provided To the public in meeting materials nor is discoverable on the City website as of 9/13/2020.



ORDINANCE No. 1029-2020

AN ORDINANCE OF THE CITY COUNCIL OF THE CITY OF WINNSBORO, TEXAS; ESTABLISHING A HISTORIC OVERLAY DISTRICT; AMENDING ARTICLES AND SECTIONS IN THE CODE OF ORDINANCE, RESCINDING CONFLICTING PROVISIONS, PROVIDING A PENALTY CLAUSE, PROVIDING A SEVERABILITY CLAUSE AND PROVIDING AN EFFECTIVE DATE

WHEREAS, The City Council of the City of Winnsboro, Texas has determined that it is in the best interest of the City of Winnsboro for the protection, enhancement and perpetuation of landmarks; that the following articles and sections be added to the Code of Ordinances, as follows.

NOW, THEREFORE, BE IT ORDAINED BY THE CITY COUNCIL OF THE CITY OF WINNSBORO, TEXAS, AS FOLLOWS:

SECTION 1. THAT THE CODE OF ORDINANCES FOR THE CITY OF WINNSBORO, TEXAS BE AMENDED TO THE FOLLOWING:

ARTICLE 14.05 HISTORIC DISTRICTS

14.05.001 Historic Overlay Districts Purpose

The City of Winnsboro recognizes as a matter of public policy; the protection, enhancement and perpetuation of landmarks, districts of historical and cultural importance or significance is necessary to promote the economic, cultural, educational and general welfare of the public. Historic overlay districts are created to:

- Protect and enhance the landmarks and districts which represent distinctive elements of Winnsboro's historic, architectural and cultural heritage;
- (2) Foster civic pride in the accomplishments of the past;
- (3) Protect and enhance Winnsboro's attractiveness to visitors, thereby supporting and stimulating the economy;
- (4) Insure the harmonious, orderly and efficient growth and development of the city that is sensitive to its historic resources;
- (5) Promote economic prosperity and welfare of the community by encouraging the most appropriate use of historic properties within the city; and
- (6) Encourage stabilization, restoration and improvements of such properties and their values by offering incentives for rehabilitation and preservation.

14.05.002 - Purposes/Intent/Definitions

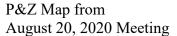
Contributing Building

A historic building that is at least 50 years old or older that retains a significant amount of its physical integrity and character defining features including location, setting, design, construction, workmanship, and/or association with historical persons or events.

Downtown Overlay District (DOD)

Establishment of the Downtown Overlay District is intended to protect the aesthetic and visual character of downtown Winnsboro through the establishment of the Downtown Overlay District.

Formatted: Space Before: Auto





THE TRAILS COUNTRY REPORTER & PRODUCTIONS

Notice: This document was obtained directly from a city official And not through open records; it is not currently vetted as to it's accuracy, but THIS document was present at the Winnsboro Planning and Zoning Meeting on 8/20/2020 and not provided To the public in meeting materials nor is discoverable on the City website as of 9/13/2020.

Residential Overlay District (ROD)

The Residential Overlay District is intended to preserve and protect historic residential structures throughout historic sections of the city.

Designated Historic District (DHD)

The Designated Historic District is intended to preserve areas, structures and landmarks of historical or cultural significance. Each designated district may have specific standards unique to the district. These may include Downtown and Residential Overlay Districts as well as existing historic structures or landmarks.

Historic Landmark Designation (HL)

The purpose of the Historic Landmark designation is to protect, preserve and enhance buildings or structures of historical, architectural or cultural importance or value to the City of Winnsboro.

Gateway Overlay District (G).

The Gateway Overlay District is intended to enhance the entry corridors to Winnsboro, Various corridors into the city are designated for the purpose of applying additional landscaping and design standards.

14.05.003 Designation of a Historic Overlay District

- (1) A Historic Overlay District may be established over any base zoning district within the city limits and may be established over more than one base zoning district.
- (2) Creation or expansion of a Historic Overlay District requires approval by the City Council, following the procedures for changes and amendments to all zoning ordinances and districts and administrative procedures in Section 34.
- (3) Consideration of Standards for a Designated Historic District.

The following shall be considered when developing standards for a Designated Historic District.

- a. The findings adopted by the City Council for a specific Designated Historic District shall define the scope of the City's interest in protecting the historic resource and shall provide the guidelines to be used, along with the applicable regulations, in considering whether to grant or deny a Certificate of Appropriateness.
- b. The Historic Preservation Commission may develop, and the City Council may approve, supplemental guidelines as it may deem necessary to implement the regulations of a particular designated historic district or the findings applicable to the designation of a particular designated historic district. Such guidelines may include, but are not limited to, the following:
 - Charts or samples of acceptable materials for siding, foundations, roofs or other parts of buildings;
 - ii. Illustrations of appropriate architectural details;
 - iii. Numerical specifications of appropriate rhythms or proportions;
 - iv. Specifications of appropriate relationships to streets, sidewalks, other structures and buildings;
 - v, Illustrations of appropriate porch treatments or entrances; or
 - vi. Illustrations of appropriate signage or street furniture.

14.05.004 Historic Overlay District Established

Historic Overlay Districts are established as follows:

Each Historic Overlay District includes all the land within the boundary of the district shown on the Official Zoning Map.

(1) Downtown Overlay District (DOD)

The Downtown Overlay District is established by the City Council to include boundaries previously established for the Winnsboro Downtown District, Ordinance 879-2010 and Ordinance 986-2018; Winnsboro Downtown Reinvestment Zone, Ordinance 757-2002 and Resolution 2001 -31; Winnsboro Main Street District, and Winnsboro Cultural Arts District Resolution 2008 -22. The Downtown Overlay District is generally bounded by Pine Street to the north, North Chestnut Street to the east, Carnegie Street to the south and North Mill Street to the West. The boundaries are depicted on the map incorporated below, and the affected (contributing buildings) are highlighted.

name 769



SPECIAL RELEASE TO THE TRAILS COUNTRY REPORTER & PRODUCTIONS

Notice: This document was obtained directly from a city official And not through open records; it is not currently vetted as to it's accuracy, but THIS document was present at the Winnsboro Planning and Zoning Meeting on 8/20/2020 and not provided To the public in meeting materials nor is discoverable on the City website as of 9/13/2020.

(2) Residential Overlay District (ROD)

A Residential Historic District was created by the City Council on both sides of West Myrtle Street from South Mill Street to South Post Oak Street. Ordinance 698-1995.

14.05.005 Certificate of Appropriateness Required

All new buildings and changes to existing contributing buildings located in a Historic Overlay District, designated as a Historic Landmark, or located in a National Register of Historic Places of the US National Park Service are subject to the Certificate of Appropriateness provisions of Section 3.14.007 of this Code. Any activity requiring review of a Certificate of Appropriateness per Section 3.14.007 of this Code will be subject to the Design Guidelines adopted by the City of Wingshoro

14.05.006 Applicability of Historic Overlay District Standards

- Each designated Historic Overlay District may have unique standards that are described in the adopting ordinance for that district.
- (2) The development and design standards contained within this Section are intended to supplement any development and design standards of an underlying base zoning district. The standards of the underlying base zoning district, as well as those of any other applicable overlay district, shall remain in effect unless superseded by specific standards of the applicable historic overlay district.
- (3) In the event of a conflict between the development regulations of the underlying zoning district and the provisions of this Section, the provisions of this Section shall apply.
- (4) Any regulations for a specific Historic Overlay District shall apply to all contributing buildings wholly contained within that district and to those portions of any property or district located within the district.
- (5) All uses permitted or conditionally permitted in the underlying zoning districts shall continue to be permitted or conditionally permitted, respectively, unless otherwise specified in the specific standard for the overlay district. The Planning and Zoning Commission shall not have the authority to approve the specific use of a site.

14.05.007 General Guidelines Applicable to All Historic Overlay Districts

- (1) The historic character of a contributing building or structure should be retained and preserved. The removal of historic materials or alteration of features and spaces that characterize a building or structure should be avoided.
- (2) Each contributing building or structure should be recognized as a physical record of its time, place and use.

 Changes that create a false sense of historical development, such as adding conjectural features or architectural elements from other structures, should not be undertaken.
- (3) Most buildings or structures change over time; those changes that have acquired historic significance in their own right should be retained and preserved.
- (4) Distinctive features, finishes and construction techniques or examples of craftsmanship that characterize a building or structure should be preserved.
- (5) Deteriorated historic features should be repaired rather than replaced. Where the severity of deterioration requires replacement of a distinctive feature, the new feature should match the old in design, color, texture and other visual qualities and, where possible, materials. Replacement of missing features shall be substantiated by documentary, physical or pictorial evidence.
- (6) Chemical or physical treatments, such as sandblasting, that cause damage to historic materials should not be used. The surface cleaning of structures, if appropriate, should be undertaken using the gentlest means possible.
- (7) Significant archeological resources affected by a project should be protected and preserved. If such resources must be disturbed, mitigation measures should be undertaken.
- (8) New additions, exterior alterations or related new construction should not destroy historic materials that characterize the building or structure. The new work should be differentiated from the old and shall be compatible with the massing, size, scale and architectural features to protect the historic integrity of the building or structure and its environment.

Deleted: properties or structures



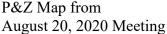
SPECIAL RELEASE TO THE TRAILS COUNTRY REPORTER & PRODUCTIONS

,			
I			
	(9) New additions and adjacent or related new construction should be undertaken in such a manner that if removed		
	in the future, the essential form and integrity of the historic property and its environment would be unimpaired.		
	(10) Maintaining and repairing features is preferred over replacing features as to maintain the high-quality		
	materials, character, and embodied energy of historic buildings and to reduce the amount of waste that goes to		
	a landfill. However, if features are deteriorated beyond repair, in-kind replacement using new components that		
	match the original in form, finish, and materials is favored. Substitute materials should be used only on a		
	limited basis, and only when they will match the appearance and general properties of the historic material and		
	will not damage the historic resource.		
	14.05.008 Demolition by Neglect		
1	(1) An owner of a <u>contributing</u> building or structure designated as a historic landmark or located in a historic overlay	Deleted:	
•	district, or person with interest in the real property, shall not allow such structure to fall into a serious state of	Deleted:	
	disrepair so as to result in deterioration which would, in the judgment of the Historic Preservation Officer and		
	the Building Official, produce a detrimental effect upon the life and character of the structure itself.		
	(2) The Building Official and Historic Preservation Officer of the City of Winnsboro shall determine the "serious state		
	of disrepair" in accordance with the most current form of the International Property Maintenance Code.		
	Examples of such deterioration include, but are not limited to, the following:		
	i. Deterioration of walls or other vertical supports;		
	ii. Deterioration of roofs or other horizontal members;		
	iii. Deterioration of exterior chimneys;		
	iv. Deterioration or crumbling of exterior stucco or mortar;		
	v. Ineffective waterproofing of exterior walls, roof or foundations, including broken windows or doors;		
	Deterioration of exterior walls, doors, windows or other means of interior access, creating danger of		
	trespassing;		
	 Deterioration of plumbing and electrical systems affecting the exterior of the structure; or a hazardous 		
	condition resulting from the deterioration of any exterior feature, which might indicate that demolition is		
	necessary for the public safety.		
	(3) A property owner, or person with interest in the real property, who is in violation of this Section shall be subject		
1	to enforcement measures under Section 3.09 of this Code.	Deleted: 02.005	
	(4) Should compliance with this Section require more than ordinary maintenance and repair, the provisions of		
	Section 3.13, Certificate of Appropriateness, shall be applicable.		
	14.05.009 Standards Specific to the Downtown Overlay District		
ı	This Section contains specific development and design standards applicable to contributing buildings located in the	Deleted: properties)
	Downtown Overlay District of the City of Winnsboro.		
	(1) Design and Paint Colors		
	See Section 3.14.008 ARCHITECTURAL ELEMENTS in this Code.		
	(2) Building Height Building height in the Downtown Overlay District shall not exceed 40 feet, unless a Certificate of		
	Appropriateness is approved by Planning and Zoning Commission in accordance with the procedures set forth in Section 3.14.008 of this Code.		
	(3) Setbacks		
	Building setbacks adjacent to public rights-of-way in the Downtown Overlay District shall generally be assumed		
	to be zero feet or "built to" the right-of-way line. Such setbacks shall be reviewed on a case-by-case basis in		
	accordance with the adopted Design Guidelines.		
	accordance with the adopted besign Guidelines. (4) Signs		
	The sign standards shall be those contained within the Section 3.11 of this code and apply to the Downtown		
	Overlay District. In the event that no standards exist, the standards in this Code shall apply, and may be modified		
	in order to more accurately reflect the express language or the intent of the design guidelines in regard to signs.		



SPECIAL RELEASE TO THE TRAILS COUNTRY REPORTER & PRODUCTIONS

I	SECTION 2. SEVERABILITY CLAUSE: It is hereby declared to be the intention of the City Council that the phrases, clauses, sentences, paragraphs and sections of this ordinance are severable, and if any phrase, clause, sentence, paragraph or section of this ordinance shall be declared unconstitutional by the valid judgment or decree of any court of competent jurisdiction, such unconstitutionality shall not affect any of the remaining phrases, clauses, sentences, paragraphs and sections of this ordinance, since the same would have been enacted by the City Council without the incorporation of this ordinance		
of any such unconstitutional phrase, clause, sentence, paragraph or section.			
	SECTION 3. PENALTY CLAUSE:		
	(1) A person who violates a provision of this chapter, or who fails to perform an act required of the person by this chapter, commits and offense. A person commits a separate offense each day or portion of a day which a violation is committed permitted or continued.		
	(2) Criminal penalties.		
	a. An offense under this chapter is punishable by a fine not to exceed \$2,000.		
	SECTION 4. REPEALING CLAUSE:		
	Any provision of any prior ordinance of the City whether codified or uncodified, which are in conflict with any provisions of the Ordinance, are hereby repealed to the extent of the conflict, but all other provisions of the ordinances of the City whether codified or uncodified, which are not in conflict with the provisions of this Ordinance, shall remain in full force and effect.		
	SECTION 5. EFFECTIVE DATE:		
	This Ordinance shall become effective immediately upon its passage.		
	PASSED AND APPROVED this the, 2020	Deleted: 11th day of August	
	Approved: Attest:		
	Brenda Shirley, Mayor Pro-Tem Angie Pike, City Secretary		





SPECIAL RELEASE TO THE TRAILS COUNTRY REPORTER & PRODUCTIONS

Notice: This document was obtained directly from a city official And not through open records; it is not currently vetted as to it's accuracy, but THIS document was present at the Winnsboro Planning and Zoning Meeting on 8/20/2020 and not provided To the public in meeting materials nor is discoverable on the City website as of 9/13/2020.

Suggestions for Historic Overlay District Ordinance and Historic Preservation Ordinance

Ordinance 1029-2020 Historic Overlay District

- Section 15.05.002 Add definition <u>Contributing building</u> shall mean a historic building that is
 at least 50 years old or older that retains a significant amount of its physical integrity and
 character defining features including location, setting, design, construction, workmanship,
 and/or association with historical persons or events. These are the only buildings which are
 impacted by this ordinance.
- Section 14.05.004 Historic Overlay District Established Add visual designation of contributing buildings on historic district map.
- Section 14.05.005 Certificate of Appropriateness Add "contributing"
- Section 14.05.005 Applicability of Historic Overlay District Standards Add "contributing buildings"
- 14.05.007 General Guidelines Applicable to All Historic Overlay Districts Add "contributing"
- 14.05.008 Demolition by Neglect Add "contributing" and add Section 3.09 Substandard Building Ordinance reference.
- 14.05.009 Standards Specific to the Downtown Overlay District Add "contributing buildings"
- Section 5 Passed and Approved date TDB

Ordinance 1030-2020 - Historic Preservation Ordinance

 Section 3.14.002: DEFINITIONS (For the purpose of regulating structures within the historic district) – Add numerous definitions for clarity



SPECIAL RELEASE TO
THE TRAILS COUNTRY REPORTER & PRODUCTIONS

- Section 3.14.004: HISTORIC PRESERVATION COMMISSION
 - Section A Increase membership from 7 to 9, owners of "contributing building", add board member from WCA, business owner operating in a contributing building, add member of WEDC Board.
 - Section E Add authority of HPC
- Section 3.14.006: CERTIFICATES OF APPROPRIATENESS FOR ALTERATION AND/OR NEW CONSTRUCTION – Add parameters for requirements of the certificate of appropriateness.
- Section 5 Passed and Approved date TDB



THE TRAILS COUNTRY REPORTER & PRODUCTIONS

SPECIAL RELEASE TO

Notice: This document was obtained directly from a city official And not through open records; it is not currently vetted as to it's accuracy, but THIS document was present at the Winnsboro Planning and Zoning Meeting on 8/20/2020 and not provided To the public in meeting materials nor is discoverable on the City website as of 9/13/2020.

ORDINANCE No. 1030-2020

AN ORDINANCE OF THE CITY COUNCIL OF THE CITY OF WINNSBORO, TEXAS;
ESTABLISHING HISTORIC DOWNTOWN PRESERVATION REQUIREMENTS;
AMENDING ARTICLES AND SECTIONS IN THE CODE OF ORDINANCE, RESCINDING
CONFLICTING PROVISIONS, PROVIDING A PENALTY CLAUSE, PROVIDING A
SEVERABILITY CLAUSE; REPEALING CLAUSE; AND PROVIDING AN EFFECTIVE DATE

WHEREAS, the City Council of the City of Winnsboro, Texas has determined that it is in the best interest of the City of Winnsboro for the protection, enhancement and perpetuation of landmarks; that the following articles and sections be added to the Code of Ordinances, as follows.

NOW, THEREFORE, BE IT ORDAINED BY THE CITY COUNCIL OF THE CITY OF WINNSBORO, TEXAS, AS FOLLOWS:

SECTION 1. THAT THE CODE OF ORDINANCES FOR THE CITY OF WINNSBORO, TEXAS BE AMENDED TO THE FOLLOWING:

ARTICLE 3.14 Historic Downtown Preservation SECTION 3.14.001: PURPOSE

WHEREAS, Chapter 211 of the Texas Local Government Code provides that cities may adopt regulations for designated places and areas of historical, cultural, or architectural importance and significance;

The City Council of Winnsboro hereby declares as a matter of public policy, that the protection, enhancement, and perpetuation of landmarks or districts of historical and cultural importance and significance is necessary to promote the economic, cultural, educational and general welfare of the public. This act strives to do the following:

- a. Promote and enhance the historic resources of Winnsboro by maintaining landmarks and districts which
 represent distinctive elements of Winnsboro's historic, architectural and cultural heritage.
- Promote economic prosperity and welfare of the community by encouraging the rehabilitation, maintenance and use of historic properties.
- Foster civic pride in our shared heritage as one of Texas' oldest cities, which benefits from a wealth of historic
 architectural and cultural resources.
- d. Enhance Winnsboro's attractiveness to residents and visitors, thereby supporting and stimulating the economic benefits of local commerce and tourism.

SECTION 3.14.002: DEFINITIONS (For the purpose of regulating structures within the historic district)

Architectural Details:

Shall mean the small details like moldings, carved woodwork, etc. that add character to a building.

Formatted: Font: Not Bold



SPECIAL RELEASE TO THE TRAILS COUNTRY REPORTER & PRODUCTIONS

all mean any act or process that changes one of more historic, architectural, or physical features of an area, site,	Formatted: Font: Not Bold
ice, and/or structure including, but not limited to the erection, construction, reconstruction or removal of any	
ucture.	
plicant:	
person seeking a designation or authorization under this Chapter or the person's designated and duly authorized ent or representative. This term may include the property owner, occupant of the site, the Historic Preservation mmission ("HPC") or City Historical/Heritage Commission.	Formatted: Font: Not Bold
purtenant Features:	
atures that define the design of a building or property including but not limited to porches, railings; columns,	Formatted: Font: Not Bold
utters, steps, fences, attic vents, sidewalks, driveways, garages, carports, outbuildings, gazebos, and arbors,	
y locale where there is physical evidence of past human activity that is either prehistoric or historic in age.	Formatted: Font: Not Bold
ilding:	
fers to a dwelling, such as a house, barn, church, hotel, or similar structure created to shelter any form of human invity. The term may also be used to refer to a historically and functionally related unit, such as a courthouse and long the term also includes making making manifestived homes, and industrial housing.	Formatted: Font: Not Bold
tivity. The term may also be used to refer to a historically and functionally related unit, such as a courthouse and lor a house and barn. The term also includes mobile homes, manufactured homes, and industrial housing.	Moved down [1]: Downtown Historic District (DHD): The downtown area bordered on the north by Pine, south
tivity. The term may also be used to refer to a historically and functionally related unit, such as a courthouse and	Moved down [1]: Downtown Historic District (DHD): ¶ The downtown area bordered on the north by Pine, south by Carnegie (north side); east by Chestnut, west by Mill, and all property contained therein shall be considered for landmark status. ¶ Rehabilitation/Alteration: ¶ Any physical change to the exterior appearance of a
triticate of Appropriateness (COA): A permit obtained from the Historic Preservation Officer (HPO) for the City of Winnsboro certifying that the proposed improvements meet City code requirements and have been approved by the Historic Preservation Commission of the City of Winnsboro. Certified Local Government	Moved down [1]: Downtown Historic District (DHD): ¶ The downtown area bordered on the north by Pine, south by Carnegie (north side); east by Chestnut, west by Mill, and all property contained therein shall be considered for landmark status. ¶ Rehabilitation/Alteration: ¶ Any physical change to the exterior appearance of a building or structure as seen from the public right-of-way, including but not limited to certain miscellaneous modifications not requiring a permit from the City of
rifficate of Appropriateness (COA): A permit obtained from the Historic Preservation Officer (HPO) for the City of Winnsboro certifying that the proposed improvements meet City code requirements and have been approved by the Historic Preservation Commission of the City of Winnsboro. Certified Local Government A local government certified or approved by the State Historic Preservation Office (SHPO), which has an appointed commission to oversee the survey and inventory of historic resources, to review areas for historically	Moved down [1]: Downtown Historic District (DHD): ¶ The downtown area bordered on the north by Pine, south by Carnegie (north side); east by Chestnut, west by Mill, and all property contained therein shall be considered for landmark status. ¶ Rehabilitation/Alteration: ¶ Any physical change to the exterior appearance of a building or structure as seen from the public right-of-way, including but not limited to certain miscellaneous modifications not requiring a permit from the City of Winnsboro.
trifficate of Appropriateness (COA): A permit obtained from the Historic Preservation Officer (HPO) for the City of Winnsboro certifying that the proposed improvements meet City code requirements and have been approved by the Historic Preservation Commission of the City of Winnsboro. Certified Local Government A local government certified or approved by the State Historic Preservation Office (SHPO), which has an appointed commission to oversee the survey and inventory of historic resources, to review areas for historically significant structures, and to develop and maintain community planning and education programs. Contributing Building	Moved down [1]: Downtown Historic District (DHD): ¶ The downtown area bordered on the north by Pine, south by Carnegie (north side); east by Chestnut, west by Mill, and all property contained therein shall be considered for landmark status. ¶ Rehabilitation/Alteration: ¶ Any physical change to the exterior appearance of a building or structure as seen from the public right-of-way including but not limited to certain miscellaneous modifications not requiring a permit from the City of
trifficate of Appropriateness (COA): A permit obtained from the Historic Preservation Officer (HPO) for the City of Winnsboro certifying that the proposed improvements meet City code requirements and have been approved by the Historic Preservation Commission of the City of Winnsboro. Certified Local Government A local government certified or approved by the State Historic Preservation Office (SHPO), which has an appointed commission to oversee the survey and inventory of historic resources, to review areas for historically significant structures, and to develop and maintain community planning and education programs.	Moved down [1]: Downtown Historic District (DHD): 1 The downtown area bordered on the north by Pine, south by Carnegie (north side): east by Chestnut, west by Mill, and all property contained therein shall be considered for landmark status. 1 Rehabilitation/Alteration: 1 Any physical change to the exterior appearance of a building or structure as seen from the public right-of-way, including but not limited to certain miscellaneous modifications not requiring a permit from the City of Winnsboro.
trifficate of Appropriateness (COA): A permit obtained from the Historic Preservation Officer (HPO) for the City of Winnsboro certifying that the proposed improvements meet City code requirements and have been approved by the Historic Preservation Commission of the City of Winnsboro. Certified Local Government A local government certified or approved by the State Historic Preservation Office (SHPO), which has an appointed commission to oversee the survey and inventory of historic resources, to review areas for historically significant structures, and to develop and maintain community planning and education programs. Contributing Building Shall mean a historic building that is at least 50 years old or older that retains a significant amount of its physical integrity and character defining features including location, setting, design, construction, workmanship, and/or	Moved down [1]: Downtown Historic District (DHD): ¶ The downtown area bordered on the north by Pine, south by Carnegie (north side); east by Chestnut, west by Mill, and all property contained therein shall be considered for landmark status. ¶ Rehabilitation/Alteration: ¶ Any physical change to the exterior appearance of a building or structure as seen from the public right-of-way, including but not limited to certain miscellaneous modifications not requiring a permit from the City of Winnsboro.



SPECIAL RELEASE TO
THE TRAILS COUNTRY REPORTER & PRODUCTIONS

approval of the guidelines by the City Council.	
Design Review:	Formatted: Font: Bold
The decision making process conducted by the heritage preservation board or an appointed heritage preservation officer that is guided by established terms.	
Demolition by Neglect:	Formatted: Font: Bold
Allowing a building to fall into such a state of disrepair that it becomes necessary or desirable to demolish it.	-
Downtown Historic District (DHD):	(Moved (insertion) [1]
The downtown area bordered on the north by Pine, south by Carnegie (north side); east by Chestnut, west by Mill, and all property contained therein shall be considered for landmark status.	
Exterior Architectural Feature:	Formatted: Font: Bold
Shall mean but not be limited to architectural style and general arrangement of such portion of the exterior of a structure as is designed to be open to the view from a public way.	Formatted: Indent: Left: 0.25"
Façade: The entire building front including the parapet.	Formatted: Font: Bold
Historic Preservation Commission (HPC):	Formatted: Font: Bold
The seven member Board established under this ordinance and appointed by City Council.	
Historic Designations:	Formatted: Font: Bold
A STATE OF THE PARTY OF THE PAR	
An official recognition of the significance of a building, property or district. Designation can occur on three different	Formatted: Font: Bold
	Formatted: Font: Bold Formatted: Font: Bold
evels:	Formatted: Font: Bold
levels:	Formatted: Font: Bold Formatted: Font: Bold
Federal - The National Register of Historic Places (for both Individual buildings and entire districts);	Formatted: Font: Bold Formatted: Font: Bold Formatted: Indent: First line: 0.25*
Federal - The National Register of Historic Places (for both Individual buildings and entire districts);	Formatted: Font: Bold Formatted: Font: Bold Formatted: Indent: First line: 0.25* Formatted: Font: Bold
Federal - The National Register of Historic Places (for both individual buildings and entire districts); State - Recorded Texas Historic landmarks (only for individual buildings) and State Archeological Landmarks; or	Formatted: Font: Bold Formatted: Font: Bold Formatted: Indent: First line: 0.25* Formatted: Font: Bold Formatted: Indent: First line: 0.25*
Federal - The National Register of Historic Places (for both individual buildings and entire districts); State - Recorded Texas Historic landmarks (only for individual buildings) and State Archeological Landmarks; or Local - designated under a municipal historic ordinance either individually as a landmark or as a locally	Formatted: Font: Bold Formatted: Font: Bold Formatted: Indent: First line: 0.25* Formatted: Font: Bold Formatted: Indent: First line: 0.25*
Federal - The National Register of Historic Places (for both individual buildings and entire districts); State - Recorded Texas Historic landmarks (only for individual buildings) and State Archeological Landmarks; or • Local - designated under a municipal historic ordinance either individually as a landmark or as a locally designated district.	Formatted: Font: Bold Formatted: Font: Bold Formatted: Indent: First line: 0.25* Formatted: Font: Bold Formatted: Indent: First line: 0.25* Formatted: Font: Bold Formatted: Indent: Left: 0.5*
Federal - The National Register of Historic Places (for both individual buildings and entire districts); State - Recorded Texas Historic landmarks (only for individual buildings) and State Archeological Landmarks; or Local - designated under a municipal historic ordinance either individually as a landmark or as a locally designated district. Historic Districts:	Formatted: Font: Bold Formatted: Font: Bold Formatted: Indent: First line: 0.25* Formatted: Font: Bold Formatted: Indent: First line: 0.25* Formatted: Font: Bold Formatted: Indent: Left: 0.5*



THE TRAILS COUNTRY REPORTER & PRODUCTIONS

SPECIAL RELEASE TO

Notice: This document was obtained directly from a city official And not through open records; it is not currently vetted as to it's accuracy, but THIS document was present at the Winnsboro Planning and Zoning Meeting on 8/20/2020 and not provided To the public in meeting materials nor is discoverable on the City website as of 9/13/2020.

Historic Preservation:	Formatted: Font: Bold
The protection, reconstruction, rehabilitation, repair and restoration of places and structures of historic, architectural, or archeological Significance.	
Historic Rehabilitation:	Formatted: Font: Bold
The process of returning a property to a state of utility, through repair or alteration, which makes possible an efficient contemporary use while preserving those portions and features of the property which are significant to its historic, architectural, and cultural values.	
Historic Resource:	Formatted: Font: Bold
Any building, structure, object or site that is 50 years or older or any resource that has been identified as a high or medium priority because of its unique history or architectural characteristics.	
Historic Resources Survey:	Formatted: Font: Bold
A systematic, detailed examination of an area designed to gather information about histone properties sufficient to evaluate them against predetermined criteria of significance.	
Integrity:	Formatted: Font: Bold
The authenticity of a property's historic identity, evidenced by survival of physical characteristics that existed during the property's historic or prehistoric period.	
Inventory:	Formatted: Font: Bold
A list of historic properties that have been identified and evaluated as meeting specified criteria of significance.	
Local Historic District:	Formatted: Font: Bold
A geographically and locally defined are that possesses a significant concentration, linkage, or continuity of buildings, objects, sites, structures, of landscapes united by past events, periods, or styles of architecture, and that, by reason of such factors, constitute a district section of the City. Historic sites within a local district need not be contiguous. for an area to constitute a district. All sites, buildings, and structures within a local historic district, whether individually contributing or not are subject to the regulations of the district.	
Local Historic Landmark:	Formatted: Font: Bold
Any site, building, structure, or landscape of historic significance that receives designation by the City pursuant to	
this Chapter.	
Minor Alterations:	Formatted: Font: Bold
The installation or alteration to awnings, fences, gutters, downspouts, and incandescent lighting fixtures; restoration	

of original architectural features that constitute a change from the existing condition; alterations to signs; and additions and changes not visible from any street to the rear of the main structure or to an accessory structure.



SPECIAL RELEASE TO
THE TRAILS COUNTRY REPORTER & PRODUCTIONS

National Register of Historic Places:		Formatted: Font: Bold	
The nation's official list of buildings, districts, and sites (in	ncluding structures and objects) significant in American		
nistory and culture, architecture, archeology, and engine	ering maintained by the National Park Service and		
administered on a state-wide basis by the Texas Historica	al Commission. Restrictions on these properties exist only		
when there is an undertaking that uses federal funds or t	that requires a federal permit or license.		
Object:		Formatted: Font: Bold	
A physical item associated with a specific setting or envir	conment that is movable by nature or design such as		
tatuary in a designed landscape. The term object is used	to distinguish from buildings and structures those		
constructions that are primarily artistic in nature or are r	elatively small in scale and simply constructed.		
	The second secon		
Order of Demolition:		Formatted: Font: Bold	
An order issued by the Heritage Preservation Board Indic	rating approval of plans for demplision of a designated		
andmark or property within a designated district.	ating approval of plans for demolition of a designated		
Grand with a designated district.			
Ordinary Maintenance:		Formatted: Font: Bold	
The state of the s		Pormatted: Portt: Bold	
Repair of any exterior or architectural feature of a landm	ark or property within a historic district which does not		
nvolve a change to the architectural or historic value, st	vie or general design. In-kind replacement or repair is		
ncluded in this definition of ordinary maintenance			
included in this definition of ordinary maintenance.			
ncluded in this definition of ordinary maintenance.			
		Committee Company	
Overlay District:		Formatted: Font: Bold	
Overlay District: Zoning, applied over one or more other districts, created	a second, mapped zone that is superimposed over the	Formatted: Font: Bold	
Overlay District: Zoning, applied over one or more other districts, creates conventional zoning districts, Overlay district typically properties.	a second, mapped zone that is superimposed over the ovide for a higher level of regulations in certain areas such	Formatted: Font: Bold	
Overlay District: Zoning, applied over one or more other districts, creates conventional zoning districts. Overlay district typically pro	a second, mapped zone that is superimposed over the ovide for a higher level of regulations in certain areas such stricts. But may also be used to permit exceptions or less	Formatted: Font: Bold	
Overlay District: Zoning, applied over one or more other districts, creates conventional zoning districts. Overlay district typically pro as transit station areas, downtown areas, and historic dis- restrictive standards (fewer parking spaces in a downtown	a second, mapped zone that is superimposed over the ovide for a higher level of regulations in certain areas such	Formatted: Font: Bold	
Overlay District: Zoning, applied over one or more other districts, creates conventional zoning districts. Overlay district typically pro	a second, mapped zone that is superimposed over the ovide for a higher level of regulations in certain areas such stricts. But may also be used to permit exceptions or less	Formatted: Font: Bold	
Overlay District: Zoning, applied over one or more other districts, creates conventional zoning districts. Overlay district typically pro as transit station areas, downtown areas, and historic dis- restrictive standards (fewer parking spaces in a downtown	a second, mapped zone that is superimposed over the ovide for a higher level of regulations in certain areas such stricts. But may also be used to permit exceptions or less	Formatted: Font: Bold	
Overlay District: Zoning, applied over one or more other districts, creates conventional zoning districts. Overlay district typically pross transit station areas, downtown areas, and historic districtive standards (fewer parking spaces in a downtow development area).	a second, mapped zone that is superimposed over the ovide for a higher level of regulations in certain areas such stricts. But may also be used to permit exceptions or less	Formatted: Font: Bold	
Overlay District: Zoning, applied over one or more other districts, creates conventional zoning districts. Overlay district typically pro as transit station areas, downtown areas, and historic dis- restrictive standards (fewer parking spaces in a downtown	a second, mapped zone that is superimposed over the ovide for a higher level of regulations in certain areas such stricts. But may also be used to permit exceptions or less	Formatted: Font: Bold Formatted: Font: Bold	
Overlay District: Zoning, applied over one or more other districts, creates conventional zoning districts. Overlay district typically prass transit station areas, downtown areas, and historic disrestrictive standards (fewer parking spaces in a downtow development area).	a second, manned zone that is superimposed over the ovide for a higher level of regulations in certain areas such stricts, but may also be used to permit exceptions or less yn or transit station area, or more density in an economic		
Overlay District: Coning, applied over one or more other districts, createst conventional zoning districts. Overlay district typically prosess transit station areas, downtown areas, and historic districtive standards (fewer parking spaces in a downtown development area). Owner: The individual, corporation, partnership, or other legal en	a second, mapped zone that is superimposed over the ovide for a higher level of regulations in certain areas such stricts, but may also be used to permit exceptions or less on or transit station area, or more density in an economic entity in whom is vested the ownership, dominion, or title of		
Overlay District: Zoning, applied over one or more other districts, creates conventional zoning districts. Overlay district typically prosess transit station areas, downtown areas, and historic discretive standards (fewer parking spaces in a downtown development area). Owner: The individual, corporation, partnership, or other legal encoperty and who is responsible for payment of ad valors.	a second, manned zone that is superimposed over the ovide for a higher level of regulations in certain areas such stricts, but may also be used to permit exceptions or less yn or transit station area, or more density in an economic		
Overlay District: Coning, applied over one or more other districts, createst conventional zoning districts. Overlay district typically prosess transit station areas, downtown areas, and historic districtive standards (fewer parking spaces in a downtown development area). Owner: The individual, corporation, partnership, or other legal en	a second, mapped zone that is superimposed over the ovide for a higher level of regulations in certain areas such stricts, but may also be used to permit exceptions or less on or transit station area, or more density in an economic entity in whom is vested the ownership, dominion, or title of		
Overlay District: Zoning, applied over one or more other districts, creates conventional zoning districts. Overlay district typically prosess transit station areas, downtown areas, and historic discretive standards (fewer parking spaces in a downtown development area). Owner: The individual, corporation, partnership, or other legal encoperty and who is responsible for payment of ad valors.	a second, mapped zone that is superimposed over the ovide for a higher level of regulations in certain areas such stricts, but may also be used to permit exceptions or less on or transit station area, or more density in an economic entity in whom is vested the ownership, dominion, or title of		
Overlay District: Zoning, applied over one or more other districts, creates conventional zoning districts. Overlay district typically or as transit station areas, downtown areas, and historic districtive standards (fewer parking spaces in a downtown development area). Downer: The individual, corporation, partnership, or other legal encoperty and who is responsible for payment of ad valorem taxes.	a second, mapped zone that is superimposed over the ovide for a higher level of regulations in certain areas such stricts, but may also be used to permit exceptions or less on or transit station area, or more density in an economic entity in whom is vested the ownership, dominion, or title of	Formatted: Font: Bold	
Overlay District: Zoning, applied over one or more other districts, creates conventional zoning districts. Overlay district typically prays transit station areas, downtown areas, and historic districtive standards (fewer parking spaces in a downtown development area). Downer: The individual, corporation, partnership, or other legal enderproperty and who is responsible for payment of ad valored responsible for payment of advalored responsible for payment of adval	a second, mapped zone that is superimposed over the ovide for a higher level of regulations in certain areas such stricts, but may also be used to permit exceptions or less you or transit station area, or more density in an economic natity in whom is vested the ownership, dominion, or title of em taxes on that property; including a Lessor or Lessee if		
Overlay District: Zoning, applied over one or more other districts, creates conventional zoning districts. Overlay district typically or as transit station areas, downtown areas, and historic districtive standards (fewer parking spaces in a downtown development area). Downer: The individual, corporation, partnership, or other legal encoperty and who is responsible for payment of ad valored taxes. Preservation:	a second, manped zone that is superimposed over the ovide for a higher level of regulations in certain areas such stricts, but may also be used to permit exceptions or less on or transit station area, or more density in an economic entity in whom is vested the ownership, dominion, or title of the em taxes on that property; including a Lessor or Lessee if	Formatted: Font: Bold	
Overlay District: Zoning, applied over one or more other districts, creates conventional zoning districts. Overlay district typically prays transit station areas, downtown areas, and historic districtive standards (fewer parking spaces in a downtown development area). Owner: The individual, corporation, partnership, or other legal encoperty and who is responsible for payment of ad valore responsible for payment of ad valorem taxes. Preservation: The stabilization of an historic building, its materials and deterioration. Preservation focuses on the maintenance is a superior of the maintenance in the stabilization of the maintenance.	a second, mapped zone that is superimposed over the ovide for a higher level of regulations in certain areas such stricts, but may also be used to permit exceptions or less on or transit station area, or more density in an economic antity in whom is vested the ownership, dominion, or title of the em taxes on that property; including a Lessor or Lessee if the features in their present condition to prevent future and repair of existing historic materials and retention of a	Formatted: Font: Bold	
Overlay District: Zoning, applied over one or more other districts, creates conventional zoning districts. Overlay district typically prays transit station areas, downtown areas, and historic districtive standards (fewer parking spaces in a downtown development area). Owner: The individual, corporation, partnership, or other legal encoperty and who is responsible for payment of ad valore responsible for payment of ad valorem taxes. Preservation: The stabilization of an historic building, its materials and deterioration. Preservation focuses on the maintenance is a superior of the maintenance in the stabilization of the maintenance.	a second, mapped zone that is superimposed over the ovide for a higher level of regulations in certain areas such stricts, but may also be used to permit exceptions or less on or transit station area, or more density in an economic antity in whom is vested the ownership, dominion, or title of the em taxes on that property; including a Lessor or Lessee if the features in their present condition to prevent future and repair of existing historic materials and retention of a	Formatted: Font: Bold	
Overlay District: Zoning, applied over one or more other districts, creates conventional zoning districts. Overlay district typically or as transit station areas, downtown areas, and historic districtive standards (fewer parking spaces in a downtown development area). Downer: The individual, corporation, partnership, or other legal encoperty and who is responsible for payment of ad valored taxes. Preservation:	a second, mapped zone that is superimposed over the ovide for a higher level of regulations in certain areas such stricts, but may also be used to permit exceptions or less on or transit station area, or more density in an economic antity in whom is vested the ownership, dominion, or title of the em taxes on that property; including a Lessor or Lessee if the features in their present condition to prevent future and repair of existing historic materials and retention of a	Formatted: Font: Bold	
Overlay District: Coning, applied over one or more other districts, creates conventional zoning districts. Overlay district typically prosest transit station areas, downtown areas, and historic districtive standards (fewer parking spaces in a downtown development area). Owner: The individual, corporation, partnership, or other legal encroperty and who is responsible for payment of ad valore responsible for payment of ad valorem taxes. Preservation: The stabilization of an historic building, its materials and deterioration. Preservation focuses on the maintenance corporerty's form as it has evolved over time, (Protection a	a second, mapped zone that is superimposed over the ovide for a higher level of regulations in certain areas such stricts, but may also be used to permit exceptions or less on or transit station area, or more density in an economic antity in whom is vested the ownership, dominion, or title of the em taxes on that property; including a Lessor or Lessee if the features in their present condition to prevent future and repair of existing historic materials and retention of a	Formatted: Font: Bold	
Overlay District: Coning, applied over one or more other districts, creates conventional zoning districts. Overlay district typically prosest transit station areas, downtown areas, and historic districtive standards (fewer parking spaces in a downtown development area). Owner: The individual, corporation, partnership, or other legal encroperty and who is responsible for payment of ad valore responsible for payment of ad valorem taxes. Preservation: The stabilization of an historic building, its materials and deterioration. Preservation focuses on the maintenance corporerty's form as it has evolved over time, (Protection a	a second, mapped zone that is superimposed over the ovide for a higher level of regulations in certain areas such stricts, but may also be used to permit exceptions or less on or transit station area, or more density in an economic antity in whom is vested the ownership, dominion, or title of the em taxes on that property; including a Lessor or Lessee if the features in their present condition to prevent future and repair of existing historic materials and retention of a	Formatted: Font: Bold	
Overlay District: Coning, applied over one or more other districts, creates conventional zoning districts. Overlay district typically prosest transit station areas, downtown areas, and historic districtive standards (fewer parking spaces in a downtown development area). Owner: The individual, corporation, partnership, or other legal encroperty and who is responsible for payment of ad valore responsible for payment of ad valorem taxes. Preservation: The stabilization of an historic building, its materials and deterioration. Preservation focuses on the maintenance corporerty's form as it has evolved over time, (Protection a	a second, mapped zone that is superimposed over the ovide for a higher level of regulations in certain areas such stricts, but may also be used to permit exceptions or less on or transit station area, or more density in an economic antity in whom is vested the ownership, dominion, or title of the em taxes on that property; including a Lessor or Lessee if the features in their present condition to prevent future and repair of existing historic materials and retention of a	Formatted: Font: Bold Formatted: Font: Bold	
Coning, applied over one or more other districts, created conventional zoning districts. Overlay district typically pray as transit station areas, downtown areas, and historic districtive standards (fewer parking spaces in a downtown development area). Cowner: The individual, corporation, partnership, or other legal encroperty and who is responsible for payment of ad valor taxes.	a second, manped zone that is superimposed over the ovide for a higher level of regulations in certain areas such stricts, but may also be used to permit exceptions or less on or transit station area, or more density in an economic mitty in whom is vested the ownership, dominion, or title of the em taxes on that property; including a Lessor or Lessee if the features in their present condition to prevent future and repair of existing historic materials and retention of a and Stabilization have now been consolidated under this	Formatted: Font: Bold	



THE TRAILS COUNTRY REPORTER & PRODUCTIONS

SPECIAL RELEASE TO

Reconstruction:	Formatted: Font: Bold
The act or process of reproducing by new construction the exact form and detail of a vanished building as it	
appeared at a specific period of time. A technique used earlier in the 20th century, reconstruction is rarely used	
today because of the preference to use limited financial resources to preserve existing historic buildings.	
Recorded Texas Historical Landmark:	Formatted: Font: Bold
family	Formatted: Forit: Bold
A state designation for buildings important for their historical associations and which have retained a high degree of their original historic fabric. They must be at least 50 years of age and retain their original exterior appearance. State	
historical landmarks receive greater legal protection than National Register of Historic Places designations.	
The state of the s	
Rehabilitation:	Formatted: Font: Bold
The act or process of returning a property to a state of utility through repair or alteration that makes possible an efficient contemporary use while preserving those portions or features of the property that are significant to its historical, architectural, and cultural values.	
	G-11-12-11
Restoration: Returning a property to a state indicative of a particular period of time in its history, while removing evidence of	Formatted: Font: Bold
Secretary of the Interior Standards for Rehabilitation: The standards established by the Secretary of the Interior for advising federal agencies on the	Formatted: Font: Bold
	Formatted: Font: Bold
Secretary of the Interior Standards for Rehabilitation; The standards established by the Secretary of the Interior for advising federal agencies on the preservation/rehabilitation of historic properties listed or eligible for listing on the National Register of Historic	Formatted: Font: Bold Formatted: Font: Bold
Secretary of the Interior Standards for Rehabilitation: The standards established by the Secretary of the Interior for advising federal agencies on the preservation/rehabilitation of historic properties listed or eligible for listing on the National Register of Historic Places.	
Secretary of the Interior Standards for Rehabilitation: The standards established by the Secretary of the Interior for advising federal agencies on the preservation/rehabilitation of historic properties listed or eligible for listing on the National Register of Historic Places. Site: The location of a significant event, a prehistoric or historic occupation or activity, or a building or structure, whether standing, ruined, or vanished, where the location itself possesses historical, cultural, or archeological value	
Secretary of the Interior Standards for Rehabilitation: The standards established by the Secretary of the Interior for advising federal agencies on the preservation/rehabilitation of historic properties listed or eligible for listing on the National Register of Historic Places. Site: The location of a significant event, a prehistoric or historic occupation or activity, or a building or structure, whether	
Secretary of the Interior Standards for Rehabilitation: The standards established by the Secretary of the Interior for advising federal agencies on the preservation/rehabilitation of historic properties listed or eligible for listing on the National Register of Historic Places. Site: The location of a significant event, a prehistoric or historic occupation or activity, or a building or structure, whether standing, ruined, or vanished, where the location itself possesses historical, cultural, or archeological value	
Secretary of the Interior Standards for Rehabilitation: The standards established by the Secretary of the Interior for advising federal agencies on the preservation/rehabilitation of historic properties listed or eligible for listing on the National Register of Historic Places. Site: The location of a significant event, a prehistoric or historic occupation or activity, or a building or structure, whether standing, ruined, or vanished, where the location itself possesses historical, cultural, or archeological value regardless of the value of any existing structure.	Formatted: Font: Bold
Secretary of the Interior Standards for Rehabilitation: The standards established by the Secretary of the Interior for advising federal agencies on the preservation/rehabilitation of historic properties listed or eligible for listing on the National Register of Historic Places. Site: The location of a significant event, a prehistoric or historic occupation or activity, or a building or structure, whether standing, ruined, or vanished, where the location itself possesses historical, cultural, or archeological value regardless of the value of any existing structure. State Archeological Landmark:	
Secretary of the Interior Standards for Rehabilitation: The standards established by the Secretary of the Interior for advising federal agencies on the preservation/rehabilitation of historic properties listed or eligible for listing on the National Register of Historic Places. Site: The location of a significant event, a prehistoric or historic occupation or activity, or a building or structure, whether standing, ruined, or vanished, where the location itself possesses historical, cultural, or archeological value regardless of the value of any existing structure. State Archeological Landmark: A designation made by the Texas Historical Commission and, in the case of privately owned property, with the	Formatted: Font: Bold
Secretary of the Interior Standards for Rehabilitation: The standards established by the Secretary of the Interior for advising federal agencies on the preservation/rehabilitation of historic properties listed or eligible for listing on the National Register of Historic Places. Site: The location of a significant event, a prehistoric or historic occupation or activity, or a building or structure, whether standing, ruined, or vanished, where the location itself possesses historical, cultural, or archeological value regardless of the value of any existing structure. State Archeological Landmark:	Formatted: Font: Bold
Secretary of the Interior Standards for Rehabilitation: The standards established by the Secretary of the Interior for advising federal agencies on the preservation/rehabilitation of historic properties listed or eligible for listing on the National Register of Historic Places. Site: The location of a significant event, a prehistoric or historic occupation or activity, or a building or structure, whether standing, ruined, or vanished, where the location itself possesses historical, cultural, or archeological value regardless of the value of any existing structure. State Archeological Landmark: A designation made by the Texas Historical Commission and, in the case of privately owned property, with the landowner's permission. Although called "archeological" landmarks, this designation can include buildings as well as	Formatted: Font: Bold
Secretary of the Interior Standards for Rehabilitation: The standards established by the Secretary of the Interior for advising federal agencies on the preservation/rehabilitation of historic properties listed or eligible for listing on the National Register of Historic Places. Site: The location of a significant event, a prehistoric or historic occupation or activity, or a building or structure, whether standing, ruined, or vanished, where the location itself possesses historical, cultural, or archeological value regardless of the value of any existing structure. State Archeological Landmark: A designation made by the Texas Historical Commission and, in the case of privately owned property, with the landowner's permission. Although called "archeological" landmarks, this designation can include buildings as well as archeological sites. For a building to be designated as a State Archeological Landmark, it must first be listed on the	Formatted: Font: Bold
Secretary of the Interior Standards for Rehabilitation: The standards established by the Secretary of the Interior for advising federal agencies on the preservation/rehabilitation of historic properties listed or eligible for listing on the National Register of Historic Places. Site: The location of a significant event, a prehistoric or historic occupation or activity, or a building or structure, whether standing, ruined, or vanished, where the location itself possesses historical, cultural, or archeological value regardless of the value of any existing structure. State Archeological Landmark: A designation made by the Texas Historical Commission and, in the case of privately owned property, with the landowner's permission. Although called "archeological" landmarks, this designation can include buildings as well as archeological sites. For a building to be designated as a State Archeological Landmark, it must first be listed on the National Register of Historic Places. Damage to a State Archeological Landmark is subject to criminal, not civil,	Formatted: Font: Bold
Secretary of the Interior Standards for Rehabilitation: The standards established by the Secretary of the Interior for advising federal agencies on the preservation/rehabilitation of historic properties listed or eligible for listing on the National Register of Historic Places. Site: The location of a significant event, a prehistoric or historic occupation or activity, or a building or structure, whether standing, ruined, or vanished, where the location itself possesses historical, cultural, or archeological value regardless of the value of any existing structure. State Archeological Landmark: A designation made by the Texas Historical Commission and, in the case of privately owned property, with the landowner's permission. Although called "archeological" landmarks, this designation can include buildings as well as archeological sites. For a building to be designated as a State Archeological Landmark, it must first be listed on the National Register of Historic Places. Damage to a State Archeological Landmark is subject to criminal, not civil, penalties.	Formatted: Font: Bold Formatted: Font: Bold
State Archeological Landmark: A designation made by the Texas Historical Commission and, in the case of privately owned property, with the landowner's permission. Although called "archeological" landmarks, this designation can include building so swell as archeological sites. Por a building to be designated as a State Archeological Landmark, it must first be listed on the National Register of Historic Preservation Office (SHPO):	Formatted: Font: Bold
Secretary of the Interior Standards for Rehabilitation: The standards established by the Secretary of the Interior for advising federal agencies on the preservation/rehabilitation of historic properties listed or eligible for listing on the National Register of Historic Places. Site: The location of a significant event, a prehistoric or historic occupation or activity, or a building or structure, whether standing, ruined, or vanished, where the location itself possesses historical, cultural, or archeological value regardless of the value of any existing structure. State Archeological Landmark: A designation made by the Texas Historical Commission and, in the case of privately owned property, with the landowner's permission. Although called "archeological" landmarks, this designation can include buildings as well as archeological sites. For a building to be designated as a State Archeological Landmark, it must first be listed on the National Register of Historic Places. Damage to a State Archeological Landmark is subject to criminal, not civil, penalties.	Formatted: Font: Bold Formatted: Font: Bold



SPECIAL RELEASE TO THE TRAILS COUNTRY REPORTER & PRODUCTIONS

<u>Site:</u>	Formatted: Font: Bold
The location of a significant event a prehistoric or historic occupation or activity or a building or structure whether	
standing ruined or vanished where the location itself possesses historical cultural or archeological value regardless	
of the value of any existing structure	
Structure:	Formatted: Font: Bold
A term used to distinguish specific types of functional constructions from buildings that are usually made for	(TOTAL COLOR OF THE COLOR OF TH
purposes other than creating shelter	
Zoning:	Formatted: Font: Bold
A legal measure, enacted by a municipality, including the City, in which the community is divided into districts or	Formatted: Indent: Left: 0.25*
zones within which permitted and special uses are established as are regulations governing lot size, building bulk,	
placement, and other development standards.	
	(Dated Block Block Co.)
	Deleted: Rehabilitation/Alteration: ¶ Any physical change to the exterior appearance of a
	building or structure as seen from the public right-of-way
CTION 3.14.003: HISTORIC PRESERVATION OFFICER	including but not limited to certain miscellaneous
CHON 3.14.003: HISTORIC PRESERVATION OFFICER	modifications not requiring a permit from the City of
	Winnsboro.¶
(A) The City Administrator shall appoint a qualified city official, staff person, or appropriate resident of the	Historic Landmark (HL): ¶
municipal entity to serve as Historic Preservation Officer (HPO). This officer shall be a non-voting member of	A structure which meets specified criteria which constitu
the commission tasked with administering this ordinance and advise the Commission on matters submitted to	significance as designated by the Historic Preservation
it.	Commission, the Planning & Zoning Commission & the
	Winnsboro City Council.¶ Historic District: ¶
(B) In addition to serving as representative of the Commission, the officer is responsible for coordinating the city's	An area designated by the Historic Preservation
preservation activities with those of state and federal agencies and with local, state and national nonprofit	
	Commission & the Winnsboro City Council which contain multiple properties, that together constitute a distinct
preservation activities with those of state and federal agencies and with local, state and national nonprofit preservation organizations.	Commission & the Winnsboro City Council which contain multiple properties, that together constitute a distinct section of the city, which is united historically or
preservation activities with those of state and federal agencies and with local, state and national nonprofit preservation organizations. (C) The HPO shall be aware of the condition of all structures within the historic district or any designated landmark.	Commission & the Winnsboro City Council which contain multiple properties, that together constitute a distinct
preservation activities with those of state and federal agencies and with local, state and national nonprofit preservation organizations. (C) The HPO shall be aware of the condition of all structures within the historic district or any designated landmark. The HPO will notify property owners of conditions which may put the structure at risk or jeopardize the historic	Commission & the Winnsboro City Council which contain multiple properties, that together constitute a distinct section of the city, which is united historically or aesthetically by plan or physical development. If the listoric Overlay District (HOD): If
preservation activities with those of state and federal agencies and with local, state and national nonprofit preservation organizations. (C) The HPO shall be aware of the condition of all structures within the historic district or any designated landmark.	Commission & the Winnsboro City Council which contain multiple properties, that together constitute a distinct section of the city, which is united historically or aesthetically by plan or physical development. If Historic Overlay District (HOD): A zoning classification created to address specific issues
preservation activities with those of state and federal agencies and with local, state and national nonprofit preservation organizations. (C) The HPO shall be aware of the condition of all structures within the historic district or any designated landmark. The HPO will notify property owners of conditions which may put the structure at risk or jeopardize the historic integrity of the district or landmark.	Commission & the Winnsboro City Council which contain multiple properties, that together constitute a distinct section of the city, which is united historically or aesthetically by plan or physical development. If the listoric Overlay District (HOD): A zoning classification created to address specific issues related to properties located in the city's historic districts.
preservation activities with those of state and federal agencies and with local, state and national nonprofit preservation organizations. (C) The HPO shall be aware of the condition of all structures within the historic district or any designated landmark. The HPO will notify property owners of conditions which may put the structure at risk or jeopardize the historic	Commission & the Winnsboro City Council which contain multiple properties, that together constitute a distinct section of the city, which is united historically or aesthetically by plan or physical development. If Historic Overlay District (HOD): A zoning classification created to address specific issues
preservation activities with those of state and federal agencies and with local, state and national nonprofit preservation organizations. (C) The HPO shall be aware of the condition of all structures within the historic district or any designated landmark. The HPO will notify property owners of conditions which may put the structure at risk or jeopardize the historic integrity of the district or landmark.	Commission & the Winnsboro City Council which contain multiple properties, that together constitute a distinct section of the city, which is united historically or aesthetically by plan or physical development 1 Historic Overlay District (HOD): 1 A zoning classification created to address specific issues related to properties located in the city's historic districts.
preservation activities with those of state and federal agencies and with local, state and national nonprofit preservation organizations. (C) The HPO shall be aware of the condition of all structures within the historic district or any designated landmark. The HPO will notify property owners of conditions which may put the structure at risk or jeopardize the historic integrity of the district or landmark. CTION 3.14.004: HISTORIC PRESERVATION COMMISSION There is hereby created a commission to be known as the Historic Preservation Commission of Winnsboro	Commission & the Winnsboro City Council which contain multiple properties, that together constitute a distinct section of the city, which is united historically or aesthetically by plan or physical development. If the interest of the inte
preservation activities with those of state and federal agencies and with local, state and national nonprofit preservation organizations. (C) The HPO shall be aware of the condition of all structures within the historic district or any designated landmark. The HPO will notify property owners of conditions which may put the structure at risk or jeopardize the historic integrity of the district or landmark. TION 3.14.004: HISTORIC PRESERVATION COMMISSION	Commission & the Winnsboro City Council which contain multiple properties, that together constitute a distinct section of the city, which is united historically or aesthetically by plan or physical development. If the listoric Overlay District (HOD): A zoning classification created to address specific issues related to properties located in the city's historic districts.
preservation activities with those of state and federal agencies and with local, state and national nonprofit preservation organizations. (C) The HPO shall be aware of the condition of all structures within the historic district or any designated landmark. The HPO will notify property owners of conditions which may put the structure at risk or jeopardize the historic integrity of the district or landmark. CTION 3.14.004: HISTORIC PRESERVATION COMMISSION There is hereby created a commission to be known as the Historic Preservation Commission of Winnsboro (A) Commission Members. The Commission shall consist of nine (9) members appointed by the City Council. To the extent available among the residents of the community, the commission should consist of the following:	Commission & the Winnsboro City Council which contain multiple properties, that together constitute a distinct section of the city, which is united historically or aesthetically by plan or physical development. " Historic Overlay District (HOD): A zoning classification created to address specific issues related to properties located in the city's historic districts Deleted: "
preservation activities with those of state and federal agencies and with local, state and national nonprofit preservation organizations. (C) The HPO shall be aware of the condition of all structures within the historic district or any designated landmark. The HPO will notify property owners of conditions which may put the structure at risk or jeopardize the historic integrity of the district or landmark. CTION 3.14.004: HISTORIC PRESERVATION COMMISSION There is hereby created a commission to be known as the Historic Preservation Commission of Winnsboro (A) Commission Members. The Commission shall consist of nine (9) members appointed by the City Council. To the	Commission & the Winnsboro City Council which contain multiple properties, that together constitute a distinct section of the city, which is united historically or aesthetically by plan or physical development/ 1] Historic Overlay District (HOD):1] A zoning classification created to address specific issues related to properties located in the city's historic district Deleted: -/



Deleted: also

SPECIAL RELEASE TO THE TRAILS COUNTRY REPORTER & PRODUCTIONS

Notice: This document was obtained directly from a city official And not through open records; it is not currently vetted as to it's accuracy, but THIS document was present at the Winnsboro Planning and Zoning Meeting on 8/20/2020 and not provided To the public in meeting materials nor is discoverable on the City website as of 9/13/2020.

3.	At least one member should be a business owner operating	in a contributing building	in the downtown
	district		

- 4. At least one shall be an architect, planner or representative of a design profession
- 5. One member shall, be a member of the City of Winnsboro Planning and Zoning Commission
- 6. One member shall be a member of the Winnsboro Economic Development Corporation Board
- Regardless of background, shall have a known and demonstrated interest, competence or knowledge in historic preservation within the city of Winnsboro

(B) Duties of the Commission.

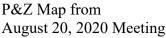
- Prepare rules and procedures as necessary to carry out the business of the Commission, which shall be ratified by the City Council
- Maintain written minutes that record all action taken by the Commission and the reasons for taking such actions
- Adopt criteria for the designation of historic, architectural and cultural landmarks and the delineation of historic districts, which shall be ratified by the City Council
- 4. Approve or deny applications for Certificates of Appropriateness pursuant to this act
- Conduct historic property surveys and maintain an inventory of significant historic, architectural and cultural landmarks and all properties located in historic district within the city
- 6. Recommend the designation of resources as landmarks and historic districts.
- Recommend conferral of recognition upon the owners of landmarks or properties within districts by means of certificates, plaques, or markers
- Increase public awareness of the value of historic, cultural and architectural preservation by developing and participating in public education programs
- Make recommendations to the city government concerning utilization of state, federal or private funds to promote the preservation of landmarks and historic districts within the city
- 10. Prepare specific design guidelines for the review of landmarks and districts
- 11. Notify property owners of conditions which may place a landmark at risk or jeopardize the historic integrity of the district or landmark.
- (C) Commission Terms & Appointments. Commission members shall serve no more than two terms consisting of three years each term; with the exception that the initial term of two members shall be 1 year, two members shall be 2 years, and three members shall be 3 years. The Chairman and Vice Chairman of the Commission shall be elected by and from the members of the Commission. In the event there are no qualifying persons available to fill the positions that would be vacated due to the aforementioned term limits; at the recommendation of the remaining commissioners, the City Council should extend the expiring terms in one year intervals.
- (D) Commission Meetings. The Commission shall meet at least monthly, if business is at hand. Special meetings may be called at any time by the Chairman or on the written request of any two Commission members. All meetings shall be held in conformance with the Texas Open meetings Act, Texas Civil Statutes, Article 6252-17. A quorum for the transaction of business shall consist of not less than a majority of the full-authorized membership.

Formatted: List Paragraph, No bullets or numbering

(E) Authority: the HPC shall be empower to:

- (a) Make recommendations to the city for the employment of staff and professional consultants as necessary to carry out the duties of the HPC.
- (b) Adopt parliamentary rules and procedures necessary to carry out the business of the HPC,

0



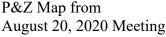


SPECIAL RELEASE TO THE TRAILS COUNTRY REPORTER & PRODUCTIONS

Notice: This document was obtained directly from a city official And not through open records; it is not currently vetted as to it's accuracy, but THIS document was present at the Winnsboro Planning and Zoning Meeting on 8/20/2020 and not provided To the public in meeting materials nor is discoverable on the City website as of 9/13/2020.

which shall be ratified by the City Council.

- (c) Review and take action on the designation of Landmarks and the delineation of Districts, which shall be ratified by the City Council.
- (d) Recommend and confer recognition upon the owners of Landmarks or properties within Districts by means of certificates, plaques, or markers.
- (e) Review and recommend to City Council and other applicable city boards and commissions all proposed changes to the zoning ordinance, building code, general plan or other adopted policies of the city than may affect the purpose of the Article.
- (f) Conduct public hearings and provide comment on buildings, objects, sites, structures, and districts for nomination to the National Register of Historic Places to the Texas Historic Commission. Such recommendations shall be guided by the criteria established in the National Historic Preservation Act of 1966, as amended.
- (g) Implement and maintain a system of survey or inventory of significant historic, architectural, and cultural landmarks and all properties located within designated Districts located in the city. Such information shall be maintaiped securely, made accessible to the public and should be updated at least every ten (10) years.
- (h) Monitor and report to the Texas Historical Commission all actions affecting any Recorded Texas Historic Landmark, State Archaeological Landmark, National Register property and any locally designated Landmark, as deemed necessary.
- (i) Create sub-committees from aprong its membership and delegate to these committees' responsibilities to carry out the purposes of this Article.
- (j) Maintain written meeting minutes which are recorded by staff and demonstrate all actions taken by the HPC and the reasons for taking such actions.
- (k) Increase public awareness of the value of historic, cultural, and architectural preservation by developing and participating in public education programs.
- (I) Review and take action on all Certificates of Appropriateness applications for compliance with adopted Design Guidelines pursuant to this Article.
- (m) Review and take action on all appeals on action taken by the HPO regarding the administrative review of Certificates of Appropriateness applications for compliance with adopted Design Guidelines pursuant to this Article.
- (n) Develop, prepare and adopt specific Design Guidelines which shall be ratified by the City





SPECIAL RELEASE TO THE TRAILS COUNTRY REPORTER & PRODUCTIONS

Notice: This document was obtained directly from a city official And not through open records; it is not currently vetted as to it's accuracy, but THIS document was present at the Winnsboro Planning and Zoning Meeting on 8/20/2020 and not provided To the public in meeting materials nor is discoverable on the City website as of 9/13/2020.

Council, for use in the review of all Certificates of Appropriateness applications.

- (o) Prepare and submit annually to the City Council a report summarizing budget costs, goals and objectives and work completed during the previous year, as well as anticipated budgetary requests.
- (p) Make recommendations to the city concerning the utilization of state, federal, or private funds to promote the preservation of Landmarks and Districts within the city.
- (q) Recommend to City Council the acquisition of endangered Landmarks by demolition where its preservation is essential to the purpose of this Article and where private preservation is not feasible.
- (r) Propose incentive program(s) to City Council for local property owners of historic Landmarks or within local Districts.
- (s) Review and take action on all city preservation-related incentive program applications involving work on Landmarks and Districts for compliance with adopted Design Guidelines pursuant to this Article.
- (1) Accept on behalf of the city government donations of preservation easements and development rights as well as any other gift of value for the purpose of historic preservation, subject to the approval of City Council
- (u) Provide comment to the Texas Historical Commission on any federal undertakings (projects utilizing federal funds or requiring a federal permit) pursuant to Section 106 of the National Historic Preservation Act of 1266, as amended

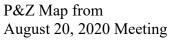
12

SECTION 3.14.005: USE REGULATIONS

The purpose of the Historic Downtown District is to allow a mix of land uses that are compatible and complementary with one another, and which are conducive to the revitalization of the area. Certain uses have been determined to be wholly incompatible with the goals of the District, and are therefore specifically prohibited. All uses are regulated by the City of Winnsboro Zoning Ordinances.

- (a) Permitted Uses: Establishments which fall within the following general categories shall be permitted in accordance with the city's zoning ordinance.
 - Uses in B-1 and B-2 Zoning except for provision for Loft residences located on the second or higher floor.
- (b) **Prohibited Uses:** The following uses are specifically prohibited in the Historic Downtown District, and shall not be allowed, unless such business is already in existence, in which case, said business would be considered "grandfathered in":
 - 1. The storage or sale of hazardous chemicals

Formatted





THE TRAILS COUNTRY REPORTER & PRODUCTIONS

Notice: This document was obtained directly from a city official And not through open records; it is not currently vetted as to it's accuracy, but THIS document was present at the Winnsboro Planning and Zoning Meeting on 8/20/2020 and not provided To the public in meeting materials nor is discoverable on the City website as of 9/13/2020.

- 2. Auto repair stores, tire stores, automobile or vehicle sales establishments
- 3. Sexually oriented businesses or adult entertainment facility
- 4. Day care facility for any age group
- 5. Manufacturing facilities of any type, whether the manufacturing process consists of the mechanical or chemical transformation of materials or substances into new products, including the assembling of component parts, the manufacturing of products, and the blending of materials
- 6. Storage facilities, including storage warehouses or indoor storage facilities, for the storage of personal, household or business items, except storage facilities accessory and incidental to a use permitted by paragraph (a) of this Section
- 7. Funeral homes and mortuaries
- 8. Laundry facilities
- 9. Outdoor commercial swimming pool
- 10. Veterinarian offices, including kennels, boarding facilities, animal hospitals, shelters, or pet day care facilities.
- 11. Portable Buildings (unless temporary permit has been issued for construction purposes)

SECTION 3.14.006: CERTIFICATES OF APPROPRIATENESS FOR ALTERATION AND/OR NEW CONSTRUCTION

(A) The requirements for a Certificate of Appropriateness only impact the following:

- 1. Contributing Buildings
- 2. Alterations to contributing buildings
- 3. New construction within the HOD

(B) Certificate of Appropriateness (COA) for Alteration or New Construction Affecting Landmarks or Historic Districts:

Persons shall obtain a Certificate of Appropriateness to carry out: any exterior new construction, reconstruction, alteration, restoration, exterior new rehabilitation, or relocation of any historic landmark or on any property within a historic district. Likewise any person making any material change in the light fixtures, signs, sidewalks, fences, steps, paving, building exteriors or other exterior elements in a district or to a landmark, visible from a public right-of-way (excluding alleys) in that district or landmark, which affect the appearance and cohesiveness of any historic landmark or any property within the historic district shall obtain a Certificate of Appropriateness prior to work commencing.

- (C) Criteria for Approval of a Certificate of Appropriateness. Approval or disapproval of applications for Certificates of Appropriateness shall be determined by the Historic Preservation Commission, following a public hearing on the matter. In considering an application for a Certificate of Appropriateness, the Commission shall be guided by any specific design guidelines adopted for a particular district or landmark.
 - (D) Certification of Appropriateness Application Procedure
 - Prior to the commencement of any work requiring a Certificate of Appropriateness, the owner shall file an application for such a certificate with the Commission. The application shall contain:
 - a. Physical address of property to be modified
 - b. Name, address, telephone number of applicant
 - c. Detailed description of proposed work.
 - b. Elevation drawings of the proposed changes, if available.
 - c. Samples or description of materials to be used.

Formatted



SPECIAL RELEASE TO

THE TRAILS COUNTRY REPORTER & PRODUCTIONS

Notice: This document was obtained directly from a city official And not through open records; it is not currently vetted as to it's accuracy, but THIS document was present at the Winnsboro Planning and Zoning Meeting on 8/20/2020 and not provided To the public in meeting materials nor is discoverable on the City website as of 9/13/2020.

- d. If the proposal includes signs or lettering, a scale drawing/example showing the type of lettering to be used, all dimensions and colors, a description of materials to be used, method of illumination (if any), and a plan showing the sign's location on the property.
- Any other information that the Commission may deem necessary in order to visualize the proposed work.
- f. Current photographs of the property and adjacent properties as well as historical photographs, if available, shall be provided to Commission staff
- The Commission shall issue a Certificate of Appropriateness prior to the issuing of a building permit. The (COA) required by this section shall be in addition to and not in lieu of, any building permit that may be required by any other ordinance of the City of Winnsboro.
- 3. The Commission shall review the application at a regularly scheduled meeting within forty-five (45) days from the date the application is received at which time an opportunity will be provided for the applicant to be heard. The Commission shall take one of the following actions on the building permit: approve, deny, or approve with modifications. In the event the Commission does not act within innety (90) days of the receipt of the application, the Certificate of Appropriateness shall be defined to have been approved.
- 4. All decisions of the Commission shall be in writing. The Commission's decision shall state its findings pertaining to approval, denial or modification of the application. A copy shall be sent to the applicant. Additional copies shall be filed as part of the public record on that property and dispersed to the Planning & Zoning Commission and the Inspections & Permits Department.
- 5. An applicant for a Certificate of Appropriateness (COA) dissatisfied with the action of the Commission regarding issuance or denial of a (COA) shall have the right to appeal to the City Council within thirty (30) days after receipt of notification of such action. The City Council shall give notice, follow publication procedure, hold hearings, and make its decision.
- (D) Certificate of Appropriateness Required for Demolition

The review of a completed application for a Certificate of Appropriateness by the Commission is required prior to issuing a demolition permit of an historic landmark or property within an historic district including secondary buildings and landscape features, as provided for in subsections (F), (G) AND (H) of this section.

- (E) Economic Hardship Application Procedure
 - After receiving written notification from the Commission of the denial of a Certificate of Appropriateness, an applicant may commence the hardship process; or, this process may be simultaneous with the original Certificate of Appropriateness application procedure. The Commission must confirm that a hardship exists before a building permit or demolition permit shall be issued.
 - When a claim of economic hardship is made, due to the effect of this ordinance, the owner must prove that:
 - a. The property is incapable of earning a reasonable return, regardless of whether that return represents the most profitable return possible;
 - b. The property cannot be adapted for any other use, whether by the current owner or by a purchaser, which would result in a reasonable return; and
 - c. Efforts to find a purchaser interested in acquiring the property and preserving it have failed.
 - 3. The applicant shall consult in good faith with the Commission, local preservation groups and interested



SPECIAL RELEASE TO

THE TRAILS COUNTRY REPORTER & PRODUCTIONS

Notice: This document was obtained directly from a city official And not through open records; it is not currently vetted as to it's accuracy, but THIS document was present at the Winnsboro Planning and Zoning Meeting on 8/20/2020 and not provided To the public in meeting materials nor is discoverable on the City website as of 9/13/2020.

parties in a diligent effort to seek an alternative that will result in preservation of the property. Such efforts must be shown to the Commission.

- 4. The Commission shall hold a public hearing on the application within sixty (60) days from the date the application is received by the (HPO) preservation officer. Following the hearing, the Commission has thirty (30) days to prepare a written recommendation to the building official. In the event that the Commission does not act within ninety (90) days of the receipt of the application, a permit may be granted.
- 5. All decisions of the Commission shall be in writing. A copy shall be sent to the applicant by mail, and a copy filed with each the Planning & Zoning Commission and the Inspections and Permits Department. The Commission's decision shall state the reasons for granting or denying the hardship application. (per Section 3.14.007 C:4)
- 6. An applicant for a Certificate of Appropriateness (COA) dissatisfied with the action of the Commission regarding issuance or denial of a Certificate of Appropriateness shall have the right to appeal to the City Council within thirty (30) days after receipt of notification of action. The City Council shall give notice, follow publication procedure, hold hearings and make its decision.
- (F) Enforcement. All work performed pursuant to a Certificate of Appropriateness issued under this ordinance shall conform to any requirements included therein. It shall be the duty of the building official to periodically inspect any such work to assure compliance. In the event work is not being performed in accordance with the Certificate of Appropriateness, or upon notification of such fact by the Commission and verification by the building official, the building official shall issue a stop work order and all work shall immediately cease. No further work shall be undertaken on the project as long as a stop work order is in effect. Once compliance is confirmed by the building official, the stop work order may be lifted by the receipt of a written notice of compliance by the official to both the Planning & Zoning Commission and the Inspections and Permits Department.
- (G) Ordinary Maintenance. Nothing in this ordinance shall be construed to prevent the ordinary maintenance and repair of any exterior architectural feature of a landmark or property within a historic district that does not involve a change in design, material, or outward appearance. In-kind replacement or repair is included in this definition of ordinary maintenance.
- (H) Demolition by Neglect. No owner or person with an interest in real property designated as a landmark or included within a historic district shall permit the property to fall into a serious state of disrepair so as to result in the deterioration of any exterior architectural feature which would, in the judgment of the Commission, produce a detrimental effect upon the character of the historic district as a whole or the life and character of the property itself. Examples of such deterioration shall include:
 - 1. Deterioration of exterior walls or other vertical supports
 - 2. Deterioration of roofs or other horizontal members
 - 3. Deterioration of exterior chimneys
 - 4. Deterioration or crumbling stucco or mortar
 - 5. Ineffective waterproofing of exterior walls, roof, or foundations, including broken windows or doors
 - Deterioration of any feature so as to create a hazardous condition, which could lead to the claim that demolition is necessary for public safety.

SECTION 3.14.007: ARCHITECTURAL ELEMENTS

(a) New development or construction within the Historic Downtown District must have front and side facades constructed of wood, brick, masonry, stone, stucco or glass. Architectural metal accents, such as copper or



SPECIAL RELEASE TO

THE TRAILS COUNTRY REPORTER & PRODUCTIONS

Notice: This document was obtained directly from a city official And not through open records; it is not currently vetted as to it's accuracy, but THIS document was present at the Winnsboro Planning and Zoning Meeting on 8/20/2020 and not provided To the public in meeting materials nor is discoverable on the City website as of 9/13/2020.

bronze may be used to accent structural elements. No metal buildings shall be permitted, unless such structures are faced with wood, brick, masonry or stucco.

- (b) Existing structures. Every reasonable effort shall be made to adapt a property in a manner that requires minimal alteration of any distinctive architectural features or characteristics of a structure.
- (c) The design of walls and other structures located on the same site, including those used for screening, as set forth in paragraph I hereof, shall be constructed of the same or similar materials as the main building on the lot.
- (d) Paint colors must be taken from an appropriate historical palette.
- (e) Provided, however, with regard to subparagraphs 2 and 3 (b) and (c) above, an applicant may present to the Planning and Zoning Commission and Council, on a site plan, specifications that include elevation drawings and proposed alternative materials, which meet or exceed the appearance and durability requirements above.

SECTION 3.14.008: DESIGNATION OF HISTORIC LANDMARKS & DISTRICTS

- Designation of Historic Landmarks is accomplished by amendment to the official zoning map for the City of Winnsboro. Such an amendment must be approved by ordinance of City Council, following a public hearing and recommendation by both the Historic Preservation Commission and the City Planning and Zoning Commission. in that order.
- Property owners of proposed historic landmarks shall be notified prior to the hearing of the Preservation
 Commission, on the recommended designation. At the Commission's public hearing, owners, interested
 parties, and technical experts may present testimony or document evidence that will become part of a
 record regarding the historic, architectural or cultural importance of the proposed historic landmark.
- Upon recommendation of the Commission, the proposed historic landmark shall be submitted to the City
 Secretary for the City Planning & Zoning Commission within forty-five (45) days from the date of submission
 of designation request. The City Planning & Zoning Commission shall give notice and conduct its hearing on
 the proposed designation within forty-five (45) days of receipt of such recommendation from the
 Commission.
- 4. Upon designation of a building, object, site, or structure as a historic landmark or district, the City Council shall cause the designation to be recorded in the official zoning maps of the City of Winnsboro. The official zoning map should indicate the designated landmarks with an appropriate mark.
- 5. Criteria for the Designation of Historic Landmarks. A historic landmark or district may be designated if it:
 - a. possesses significance in history, architecture, archaeology, or culture;
 - is associated with events that have made a significant contribution to the broad patterns of local, regional, state, or national history;
 - is associated with the lives of persons significant in our past; embodies the distinctive characteristics of a type, period, or method of construction;
 - d. represents the work of a master designer, builder, or craftsman;
 - e. represents an established and familiar visual feature of the city;
 - Possesses high artistic values, or represents a significant and distinguishable entity whose components may lack individual distinction; or
 - g. Has yielded, or may be likely to yield, information important in prehistory or history.

Designation of Other Historic Districts

1. Designation of Historic Districts is accomplished by amendment to the official zoning map for the City of



SPECIAL RELEASE TO

THE TRAILS COUNTRY REPORTER & PRODUCTIONS

Notice: This document was obtained directly from a city official And not through open records; it is not currently vetted as to it's accuracy, but THIS document was present at the Winnsboro Planning and Zoning Meeting on 8/20/2020 and not provided To the public in meeting materials nor is discoverable on the City website as of 9/13/2020.

Winnsboro. Such an amendment must be approved by ordinance of City Council, allowing a public hearing and recommendation by the City Planning & Zoning Commission.

- Owners of property within a proposed historic district shall be notified prior to the hearing of the Historic
 Preservation Commission, on the recommended designation. At the Commission's public hearing, owners,
 interested parties, and technical experts may present testimony or documentary evidence which will
 become part of the record regarding the historic, architectural, or cultural importance of the proposed
 historic district.
- 3. Upon recommendation of the Commission, the proposed historic district shall be submitted to the Secretary of the City Planning & Zoning Commission within forty-five (45) days from the date of submission of designation request. The City Planning & Zoning Commission shall give notice and conduct its hearing on the proposed designation within forty-five (45) days of receipt of such recommendation from the Commission.
- Upon designation of a historic district, the City Council shall cause the designated boundaries to be recorded on the official zoning map of the City of Winnsboro.
- 8. Criteria for the Designation of Historic Districts
 - Contains properties and an environmental setting which meet one or more of the criteria for designation of a landmark; and
 - b. Constitutes a distinct section of the city.

SECTION 2. SEVERABILITY CLAUSE:

It is hereby declared to be the intention of the City Council that the phrases, clauses, sentences, paragraphs and sections of this ordinance are severable, and if any phrase, clause, sentence, paragraph or section of this ordinance shall be declared unconstitutional by the valid judgment or decree of any court of competent jurisdiction, such unconstitutionality shall not affect any of the remaining phrases, clauses, sentences, paragraphs and sections of this ordinance, since the same would have been enacted by the City Council without the incorporation of this ordinance of any such unconstitutional phrase, clause, sentence, paragraph or section.

SECTION 3. REPEALING CLAUSE:

Any provision of any prior or dinance of the City whether codified or uncodified, which are in conflict with any provisions of the Ordinance, are hereby repealed to the extent of the conflict, but all other provisions of the ordinances of the City whether codified or uncodified, which are not in conflict with the provisions of this Ordinance, shall remain in full force and effect.

SECTION 4. PENALTY CLAUSE:

- (1) A person who violates a provision of this chapter, or who fails to perform an act required of the person by this chapter, commits and offense. A person commits a separate offense each day or portion of a day which a violation is committed permitted or continued.
- (2) Criminal penalties.
 - a. An offense under this chapter is punishable by a fine not to exceed \$2,000.

SECTION 5. EFFECTIVE DATE:

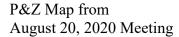
This Ordinance shall become effective immediately upon its passage.

PASSED AND APPROVED this the	, 2020.

Deleted: 11th day of August

Approved:

Attest:





THE TRAILS COUNTRY REPORTER & PRODUCTIONS

