Appendix D

Tribal Nation Consultation

Attachment 1: Tribal Notification Letters

Attachment 2: Responses

Attachment 1

Tribal Notification Letters



Edith Leoso, Tribal Historic Preservation Officer Bad River Band of Lake Superior Tribe of Chippewa Indians P.O. Box 39 Odanah, Wisconsin 54861

Re: Saxon Harbor and Saxon Harbor Campground Relocation Iron County Forestry Department DR-4276 PW 148 and 149, Iron County, Wisconsin

Dear Ms. Leoso:

The purpose of this communication is to provide background regarding the captioned undertaking and to invite comment on any potential impacts in areas traditionally used by or sacred to the Bad River Band of Lake Superior Tribe of Chippewa Indians or other Native American groups.

As a result of severe storms and flooding affecting areas of the State of Wisconsin, President Obama signed the 4276-DR-WI Disaster Declaration on August 8, 2016. Under this declaration, Iron County amongst other counties, was eligible for FEMA's Public Assistance (PA) Program funding. FEMA notified resident and non-resident tribes of the disaster declaration on August 23, 2016. FEMA invited comments on the potential impacts these activities may have on lands traditionally used by or sacred to the Bad River Band of Lake Superior Tribe of Chippewa Indians and other Native American groups.

The scope of work consists of repairing Saxon Harbor to pre-existing conditions. Given the amount of disturbance from the disaster, FEMA will require that the applicant conduct an archaeological survey to assess the condition of the previously recorded archaeological sites within the harbor area. The two known archaeological sites are Saxon Harbor Trading Post State Site # IR-0018 and State Site # IR-0019.

Saxon Harbor also decided to abandon the existing campground and relocate the campground outside of the floodplain to a ridge to the east of the harbor. Saxon Harbor's scope of work for the proposed relocation is the construction of a new campground including electricity, bathroom/shower building(s), sewer system/RV dump station and the associated access road to be constructed from the north end of Erickson Road, The campground facility will contain a minimum of 26 campsites with electrical and water hookups and gravel pads. The proposed site location is approximately 3.8 acres, however, soil disturbance will be minimized to roadways and actual campsites to preserve the private, timbered feel of the campground. The access road will be approximately 2800 feet in length and will need water control devices and potential wetland permits.

The proposed campground relocation is situated within another recorded archaeological site, State Site # IR-0017 is recorded as the Saxon Harbor Birching Station. FEMA will require an archaeological survey of the proposed campground to determine potential impacts to IR-0017.

FEMA recognizes the special and unique legal relationship that exists between the Federal Government and federally-recognized American Indian Tribes (Tribes). FEMA also recognizes that Tribes may attach religious and cultural significance to historic properties located on aboriginal, ancestral or ceded lands that are not contiguous with reservation lands. For this reason, FEMA consults with Tribes regarding the possible effects of FEMA-funded undertakings on cultural properties of historic or traditional significance, referred to as Traditional Cultural Properties (TCPs).

Prior to the archaeology survey, we invite your comments on the potential impacts the Saxon Harbor repairs to pre-disaster conditions and the campground relocation may have on lands traditionally used by or sacred to the Bad River Band of Lake Superior Tribe of Chippewa Indians or other Native American groups. We understand the sensitive nature of much of the information regarding TCPs and assure you in advance that any information you provide will be considered privileged and confidential. In order to safeguard cultural resources or TCPs of interest to Native Americans, we are contacting the following Tribes requesting information regarding their interests in the affected county.

- Bad River Band of Lake Superior Tribe of Chippewa Indians
- Red Cliff Band of Lake Superior Chippewa Indians of Wisconsin
- Lac Vieux Desert Band of Lake Superior Chippewa Indians
- · Mille Lacs Band of Ojibwe Indians
- Minnesota Chippewa Tribe
- White Earth Band of Ojibwe
- Grand Portage Band of Lake Superior Chippewa
- Winnebago Tribe of Nebraska

Receiving information from you regarding any areas of interest to the Bad River Band of Lake Superior Tribe of Chippewa Indians, or notice of Tribes other than those listed above that may have an interest in the area of potential effect and the improved project request would improve FEMA's efforts to protect resources that may exist in the areas noted on the enclosed map.

If you have questions or information that will help us protect properties having cultural importance, do not hesitate to contact me at 312-408-5438 or nicholas.mueller@fema.dhs.gov. We would appreciate a response by mail or email from your office within thirty (30) days. If we receive no response within that time, we will assume that this project has no impact to TCPs of interest to the Bad River Band of Lake Superior Tribe of Chippewa Indians and will move forward with the project.

Sincerely,

Nicholas Mueller

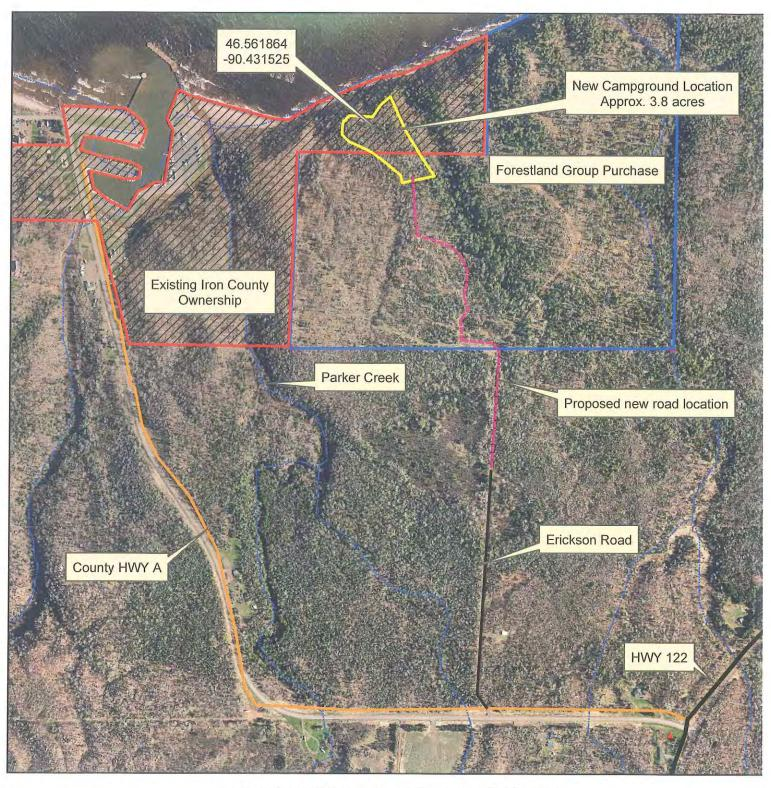
Regional Environmental Officer

FEMA Region V

Saxon Harbor Potential Campground Relocation



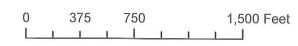
0 375 750 1,500 Feet

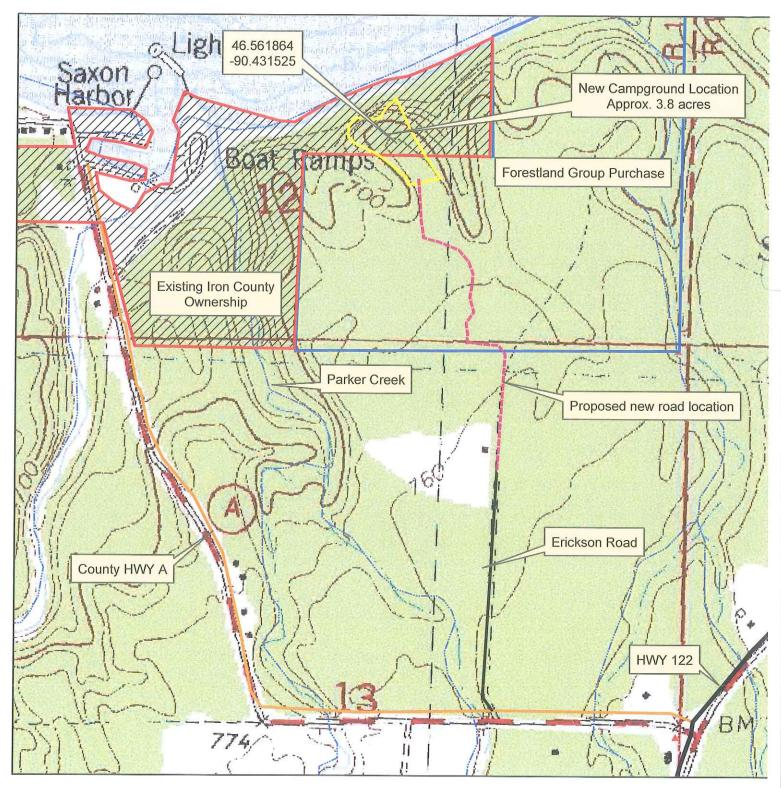


Map Prepared By: Eric Peterson, Forest Administrator March 14, 2017

Saxon Harbor Potential Campground Relocation







Map Prepared By: Eric Peterson, Forest Administrator March 14, 2017



Mary Ann Gagnon, Tribal Historic Preservation Officer Grand Portage Band of Lake Superior Chippewa PO Box 428 Grand Portage, Minnesota 55605

Re: Saxon Harbor and Saxon Harbor Campground Relocation Iron County Forestry Department DR-4276 PW 148 and 149, Iron County, Wisconsin

Dear Ms. Gagnon:

The purpose of this communication is to provide background regarding the captioned undertaking and to invite comment on any potential impacts in areas traditionally used by or sacred to the Grand Portage Band of Lake Superior Chippewa or other Native American groups.

As a result of severe storms and flooding affecting areas of the State of Wisconsin, President Obama signed the 4276-DR-WI Disaster Declaration on August 8, 2016. Under this declaration, Iron County amongst other counties, was eligible for FEMA's Public Assistance (PA) Program funding. FEMA notified resident and non-resident tribes of the disaster declaration on August 23, 2016. FEMA invited comments on the potential impacts these activities may have on lands traditionally used by or sacred to the Grand Portage Band of Lake Superior Chippewa and other Native American groups.

The scope of work consists of repairing Saxon Harbor to pre-existing conditions. Given the amount of disturbance from the disaster, FEMA will require that the applicant conduct an archaeological survey to assess the condition of the previously recorded archaeological sites within the harbor area. The two known archaeological sites are Saxon Harbor Trading Post State Site # IR-0018 and State Site # IR-0019.

Saxon Harbor also decided to abandon the existing campground and relocate the campground outside of the floodplain to a ridge to the east of the harbor. Saxon Harbor's scope of work for the proposed relocation is the construction of a new campground including electricity, bathroom/shower building(s), sewer system/RV dump station and the associated access road to be constructed from the north end of Erickson Road, The campground facility will contain a minimum of 26 campsites with electrical and water hookups and gravel pads. The proposed site location is approximately 3.8 acres, however, soil disturbance will be minimized to roadways and actual campsites to preserve the private, timbered feel of the campground. The access road will be approximately 2800 feet in length and will need water control devices and potential wetland permits.

The proposed campground relocation is situated within another recorded archaeological site, State Site # IR-0017 is recorded as the Saxon Harbor Birching Station. FEMA will require an archaeological survey of the proposed campground to determine potential impacts to IR-0017.

FEMA recognizes the special and unique legal relationship that exists between the Federal Government and federally-recognized American Indian Tribes (Tribes). FEMA also recognizes that Tribes may attach religious and cultural significance to historic properties located on aboriginal, ancestral or ceded lands that are not contiguous with reservation lands. For this reason, FEMA consults with Tribes regarding the possible effects of FEMA-funded undertakings on cultural properties of historic or traditional significance, referred to as Traditional Cultural Properties (TCPs).

Prior to the archaeology survey, we invite your comments on the potential impacts the Saxon Harbor repairs to pre-disaster conditions and the campground relocation may have on lands traditionally used by or sacred to the Grand Portage Band of Lake Superior Chippewa or other Native American groups. We understand the sensitive nature of much of the information regarding TCPs and assure you in advance that any information you provide will be considered privileged and confidential. In order to safeguard cultural resources or TCPs of interest to Native Americans, we are contacting the following Tribes requesting information regarding their interests in the affected county.

- Bad River Band of Lake Superior Tribe of Chippewa Indians
- Red Cliff Band of Lake Superior Chippewa Indians of Wisconsin
- Lac Vieux Desert Band of Lake Superior Chippewa Indians
- Mille Lacs Band of Ojibwe Indians
- Minnesota Chippewa Tribe
- · White Earth Band of Ojibwe
- Grand Portage Band of Lake Superior Chippewa
- Winnebago Tribe of Nebraska

Receiving information from you regarding any areas of interest to the Grand Portage Band of Lake Superior Chippewa, or notice of Tribes other than those listed above that may have an interest in the area of potential effect and the improved project request would improve FEMA's efforts to protect resources that may exist in the areas noted on the enclosed map.

If you have questions or information that will help us protect properties having cultural importance, do not hesitate to contact me at 312-408-5438 or nicholas.mueller@fema.dhs.gov. We would appreciate a response by mail or email from your office within thirty (30) days. If we receive no response within that time, we will assume that this project has no impact to TCPs of interest to the Grand Portage Band of Lake Superior Chippewa and will move forward with the project.

Sincerely,

Nicholas Mueller

Regional Environmental Officer

The man

FEMA Region V



giiwegiizhigookway Martin, Tribal Historic Preservation Officer Lac Vieux Desert Band of Lake Superior Chippewa Indians PO Box 249Choate Road Watersmeet, Michigan 49969

Re: Saxon Harbor and Saxon Harbor Campground Relocation Iron County Forestry Department DR-4276 PW 148 and 149, Iron County, Wisconsin

Dear Ms. Martin:

The purpose of this communication is to provide background regarding the captioned undertaking and to invite comment on any potential impacts in areas traditionally used by or sacred to the Lac Vieux Desert Band of Lake Superior Chippewa Indians or other Native American groups.

As a result of severe storms and flooding affecting areas of the State of Wisconsin, President Obama signed the 4276-DR-WI Disaster Declaration on August 8, 2016. Under this declaration, Iron County amongst other counties, was eligible for FEMA's Public Assistance (PA) Program funding. FEMA notified resident and non-resident tribes of the disaster declaration on August 23, 2016. FEMA invited comments on the potential impacts these activities may have on lands traditionally used by or sacred to the Lac Vieux Desert Band of Lake Superior Chippewa Indians and other Native American groups.

The scope of work consists of repairing Saxon Harbor to pre-existing conditions. Given the amount of disturbance from the disaster, FEMA will require that the applicant conduct an archaeological survey to assess the condition of the previously recorded archaeological sites within the harbor area. The two known archaeological sites are Saxon Harbor Trading Post State Site # IR-0018 and State Site # IR-0019.

Saxon Harbor also decided to abandon the existing campground and relocate the campground outside of the floodplain to a ridge to the east of the harbor. Saxon Harbor's scope of work for the proposed relocation is the construction of a new campground including electricity, bathroom/shower building(s), sewer system/RV dump station and the associated access road to be constructed from the north end of Erickson Road, The campground facility will contain a minimum of 26 campsites with electrical and water hookups and gravel pads. The proposed site location is approximately 3.8 acres, however, soil disturbance will be minimized to roadways and actual campsites to preserve the private, timbered feel of the campground. The access road will be approximately 2800 feet in length and will need water control devices and potential wetland permits.

The proposed campground relocation is situated within another recorded archaeological site, State Site # IR-0017 is recorded as the Saxon Harbor Birching Station. FEMA will require an archaeological survey of the proposed campground to determine potential impacts to IR-0017.

FEMA recognizes the special and unique legal relationship that exists between the Federal Government and federally-recognized American Indian Tribes (Tribes). FEMA also recognizes that Tribes may attach religious and cultural significance to historic properties located on aboriginal, ancestral or ceded lands that are not contiguous with reservation lands. For this reason, FEMA consults with Tribes regarding the possible effects of FEMA-funded undertakings on cultural properties of historic or traditional significance, referred to as Traditional Cultural Properties (TCPs).

Prior to the archaeology survey, we invite your comments on the potential impacts the Saxon Harbor repairs to pre-disaster conditions and the campground relocation may have on lands traditionally used by or sacred to the Lac Vieux Desert Band of Lake Superior Chippewa Indians or other Native American groups. We understand the sensitive nature of much of the information regarding TCPs and assure you in advance that any information you provide will be considered privileged and confidential. In order to safeguard cultural resources or TCPs of interest to Native Americans, we are contacting the following Tribes requesting information regarding their interests in the affected county.

- Bad River Band of Lake Superior Tribe of Chippewa Indians
- Red Cliff Band of Lake Superior Chippewa Indians of Wisconsin
- Lac Vieux Desert Band of Lake Superior Chippewa Indians
- Mille Lacs Band of Ojibwe Indians
- Minnesota Chippewa Tribe
- · White Earth Band of Ojibwe
- Grand Portage Band of Lake Superior Chippewa
- Winnebago Tribe of Nebraska

Receiving information from you regarding any areas of interest to the Lac Vieux Desert Band of Lake Superior Chippewa Indians, or notice of Tribes other than those listed above that may have an interest in the area of potential effect and the improved project request would improve FEMA's efforts to protect resources that may exist in the areas noted on the enclosed map.

If you have questions or information that will help us protect properties having cultural importance, do not hesitate to contact me at 312-408-5438 or nicholas.mueller@fema.dhs.gov. We would appreciate a response by mail or email from your office within thirty (30) days. If we receive no response within that time, we will assume that this project has no impact to TCPs of interest to the Lac Vieux Desert Band of Lake Superior Chippewa Indians and will move forward with the project.

Sincerely,

Nicholas Mueller

Regional Environmental Officer

FEMA Region V



Natalie Weyaus, Tribal Historic Preservation Officer Mille Lacs Band of Ojibwe Indians 43409 Oodena DriveHCR 67, Box 194 Onamia, Minnesota 56359

Re: Saxon Harbor and Saxon Harbor Campground Relocation Iron County Forestry Department DR-4276 PW 148 and 149, Iron County, Wisconsin

Dear Ms. Weyaus:

The purpose of this communication is to provide background regarding the captioned undertaking and to invite comment on any potential impacts in areas traditionally used by or sacred to the Mille Lacs Band of Ojibwe Indians or other Native American groups.

As a result of severe storms and flooding affecting areas of the State of Wisconsin, President Obama signed the 4276-DR-WI Disaster Declaration on August 8, 2016. Under this declaration, Iron County amongst other counties, was eligible for FEMA's Public Assistance (PA) Program funding. FEMA notified resident and non-resident tribes of the disaster declaration on August 23, 2016. FEMA invited comments on the potential impacts these activities may have on lands traditionally used by or sacred to the Mille Lacs Band of Ojibwe Indians and other Native American groups.

The scope of work consists of repairing Saxon Harbor to pre-existing conditions. Given the amount of disturbance from the disaster, FEMA will require that the applicant conduct an archaeological survey to assess the condition of the previously recorded archaeological sites within the harbor area. The two known archaeological sites are Saxon Harbor Trading Post State Site # IR-0018 and State Site # IR-0019.

Saxon Harbor also decided to abandon the existing campground and relocate the campground outside of the floodplain to a ridge to the east of the harbor. Saxon Harbor's scope of work for the proposed relocation is the construction of a new campground including electricity, bathroom/shower building(s), sewer system/RV dump station and the associated access road to be constructed from the north end of Erickson Road, The campground facility will contain a minimum of 26 campsites with electrical and water hookups and gravel pads. The proposed site location is approximately 3.8 acres, however, soil disturbance will be minimized to roadways and actual campsites to preserve the private, timbered feel of the campground. The access road will be approximately 2800 feet in length and will need water control devices and potential wetland permits.

The proposed campground relocation is situated within another recorded archaeological site, State Site # IR-0017 is recorded as the Saxon Harbor Birching Station. FEMA will require an archaeological survey of the proposed campground to determine potential impacts to IR-0017.

FEMA recognizes the special and unique legal relationship that exists between the Federal Government and federally-recognized American Indian Tribes (Tribes). FEMA also recognizes that Tribes may attach religious and cultural significance to historic properties located on aboriginal, ancestral or ceded lands that are not contiguous with reservation lands. For this reason, FEMA consults with Tribes regarding the possible effects of FEMA-funded undertakings on cultural properties of historic or traditional significance, referred to as Traditional Cultural Properties (TCPs).

Prior to the archaeology survey, we invite your comments on the potential impacts the Saxon Harbor repairs to pre-disaster conditions and the campground relocation may have on lands traditionally used by or sacred to the Mille Lacs Band of Ojibwe Indians or other Native American groups. We understand the sensitive nature of much of the information regarding TCPs and assure you in advance that any information you provide will be considered privileged and confidential. In order to safeguard cultural resources or TCPs of interest to Native Americans, we are contacting the following Tribes requesting information regarding their interests in the affected county.

- Bad River Band of Lake Superior Tribe of Chippewa Indians
- Red Cliff Band of Lake Superior Chippewa Indians of Wisconsin
- Lac Vieux Desert Band of Lake Superior Chippewa Indians
- Mille Lacs Band of Ojibwe Indians
- Minnesota Chippewa Tribe
- White Earth Band of Ojibwe
- Grand Portage Band of Lake Superior Chippewa
- Winnebago Tribe of Nebraska

Receiving information from you regarding any areas of interest to the Mille Lacs Band of Ojibwe Indians, or notice of Tribes other than those listed above that may have an interest in the area of potential effect and the improved project request would improve FEMA's efforts to protect resources that may exist in the areas noted on the enclosed map.

If you have questions or information that will help us protect properties having cultural importance, do not hesitate to contact me at 312-408-5438 or nicholas.mueller@fema.dhs.gov. We would appreciate a response by mail or email from your office within thirty (30) days. If we receive no response within that time, we will assume that this project has no impact to TCPs of interest to the Mille Lacs Band of Ojibwe Indians and will move forward with the project.

Sincerely,

Nicholas Mueller

Regional Environmental Officer

FEMA Region V

Kevin Dupuis, President Minnesota Chippewa Tribe P.O. Box 217 Cass Lake, Minnesota 56633

Re: Saxon Harbor and Saxon Harbor Campground Relocation Iron County Forestry Department DR-4276 PW 148 and 149, Iron County, Wisconsin

Dear President Dupuis:

The purpose of this communication is to provide background regarding the captioned undertaking and to invite comment on any potential impacts in areas traditionally used by or sacred to the Minnesota Chippewa Tribe or other Native American groups.

As a result of severe storms and flooding affecting areas of the State of Wisconsin, President Obama signed the 4276-DR-WI Disaster Declaration on August 8, 2016. Under this declaration, Iron County amongst other counties, was eligible for FEMA's Public Assistance (PA) Program funding. FEMA notified resident and non-resident tribes of the disaster declaration on August 23, 2016. FEMA invited comments on the potential impacts these activities may have on lands traditionally used by or sacred to the Minnesota Chippewa Tribe and other Native American groups.

The scope of work consists of repairing Saxon Harbor to pre-existing conditions. Given the amount of disturbance from the disaster, FEMA will require that the applicant conduct an archaeological survey to assess the condition of the previously recorded archaeological sites within the harbor area. The two known archaeological sites are Saxon Harbor Trading Post State Site # IR-0018 and State Site # IR-0019.

Saxon Harbor also decided to abandon the existing campground and relocate the campground outside of the floodplain to a ridge to the east of the harbor. Saxon Harbor's scope of work for the proposed relocation is the construction of a new campground including electricity, bathroom/shower building(s), sewer system/RV dump station and the associated access road to be constructed from the north end of Erickson Road, The campground facility will contain a minimum of 26 campsites with electrical and water hookups and gravel pads. The proposed site location is approximately 3.8 acres, however, soil disturbance will be minimized to roadways and actual campsites to preserve the private, timbered feel of the campground. The access road will be approximately 2800 feet in length and will need water control devices and potential wetland permits.

The proposed campground relocation is situated within another recorded archaeological site, State Site # IR-0017 is recorded as the Saxon Harbor Birching Station. FEMA will require an archaeological survey of the proposed campground to determine potential impacts to IR-0017.

FEMA recognizes the special and unique legal relationship that exists between the Federal Government and federally-recognized American Indian Tribes (Tribes). FEMA also recognizes that Tribes may attach religious and cultural significance to historic properties located on aboriginal, ancestral or ceded lands that are not contiguous with reservation lands. For this reason, FEMA consults with Tribes regarding the possible effects of FEMA-funded undertakings on cultural properties of historic or traditional significance, referred to as Traditional Cultural Properties (TCPs).

Prior to the archaeology survey, we invite your comments on the potential impacts the Saxon Harbor repairs to pre-disaster conditions and the campground relocation may have on lands traditionally used by or sacred to the Minnesota Chippewa Tribe or other Native American groups. We understand the sensitive nature of much of the information regarding TCPs and assure you in advance that any information you provide will be considered privileged and confidential. In order to safeguard cultural resources or TCPs of interest to Native Americans, we are contacting the following Tribes requesting information regarding their interests in the affected county.

- Bad River Band of Lake Superior Tribe of Chippewa Indians
- Red Cliff Band of Lake Superior Chippewa Indians of Wisconsin
- Lac Vieux Desert Band of Lake Superior Chippewa Indians
- Mille Lacs Band of Ojibwe Indians
- Minnesota Chippewa Tribe
- · White Earth Band of Ojibwe
- Grand Portage Band of Lake Superior Chippewa
- Winnebago Tribe of Nebraska

Receiving information from you regarding any areas of interest to the Minnesota Chippewa Tribe, or notice of Tribes other than those listed above that may have an interest in the area of potential effect and the improved project request would improve FEMA's efforts to protect resources that may exist in the areas noted on the enclosed map.

If you have questions or information that will help us protect properties having cultural importance, do not hesitate to contact me at 312-408-5438 or nicholas.mueller@fema.dhs.gov. We would appreciate a response by mail or email from your office within thirty (30) days. If we receive no response within that time, we will assume that this project has no impact to TCPs of interest to the Minnesota Chippewa Tribe and will move forward with the project.

Sincerely,

Nicholas Mueller

Regional Environmental Officer

FEMA Region V



Larry Balber, Tribal Historic Preservation Officer Red Cliff Band of Lake Superior Chippewa Indians of Wisconsin 88385 Pike Road, HWY 13 Bayfield, Wisconsin 54814

Re: Saxon Harbor and Saxon Harbor Campground Relocation Iron County Forestry Department DR-4276 PW 148 and 149, Iron County, Wisconsin

Dear Mr. Balber:

The purpose of this communication is to provide background regarding the captioned undertaking and to invite comment on any potential impacts in areas traditionally used by or sacred to the Red Cliff Band of Lake Superior Chippewa Indians of Wisconsin or other Native American groups.

As a result of severe storms and flooding affecting areas of the State of Wisconsin, President Obama signed the 4276-DR-WI Disaster Declaration on August 8, 2016. Under this declaration, Iron County amongst other counties, was eligible for FEMA's Public Assistance (PA) Program funding. FEMA notified resident and non-resident tribes of the disaster declaration on August 23, 2016. FEMA invited comments on the potential impacts these activities may have on lands traditionally used by or sacred to the Red Cliff Band of Lake Superior Chippewa Indians of Wisconsin and other Native American groups.

The scope of work consists of repairing Saxon Harbor to pre-existing conditions. Given the amount of disturbance from the disaster, FEMA will require that the applicant conduct an archaeological survey to assess the condition of the previously recorded archaeological sites within the harbor area. The two known archaeological sites are Saxon Harbor Trading Post State Site # IR-0018 and State Site # IR-0019.

Saxon Harbor also decided to abandon the existing campground and relocate the campground outside of the floodplain to a ridge to the east of the harbor. Saxon Harbor's scope of work for the proposed relocation is the construction of a new campground including electricity, bathroom/shower building(s), sewer system/RV dump station and the associated access road to be constructed from the north end of Erickson Road, The campground facility will contain a minimum of 26 campsites with electrical and water hookups and gravel pads. The proposed site location is approximately 3.8 acres, however, soil disturbance will be minimized to roadways and actual campsites to preserve the private, timbered feel of the campground. The access road will be approximately 2800 feet in length and will need water control devices and potential wetland permits.

The proposed campground relocation is situated within another recorded archaeological site, State Site # IR-0017 is recorded as the Saxon Harbor Birching Station. FEMA will require an archaeological survey of the proposed campground to determine potential impacts to IR-0017.

FEMA recognizes the special and unique legal relationship that exists between the Federal Government and federally-recognized American Indian Tribes (Tribes). FEMA also recognizes that Tribes may attach religious and cultural significance to historic properties located on aboriginal, ancestral or ceded lands that are not contiguous with reservation lands. For this reason, FEMA consults with Tribes regarding the possible effects of FEMA-funded undertakings on cultural properties of historic or traditional significance, referred to as Traditional Cultural Properties (TCPs).

Prior to the archaeology survey, we invite your comments on the potential impacts the Saxon Harbor repairs to pre-disaster conditions and the campground relocation may have on lands traditionally used by or sacred to the Red Cliff Band of Lake Superior Chippewa Indians of Wisconsin or other Native American groups. We understand the sensitive nature of much of the information regarding TCPs and assure you in advance that any information you provide will be considered privileged and confidential. In order to safeguard cultural resources or TCPs of interest to Native Americans, we are contacting the following Tribes requesting information regarding their interests in the affected county.

- Bad River Band of Lake Superior Tribe of Chippewa Indians
- Red Cliff Band of Lake Superior Chippewa Indians of Wisconsin
- Lac Vieux Desert Band of Lake Superior Chippewa Indians
- Mille Lacs Band of Ojibwe Indians
- Minnesota Chippewa Tribe
- White Earth Band of Ojibwe
- Grand Portage Band of Lake Superior Chippewa
- Winnebago Tribe of Nebraska

Receiving information from you regarding any areas of interest to the Red Cliff Band of Lake Superior Chippewa Indians of Wisconsin, or notice of Tribes other than those listed above that may have an interest in the area of potential effect and the improved project request would improve FEMA's efforts to protect resources that may exist in the areas noted on the enclosed map.

If you have questions or information that will help us protect properties having cultural importance, do not hesitate to contact me at 312-408-5438 or micholas.mueller@fema.dhs.gov. We would appreciate a response by mail or email from your office within thirty (30) days. If we receive no response within that time, we will assume that this project has no impact to TCPs of interest to the Red Cliff Band of Lake Superior Chippewa Indians of Wisconsin and will move forward with the project.

Sincerely,

Nicholas Mueller

Regional Environmental Officer

FEMA Region V



Cayla Olson, Tribal Historic Preservation Officer White Earth Band of Ojibwe P.O. Box 418 White Earth, Minnesota 56591

Re: Saxon Harbor and Saxon Harbor Campground Relocation Iron County Forestry Department DR-4276 PW 148 and 149, Iron County, Wisconsin

Dear Ms. Olson:

The purpose of this communication is to provide background regarding the captioned undertaking and to invite comment on any potential impacts in areas traditionally used by or sacred to the White Earth Band of Ojibwe or other Native American groups.

As a result of severe storms and flooding affecting areas of the State of Wisconsin, President Obama signed the 4276-DR-WI Disaster Declaration on August 8, 2016. Under this declaration, Iron County amongst other counties, was eligible for FEMA's Public Assistance (PA) Program funding. FEMA notified resident and non-resident tribes of the disaster declaration on August 23, 2016. FEMA invited comments on the potential impacts these activities may have on lands traditionally used by or sacred to the White Earth Band of Ojibwe and other Native American groups.

The scope of work consists of repairing Saxon Harbor to pre-existing conditions. Given the amount of disturbance from the disaster, FEMA will require that the applicant conduct an archaeological survey to assess the condition of the previously recorded archaeological sites within the harbor area. The two known archaeological sites are Saxon Harbor Trading Post State Site # IR-0018 and State Site # IR-0019.

Saxon Harbor also decided to abandon the existing campground and relocate the campground outside of the floodplain to a ridge to the east of the harbor. Saxon Harbor's scope of work for the proposed relocation is the construction of a new campground including electricity, bathroom/shower building(s), sewer system/RV dump station and the associated access road to be constructed from the north end of Erickson Road, The campground facility will contain a minimum of 26 campsites with electrical and water hookups and gravel pads. The proposed site location is approximately 3.8 acres, however, soil disturbance will be minimized to roadways and actual campsites to preserve the private, timbered feel of the campground. The access road will be approximately 2800 feet in length and will need water control devices and potential wetland permits.

The proposed campground relocation is situated within another recorded archaeological site, State Site # IR-0017 is recorded as the Saxon Harbor Birching Station. FEMA will require an archaeological survey of the proposed campground to determine potential impacts to IR-0017.

FEMA recognizes the special and unique legal relationship that exists between the Federal Government and federally-recognized American Indian Tribes (Tribes). FEMA also recognizes that Tribes may attach religious and cultural significance to historic properties located on aboriginal, ancestral or ceded lands that are not contiguous with reservation lands. For this reason, FEMA consults with Tribes regarding the possible effects of FEMA-funded undertakings on cultural properties of historic or traditional significance, referred to as Traditional Cultural Properties (TCPs).

Prior to the archaeology survey, we invite your comments on the potential impacts the Saxon Harbor repairs to pre-disaster conditions and the campground relocation may have on lands traditionally used by or sacred to the White Earth Band of Ojibwe or other Native American groups. We understand the sensitive nature of much of the information regarding TCPs and assure you in advance that any information you provide will be considered privileged and confidential. In order to safeguard cultural resources or TCPs of interest to Native Americans, we are contacting the following Tribes requesting information regarding their interests in the affected county.

- Bad River Band of Lake Superior Tribe of Chippewa Indians
- Red Cliff Band of Lake Superior Chippewa Indians of Wisconsin
- Lac Vieux Desert Band of Lake Superior Chippewa Indians
- Mille Lacs Band of Ojibwe Indians
- Minnesota Chippewa Tribe
- White Earth Band of Ojibwe
- Grand Portage Band of Lake Superior Chippewa
- Winnebago Tribe of Nebraska

Receiving information from you regarding any areas of interest to the White Earth Band of Ojibwe, or notice of Tribes other than those listed above that may have an interest in the area of potential effect and the improved project request would improve FEMA's efforts to protect resources that may exist in the areas noted on the enclosed map.

If you have questions or information that will help us protect properties having cultural importance, do not hesitate to contact me at 312-408-5438 or nicholas.mueller@fema.dhs.gov. We would appreciate a response by mail or email from your office within thirty (30) days. If we receive no response within that time, we will assume that this project has no impact to TCPs of interest to the White Earth Band of Ojibwe and will move forward with the project.

Sincerely,

Nicholas Mueller

Regional Environmental Officer

FEMA Region V



Henry Payer, Tribal Historic Preservation Officer Director Winnebago Tribe of Nebraska Tribal Historic Preservation OfficeP.O. Box 687 Winnebago, Nebraska 68071

Re: Saxon Harbor and Saxon Harbor Campground Relocation Iron County Forestry Department DR-4276 PW 148 and 149, Iron County, Wisconsin

Dear Mr. Payer:

The purpose of this communication is to provide background regarding the captioned undertaking and to invite comment on any potential impacts in areas traditionally used by or sacred to the Winnebago Tribe of Nebraska or other Native American groups.

As a result of severe storms and flooding affecting areas of the State of Wisconsin, President Obama signed the 4276-DR-WI Disaster Declaration on August 8, 2016. Under this declaration, Iron County amongst other counties, was eligible for FEMA's Public Assistance (PA) Program funding. FEMA notified resident and non-resident tribes of the disaster declaration on August 23, 2016. FEMA invited comments on the potential impacts these activities may have on lands traditionally used by or sacred to the Winnebago Tribe of Nebraska and other Native American groups.

The scope of work consists of repairing Saxon Harbor to pre-existing conditions. Given the amount of disturbance from the disaster, FEMA will require that the applicant conduct an archaeological survey to assess the condition of the previously recorded archaeological sites within the harbor area. The two known archaeological sites are Saxon Harbor Trading Post State Site # IR-0018 and State Site # IR-0019.

Saxon Harbor also decided to abandon the existing campground and relocate the campground outside of the floodplain to a ridge to the east of the harbor. Saxon Harbor's scope of work for the proposed relocation is the construction of a new campground including electricity, bathroom/shower building(s), sewer system/RV dump station and the associated access road to be constructed from the north end of Erickson Road, The campground facility will contain a minimum of 26 campsites with electrical and water hookups and gravel pads. The proposed site location is approximately 3.8 acres, however, soil disturbance will be minimized to roadways and actual campsites to preserve the private, timbered feel of the campground. The access road will be approximately 2800 feet in length and will need water control devices and potential wetland permits.

The proposed campground relocation is situated within another recorded archaeological site, State Site # IR-0017 is recorded as the Saxon Harbor Birching Station. FEMA will require an archaeological survey of the proposed campground to determine potential impacts to IR-0017.

FEMA recognizes the special and unique legal relationship that exists between the Federal Government and federally-recognized American Indian Tribes (Tribes). FEMA also recognizes that Tribes may attach religious and cultural significance to historic properties located on aboriginal, ancestral or ceded lands that are not contiguous with reservation lands. For this reason, FEMA consults with Tribes regarding the possible effects of FEMA-funded undertakings on cultural properties of historic or traditional significance, referred to as Traditional Cultural Properties (TCPs).

Prior to the archaeology survey, we invite your comments on the potential impacts the Saxon Harbor repairs to pre-disaster conditions and the campground relocation may have on lands traditionally used by or sacred to the Winnebago Tribe of Nebraska or other Native American groups. We understand the sensitive nature of much of the information regarding TCPs and assure you in advance that any information you provide will be considered privileged and confidential. In order to safeguard cultural resources or TCPs of interest to Native Americans, we are contacting the following Tribes requesting information regarding their interests in the affected county.

- Bad River Band of Lake Superior Tribe of Chippewa Indians
- Red Cliff Band of Lake Superior Chippewa Indians of Wisconsin
- Lac Vieux Desert Band of Lake Superior Chippewa Indians
- · Mille Lacs Band of Ojibwe Indians
- Minnesota Chippewa Tribe
- White Earth Band of Ojibwe
- Grand Portage Band of Lake Superior Chippewa
- Winnebago Tribe of Nebraska

Receiving information from you regarding any areas of interest to the Winnebago Tribe of Nebraska, or notice of Tribes other than those listed above that may have an interest in the area of potential effect and the improved project request would improve FEMA's efforts to protect resources that may exist in the areas noted on the enclosed map.

If you have questions or information that will help us protect properties having cultural importance, do not hesitate to contact me at 312-408-5438 or nicholas.mueller@fema.dhs.gov. We would appreciate a response by mail or email from your office within thirty (30) days. If we receive no response within that time, we will assume that this project has no impact to TCPs of interest to the Winnebago Tribe of Nebraska and will move forward with the project.

Sincerely,

Nicholas Mueller

Regional Environmental Officer

FEMA Region V

Attachment 2

Responses



MILLE LACS BAND OF OJIBWE

Executive Branch of Tribal Government

4-18-17

June 22, 2017

Federal Emergency Management Agency 536 South Clark Street Chicago, IL 60605-1521

RE: Saxon Harbor and Saxon Harbor Campground Relocation
Mille Lacs Band of Ojibwe Tribal Historic Preservation Office Concurrence
DNR/THPO-17-0418-01

Dear Mueller,

Thank you for the opportunity to comment on the above-referenced projects. They have been reviewed pursuant to the responsibilities given to the Tribal Historic Preservation Office (THPO) by the National Historic Preservation Act of 1966, as mended in 1992 and the Procedures of the Advisory Council on Historic Preservation (38CFR800).

I have reviewed the documentation; after careful consideration of our records, I have determined that the Mille Lacs Band of Ojibwe (DNR/E) does not have any known recorded sites of religious or cultural importance in these areas.

Should any human remains or suspected human remains be encountered, all work shall cease and the following personnel should be notified immediately in this order: County Sheriff's Office and Office of the State Archaeologist. If any human remains or culturally affiliated objects are inadvertently discovered this will prompt the process to which the Band will become informed.

Please note: The above determination does not "exempt" future projects from Section 106 review. In the event any other tribe notifying us of concerns for a specific project, we may reenter into the consultation process.

You may contact my staff at (320) 532-7450 if you have questions regarding our review of these projects. Please refer to the MLB-THPO Number as stated above in all correspondence with this project.

Respectfully submitted,

Matalie Wey aux

Mille Lacs Band of Ojibwe Tribal Historic Preservation Officer

DISTRICT I

43408 Oodena Drive • Onamia, MN 56359 (320) 532-4181 • Fax (320) 532-4209 DISTRICT II

36666 State Highway 65

McGregor, MN 55760
(218) 768-3311
Fax (218) 768-3903

DISTRICT IIA

2605 Chiminising Drive • Isle, MN 56342 (320) 676-1102 • Fax (320) 676-3432

DISTRICT III

Morris, Jill A

From: Wagner, Tim

Sent: Monday, June 04, 2018 4:53 PM

To: Morris, Jill A

Subject: Fwd: DR 4276 PW 148 Saxon Harbor and PW 149 Saxon Harbor Campground

Relocation

Attachments: HPR-ari.pdf; ATT00001.htm

See below!

Sent from my iPhone

Begin forwarded message:

From: Eric Peterson < icfadmin@ironcountyforest.org >

Date: June 4, 2018 at 4:49:57 PM CDT

To: "Wagner, Tim" < tim.wagner@foth.com>

Subject: FW: DR 4276 PW 148 Saxon Harbor and PW 149 Saxon Harbor Campground Relocation

Eric J. Peterson Iron County Forest Administrator (715) 561 - 2697

From: Poulson, Karen [mailto:Karen.Poulson@fema.dhs.gov]

Sent: Tuesday, June 06, 2017 11:52 AM

To: Eric Peterson < icfadmin@ironcountyforest.org>

Cc: Stoikes, Robert A - DMA (Robert.Stoikes@wisconsin.gov) < Robert.Stoikes@wisconsin.gov);

Richardson, Linda <Linda.Richardson@fema.dhs.gov>; Mueller, Nicholas

<Nicholas.Mueller@fema.dhs.gov>

Subject: DR 4276 PW 148 Saxon Harbor and PW 149 Saxon Harbor Campground Relocation

Eric-

FEMA is formally notifying you that the Tribal Consultation period is complete. There were no requests for Tribal Nation monitoring. Iron County may give the archaeologist the Notice to Proceed.

Just as a reminder the next steps for archaeology are noted below.

- 1. Archaeologist prepares archaeology survey report on their findings.
- 2. Archaeologist fills in and sends the attached form with their survey report.
- 3. Subgrantee submits the archaeology survey report to FEMA EHP.
- 4. FEMA reviews the archaeology survey for sufficiency.
- 5. FEMA submits the archaeology survey report to the State Historic Preservation Office (SHPO) on subgrantee's behalf.
 - a. SHPO has 30-45 days from date of receipt of the survey
- 6. FEMA informs subgrantee when SHPO concurs.
- 7. FEMA provides the concurrence letter for the Environmental Assessment document.

Please let FEMA know if you have any questions.

Thanks! Karen

Karen Poulson, Historic Preservation Specialist
Department of Homeland Security
FEMA, Region V • Mitigation Division
536 South Clark Street, 6th Floor • Chicago, Illinois 60605-1521
desk: 312-408-5435